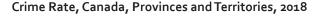
YUKON BUREAU OF STATISTICS

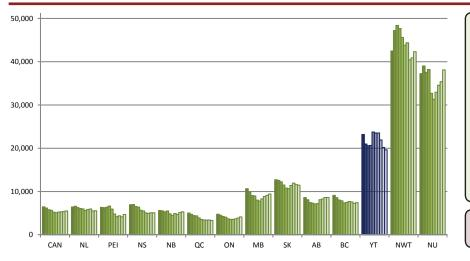
Police-reported Crime Statistics in Yukon 2018

Highlights:

- In 2018, police reported a total of 8,754 criminal incidents in Yukon: 1,563 violent Criminal Code violations; 3,847 property crimes; 2,531 'other' Criminal Code violations; 612 Criminal Code traffic violations; and 201 Federal Statute violations.
- Yukon's 2018 police-reported crime rate (19,619 incidents per 100,000 population) was 2.8% lower than the revised 2017 rate (20,185 incidents per 100,000).

This report is based on data released by Statistics Canada from the Incident-based Uniform Crime Reporting Survey (UCR2). The UCR2 collects information on all criminal incidents (of adults and youth) reported to, and substantiated by, Canadian police services.





Yukon's 2018 crime rate was the third-highest in the country at 19,619 incidents per 100,000 population (according to Statistics Canada's estimate, Yukon's population as of July 1, 2018 was 40,476).

 In 2018, the crime rate decreased 2.8% compared to the revised 2017 rate (20,185 incidents per 100,000). The 2018 crime rate was 15.4% lower than the 2009 rate (23,177 incidents per 100,000).

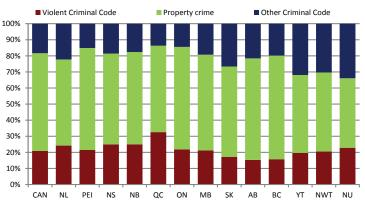
Criminal Code traffic violations, as well as federal statute violations are not included in the calculation of the crime rate.

Criminal Code Violations (excluding traffic), Canada, Provinces and Territories, 2018

In 2018, there were 7,941 actual incidents of *Criminal Code violations (excluding traffic)* in Yukon. Of this total:

- 19.7% were violent Criminal Code violations (1,563 incidents) compared to 20.8% nationally;
- 48.4% were property crimes (3,847) compared to 60.8% nationally; and
- 31.9% were 'other' Criminal Code violations* (2,531) compared to 18.3% nationally.

* While 'other' Criminal Code violations typically include counterfeiting, weapons violations, child pornography, prostitution, disturb the peace and administration of justice, etc., these 'other' violations for Yukon (2,531 incidents) mainly included disturb the peace (1,644 incidents) and administration of justice (741 incidents). Violation Type as a Percentage of Number of Total Criminal Code Violations (excluding traffic), 2018



Crime counts are based on the most serious violation in an incident; however, violent criminal incidents are generally counted separately for each victim.

Other Sources of Crime Information:

Statistics Canada's Juristat - provides in-depth analysis and detailed statistics on a variety of justice-related topics and issues. http://www5.statcan.gc.ca/olc-cel/olc.action?ObjId=85-002-X&ObjType=2&lang=en&Limit=1

Violent Criminal Code Violations, Number of Actual Incidents, Yukon, 2009 to 2018

Crimes against the person involve the use or threatened use of violence against a person, including homicide, attempted murder, assault, sexual assault and robbery. Robbery is considered a crime against the person because unlike other theft offences it involves the use or threat of violence.

	2009	2010	2011	2012	2013	2014	2015	2016	2017 ^r	2018
TOTAL VIOLENT CRIMINAL CODE VIOLATIONS	1,404	1,464	1,470	1,458	1,525	1,663	1,539	1,547	1,470	1,563
Homicide	2	1	0	0	0	3	1	4	8	3
Total other violations causing death	0	0	0	0	0	2	0	0	0	0
Attempted murder	3	0	4	0	1	0	4	2	2	2
Sexual assault, level 3, aggravated	1	0	0	0	0	0	0	1	0	2
Sexual assault, level 2, weapon or bodily harm	2	1	2	4	2	4	1	0	1	2
Sexual assault, level 1	71	66	62	73	74	75	77	81	65	77
Total sexual violations against children ¹	2	3	4	9	12	19	26	21	16	25
Assault, level 3, aggravated	14	15	26	16	15	23	22	15	15	12
Assault, level 2, weapon or bodily harm	156	151	184	181	165	181	158	176	138	203
Assault, level 1	727	703	782	738	815	842	791	790	751	796
Total assaults against a peace officer ²	52	85	40	29	26	36	35	32	34	22
Total other assaults	2	6	3	3	1	5	0	2	1	4
Total firearms, use of, discharge, pointing	5	10	5	8	5	11	7	11	7	7
Total robbery	9	17	13	11	9	26	22	24	12	15
Total forcible confinement or kidnapping	24	18	9	8	3	6	9	9	10	10
Total abduction	1	3	0	0	0	0	0	0	0	0
Extortion	2	0	0	1	0	3	1	2	4	0
Criminal harassment	13	22	16	16	45	53	51	44	50	48
Uttering threats	242	266	237	249	241	259	263	254	273	258
Indecent/Harassing communications ³	65	85	76	103	107	101	61	66	64	71
Total commodification of sexual activity violations ⁴						0	2	2	1	1
Total other violent violations	11	12	7	9	4	14	8	11	18	5
				-						-

data not available.

¹Includes: sexual interference, invitation to sexual touching, sexual exploitation, making sexually explicit material available to children for the purpose of facilitating sexual offences against children/youth, luring a child via a computer, parent or guardian procuring sexual activity, householder permitting prohibited sexual activity, agreement or arrangement and bestiality in presence of, or incites, a child.

Peace Officer' examples are: mayor, warden, police officer, bailiff constable, etc.
 Includes non-consensual distribution of intimate images committed by any means of telecommunication.

* Effective December 2014, includes: the purchasing of sexual services or communicating for that purpose, receiving a material benefit deriving from the purchase of sexual services, procuring of persons for the purpose of prostitution, and advertising sexual services offered for sale.

In 2018, Yukon's rate per 100,000 population for violent Criminal Code violations (3,862) was the third-highest in Canada following Nunavut at 8,722, and the Northwest Territories at 8,671. The national rate was 1,144 per 100,000 population.

• In 2018, there were 1,563 incidents of violent Criminal Code violations, an increase of 93, or 6.3%, compared to the 2017 figure (1,470 incidents); and an increase of 159, or 11.3%, compared to 2009 (1,404 incidents).

- In Yukon, there were 3 incidents of homicide (2 second-degree murders and 1 manslaughter) and two attempted murders in 2018. There were 10 incidents of *forcible confinement or kidnapping*.
- There were 1,037 incidents of assault: the sum of assault levels 1-3 (1,011), assaults against a peace officer (22) and other assaults (4) accounted for 66.3% of all violent Criminal Code violations.
- Collectively, uttering threats (258), indecent/harassing communications (71) and criminal harassment (48) accounted for 24.1% of all violent Criminal Code violations. Sexual assault levels 1-3 (81) and sexual violations against children (25) accounted for 6.8% of all violent Criminal Code violations. There was one incident of commodification of sexual activity violation in 2018.
- In 2018, there were 15 incidents of robbery; 7 incidents of firearm use, discharge, or pointing of firearms.
- Other violent violations (5) in 2018 included: non-consensual distribution of intimate images (1); trafficking in persons (1); intimidation of a justice system participant or a journalist (1); arson, disregard for human life (1) and other violent violations (1).

Number of Violent Criminal Code Incidents as a Percentage of All Violations, Canada, Provinces and Territories, 2009 to 2018

- Over the last ten years (2009 to 2018), Yukon's violent Criminal Code violations as a percentage of all violations ranged from 15.8% (2015) to 18.4% (2011).
- In 2018, Yukon's proportion of violent Criminal Code violations (17.9%) was the fourth-lowest in Canada and increased one percentage point compared to the *previous* (2008 to 2017) 10-year average (16.9%).



Comparing 2018 to 2017, Yukon's proportion of violent Criminal Code violations increased by 1.2 percentage points. The proportion increased for eight Canadian jurisdictions (ranging from 0.1% to 1.3%); three decreased (ranging from -0.4% to -o.8%); and one remained the same.

Property Crimes, Number of Actual Incidents, Yukon, 2009 to 2018

	2009	2010	2011	2012	2013	2014	2015	2016	2017 ^r	2018
TOTAL PROPERTY CRIMES	3,069	3,111	3,189	3,131	3,485	3,416	3,609	3,459	3,598	3,847
Total breaking and entering	258	246	191	205	218	212	298	267	191	205
Breaking and entering	256	243	189	203	214	210	295	265	188	203
Breaking and entering to steal a firearm	2	2	0	2	2	0	1	0	1	1
Break and enter to steal a firearm from a motor vehicle	0	1	2	0	2	2	2	2	2	1
Total possession of stolen property ¹	33	42	19	46	41	26	31	21	28	29
Total trafficking in stolen property ¹		о	0	1	o	2	o	1	1	2
Total theft of motor vehicle	132	163	115	146	190	111	144	173	134	132
Total theft over \$5,000 (non-motor vehicle)	17	33	22	25	25	26	33	25	30	36
Theft over \$5,000	13	29	20	20	21	22	28	20	26	26
Theft over \$5,000 from a motor vehicle	4	2	0	2	1	2	4	3	4	5
Shoplifting over \$5,000	0	2	2	3	3	2	1	2	0	5
Total theft under \$5,000 (non-motor vehicle)	715	746	798	904	979	939	973	891	926	972
Theft \$5,000 or under	488	511	473	533	615	583	615	408	500	556
Theft \$5,000 or under from a motor vehicle	172	118	185	246	209	194	190	262	219	197
Shoplifting \$5,000 or under	55	117	140	125	155	162	168	221	207	219
Fraud ²	129	111	81	92	97	95	135	181	178	1 75
Identity theft ²		0	o	2	1	2	0	1	1	1
Identity fraud ²	o	5	12	3	4	4	4	8	5	6
Total mischief	1,771	1,750	1,934	1,690	1,917	1,987	1,976	1,873	2,090	2,271
Arson	14	15	17	17	13	12	15	18	13	18
Altering, removing or destroying Vehicle	•	5		•	5		5		5	
Identification Number (VIN)3			0	o	0	0	o	o	1	o
data not available										

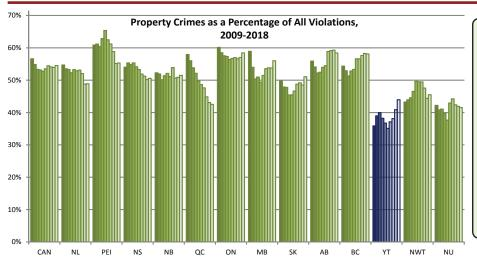
data not available.

¹In April 2011, legislation came into effect making it an offence to traffic in property obtained by crime, including possession with intent to traffic property obtained by crime; possession of stolen property was also modified with some incidents (under \$5,000) being reported as secondary offences in 2011. ² In January 2010, the UCR survey was modified to create new violation codes for identity fraud and identity theft. Prior to 2010, those offences would have been coded as fraud.

³ In 2011, the Criminal Code was amended to make it illegal for anyone to alter, destroy or remove a VIN.

• In 2018, Yukon's rate per 100,000 population for property crime (9,504) was the third-highest in Canada. Northwest Territories' rate was the highest at 20,799, Nunavut had the second-highest rate at 16,473 and the national rate was 3,339.

- A total of 3,847 incidents of property crimes were reported, an increase of 249 incidents, or 6.9%, from 2017 (3,598 incidents), and an increase of 778 incidents, or 25.4%, from 2009 (3,069 incidents).
- In 2018, mischief (2,271 incidents) accounted for well over half (59.0%) of all property crimes in Yukon. Compared to 2017, mischief increased by 181 incidents, or 8.7%; and compared to 2009, increased by 500 incidents, or 28.2%.
- Collectively, all types of theft (1,140 incidents) accounted for 29.6% of all property crime in 2018. The majority of incidents were theft under \$5,000 (non-motor vehicle) (972 incidents; an increase of 46 incidents, or 5.0%, compared to 2017). Theft under \$5,000 (non-motor vehicle) was comprised of: 556 incidents of theft; 197 incidents of theft from a motor vehicle; and 219 incidents of shoplifting. Compared to 2017, theft of motor vehicle (132 in 2018) decreased by 2 incidents, or 1.5%.
- Breaking and entering (205 incidents) accounted for 5.3% of all property crime in 2018 and increased by 14 incidents, or 7.3%, compared to 2017; and decreased by 53 incidents, or 20.5% compared to 2009.
- Fraud, with 175 incidents in 2018, accounted for 4.5% of all property crime. Compared to 2017 figures, there was a decrease of 3 incidents, or 1.7%; however, compared to 2009 there was an increase of 46 incidents, or 35.7%.



Number of Property Crime Incidents as a Percentage of All Violations, Canada, Provinces and Territories, 2009 to 2018

- Over the last ten years, Yukon's property crimes as a percentage of all types of violations ranged from 35.1% (2014) to 43.9% (2018).
- The *property crime* proportion for 2018 (43.9%) is 5.7 percentage points higher than the previous 10year average (38.2%).
- Comparing 2018 to 2017, the majority of Canadian jurisdictions (9) had an increase in the proportion of *property crime* ranging from 0.1 percentage point in Newfoundland to 3.1 percentage points in Yukon.

Other Criminal Code Violations, Number of Actual Incidents, Yukon, 2009 to 2018

· · · · · · · · · · · · · · · · · · ·		-						-	r	_
	2009	2010	2011	2012	2013	2014	2015	2016	2017 ^r	2018
TOTAL OTHER CRIMINAL CODE VIOLATIONS	3,345	2,681	2,628	2,890	3,660	3,661	3,710	3,439	2,931	2,531
Counterfeiting	1	1	0	0	0	0	1	0	0	3
Total weapons violations	33	17	29	36	30	44	24	31	22	12
Offensive weapons, explosives	0	0	0	1	0	1	0	0	0	0
Weapons trafficking	2	0	0	0	3	0	2	0	0	0
Weapons possession contrary to order	4	1	1	3	0	1	3	2	2	1
Possession of weapons	19	10	17	23	21	34	16	21	14	6
Unauthorized importing or exporting of weapons	1	0	0	0	0	0	0	1	0	0
Firearms documentation or administration	0	0	0	0	0	2	0	0	0	0
Unsafe storage of firearms	7	6	11	9	6	6	3	7	6	5
Possession of, or accessing child pornography ¹	3	0	3	1	5	4	3	3	1	1
Making, or distribution of child pornography ¹			0	0	0	0	0	4	4	3
Total prostitution ²	0	0	1	0	2	2	0	0	0	0
Disturb the peace	2,424	1,790	1,692	1,898	2,539	2,639	2,644	2,342	1,941	1,644
Total administration of justice violations	779	772	797	833	959	837	934	956	854	741
Fail to comply with order	516	479	496	472	556	521	604	642	559	496
Escape or helps to escape from lawful custody	2	2	1	1	3	3	6	2	0	0
Prisoner unlawfully at large	2	10	11	10	13	16	7	12	11	8
Fail to appear	16	13	15	17	33	41	23	14	24	33
Breach of probation	216	237	246	305	320	230	244	244	213	144
Other violations against the administration of law and justice										
(Part IV Criminal Code)	27	31	28	28	34	26	50	42	47	60
Total other violations	105	101	106	122	125	135	104	103	109	127
Other violations related to gaming and betting	1	0	1	0	0	0	0	0	0	0
Indecent acts	4	6	8	9	9	8	9	8	6	8
Corrupting morals	0	0	0	0	1	0	0	0	0	0
Obstruct public or peace officer	24	26	22	22	25	36	23	21	14	24
Trespass at night	13	12	12	1	8	3	6	4	4	7
Utter threats to property or animal	1	10	19	24	27	29	20	24	19	22
Public incitement of hatred	0	0	0	0	0	1	0	1	0	0
Offences against public order (Part II Criminal Code)	3	2	1	5	3	2	1	0	1	0
Firearms and other offensive weapons (Part III Criminal Code)	16	15	15	22	11	14	15	19	9	8
Sexual offences, public morals and disorderly conduct		5	5				5	5	5	
(Part V Criminal Code)	0	2	1	1	0	0	1	0	5	5
Offences against the person and reputation (Part VIII Criminal									5	5
Code)	12	2	2	2	1	4	1	1	2	5
Offences against rights of property (Part IX Criminal Code)	0	1	0	0	0	0	0	0	1	0
Fraudulent transactions relating to contracts and trade										
(Part X Criminal Code)	1	0	0	0	0	0	0	0	0	0
Willful and forbidden acts in respect of certain property										
(Part XI Criminal Code)	9	8	4	8	6	9	5	4	5	10
Offences relating to currency (Part XII Criminal Code)	0	0	4	0	0	0	0	- 0	0	0
Proceeds of crime (Part XII.2 Criminal Code)	0	0	0	0	0	1	1	0	0	1
Attempts, conspiracies, accessories (Part XIII Criminal Code)	2	1	0	0	0	0	0	1	1	0
All other Criminal Code (includes Part XII.1 Criminal Code) data not available.	19	16	21	28	34	27	22	20	42	37

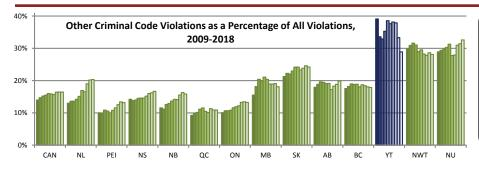
¹ Data likely reflects the number of active or closed investigations for the year rather than the total number of incidents reported to police; Coming into effect on July 17th, 2015, Bill C-26 increased the maximum penalties for certain sexual offences against children, including failure to comply with orders and probation conditions relating to sexual offences against children, including failure to comply with orders and probation conditions relating to sexual offences against children. In the UCR, the most serious violation is partially determined by the maximum penalty. As such, changes may affect the most serious violation in an incident reported by police; and In early 2016, the UCR was modified to allow police to report making and distributing child pornography from other child pornography offences; and ¹ Includes: communicating to provide sexual services for consideration; and stopping or impeding traffic for the purpose of offering, providing or obtaining sexual services for consideration.

• In 2018, Yukon's rate per 100,000 population for 'other' Criminal Code violations (6,253) was the third-highest in Canada following Nunavut at 12,923 and the Northwest Territories at 12,833. The national rate was 1,006 per 100,000 population.

• Comparing 2018 to 2017, Yukon's other' Criminal Code violations (2,531) decreased by 400 incidents, or 13.6%; and decreased by 814 incidents, or 24.3%, compared to 2009.

• In 2018, there were 1,644 incidents of disturb the peace accounting for 65.0% of all 'other' Criminal Code violations in Yukon; 741 incidents of administration of justice violations accounted for 29.3%.

Number of Other Criminal Code Incidents as a Percentage of All Violations, Canada, Provinces and Territories, 2009 to 2018



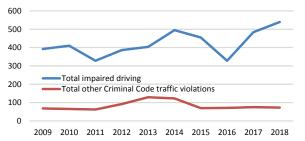
- The share of Yukon's 'other' Criminal Code violations to all violations has been the highest in the country in each of the last ten years with the exception of 2018.
- In 2018, Yukon's proportion of 'other' Criminal Code violations (28.9%) was 7.1 percentage points lower than the previous 10-year average (36.0%).

Criminal Code Traffic Violations, Number of Actual Incidents, Yukon, 2009 to 2018

	2009	2010	2011	2012	2013	2014	2015	2016	2017 ^r	2018
TOTAL CRIMINAL CODE TRAFFIC VIOLATIONS	460	475	390	478	533	618	525	399	559	612
Total impaired driving	392	410	328	386	404	495	455	328	484	540
Operation while impaired causing death (alcohol)	0	2	1	1	0	1	0	0	0	0
Operation while impaired causing bodily harm (alcohol)	4	5	5	3	4	3	2	5	1	3
Operation while impaired (alcohol)	375	395	309	361	384 384	458	425	297	460	510
Operation while impaired (drugs)	2	2	3	12	11	20	12	9	14	18
Impaired operation, failure to provide breath sample	10	6	10	9	5	13	16	17	9	8
Impaired operation, failure to provide blood sample	1	0	0	0	0	-5	0	-,	0	0
Failure or refusal to comply with demand (alcohol)										1
Total other Criminal Code traffic violations	68	65	62	92	129	123	70	71	75	72
Dangerous operation, causing bodily harm	1	1	3	2	5	5	,.	6	1	/- >
Dangerous operation of motor vehicle, vessel or aircraft	23	21	15	16	14	37	28	22	23	19
Dangerous operation of motor vehicle evading police		21	-		-4 2				23 13	-9
Total fail to stop or remain	4		4	4	81	3	4	5	-	•
	17	20	17	57		57	10	17	22	17
Driving while prohibited	23	21	23	11	29	22	25	21	16	27
Dangerous operation of motor vehicle while street racing	0	0	0	2	0	0	2	0	0	0

- In 2018, Yukon's rate per 100,000 population for *Criminal Code Traffic violations* (1,512) was the second-highest in Canada. The Northwest Territories' rate was the highest at 2,566 and the national rate was 339 per 100,000 population.
- In 2018, there were 612 incidents of *Criminal Code traffic violations* in Yukon, an increase of 53 incidents, or 9.5%, compared to the figure for 2017 (559 incidents); and an increase of 152 incidents, or 33.0%, compared to 2009 (460 incidents).
- Impaired driving (540 incidents) accounted for 88.2% of the total Criminal Code traffic violations in 2018; other Criminal Code traffic violations (72 incidents), accounted for the remaining 11.8%.

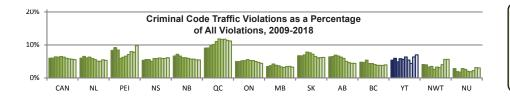




- Over the last ten years, the number of *impaired driving* incidents ranged from a low of 328 in 2011 and 2016 to a high of 540 in 2018.
- Comparing 2018 to 2017, the number of *impaired driving* violations (540) increased by 56 incidents, or 11.6%; and increased by 148, or 37.8%, compared to 2009.
- Of the 540 impaired driving incidents in 2018, 510 (94.4%) were due to operation while impaired (alcohol); 18 (3.3%) were operation while impaired (drugs); 8 (1.5%) were impaired operation, failure to provide breath sample; 3 (0.6%) were operation while impaired causing bodily harm (alcohol); and 1 (0.2%) was failure or refusal to comply with demand (alcohol).
- Of the 72 'other' Criminal Code traffic violations incidents in 2018, 27 (37.5%) were driving while prohibited; 19 (26.0%) were dangerous operation of motor vehicle, vessel or aircraft; 17 (23.6%) were fail to stop or remain; 6 (8.3%) were dangerous operation of motor vehicle evading police; and 3 incidents (4.2% of 'other' Criminal Code traffic violations) was dangerous operation, causing bodily harm.

Number of Criminal Code Traffic Incidents as a Percentage of All Violations, Canada, Provinces and Territories, 2009 to 2018

- Over the last ten years, the share of Yukon's *Criminal Code traffic violations* to all types of violations has ranged from a low of 4.4% in 2016 to a high of 7.0% in 2018.
- The 2018 share (7.0%) is 0.6 percentage points higher than the 2017 share (6.4%) and 1.4 percentage points higher than the *previous* 10-year average (5.6%)
- Comparing 2018 to 2017, five Canadian jurisdictions had an increase in the proportion of *Criminal Code traffic violations* to all types of crime violations ranging from 0.1 percentage point in Saskatchewan to 2.0 percentage points in Prince Edward Island. Five jurisdictions had a decrease (of -0.3 percentage points or less) in the proportion; and three jurisdictions remained the same.



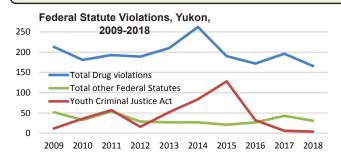
 In 2018, Yukon's proportion of Criminal Code traffic violations (7.0%) was the third-highest in Canada following Quebec (11.2%) and Prince Edward Island (9.8%).

Federal Statute Violations, Nu	lumber of Actual Incidents	, Yukon	, 2009 to 2018
--------------------------------	----------------------------	---------	----------------

	2009	2010	2011	2012	2013	2014	2015	2016	2017 ^r	2018
TOTAL FEDERAL STATUTE VIOLATIONS	277	250	304	234	289	373	339	231	245	201
Total Drug violations	213	181	193	189	210	262	190	172	196	166
Cannabis, possession (pre-legalization)	120	87	110	98	92	116	100	87	59	45
Cocaine, possession	15	8	16	10	11	22	17	12	17	20
Heroin, possession	0	1	0	0	0	1	0	1	1	0
Other Controlled Drugs and Substances Act, possession	10	7	2	2	3	1	1	2	1	6
Methamphetamines (crystal meth), possession	0	0	0	0	0	1	0	1	1	1
Methylenedioxyamphetamine (ecstasy), possession	0	5	0	4	1	0	0	0	0	0
Opioid (other than heroin), possession			0	0	0	0	0	0	0	1
Cannabis, trafficking (pre-legalization)	7	23	25	21	20	39	24	17	16	6
Cannabis, importation and exportation (pre-legalization)	1	0	0	0	1	0	0	0	0	0
Cannabis, production (pre-legalization)	8	4	6	4	1	2	2	2	3	0
Cocaine, trafficking	40	36	30	42	66	69	37	43	82	70
Cocaine, importation and exportation	1	0	0	0	0	0	0	0	0	0
Cocaine, production	0	1	0	0	0	0	0	0	0	0
Heroin, trafficking	0	0	0	0	1	1	0	1	1	5
Other Controlled Drugs and Substances Act, trafficking	9	8	4	6	13	6	9	4	14	6
Methamphetamines (crystal meth), trafficking	0	0	0	0	0	3	0	0	1	0
Opioid (other than heroin), trafficking			0	0	0	0	0	0	0	3
Heroin, importation and exportation Other Controlled Drugs and Substances Act, importation and	0	0	0	1	0	0	0	0	0	0
exportation	1	0	0	0	0	0	0	0	0	0
Other Controlled Drugs and Substances Act, production	0	0	0	0	1	0	0	0	0	0
Methamphetamines (crystal meth), production	0	1	0	1	0	1	0	2	0	0
Methylenedioxyamphetamine (ecstasy), production	1	0	0	0	0	0	0	0	0	0
Total Cannabis Act, possession										3
Youth Criminal Justice Act	12	36	57	16	52	84	128	32	6	4
Total other Federal Statutes	52	33	54	29	27	27	21	27	43	31
Canada Shipping Act	0	1	0	2	0	0	1	0	0	0
Customs Act	8	6	13	4	3	2	2	0	0	1
Excise Act	3	2	2	0	0	0	0	1	0	0
Total Immigration and Refugee Protection Act	5	3	5	1	0	3	2	0	1	1
Firearms Act	20	13	20	14	9	6	7	16	33	15
Other federal statutes	16	8	14	8	15	16	9	10	9	14

• In 2018, Yukon's rate per 100,000 population for *Federal Statute violations* (497) was the second-highest in Canada. Northwest Territories' rate was the highest at 826, and the national rate was 296 per 100,000 population.

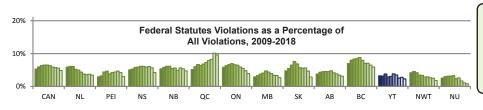
• There were 201 incidents of *Federal Statute violations* accounting for 2.3% of all types of crime violations in Yukon in 2018; a decrease of 44 incidents, or 18.0%, compared to 2017; and a decrease of 76, or 27.4%, compared to 2009.



- Of the 201 Federal Statute violations in 2018: 166 (82.6%) were drug violations; 4 (2.0%) were violations of the Youth Criminal Justice Act; and 31 (15.4%) were other Federal Statute violations.
- Of the 166 *drug violations*, 76 (45.8%) were *possession* incidents; and 90 (54.2%) were *trafficking*.
- Comparing 2018 to 2017, *drug violations* decreased by 30 (-15.3%); *Youth Criminal Justice Act* decreased by 2 (-33.3%); and *other Federal Statutes* incidents decreased by 12 (-27.9%).

Number of Federal Statutes Incidents as a Percentage of All Violations, Canada, Provinces and Territories, 2009 to 2018

In 2018, the proportion of Yukon's *Federal Statute violations* to all types of violations was 2.3% (the lowest proportion for Yukon in the last ten years) and ranked the third-lowest in Canada following Nunavut (0.8%) and the Northwest Territories (1.8%).
The 2018 share (2.3%) was 0.5 percentage points lower than the 2017 share (2.8%) and 0.9 percentage points lower than the *previous* 10-year average (3.2%).



• Comparing 2018 to 2017, all Canadian jurisdictions had a decrease in the proportion of *Federal Statute violations* ranging from -0.3% (Nunavut, Alberta and Newfoundland) to -1.8% (Saskatchewan).

Number of Actual Incident	s, by T	ype of Violatior	, Yukon Rural RCMF	P Detachment Areas, 2009 to 2018
---------------------------	---------	------------------	--------------------	----------------------------------

		2009	2010	2011	2012	2013	2014	2015	2016	2017 ^r	2018
	Yukon	8,555	7,981	7,981	8,191	9,492	9,731	9,722	9,075	8,803	8,754
	Beaver Creek	60	36	28	43	40	33	57	46	59	39
	Carcross	240	198	171	141	195	255	196	216	199	211
	Carmacks	174	145	205	180	175	219	141	192	150	174
	Dawson	326	307	330	355	323	358	336	376	337	337
	Faro	25	40	25	46	57	44	80	46	46	43
	Haines Junction	125	143	151	159	184	187	152	158	180	172
All Violations	Mayo	150	113	118	154	256	234	227	171	256	241
	Old Crow	132	110	119	91	109	134	135	128	113	120
	Pelly Crossing	269	368	359	262	283	291	205	201	204	147
	Ross River	206	221	177	158	144	175	251	163	213	181
	Teslin	113	136	128	161	148	147	159	159	158	143
	Watson Lake	947	877	722	749	832	620	599	635	546	593
	Whitehorse	5,788	5,287	5,448	5,692	6,746	7,034	7,184	6,584	6,342	6,353
	Yukon	1 / 0/	1 / 6/	1 / 70	1 / 58	1 525	1,663	1 520	1 5/7	1 / 70	
	Beaver Creek	1,404 9	1,464 4	1,470 5	1,458 16	1,525 12	4	1,539 9	1,547 6	1,470 9	1,563 6
	Carcross	54	50	49	34	53	52	53	77	59	72
	Carmacks	36	28	43	33	29	65	25	45	39	45
	Dawson	58	63	62	59	29 45	69	66	45 52	59 65	45 72
	Faro	50	7	7		45 15	6	15	7	12	11
Violent Criminal	Haines Junction	, 19	, 45	40	42	60	47	36	38	42	40
Code Violations	Mayo	- 5	4J 27	40	44	49	60	59	40	59	49
	Old Crow	39	16	26	23	36	34	36	35	25	35
	Pelly Crossing	45	74	66	-3 49	70	71	46	38	- J 55	32
	Ross River	41	59	46	35	30	54	67	52	30	35
	Teslin	35	28	28	37	33	20	43	22	28	13
	Watson Lake	192	190	170	184	178	109	120	127	131	143
	Whitehorse	847	873	888	898	-, - 915	1,072	964	1,008	-5- 916	1,010
	Yukon			2 4 9 -					•		
	Beaver Creek	3,069 25	3,111 24	3,189 16	3,131 14	3,485 16	3,416 18	3,609 39	3,459 31	3,598 36	3,847 18
	Carcross	25 81	24 71	40	42	54	74	66	67	5° 72	62
	Carmacks		48	40 60	-	54 62	74 70	46	56	72 50	87
	Dawson	73 117	40 132	167	59 160	158	70 130	40 141	-	136	-
	Faro	8	132 22	8	100	150	-	41	133 20	130 21	141 23
	Haines Junction	70	60		81		23 82		20 61	72	23 69
Property Crime	Mayo	-	40	73		91 10(90	44 88	56	90	110
	Old Crow	74 50	-	31 50	49	104 26	-	46	50 51	90 56	48
	Pelly Crossing	125	49 159	50 158	39 102	107	35 122	40 71	90	50 70	40 77
	Ross River	89	80	55	56	68	70	120	62	101	88
	110551111001	09	00				82	77	76	46	66
	Teslin	/.Q	66	62	76						
	Teslin Watson Lake	49 206	66 211	63 250	76 250	83			-	-	21/
	Watson Lake	396	311	259	259	294	240	222	222	201	214 2 874
	Watson Lake Whitehorse		311 2,049	259 2,209	259 2,176	294 2,404	240 2,380		-	-	214 2,844
	Watson Lake Whitehorse Yukon	396 1,912 3,345	311 2,049 2,681	259 2,209 2,628	259 2,176 2,890	294 2,404 3,660	240 2,380 3,661	222 2,608 3,710	222 2,534 3,439	201 2,647 2,931	2,844 2,531
	Watson Lake Whitehorse Yukon Beaver Creek	396 1,912 3,345 13	311 2,049 2,681 4	259 2,209 2,628 4	259 2,176 2,890 7	294 2,404 3,660 5	240 2,380 3,661 3	222 2,608 3,710 5	222 2,534 3,439 7	201 2,647 2,931 9	2,844 2,531 12
	Watson Lake Whitehorse Yukon Beaver Creek Carcross	396 1,912 3,345 13 80	311 2,049 2,681 4 40	259 2,209 2,628 4 57	259 2,176 2,890 7 46	294 2,404 3,660 5 56	240 2,380 3,661 3 63	222 2,608 3,710 5 53	222 2,534 3,439 7 43	201 2,647 2,931 9 41	2,844 2,531 12 51
	Watson Lake Whitehorse Yukon Beaver Creek Carcross Carmacks	396 1,912 3,345 13 80 38	311 2,049 2,681 4 40 49	259 2,209 2,628 4 57 75	259 2,176 2,890 7 46 62	294 2,404 3,660 5 56 67	240 2,380 3,661 3 63 52	222 2,608 3,710 5 53 33	222 2,534 3,439 7 43 57	201 2,647 2,931 9 41 39	2,844 2,531 12 51 30
	Watson Lake Whitehorse Yukon Beaver Creek Carcross Carmacks Dawson	396 1,912 3,345 13 80 38 100	311 2,049 2,681 4 40 49 75	259 2,209 2,628 4 57 75 61	259 2,176 2,890 7 46 62 89	294 2,404 3,660 5 56 67 92	240 2,380 3,661 3 63 52 110	222 2,608 3,710 5 53 33 83	222 2,534 3,439 7 43 57 145	201 2,647 2,931 9 41 39 108	2,844 2,531 12 51 30 79
Othor Crimina'	Watson Lake Whitehorse Yukon Beaver Creek Carcross Carmacks Dawson Faro	396 1,912 3,345 13 80 38 100 3	311 2,049 2,681 4 40 49 75 7	259 2,209 2,628 4 57 75 61 7	259 2,176 2,890 7 46 62 89 17	294 2,404 3,660 5 56 67 92 14	240 2,380 3,661 3 63 52 110 9	222 2,608 3,710 5 53 33 83 16	222 2,534 3,439 7 43 57 145 145 14	201 2,647 2,931 9 41 39 108 7	2,844 2,531 12 51 30 79 4
Other Criminal	Watson Lake Whitehorse Yukon Beaver Creek Carcross Carmacks Dawson Faro Haines Junction	396 1,912 3,345 13 80 38 100 3 21	311 2,049 2,681 4 40 49 75 7 7 16	259 2,209 2,628 4 57 75 61 7 24	259 2,176 2,890 7 46 62 89 17 25	294 2,404 3,660 5 56 67 92 14 22	240 2,380 3,661 3 63 52 110 9 38	222 2,608 3,710 5 53 33 83 16 45	222 2,534 3,439 7 43 57 145 14 42	201 2,647 2,931 9 41 39 108 7 43	2,844 2,531 12 51 30 79 4 4
	Watson Lake Whitehorse Yukon Beaver Creek Carcross Carmacks Dawson Faro Haines Junction Mayo	396 1,912 3,345 13 80 38 100 3 100 3 21 30	311 2,049 2,681 4 40 49 75 7 16 28	259 2,209 2,628 4 57 75 61 7 24 30	259 2,176 2,890 7 46 62 89 17 25 30	294 2,404 3,660 5 56 67 92 14 22 61	240 2,380 3,661 3 63 52 110 9 38 52	222 2,608 3,710 5 53 33 83 16 45 56	222 2,534 3,439 7 43 57 145 14 42 51	201 2,647 2,931 9 41 39 108 7 43 59	2,844 2,531 12 51 30 79 4 44 55
	Watson Lake Whitehorse Yukon Beaver Creek Carcross Carmacks Dawson Faro Haines Junction Mayo Old Crow	396 1,912 3,345 13 80 38 100 3 21 30 31	311 2,049 2,681 4 40 49 75 7 16 28 28 28	259 2,209 2,628 4 57 75 61 7 24 30 23	259 2,176 2,890 7 46 62 89 17 25 30 25	294 2,404 3,660 5 56 67 92 14 22 61 28	240 2,380 3,661 3 63 52 110 9 38 52 39	222 2,608 3,710 5 53 33 83 16 45 56 33	222 2,534 3,439 7 43 57 145 14 42 51 27	201 2,647 9 41 39 108 7 43 59 24	2,844 2,531 12 51 30 79 4 44 55 30
	Watson Lake Whitehorse Yukon Beaver Creek Carcross Carmacks Dawson Faro Haines Junction Mayo Old Crow Pelly Crossing	396 1,912 3,345 13 80 38 100 3 21 30 31 80	311 2,049 2,681 4 40 49 75 7 7 16 28 28 113	259 2,209 2,628 4 57 75 61 7 24 30 23 101	259 2,176 2,890 7 46 62 89 17 25 30 25 80	294 2,404 3,660 5 5 5 6 67 92 14 22 61 28 89	240 2,380 3,661 3 63 52 110 9 38 52 39 89	222 2,608 3,710 5 53 33 83 16 45 56 33 71	222 2,534 3,439 7 43 57 145 14 42 51 27 51 27 52	201 2,647 9 41 39 108 7 43 59 24 53	2,844 2,531 12 51 30 79 4 44 55 30 28
	Watson Lake Whitehorse Yukon Beaver Creek Carross Carmacks Dawson Faro Haines Junction Mayo Old Crow Pelly Crossing Ross River	396 1,912 3,345 13 80 38 100 3 21 30 31 80 64	311 2,049 2,681 4 40 49 75 7 7 6 28 28 28 113 64	259 2,209 2,628 4 57 75 61 7 7 24 30 23 101 63	259 2,176 2,890 7 46 62 89 17 25 30 25 80 25	294 2,404 3,660 5 56 67 92 14 22 61 28 89 36	240 2,380 3,661 3 63 52 110 9 8 38 52 39 89 37	222 2,608 5 53 33 83 16 45 56 33 71 46	222 2,534 3,439 7 43 57 145 145 14 42 51 27 52 36	201 2,647 9 41 39 108 7 43 59 24 53 60	2,844 2,531 12 51 30 79 4 44 55 30 28 37
	Watson Lake Whitehorse Yukon Beaver Creek Carcross Carmacks Dawson Faro Haines Junction Mayo Old Crow Pelly Crossing Ross River Teslin	396 1,912 3,345 13 80 38 100 3 21 30 31 80 64 18	311 2,049 2,681 4 40 49 75 7 7 16 28 8 8 113 64 30	259 2,209 2,628 4 57 5 61 7 24 30 23 101 63 28	259 2,176 2,890 7 46 6 6 2 89 17 25 30 25 30 25 80 51 33	294 2,404 3,660 5 5 6 7 92 14 22 61 28 89 36 21	240 2,380 3,661 3 63 52 110 9 38 52 39 89 89 37 38	222 2,608 3,710 5 5 33 3 3 3 3 3 3 3 16 45 56 33 1 71 46 22	222 2,534 3,439 7 43 57 145 14 42 51 27 25 36 46	201 2,647 9 41 108 7 43 59 24 59 24 53 60 62	2,844 2,531 12 51 30 79 4 44 44 55 300 28 37 28 37 49
	Watson Lake Whitehorse Yukon Beaver Creek Carcross Carmacks Dawson Faro Haines Junction Mayo Old Crow Pelly Crossing Ross River Teslin Watson Lake	396 1,912 3,345 13 80 38 100 3 100 31 80 64 18 275	311 2,049 2,681 4 40 9 75 7 7 16 28 8 113 64 30 291	259 2,209 2,628 4 57 5 61 7 24 30 23 101 63 28 205	259 2,176 2,890 7 46 6 2 89 17 25 30 25 30 25 80 51 33 240	294 2,404 3,660 5 5 67 92 14 22 61 28 89 36 21 268	240 2,380 3,661 3 52 110 9 38 52 39 38 52 39 39 37 38 197	222 2,608 3,710 5 5 3 3 3 3 3 3 3 3 3 3 3 3 3 3 3 3 3	222 2,534 3,439 7 43 57 145 14 42 51 27 25 36 46 239	201 2,647 9 41 39 108 7 43 59 24 53 60 62 184	2,844 2,531 12 51 30 79 4 4 44 555 30 28 37 49 202
	Watson Lake Whitehorse Yukon Beaver Creek Carcross Carmacks Dawson Faro Haines Junction Mayo Old Crow Pelly Crossing Ross River Teslin	396 1,912 3,345 13 80 38 100 3 21 30 31 80 64 18	311 2,049 2,681 4 40 49 75 7 7 16 28 8 8 113 64 30	259 2,209 2,628 4 57 5 61 7 24 30 23 101 63 28	259 2,176 2,890 7 46 6 6 2 89 17 25 30 25 30 25 80 51 33	294 2,404 3,660 5 5 6 7 92 14 22 61 28 89 36 21	240 2,380 3,661 3 63 52 110 9 38 52 39 89 89 37 38	222 2,608 3,710 5 5 33 3 3 3 3 3 3 3 16 45 56 33 1 71 46 22	222 2,534 3,439 7 43 57 145 14 42 51 27 25 36 46	201 2,647 9 41 108 7 43 59 24 59 24 53 60 62	2,844 2,531 12 51 30 79 4 44 44 55 300 28 37 28 37 49
	Watson Lake Whitehorse Yukon Beaver Creek Carcross Carmacks Dawson Faro Haines Junction Mayo Old Crow Pelly Crossing Ross River Teslin Watson Lake Whitehorse Yukon	396 1,912 3,345 13 80 38 100 3 21 30 31 30 31 80 64 18 275 2,592 460	311 2,049 2,681 4 40 49 75 7 16 28 28 113 64 30 291 1,936 475	259 2,209 2,628 4 57 75 61 7 24 30 23 101 63 28 205 1,950 390	259 2,176 2,890 7 46 6 2 8 9 17 25 30 25 80 25 80 1 33 240 2,185 478	294 2,404 3,660 5 5 6 6 7 92 14 22 61 28 89 36 21 268 2,901 533	240 2,380 3,661 3 63 52 110 9 9 38 52 39 89 37 37 37 37 37 39 9 9 9 38 52 39 9 9 9 37 52 39 89 37 52 39 89 37 52 52 52 100 52 52 100 52 52 100 52 52 100 52 52 52 100 52 52 52 52 52 52 52 52 52 52 52 52 52	222 2,608 3,710 5 53 33 3 3 3 16 45 56 33 71 46 6 22 201 3,046 525	222 2,534 7 43 57 145 51 4 4 27 51 27 52 36 46 239 2,680 399	201 2,647 9 41 39 108 7 43 59 24 59 24 53 60 62 184 2,242 559	2,844 2,531 12 51 30 79 4 4 44 55 30 28 37 49 202 1,910 612
	Watson Lake Whitehorse Yukon Beaver Creek Carcross Carmacks Dawson Faro Haines Junction Mayo Old Crow Pelly Crossing Ross River Teslin Watson Lake Whitehorse Yukon Beaver Creek	396 1,912 3,345 13 80 38 100 3 3 21 30 30 31 80 64 18 275 2,592 2,592 460 6	311 2,049 2,681 4 40 49 75 7 7 6 6 28 28 113 64 30 291 1,936 475 2	259 2,209 2,628 4 57 75 6 1 7 24 30 23 101 6 3 28 205 1,950 390 0	259 2,176 2,890 7 46 6 2 8 9 17 25 30 25 80 5 1 33 240 2,185 478 2 2	294 2,404 3,660 5 5 56 67 92 14 22 61 28 89 36 21 268 2,901 533 1	240 2,380 3,661 3 63 52 110 9 9 38 52 39 89 37 37 8 9 37 37 3 9 9 2,934 10 7 2,934	222 2,608 3,710 5 3 3 3 3 8 3 3 4 6 45 5 5 6 3 3 71 46 22 201 3,046 525 3	222 2,534 3,439 7 43 57 145 14 42 1 4 27 52 36 46 239 2,680 399 1	201 2,647 9 108 7 43 59 24 53 60 62 184 2,242 559 3	2,844 2,531 12 51 30 79 4 4 4 4 4 4 55 30 28 37 49 202 1,910 612 1
	Watson Lake Whitehorse Yukon Beaver Creek Carcross Carmacks Dawson Faro Haines Junction Mayo Old Crow Pelly Crossing Ross River Teslin Watson Lake Whitehorse Yukon Beaver Creek Carcross	396 1,912 3,345 13 80 38 100 3 21 30 31 80 64 18 275 2,592 2,592 460 6 14	311 2,049 2,681 4 40 9 9 75 7 16 28 8 113 64 30 291 1,936 475 2 32	259 2,209 2,628 4 57 5 61 7 24 30 0 23 101 63 28 205 1,950 390 0 13	259 2,176 2,890 7 6 6 2 89 17 25 30 5 5 30 5 5 1 33 240 2,185 240 2,185 2 478 2 15	294 2,404 3,660 5 5 67 92 14 22 61 28 89 36 21 268 2,901 533 1 15	240 2,380 3,661 3 52 110 9 38 52 110 9 38 52 39 9 9 37 38 197 2,934 618 1 24	222 2,608 3,710 5 5 3 3 3 3 3 3 3 3 3 1 6 45 5 6 3 3 71 46 22 201 3,046 525 3 12	222 2,534 3,439 7 43 57 145 14 42 51 7 52 36 46 239 2,680 399 1 1 4	201 2,647 9 41 39 108 7 43 59 24 43 59 24 53 60 62 184 2,242 559 3 16	2,844 2,531 12 51 30 79 4 4 44 4 4 4 4 4 4 55 30 28 37 202 1,910 1,910 612 1 1
	Watson Lake Whitehorse Yukon Beaver Creek Carcross Carmacks Dawson Faro Haines Junction Mayo Old Crow Pelly Crossing Ross River Teslin Watson Lake Whitehorse Yukon Beaver Creek Carcross Carmacks	396 1,912 3,345 13 80 38 100 31 30 31 80 64 18 275 2,592 460 6 14 18	311 2,049 2,681 4 40 9 75 7 7 16 28 8 8 113 64 30 291 1,936 475 2 32 17	259 2,209 2,628 4 57 7 561 7 24 30 23 101 63 28 205 1,950 390 0 13 26	259 2,176 2,890 7 46 6 2 89 17 25 30 25 50 51 33 240 2,185 240 2,185 240 2,185 23	294 2,404 3,660 5 5 6 7 92 14 22 61 28 8 9 36 21 268 2,901 533 1 15 15	240 2,380 3,661 3 52 110 9 38 52 39 9 37 38 197 2,934 618 1 24 24	222 2,608 3,710 5 5 3 3 3 3 3 3 3 3 3 3 3 1 6 45 5 6 6 3 3 71 46 22 201 3,046 525 3 12 25	222 2,534 3,439 7 43 57 145 14 42 51 14 42 51 2,5 36 46 239 2,680 399 1 14 25	201 2,647 9 41 39 108 7 43 59 24 43 59 24 60 62 184 2,242 559 3 16 17	2,844 2,531 12 51 30 79 4 4 44 55 30 202 1,910 612 1 11 9
	Watson Lake Whitehorse Yukon Beaver Creek Carcross Carmacks Dawson Faro Haines Junction Mayo Old Crow Pelly Crossing Ross River Teslin Watson Lake Whitehorse Yukon Beaver Creek Carcross Carmacks Dawson	396 1,912 3,345 13 80 38 100 31 30 31 30 31 30 64 18 2,592 460 6 14 18 35	311 2,049 2,681 4 40 9 75 7 7 16 28 28 28 28 30 291 1,936 1,936 475 2 2 32 17 22	259 2,209 2,628 4 57 5 61 7 24 30 23 101 63 28 205 1,950 390 0 13 26 16	259 2,176 2,890 7 46 89 17 25 30 25 30 25 50 51 33 240 2,185 240 2,185 240 2,185 240 2,185 23 36	294 2,404 3,660 5 56 67 92 14 22 61 28 89 36 21 268 2,901 533 1 15 55 25	240 2,380 3,661 3 63 52 110 9 38 52 39 83 37 37 38 197 2,934 618 1 24 24 31	222 2,608 3,710 5 5 3 3 3 8 3 16 45 5 6 33 1 7 1 4 6 22 201 3,046 525 3 2 25 24	222 2,534 7 43 7 145 14 42 51 27 25 36 46 239 2,680 399 1 14 25 33	201 2,647 9 41 39 108 7 43 59 24 43 59 24 53 60 62 184 2,242 559 3 16	2,844 2,531 12 51 30 79 4 4 44 4 4 4 4 4 4 55 30 28 37 202 1,910 1,910 612 1 1
Code Violations	Watson Lake Whitehorse Yukon Beaver Creek Carcross Carmacks Dawson Faro Haines Junction Mayo Old Crow Pelly Crossing Ross River Teslin Watson Lake Whitehorse Yukon Beaver Creek Carcross Carmacks Dawson Faro	396 1,912 3,345 13 80 38 100 3 3 21 30 31 21 30 31 80 64 18 275 2,592 2,592 460 6 14 18 35 1	311 2,049 2,681 4 40 49 75 7 16 28 28 113 64 30 291 1,936 475 2 32 32 7 7 22 33	259 2,209 2,209 4 57 7 5 61 7 7 24 30 23 101 63 28 205 1,950 390 0 390 0 31 3 26 6 16 3	259 2,176 2,890 7 46 2 89 17 25 30 25 80 25 51 33 240 2,185 2,185 2,185 2,185 2,185 2,196 2,196 2,5 3,00 2,5 5,176 2,5 3,00 2,5 5,176 2,5 2,6 2,6 2,6 2,6 2,6 2,6 2,6 2,6 2,6 2,6	294 2,404 3,660 5 56 67 92 14 22 61 28 89 6 21 268 2,901 533 1 15 55 8	240 2,380 3,661 3 63 52 10 9 38 52 39 89 9 38 52 39 89 9 37 38 197 2,934 618 1 24 24 31 6	222 2,608 3,710 5 5 3 3 3 8 3 8 3 16 45 5 6 33 7 1 2 201 3,046 525 3 12 201 3,046	222 2,534 7 43 57 145 14 42 51 27 52 56 6 6 6 6 239 2,680 399 1 14 42 533 33 3	201 2,647 9 41 39 108 7 43 59 24 43 59 24 43 59 24 53 60 62 184 2,242 559 3 16 7 2,242 4	2,844 2,531 12 51 30 79 4 4 44 55 30 202 1,910 612 1 11 9
	Watson Lake Whitehorse Yukon Beaver Creek Carcross Carmacks Dawson Faro Haines Junction Mayo Old Crow Pelly Crossing Ross River Teslin Watson Lake Whitehorse Yukon Beaver Creek Carcross Carmacks Dawson Faro Haines Junction	396 1,912 3,345 13 80 38 100 3 21 30 31 80 64 18 275 2,592 2,592 460 6 14 18 35 1 1 7	311 2,049 2,681 4 40 49 75 7 16 28 28 113 64 30 291 1,936 475 2 32 17 2 32 17 22 318	259 2,209 2,209 4 57 75 6 1 7 24 30 23 101 6 3 28 205 1,950 390 0 13 326 6 16 3 22 390 0	259 2,176 2,890 7 46 6 2 89 17 25 30 25 80 25 80 25 80 25 80 25 80 25 80 2,185 23 33 240 2,185 2,176	294 2,404 3,660 5 56 67 92 14 22 61 28 89 6 21 268 2,901 533 1 15 55 8 8 8 8 8	240 2,380 3,661 3 63 52 10 9 38 52 39 89 37 37 38 197 2,934 618 1 24 24 24 31 6 15	222 2,608 3,710 5 5 3 3 3 3 3 3 3 16 45 5 6 33 71 6 22 201 3,046 525 3 12 255 3 12 25 24 8 20	222 2,534 7 43 57 145 14 42 51 27 52 6 36 46 239 2,680 399 1 14 25 33 3 3 10	201 2,647 9 41 39 108 7 43 59 24 43 59 24 59 24 59 24 53 60 62 184 2,242 559 3 16 77 22 4 8	2,844 2,844 12 51 30 79 4 4 44 55 30 28 37 28 37 28 37 202 1,910 612 1 11 9 32 2 3 13
Code Violations	Watson Lake Whitehorse Yukon Beaver Creek Carcross Carmacks Dawson Faro Haines Junction Mayo Old Crow Pelly Crossing Ross River Teslin Watson Lake Whitehorse Yukon Beaver Creek Carcross Carmacks Dawson Faro Haines Junction Mayo	396 1,912 3,345 13 80 38 100 3 21 30 31 80 64 18 275 2,592 2,592 460 6 14 18 35 6 14 18 35 1 7 7	311 2,049 2,681 4 40 9 75 7 16 28 8 113 64 30 291 1,936 475 2 32 17 22 37 12 2 31 8 11	259 2,209 2,628 4 57 5 61 7 24 30 23 101 63 28 205 1,950 390 0 13 26 16 32 1,950	259 2,176 2,890 7 46 2 89 17 25 30 25 80 25 51 33 240 2,185 2,185 2,185 2,185 2,185 2,196 2,196 2,5 3,00 2,5 5,176 2,5 3,00 2,5 5,176 2,5 2,6 2,6 2,6 2,6 2,6 2,6 2,6 2,6 2,6 2,6	294 2,404 3,660 5 5 6 7 92 14 22 14 22 14 28 89 36 21 268 2,901 533 1 15 15 25 5 8 8 8 229	240 2,380 3,661 3 52 110 9 38 52 39 89 37 38 197 2,934 618 1 24 24 31 6 15 17	222 2,608 3,710 5 33 33 33 16 45 56 33 71 46 22 201 3,046 22 201 3,046 525 3 12 25 24 8 8 20 13	222 2,534 3,439 7 43 57 145 14 42 51 27 52 36 46 239 2,680 2,680 1 1 4 25 33 3 10 0 16	201 2,647 9 41 39 108 7 43 59 24 43 59 24 43 59 24 53 60 62 184 2,242 559 3 16 7 2,242 4	2,844 2,844 12 51 30 79 44 44 55 30 28 37 49 202 1,910 612 1 11 9 32 3 13 12 12 12 12 12 12 12 12 12 12
Code Violations	Watson Lake Whitehorse Yukon Beaver Creek Carcross Carmacks Dawson Faro Haines Junction Mayo Old Crow Pelly Crossing Ross River Teslin Watson Lake Whitehorse Yukon Beaver Creek Carcross Carmacks Dawson Faro Haines Junction Mayo Old Crow	396 1,912 3,345 13 80 38 100 3 21 30 31 80 64 18 275 2,592 2,592 460 6 14 18 35 1 1 7	311 2,049 2,681 4 40 49 75 7 16 28 28 113 64 30 291 1,936 475 2 32 17 2 32 17 22 318	259 2,209 2,209 4 57 75 6 1 7 24 30 23 101 6 3 28 205 1,950 390 0 13 326 6 16 3 22 390 0	259 2,176 2,890 7 46 6 2 89 17 25 30 25 80 25 80 25 80 25 80 25 80 25 80 2,185 23 33 240 2,185 2,176	294 2,404 3,660 5 56 67 92 14 22 61 28 89 6 21 268 2,901 533 1 15 55 8 8 8 8 8	240 2,380 3,661 3 52 110 9 38 52 39 9 37 38 197 2,934 618 1 24 24 24 31 6 5 17 18	222 2,608 3,710 5 5 3 3 3 3 3 3 3 16 45 5 6 33 71 6 22 201 3,046 525 3 12 255 3 12 25 24 8 20	222 2,534 3,439 7 43 57 145 14 42 51 14 42 51 2,680 2,680 399 1 14 25 33 3 10 16 10	201 2,647 9 41 39 108 7 43 59 24 43 59 24 59 24 59 24 53 60 62 184 2,242 559 3 16 77 22 4 8	2,844 2,844 12 51 30 79 4 4 44 55 30 28 37 28 37 28 37 202 1,910 612 1 11 9 32 2 3 13
Code Violations	Watson Lake Whitehorse Yukon Beaver Creek Carcross Carmacks Dawson Faro Haines Junction Mayo Old Crow Pelly Crossing Ross River Teslin Watson Lake Whitehorse Yukon Beaver Creek Carcross Carmacks Dawson Faro Haines Junction Mayo Old Crow Pelly Crossing	396 1,912 3,345 13 80 38 100 3 21 30 31 80 64 18 275 2,592 460 6 14 18 35 1 7 12 7 14	311 2,049 2,681 4 40 9 75 7 16 28 8 113 64 30 291 1,936 475 2 32 17 22 37 12 2 31 8 11	259 2,209 2,628 4 57 7 561 7 24 30 23 101 63 28 205 1,950 390 0 13 26 16 3 12 16 3 12 11 6 21	259 2,176 2,890 7 6 62 89 17 25 30 25 80 51 33 240 2,185 240 2,185 23 36 5 9 9 24	294 2,404 3,660 5 5 67 92 14 22 14 22 14 28 89 36 21 268 2,901 533 1 15 15 25 5 8 8 8 229	240 2,380 3,661 3 52 110 9 38 52 39 89 37 38 197 2,934 618 1 24 24 31 6 15 17	222 2,608 3,710 5 33 33 33 16 45 56 33 71 46 22 201 3,046 22 201 3,046 525 3 12 25 24 8 8 20 13	222 2,534 3,439 7 43 57 145 14 42 51 27 52 36 46 239 2,680 2,680 1 1 4 25 33 3 10 0 16	201 2,647 9 41 39 108 7 43 59 24 43 59 24 53 60 62 184 2,242 559 3 16 17 22 4 18 17	2,844 2,844 12 51 30 79 44 44 55 30 28 37 49 202 1,910 612 1 11 9 32 3 13 12 12 12 12 12 12 12 12 12 12
Code Violations	Watson Lake Whitehorse Vukon Beaver Creek Carcross Carmacks Dawson Faro Haines Junction Mayo Old Crow Pelly Crossing Ross River Teslin Watson Lake Whitehorse Vukon Beaver Creek Carcross Carmacks Dawson Faro Haines Junction Mayo Old Crow Pelly Crossing Ross River	396 1,912 3,345 13 80 38 100 3 21 30 64 18 275 2,592 460 6 14 18 35 1 7 12 7	311 2,049 2,681 4 40 9 75 7 16 28 8 113 64 30 291 1,936 475 2 32 17 22 37 18 38 113 64 30 291 1,936	259 2,209 2,628 4 57 5 61 7 24 30 23 101 63 28 205 1,950 390 0 13 26 16 32 1,950	259 2,176 2,890 7 6 6 2 89 17 25 30 5 5 80 51 33 240 2,185 23 36 5 9 9 24 3	294 2,404 3,660 5 5 6 7 92 14 22 61 28 8 9 36 21 268 2,901 533 1 5 55 8 8 8 9 9 15 55 8 8 9 9 15 15 15 15 15 15 15 15 15 15	240 2,380 3,661 3 52 110 9 38 52 39 8 9 37 37 38 197 2,934 618 1 24 24 31 6 15 17 18 8 11	222 2,608 3,710 5 5 3 3 3 3 3 3 3 3 3 16 45 5 6 3 3 71 46 22 201 3,046 525 3 12 25 24 8 20 13 18	222 2,534 3,439 7 43 57 145 14 42 51 14 42 51 2,680 2,680 399 1 14 25 33 3 10 16 10	201 2,647 9 41 39 108 7 43 59 24 43 59 24 2,43 60 62 184 2,242 559 3 16 17 22 4 8 17 22 4 8 17 3	2,844 2,531 12 51 30 79 79 4 4 44 55 30 28 37 49 202 1,910 612 1 11 9 32 3 13 12 5 5
Code Violations	Watson Lake Whitehorse Yukon Beaver Creek Carcross Carmacks Dawson Faro Haines Junction Mayo Old Crow Pelly Crossing Ross River Teslin Watson Lake Whitehorse Yukon Beaver Creek Carcross Carmacks Dawson Faro Haines Junction Mayo Old Crow Pelly Crossing Ross River Teslin	396 1,912 3,345 13 80 38 100 3 21 30 31 80 64 18 275 2,592 460 6 14 18 35 1 7 12 7 14	311 2,049 2,681 4 40 9 75 7 16 28 8 8 8 113 64 30 291 1,936 475 2 32 17 22 3 18 11 8 11 8	259 2,209 2,628 4 57 7 561 7 24 30 23 101 63 28 205 1,950 390 0 13 26 16 3 12 16 3 12 11 6 21	259 2,176 2,890 7 66 2 89 17 25 30 25 80 51 33 240 2,185 23 36 5 9 24 33 6 5 9 9 4 3 327	294 2,404 3,660 5 5 6 7 92 14 22 61 28 89 36 21 268 2,901 533 1 15 15 25 8 8 29 11 15 15 25 8 8 29 11 15 15 15 15 15 15 15 15 15	240 2,380 3,661 3 52 110 9 38 52 39 9 37 38 197 2,934 618 1 24 24 31 6 5 5 7 7 18 8	222 2,608 3,710 5 5 3 3 3 3 3 1 6 4 5 5 6 3 3 1 2 201 3,046 5 25 24 8 20 3 12 25 24 8 20 31 3 12 25 24 8 3 13 18	222 2,534 7 43 57 145 14 42 51 27 52 36 46 239 2,680 399 1 14 25 33 3 10 16 16	201 2,647 9 41 308 7 43 59 24 43 59 24 43 59 24 2,242 559 3 16 17 22 4 8 17 22 4 18 8 17 3 23	2,844 2,844 2,531 12 51 30 79 4 4 44 55 30 28 28 28 28 28 20 1,910 612 11 9 32 3 13 12 51 12 51 12 12 12 12 12 12 12 12 12 1
Code Violations	Watson Lake Whitehorse Vukon Beaver Creek Carcross Carmacks Dawson Faro Haines Junction Mayo Old Crow Pelly Crossing Ross River Teslin Watson Lake Whitehorse Vukon Beaver Creek Carcross Carmacks Dawson Faro Haines Junction Mayo Old Crow Pelly Crossing Ross River	396 1,912 3,345 13 80 38 100 3 21 30 31 80 64 18 275 2,592 460 6 14 18 35 1 7 12 7 14 8	311 2,049 2,681 4 40 9 75 7 16 28 28 28 28 13 64 30 291 1,936 475 2 32 17 22 32 17 22 3 18 11 8 11 7 7	259 2,209 2,209 4 57 5 61 7 24 30 23 101 63 28 205 1,950 390 0 13 26 16 3 12 16 3 12 11 6 21 6	259 2,176 2,890 7 46 2 89 17 25 30 25 80 51 33 240 2,185 240 2,185 240 2,185 240 2,185 25 23 36 5 9 9 24 478 37 7 7	294 2,404 3,660 5 5 6 7 92 14 22 61 28 89 36 21 268 2,901 533 1 5 55 8 8 8 9 9 15 55 8 8 9 9 15 15 15 15 15 15 15 15 15 15	240 2,380 3,661 3 52 110 9 38 52 39 8 9 37 37 38 197 2,934 618 1 24 24 31 6 15 17 18 8 11	222 2,608 3,710 5 5 3 3 3 3 3 3 3 1 6 45 5 6 3 3 1 1 4 6 22 201 3,046 525 3 12 25 24 8 20 31 2 5 25 24 8 20 31 31 31 31 31 31 31 31 31 31 31 31 31	222 2,534 7 43 7 145 14 42 51 27 25 36 46 239 2,680 399 1 14 25 33 3 10 16 10 16 9	201 2,647 9 41 108 7 43 59 24 4 3 59 24 4 2,242 559 3 16 6 2 184 2,242 559 3 16 17 22 4 18 17 3 23 17	2,844 2,844 12 51 30 79 4 44 55 30 28 37 49 202 1,910 612 1 1 1 1 9 32 3 13 12 51 10 10 10 10 10 10 10 10 10 1

Number of Actual Incidents, by Type of Violation, Yukon Rural RCMP Detachment Areas, 2009 to 2018, cont'd...

		2009	2010	2011	2012	2013	2014	2015	2016	2017 ^r	2018	
	Yukon	277	250	304	234	289	373	339	231	245	201	
	Beaver Creek	7	2	3	4	6	7	1	1	2	2	
	Carcross	11	5	12	4	17	42	12	15	11	15	
	Carmacks	9	3	1	3	2	8	12	9	5	3	
	Dawson	16	15	24	11	3	18	22	13	6	13	
	Faro	6	1	0	2	2	0	0	2	2	2	
Federal Statute	Haines Junction	8	4	2	2	3	5	7	7	5	6	
Violations	Mayo	12	7	6	7	13	15	11	8	31	15	
Violationio	Old Crow	5	9	14	1	8	8	2	5	5	2	
	Pelly Crossing	5	5	13	4	2	1	4	5	3	0	
	Ross River	4	11	7	9	2	3	3	4	5	5	
	Teslin	4	3	2	6	3	1	4	3	9	3	
	Watson Lake	30	31	45	21	30	39	22	14	6	13	
	Whitehorse	160	154	175	160	198	226	239	145	155	122	L

Number of Actual Incidents, All Violation Types, Yukon Rural RCMP Detachment Areas, 2017 to 2018

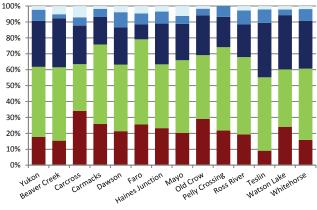
	2017 ^r	2018	Increase/ decrease	% change '17 to '18
Yukon	8,803	8,754	-49	-0.6%
Beaver Creek	59	39	-20	-33.9%
Carcross	199	211	12	6.0%
Carmacks	150	174	24	16.0%
Dawson	337	337	0	0.0%
Faro	46	43	-3	-6.5%
Haines Junction	180	172	-8	-4.4%
Mayo	256	241	-15	-5.9%
Old Crow	113	120	7	6.2%
Pelly Crossing	204	147	-57	-27.9%
Ross River	213	181	-32	-15.0%
Teslin	158	143	-15	-9.5%
Watson Lake	546	593	47	8.6%
Whitehorse	6,342	6,353	11	0.2%

- In 2018, police reported a total of 8,754 criminal incidents in Yukon: 1,563 violent Criminal Code violations; 3,847 property crimes; 2,531 'other' Criminal Code violations; 612 Criminal Code traffic violations; and 201 Federal Statute violations.
- Of the 8,754 criminal incidents in 2018: 17.9% were violent Criminal Code violations; 43.9% were property crimes; 28.9% were 'other' Criminal Code violations; 7.0% were Criminal Code traffic violations; and 2.3% were Federal Statute violations.

Violation Type as a Percentage of Total Number of Actual Incidents, by Yukon Community, 2018

Violent Criminal Code violations
 Other Criminal Code violations
 Federal Statute violations





- Comparing 2018 to 2017, the total number of criminal incidents in Yukon decreased by 49 incidents, or 0.6%. The largest percentage decrease was in Beaver Creek at 33.9%; from 59 incidents in 2017 to 39 incidents in 2018.
- In 2018, property crimes represented the highest proportion of all violations in all Yukon communities (with the exception of Carcross where the proportion was the highest for Violent Criminal Code violations).

The number of actual incidents refers to the total number of incidents reported to the police minus incidents proven to be unfounded following preliminary investigation in any given year. Police- reported statistics may be affected by differences in the way police services deal with minor offences. In some instances, police or municipalities might choose to deal with some minor offences using municipal by-laws or provincial provisions rather than Criminal Code provisions. Differences in Police service's priorities, policies, procedures and enforcement practices may also have an effect.

Source: Statistics Canada data tables 35-10-0177-01 and 35-10-0185-01. Populations are based upon July 1 estimates from Statistics Canada, Demography Division. For more information on the Incident-based Crime Reporting Survey - <u>http://www23.statcan.gc.ca/imdb/p2SV.pl?Function=getSurv</u> ey&lang=en&db=imdb&adm=8&dis=2&SDDS=3302



Department of Finance Yukon Bureau of Statistics Info Sheet no. 78 August 2019 Additional information Government of Yukon Finance Bureau of Statistics (B-4) Box 2703, Whitehorse, Yukon Y1A 2C6 Telephone: (867) 667-5640; Fax: (867) 393-6203 email: <u>ybsinfo @gov.yk.ca</u> website: <u>http://www.eco.gov.yk.ca/stats/ybs.html</u>