Yukon Land and Resource Inventory Bibliographic Index



35

YUKON LAND

AND

RESOURCE INVENTORY

BIBLIOGRAPHIC INDEX

GOVERNMENT OF YUKON, WHITEHORSE, Y.T., APRIL 1979

Prepared by F.F. Slaney & Co. Ltd.

Many individuals assisted with the project direction, literature search and technical review of data; their contributions are gratefully acknowledged.

Map Editors

- D.J. O'Connor, Map Editor, - Cartography Division, Energy, Mines and Resources, Canada
- A.R. Geddes, Map Editor,
 Cartography Division, Energy, Mines and Resources, Canada

Study Team

- F.F. Slaney Environmental Resource Consultants
 - F.F. Slaney, President
 - D.B. Lloyd, Study Team Director,
 Research Director, Physical and Renewable Resource Categories
 - D.M. Morris, Research Director, - Demographic Categories
 - Karl E. Ricker Ltd., Research Director, - Geological Categories
 - T. Campbell, Assistant Manager, Whitehorse Project Office
 - D. Broome, Library research

Technical Assistants:

- A. Bennett, Chief Draftsman
- J. Bradshaw, Mapping Supervision
- L. Johnston, Literature search and mapping
- T. Beaudoin, Literature search and mapping
- A. Beliaeff, Cartographer

Slaney In-House Technical Reviewers:

- T. Jandali
- V. Poulin

- M. Fraker
- J. McDonald

```
<u>Technical Reviewers, Government of Canada and Government</u>
of the Yukon Territory
```

- C. Williams
 - Assistant Manager, Water Resources, Department of Indian and Northern Affairs
- T. Parrottino,
 - Water Resources, Department of Indian and Northern Affairs
- M. Alford, - Water Survey of Canada
- F. Mooney, - Northern Canada Power Commission
- E. Nyland,
 Lands and Forests, Department of Indian and Northern Affairs
- D. Schuler,
 Lands and Forests, Department of Indian and Northern Affairs
- M. Hoefs, - Game Branch, Government of the Yukon Territory
- L. Chambers
 Department of Local Government, Government of the Yukon Territory
- G. Jones - Fisheries Service, Environment Canada
- 0. Sweitzer, - Fisheries Service, Environment Canada
- M. Dennington, - Canadian Wildlife Service
- D. Mossop,
 - Game Branch, Government of the Yukon Territory

- K. Steele,
 - Department of Local Government, Government of the Yukon Territory
- B. Baxter,
 - Mining Recorder
- G. Livingston,
 - Department of Local Government, Government of the Yukon Territory
- R. Graham,
 - Tourism and Information Branch, Government of the Yukon Territory
- D. Hutton,
 - Tourism and Information Branch, Government of the Yukon Territory
- R. Morlan, - National Museum of Man
- D. Craig,
 - Regional Geologist, Non-Renewable Resources, Department of Indian and Northern Affairs
- R. McLeod,
 - Non-Renewable Resources, Department of Indian and Northern Affairs
- B. Sangregret,
 - Renewable Resources, Department of Indian and Northern Affairs
- K. Baker,
 - Department of Highways and Public Works, Government of the Yukon Territory
- B. Harvey, - Parks Canada

Other individuals and agencies whose co-operation is gratefully acknowledged:

```
M. Akehurst, Librarian,
- Geological Survey of Canada, Vancouver
Archer, Cathro & Associates Limited
- Consulting Geological Engineers, Vancouver & Whitehorse
Canadian Stratigraphic Services Limited, Calgary
G.A. Cooke,
- Boreal Institute, University of Alberta
```

- G. Graham, Yukon Archives
- D. Johnson, Yukon Archives
- T. Stalinski, - Oil and Minerals Division, Geological Survey of Canada, Calgary

YUKON LAND AND RESOURCE INVENTORY

BIBLIOGRAPHIC INDEX

TABLE OF CONTENTS

	Subject	Page
1.	Introduction	. 1
1.1	General Information	. 1
2.	Format of the Inventory	. 1
2.1	Subject Categories	. 1
2.2	Subject Groups	. 3
2.3	Topographic Map Areas	. 3
2.4	Atlas of Inventory Maps	. 4
3.	Mapping Scheme	. 4
3.1	Reference Numbers	. 4
3.2	Mapped Studies	. 4
3.3	General Studies Not Mapped	. 5
3.4	Studies Pertaining to the Yukon Territory as a Whole	. 5
3.5	Data Gaps	. 5
	Table 3 - 1 Data Gaps	. 6
4.	Bibliographic Index Book	. 7
4.1	General	. 7
4.2	Bibliographic References	. 7
4.3	Arrangement and Terminology of Bibliographic Entry	. 7
4.4	Unused Study Reference Numbers	. 8

BIBLIOGRAPHIC LISTINGS BY CATEGORIES

1. INTRODUCTION

1.1 General Information

The Yukon Land and Resource Inventory is a bibliographic reference listing resource information for the Yukon Territory in both map and the traditional index book form. The Inventory presents references to published and unpublished research data in a format convenient for use by resource managers, planners, researchers and the interested public.

The information was compiled from federal and territorial government agencies, universities and libraries, and includes references for a wide range of data on renewable resources, non-renewable resources and related human activities. The mapped information is presented as printed overlays on 1:250,000 topographic maps and is cross referenced to the bibliographic index which provides more detailed information on each reference.

2. FORMAT OF THE INVENTORY

2.1 Subject Categories

For convenience and clarity, the data is mapped and listed by 23 broad subject categories. Each category has been assigned a discrete number. These are given in the table below under "category number". Numerical spacing between the broad subject categories has been provided for the purpose of up-dating and adding reference material, if required, in the future.

Subject Categories	<u>Category Number</u>
Physical Resources	
Meteorology	01
Hydrology	02
Bedrock Geology	03
Quaternary Geoscience	04
Pedology	05
Demographic Resources	
Land Status	11
Settlement Patterns	12

Subject Categories	Category	Number
Demographic Resources		
Tourism and Recreation Services	13	
Archaeological Resources	14	
Historic Resources	15	
Transportation	16	
Native Peoples	17	
Non-Renewable Resources		
Economic Minerals	21	
Industrial Surficial Deposits	22	
Oil and Gas	23	
Renewable Resources		
Hydroelectric	31	
Forestry	32	
Vegetation	33	
Agriculture	34	
Fisheries Resources	35	
Ungulates	36	
Furbearers and Large Carnivores	37	
Birds	38	

It should be noted that each bibliographic references is listed on the map margin once only, by the main subject category dealt with in the study. Other subject categories relevant to the particular study are indicated with each entry in the index book. For example, a study conducted by L. Boyer involves a geological investigation of potential dam sites in the Yukon. This study references is listed once only on the margin of a map depicting the Hydroelectric subject category. Boyer's study is also listed in the index book by its main subject category - Hydroelectric; however, since the study has some relevance to Quatenary Geoscience and Bedrock Geology, these subject categories are listed as part of the entry under the heading "Other Subjects". To locate multi-disciplinary study references relating to a specific area then, all subject categories should be inspected.

2.2 Subject Groups

For greater user convenience those subject categories that are related or compatible have been combined into eleven groupings, and are mapped in that combination. These are given below:

Map Set No.	<u>Category Grouping</u>		
1	Ol Meteorology; O2 Hydrology; 31 Hydroelectric		
2	03 Bedrock Geology		
3	04 Quatenary Geoscience; 22 Industrial Surficial		
	Deposits		
4	05 Pedology; 32 Forestry; 33 Vegetation; 34 Agri-		
	culture		
5	11 Land Status		
6	12 Settlement Patterns; 13 Tourism and Recreation		
	Services; 16 Transportation		
7	<pre>14 Archaeological Resources; 15 Historic Resources;</pre>		
	17 Native Peoples		
8	21 Economic Minerals		
9	23 Oil and Gas		
10	35 Fisheries Resources; 38 Birds		
11	36 Ungulates; 37 Furbearers and Large Carnivores		

To distinguish the references grouped together in a map set, each subject category is printed on the topographic maps in a separate colour and identified by the appropriate category number. For example, study references specific to Historic Resources are printed in orange in Map Set Number 7 and further identified by category number 15; Archaeological Resources are printed in purple and further identified by category number 14.

2.3 <u>Topographic Map Areas</u>

The Yukon Territory is mapped on 46 sheets of the National Topographic Series, scale 1:250,000. The map sheet (95B) which includes about 20 square miles of the Yukon Territory bordering the Northwest Territories and B.C. has been omitted.

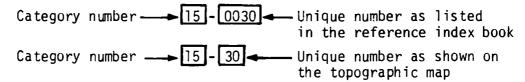
2.4 Atlas of Inventory Maps

Maps for all category groups and NTS areas may be acquired in single sheets or as sets of the complete Inventory bound in three volumes. Volume I contains maps from 60° to 62° N latitude; Volume II, 62° to 65° N latitude; Volume III, 65° to 70° N latitude.

3. MAPPING SCHEME

3.1 Study Reference Numbers

In the Yukon Land and Resources Inventory each bibliographic reference within a subject category has been assigned a unique number to separate it from other references in the same category. This unique number (or "study reference number") is utilized to cross reference information detailed in the bibliographic index book and information depicted on the topographic maps. In the bibliographic index book however, the unique number contains six digits to accommodate a computer format, while on the topographic maps the number has been abbreviated for simplicity as in the following example:



The above study reference numbers refer to the 30th bibliographic reference listed in Category 15, Historic Resources. References are listed numerically, not alphabetically.

3.2 Mapped Studies

On the topographic maps the boundaries of study areas are only depicted when they pertain to definable geographic areas. For studies referring to a corridor along a highway or waterway; a standardized four-mile wide corridor has been used (approximately 6.5 kilometers).

Each study area on the map face is labelled with the unique number and listed in the map margin with the author's name, date of publication and an abbreviated report title. For the full details of the mapped study reference refer to the bibliographic index book.

3.3 General Studies Not Mapped

Studies general to a mapsheet are not mapped but rather are listed in the map margin under the heading of "General Studies Not Mapped". In addition, other studies not mapped include those referring to communities or specific geographic features such as rivers or mountains. These too however, are listed under appropriate headings in the map margin. Wherever possible, references have been listed by geographic area within the subject categories.

3.4 Studies Pertaining to the Yukon Territory as a Whole

Many reports identified in the Inventory deal with the entire Yukon, especially those within the demographic categories. Details of references for studies general to the Yukon are listed only in the bibliographic index book. In some categories, portions or chapters of general studies are mapped, thus a report may be considered both general to the territory and site-specific.

3.5 Data Gaps

For some topographic mapsheets no specific studies were compiled within certain subject categories. When map face information is entirely lacking for a Category Grouping, the topographic base map has been omitted, but an explanatory sheet which includes studies general to the area is inserted to note the gap in information.

The following table (Table 3-1) identifies Category Groupings in which study information is entirely lacking and as a consequence, the topographic maps are omitted from the Inventory.

YUKON LAND AND RESOURCE INVENTORY - DATA GAPS

Topographic Base Maps omitted for the following map sheets:

<u>Category Set</u>	Base Maps Omitted
 Meteorology/Hydrology/ Hydroelectric 	95E 106B 106C 116J/K
2. Bedrock Geology	Nil
3. Quaternary Geoscience/ Industrial Surficial Deposits	95E 105P 106B 106C
4. Pedology/Forestry/Veg- etation/Agriculture	Nil
5. Land Status	Nil
6. Settlement Patterns/ Tourism and Recreational Resources/Transportation	95C 95E 105I 105P 106B 117B
7. Archaeological Resources/ Historic Resources/Native Peoples	95C 95D 95E 105B 105I 105J 105P 106B 106F 116A 116H
8. Economic Minerals	Nil
9. Oil and Gas	95E 105B 105C 105F 105G 105H 105I 105J 105K 105L 105M 105N 105O 105P 106B 106C 106D 115A 115B/C 115G/F 115J/K 1150/N 115P 116A 116B/C
10. Fisheries Resources/ Birds	95D 95E 105I 105N 105O 105P 106B 106C 106F
11. Ungulates/Furbearers and Large Carnivores	Nil

4. BIBLIOGRAPHIC INDEX BOOK

4.1 General

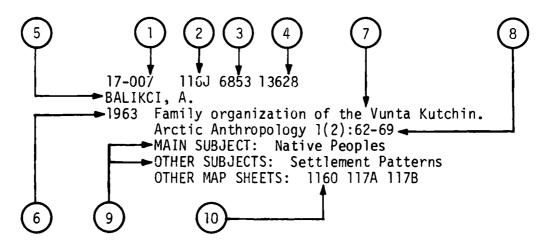
The bibliographic index book contains in excess of three thousand bibliographic entries which are organized to correspond with the Map Set Numbers and Category Groupings, previously identified on page 3. The entries may be acquired separately by subject category or as a complete bound set of all subject categories.

4.2 **Bibliographic References**

Entries in the bibliographic index book are arranged numerically by their study reference number. As indicated on page 4, this unique number cross references the index book to the topographic maps. In addition, each bibliographic entry includes latitude and longitude parameters and map sheet number(s) to provide a geographic reference.

4.3 Arrangement and Terminology of Bibliographic Entry

Depicted below is a self-explanatory diagram which identifies the components of a typical entry in the bibliographic index book.



- 1 Study Reference Number
- 2 NTS Map Sheet Number
- 3 Latitude
- 4 Longitude
- 5 Author


- 6 Publication Date
- 7 Title
- 8 Bibliographic Citation
- 9 Primary and Secondary Subject Categories
- 10 Geographic Area

It should be noted that map sheets in (2) and (10) are always listed numerically/alphabetically.

In addition, studies which refer to the Yukon Territory as a whole, or refer to general treatments of a subject without well-defined boundaries, are designated as "ALL" in $\begin{pmatrix} 2 \\ 0 \end{pmatrix}$ and $\begin{pmatrix} 10 \\ 0 \end{pmatrix}$ of the bibliographic entry. Latitude and longitude identified in $\begin{pmatrix} 3 \\ 0 \end{pmatrix}$ and $\begin{pmatrix} 4 \\ 4 \end{pmatrix}$ are measured in the nearest minute and refer to the most northerly extent of the study boundary.

4.4 Unused Study Reference Numbers

After a detailed review of the bibliographic index, it was discovered some entries were either duplicated or irrelevant. In such cases, the term "VOID" has been assigned to accompany the unique numbers and all other information is omitted. These unused numbers may be reassigned to references when updating of the bibliographic index book is undertaken.



YUKON LAND AND RESOURCE INVENTORY

BIBLIOGRAPHIC INDEX BOOK

SUBJECT CATEGORY 01 METEOROLOGY

GOVERNMENT OF THE YUKON TERRITORY

Canada Copyrights Reserved 1977

01-0001 105A 6404 13926 ASTON, D. 1969 Growing degree-day normals above 42°F. - based on the period 1953-1967. Canada, Dept. of Transport, Meteorological Branch CDS 3-69, Toronto. MAIN SUBJECT: Meteorology OTHER SUBJECTS: Nil OTHER MAP SHEETS: 105C 105D 105M 116B 01-0002 105D 6045 13939 BENJEY, W.G. 1969 Climatological investigations in the Icefield Ranges, summer, 1965; Part 1: upper air wind patterns. Arctic Institute of North America Research Paper No. 54. 50 pp. Also In Icefield Ranges Research Project, Scientific Results, Vol. 2. American Geographical Society, Arctic Institute of North America, pp. 3-16, 1970. MAIN SUBJECT: Meteorology OTHER SUBJECTS: Nil OTHER MAP SHEETS: 115B 01-0003 115B 6120 13820 BENJEY, W.G. 1970 Climatological observations in the St. Elias Mountains, May-August, 1969. Icefield Ranges Research Project. High Mountain Environment Project, Technical Report No. 5. Arctic Institute of North America, Research Paper No. 58. 151 pp. MAIN SUBJECT: Meteorology OTHER SUBJECTS: Nil OTHER MAP SHEETS: 115G 01-0004 115G 6101 13826 BENJEY, W.G. 1974 The comparative energy balances over a broken spruce forest and clearing, Kluane Lake, 1970-1971. Ph.D. thesis, University of Michigan. Also In Icefield Ranges Research Project, Scientific Results, Vol. 4. American Geographical Society, Arctic Institute of North America, pp. 97-107, 1974. MAIN SUBJECT: Meteorology OTHER SUBJECTS: Vegetation OTHER MAP SHEETS: Nil

```
01-0005 115B 6101 13826
BENJEY, W.G.
1974 The effects of forest fire smoke on insolation in the
      St. Elias Mountains. Icefield Ranges Research Project,
      Scientific Results, Vol. 4. American Geographical
      Society, Arctic Institute of North America, pp. 129-
      131.
      MAIN SUBJECT: Meteorology
      OTHER SUBJECTS: Nil
      OTHER MAP SHEETS: 115G
01-0006 115G 6101 13826
BENJEY, W.G.
1974 Seasonal radiation balance trends over a broken subarctic
      spruce forest and clearing, Kluane Lake, 1970-1971.
      Icefield Ranges Research Project, Scientific Results,
      Vol. 4. American Geographical Society, Arctic Institute
      of North America, pp. 89-96. See also Ph.D. Thesis, Univer-
      sity of Michigan, 1974, 150 pp.
     MAIN SUBJECT: Meteorology
      OTHER SUBJECTS: Vegetation
      OTHER MAP SHEETS: Nil
01-0007 105A 6404 13926
BOUGHNER, C.C., et al.
1956 Climatic summaries for selected meteorological stations
      in Canada. Vol. 3, frost data. Canada, Dept. of
      Transport, Meteorological Division, Toronto.
     MAIN SUBJECT: Meteorology
      OTHER SUBJECTS: Nil
      OTHER MAP SHEETS: 105C 105D 105H 105M 115A 115H 115J
                         116B
01-0008 105D 6043 13504
BOUGHNER, C.C., M.K. THOMAS
1967 The climate of Canada. Canada, Dept. of Transport,
     Meteorological Branch, Air Services, Toronto.
     MAIN SUBJECT: Meteorology
      OTHER SUBJECTS: Nil
      OTHER MAP SHEETS: Nil
01-0009 105A 6935 14011
BOYD, D.W.
1973 Normal freezing and thawing degree-days for Canada
      1931-1960. Canada, Dept. of the Environment, Atmos-
      pheric Environment Service CLI 4-73, Toronto.
     MAIN SUBJECT: Meteorology
      OTHER SUBJECTS: Nil
      OTHER MAP SHEETS: 105C 105D 105M 115A 115H 115I 115J
                         116B 117A 117C 117D
```

```
01-0010 095C 6940 14100
BURNS, B.M.
1973 The climate of the Mackenzie Valley, Beaufort Sea,
      Vol. 1. Climatological Studies No. 24. Canada, Dept.
      of the Environment, Atmospheric Environment Service,
      Toronto.
      MAIN SUBJECT: Meteorology
      OTHER SUBJECTS: Nil
      OTHER MAP SHEETS:
                        095D 095E 105G 105H 105I 105J 105K
                         105M 105N 1050 105P 106B 106C 106D
                         106E 106F 106K 106L 116A 116G 116H
                         116I 116J 1160 116P 117A 117B 117C
                         117D
01-0011 095D 6246 14100
CAMERON, H., C.E. THOMPSON
1953 A few notes on weather in the Whitehorse region. Canada,
      Dept. of Transport, Meteorological Service Circular 2318,
      TEC-155, Local Forecast Study No. 22, Whitehorse District.
      17 pp.
      MAIN SUBJECT: Meteorology
      OTHER SUBJECTS: Nil
      OTHER MAP SHEETS: 105A 105B 105C 105D 105E 105F 115A
                         115G 115H 115J
01-0012 105A 6404 13920
CANADA, ATMOSPHERIC ENVIRONMENT SERVICE
n.d. Meteorological data from forestry lookout stations.
      Unpublished data. Canada, Dept. of the Environment,
      Atmospheric Environment Service, Whitehorse.
      MAIN SUBJECT: Meteorology
      OTHER SUBJECTS: Nil
      OTHER MAP SHEETS:
                        105D 105H 105K 115A 115I 115J 115P
                         116B
01-0013 105A 6647 13620
CANADA, ATMOSPHERIC ENVIRONMENT SERVICE
      Precipitation data only from unmanned stations in the
n.d.
      Yukon Territory. Unpublished data. Canada, Dept. of
      the Environment, Atmospheric Environment Service,
      Whitehorse.
      MAIN SUBJECT: Meteorology
      OTHER SUBJECTS: Nil
      OTHER MAP SHEETS: 105D 105G 105H 105I 1050 105P 115A
                         115B 115G 116B 116H 116I
```

01-0014 105A 6935 14011 CANADA, ATMOSPHERIC ENVIRONMENT SERVICE n.d. Temperature and precipitation, 1941-1970 - Yukon Territory and Northwest Territories. Canada, Dept. of the Environment, Atmospheric Environment Service, Toronto. MAIN SUBJECT: Meteorology OTHER SUBJECTS: Nil OTHER MAP SHEETS: 105C 105D 105M 115A 115H 115I 115J 116B 117A 117C 01-0015 105D 6043 13504 CANADA, ATMOSPERIC ENVIRONMENT SERVICE n.d. Whitehorse weather forecasting aids. Unpublished report. Canada, Dept. of the Environment, Atmospheric Environment Service, Whitehorse. MAIN SUBJECT: Meteorology OTHER SUBJECTS: Nil OTHER MAP SHEETS: Nil 01-0016 105D 6043 13504 CANADA, ATMOSPHERIC ENVIRONMENT SERVICE 1971 Supplemental heating degree-day normals below 65⁰F. based on the period 1941-1970. Canada, Dept. of the Environment, Atmospheric Environment Service CDS 2-71, Toronto. MAIN SUBJECT: Meteorology OTHER SUBJECTS: Nil OTHER MAP SHEETS: Nil 01-0017 105D 6404 13926 CANADA, ATMOSPHERIC ENVIRONMENT SERVICE 1972 1941-1970 monthly and annual station pressure normals. Canada, Dept. of the Environment, Atmospheric Environment Service CDS 3-72, Toronto. MAIN SUBJECT: Meteorology OTHER SUBJECTS: Nil OTHER MAP SHEETS: 116B 01-0018 105D 6043 13504 CANADA, ATMOSPHERIC ENVIRONMENT SERVICE 1973 Bright sunshine normals and averages, 1941-1970, for stations preparing monthly meteorological summaries. Canada, Dept. of the Environment, Atmospheric Environment Service CDS 4-73, Toronto. MAIN SUBJECT: Meteorology OTHER SUBJECTS: Nil OTHER MAP SHEETS: Nil

01-0019 105A 6935 14011 CANADA, ATMOSPHERIC ENVIRONMENT SERVICE 1973 Canadian normals, volume 1: temperature 1941-1970. Canada, Dept. of the Environment, Atmospheric Environment Service, Toronto. MAIN SUBJECT: Meteorology OTHER SUBJECTS: Nil OTHER MAP SHEETS: 105C 105D 105M 115A 115H 115I 115J 116B 117A 117C 01-0020 105A 6935 14011 CANADA, ATMOSPHERIC ENVIRONMENT SERVICE 1973 Canadian normals, Volume 2: precipitation 1941-1970. Canada, Dept. of the Environment, Atmospheric Environment Service, Toronto. MAIN SUBJECT: Meteorology OTHER SUBJECTS: Nil OTHER MAP SHEETS: 105C 105D 105M 115A 115H 115J 115J 116B 117A 117C 01-0021 115A 6046 13735 CANADA, ATMOSPHERIC ENVIRONMENT SERVICE 1973 Daily agrometeorological data from January 1965 - July 1973. Canada, Dept. of the Environment, Atmospheric Environment Service, Toronto. MAIN SUBJECT: Meteorology OTHER SUBJECTS: Agriculture OTHER MAP SHEETS: Nil 01-0022 116B 6404 13926 CANADA, ATMOSPHERIC ENVIRONMENT SERVICE 1973 Hourly data summaries - No. 97, Dawson (January 1962 -December 1971). Canada, Dept. of the Environment, Atmospheric Environment Service, Toronto. MAIN SUBJECT: Meteorology OTHER SUBJECTS: Nil OTHER MAP SHEETS: Nil 01-0023 105A 6734 13950 CANADA, ATMOSPHERIC ENVIRONMENT SERVICE 1974 Whitehorse annual meteorological summary 1974; long term records 1942-1974. Canada, Dept. of the Environment, Atmospheric Environment Service, Whitehorse. MAIN SUBJECT: Meteorology OTHER SUBJECTS: Nil OTHER MAP SHEETS: 105B 105C 105D 105E 105F 105J 105K 105L 105M 115A 115G 115I 115J 115P 116B 116I 1160

```
01-0024 105A 6404 13926
CANADA, ATMOSPHERIC ENVIRONMENT SERVICE
1975 Canadian normals, volume 3: wind, 1955-1972. Canada,
      Dept. of the Environment, Atmospheric Environment
      Service, Toronto.
      MAIN SUBJECT: Meteorology
      OTHER SUBJECTS: Nil
      OTHER MAP SHEETS: 105C 105D 115G 115H 115J 116B
01-0025 105D 6043 13504
CANADA, ATMOSPHERIC ENVIRONMENT SERVICE
     Monthly bulletin of Canadian upper air data - from
n.d.
      January 1959. Continuous publication. Canada, Dept.
      of the Environment, Atmospheric Environment Service,
      Toronto.
      MAIN SUBJECT: Meteorology
      OTHER SUBJECTS: Nil
      OTHER MAP SHEETS: Nil
01-0026 105D 6043 13504
CANADA, ATMOSPHERIC ENVIRONMENT SERVICE
n.d.
     Monthly radiation summary, from January 1960. Continu-
      ous publication. Canada, Dept. of the Environment,
      Atmospheric Environment Service, Toronto.
      MAIN SUBJECT: Meteorology
      OTHER SUBJECTS: Nil
      OTHER MAP SHEETS: Nil
01-0027 095D 695 14011
CANADA, ATMOSPHERIC ENVIRONMENT SERVICE
n.d. Monthly record - meteorological observations in Canada
      from 1841. Continuous publication. Canada, Dept. of
      the Environment, Atmospheric Environment Service,
      Toronto.
      MAIN SUBJECT: Meteorology
      OTHER SUBJECTS: Nil
                         105A 105B 105C 105D 105E 105F 105G
      OTHER MAP SHEETS:
                         105H 105I 105J 105K 105L 105M 1050
                         105P 115A 115B 115G 115H 115I 115J
                         1150 115P 116A 116B 116G 116H 116I
                         1160 117A 117C 117D
```

01-0028 105A 6404 13923 CANADA, ATMOSPHERIC ENVIRONMENT SERVICE 1975 On-going agricultural-meteorological study of the Yukon. Canada, Dept. of the Environment, Atmospheric Environment Service, Whitehorse. MAIN SUBJECT: Meteorology OTHER SUBJECTS: Agriculture OTHER MAP SHEETS: 105B 105C 105D 115A 115I 115P 116B 01-0029 115A 6046 13735 CANADA, DEPARTMENT OF AGRICULTURE 1964 Evaporation measurements of Research Branch stations. Canada, Dept. of Agriculture Publication no. 1210, Ottawa. MAIN SUBJECT: Meteorology OTHER SUBJECTS: Nil OTHER MAP SHEETS: Nil 01-0030 105D 6043 13504 CANADA, DEPARTMENT OF NATIONAL HEALTH AND WELFARE 1968 Data from radiation protection programs, Vol. 6. Canada, Dept. of National Health and Welfare, Radiation Protection Division, Ottawa. MAIN SUBJECT: Meteorology OTHER SUBJECTS: Nil OTHER MAP SHEETS: Nil 01-0031 105D 6043 13504 CANADA, ENVIRONMENTAL PROTECTION SERVICE 1975 Air quality data for Whitehorse, Sept. 1973 to date. Unpublished data. Canada, Dept. of the Environment, Environmental Protection Service, Pacific Region, Whitehorse. MAIN SUBJECT: Meteorology OTHER SUBJECTS: Nil OTHER MAP SHEETS: Nil 01-0032 105D 6043 13504 CANADA, ENVIRONMENTAL PROTECTION SERVICE 1975 Carbon monoxide, for Whitehorse. Unpublished data, January 1974 - April 1974; November 1974 - April 1975. Canada, Dept. of the Environment, Environmental Protection Service, Air Pollution Control Directorate, Ottawa. MAIN SUBJECT: Meteorology OTHER SUBJECTS: Nil OTHER MAP SHEETS: Nil

N

01-0033 105D 6043 13504 CANADA, ENVIRONMENTAL PROTECTION SERVICE 1975 Temperatures, wind speed and direction for downtown Whitehorse, November 1974 to April 1975. Unpublished data, R. LaFleur source inventory. Canada, Dept. of the Environment, Environmental Protection Service, Air Pollution Control Directorate, Ottawa. MAIN SUBJECT: Meteorology OTHER SUBJECTS: Nil OTHER MAP SHEETS: Nil 01-0034 105A 6404 13926 CANADA, METEOROLOGICAL BRANCH 1960 Winter snowfall averages and extremes at synoptic observing stations. Canada, Dept. of Transport, Meteorological Branch CDS 3-60, Toronto. MAIN SUBJECT: Meteorology OTHER SUBJECTS: Nil OTHER MAP SHEETS: 105C 105D 105M 115H 115J 116B 01-0035 095D 6935 14011 CANADA, METEOROLOGICAL BRANCH 1961 Greatest precipitation recorded on any one observation day, 1941-1960, Yukon and Northwest Territories. Canada, Dept. of Transport, Meteorological Branch CDS 8-61, Toronto. MAIN SUBJECT: Nil OTHER SUBJECTS: Nil OTHER MAP SHEETS: 105A 105C 105D 105H 105M 115A 115H 115I 115J 116B 1160 117C 117D 01-0036 115J 6222 14024 CANADA, METEOROLOGICAL BRANCH - 1963 Wind chill. Canada, Dept. of Transport, Meteorological Branch CDS 1-63, Toronto. MAIN SUBJECT: Meteorology OTHER SUBJECTS: Nil OTHER MAP SHEETS: Nil 01-0037 105D 6046 13735 CANADA, METEOROLOGICAL BRANCH 1964 Bright sunshine normals and averages based on 1931-1960. Canada, Dept. of Transport, Meteorological Branch, CDS 2-64, Toronto. MAIN SUBJECT: Meteorology OTHER SUBJECTS: Nil OTHER MAP SHEETS: 115A

01-0038 105A 6404 13926 CANADA, METEOROLOGICAL BRANCH 1964 Heating degree-day normals below 65⁰F., based on the period 1931-1960. Canada, Dept. of Transport, Meteorological Branch CDS 5-64, Toronto. MAIN SUBJECT: Meteorology OTHER SUBJECTS: Nil OTHER MAP SHEETS: 105D 105L 105M 115A 115H 115J 116B 01-0039 105A 6935 14011 CANADA, METEOROLOGICAL BRANCH 1965 Precipitation normals for the Yukon and Northwest Territories. Canada, Dept. of Transport, Meteorological Branch CDS 12-65, Toronto. MAIN SUBJECT: Meteorology OTHER SUBJECTS: Nil OTHER MAP SHEETS: 105C 105D 105M 115A 115H 115I 115J 116B 1160 117A 117C 01-0040 117A 6935 14011 CANADA, METEOROLOGICAL BRANCH 1966 Temperature and precipitation data from DEW Line stations. Canada, Dept. of Transport, Meteorological Branch CDS 5-66, Toronto. MAIN SUBJECT: Meteorology OTHER SUBJECTS: Nil OTHER MAP SHEETS: 117C 117D 01-0041 105D 6043 13504 CANADA, METEOROLOGICAL BRANCH 1967 Hourly data summaries - No. 10, Whitehorse (January 1957 - December 1966). Canada, Dept. of Transport, Meteorological Branch, Toronto. MAIN SUBJECT: Meteorology OTHER SUBJECTS: Nil OTHER MAP SHEETS: Nil 01-0042 VOID 01-0043 105A 6404 13926 CANADA, METEOROLOGICAL BRANCH 1968 Climatic normals, Volume 3: sunshine, cloud, pressure and thunderstorms. Canada, Dept. of Transport, Meteorological Branch, Toronto. MAIN SUBJECT: Meteorology OTHER SUBJECTS: Nil OTHER MAP SHEETS: 105C 105D 105M 115A 115H 115J 116B

01-0044 105A 6404 13926 CANADA, METEOROLOGICAL BRANCH 1968 Climatic normals, volume 4: humidity. Canada, Dept. of Transport, Meteorological Branch, Toronto. MAIN SUBJECT: Meteorology OTHER SUBJECTS: Nil OTHER MAP SHEETS: 105C 105D 105M 115H 115J 116B 01-0045 105A 6007 12849 CANADA, METEOROLOGICAL BRANCH 1968 Hourly data summaries - No. 60, Watson Lake (January 1957 - December 1966). Canada, Dept. of Transport, Meteorological Branch, Toronto. MAIN SUBJECT: Meteorology OTHER SUBJECTS: Nil OTHER MAP SHEETS: Nil 01-0046 095D 6935 14011 CANADA, METEOROLOGICAL BRANCH 1970 Climatological station data catalogue - Yukon and Northwest Territories. Canada, Dept. of Transport, Meteorological Branch CLI 3-70, Toronto. MAIN SUBJECT: Meteorology OTHER SUBJECTS: Nil OTHER MAP SHEETS: 105A 105B 105C 105D 105E 105F 105H 105I 105J 105K 105L 105M 1050 115A 115F 115G 115H 115I 115J 225P 116A 116B 1160 117A 117C 117D 01-0047 117A 6940 14100 CANALOG LOGISTICS LIMITED, CANADIAN PACIFIC CONSULTING SERVICES LTD. 1974 Relevant considerations. In Arctic oil and gas by rail. Volume V. For Transportation Development Agency, Ministry of Transport, Ottawa. MAIN SUBJECT: Meteorology OTHER SUBJECTS: Nil OTHER MAP SHEETS: 117C 117D 01-0048 116B 6935 13852 CHAMBERS, E.J. 1907 Canada's fertile northland. Government Printing Bureau, Ottawa. MAIN SUBJECT: Meteorology OTHER SUBJECTS: Nil OTHER MAP SHEETS: 117D

01-0049 105D 6043 13504 CUDBIRD, B.S.V. 1964 Diurnal averages of wind, atmospheric pressure and temperature at selected Canadian stations. Canada, Dept. of Transport, Meteorological Branch Circular 4114 - CLI-33, Toronto. MAIN SUBJECT: Meteorology OTHER SUBJECTS: Nil OTHER MAP SHEETS: Nil 01-0050 115B 6101 13826 HAVENS, J.M., D.E. SAARELA 1964 Exploratory meteorology in the St. Elias Mountains, Yukon, Canada. Weather 19(11):342-352. Also In Icefield Ranges Research Project, Scientific Results, Vol. 1. American Geographical Society, Arctic Institute of North America, 1969. MAIN SUBJECT: Meteorology OTHER SUBJECTS: Nil OTHER MAP SHEETS: 115G 01-0051 115B 6101 13826 HAVENS, J.M. 1968 Meteorology 1963, Icefield Ranges Research Project, St. Elias Mountains, Yukon Territory, Canada. Privately printed. 133 pp. MAIN SUBJECT: Meteorology OTHER SUBJECTS: Nil OTHER MAP SHEETS: 115G 01-0052 105A 6404 13926 HEMMERICK, G.M. 1971 Mean monthly and annual days with fog 1941-1970. Canada, Dept. of the Environment, Atmospheric Environment Service CDS 9-71, Toronto. MAIN SUBJECT: Meteorology OTHER SUBJECTS: Nil OTHER MAP SHEETS: 105C 105D 105M 115H 115J 116B 01-0053 105A 6935 14011 HEMMERICK, G.M., G.R. KENDALL 1972 Frost data 1941-1970. Canada, Dept. of the Environment, Atmospheric Environment Service CLI 5-72, Toronto. MAIN SUBJECT: Meteorology other subjects; Nil OTHER MAP SHEETS: 105C 105D 105M 115A 115H 115J 115J 116B 117A 117C

01-0054 105A 6404 13925 KENDREW, W.G., D.P. KERR 1955 The climate of British Columbia and the Yukon Territory. Canada, Dept. of Transport, Meteorological Division, Toronto, 222 pp. MAIN SUBJECT: Meteorology OTHER SUBJECTS: Nil OTHER MAP SHEETS: 105C 105D 105H 105M 115H 115J 116B 01-0055 115B 6101 13826 KOLBERG, D.W. 1974 Basic map-patterns and mountain weather, St. Elias Mountains, Yukon and Alaska. Icefield Ranges Research Project, Scientific Results, Vol. 4. American Geographical Society, Arctic Institute of North America, pp. 133-142, 1974. See also Presentation Abstracts, 1973, University of Michigan. See also Kolberg, D.W., A.J. Brazel, Arctic Institute of North America, Research Paper No. 59, 1969, 169 pp. MAIN SUBJECT: Meteorology OTHER SUBJECTS: Nil OTHER MAP SHEETS: 115G 01-0056 1158 6023 13954 LOUGEAY, R. 1969 Microclimatological studies over the Seward Glacier snow pack. Arctic Institute of North America Research Paper No. 54, pp. 151-162. Also In Icefield Ranges Research Project, Scientific Results, Vol. 2. American Geographical Society, Arctic Institute of North America, pp. 12-26, 1970. MAIN SUBJECT: Meteorology OTHER SUBJECTS: Nil OTHER MAP SHEETS: Nil 01-0057 1156 6115 14009 LOUGEAY, R. 1972 Patterns of surface temperature in the alpine-periglacial environment as determined by radiometric measurements. Icefield Ranges Research Project, Scientific Results, Vol. 3. American Geographical Society, Arctic Institute of North America, pp. 163-176, 1972. See also Ph.D. Thesis, University of Michigan, 1971. MAIN SUBJECT: Meteorology OTHER SUBJECTS: Nil OTHER MAP SHEETS: Nil

01-0058 1150 6404 13926 MACOUN, J. 1903 The climate and the flora of the Yukon District. Geological Survey of Canada, Summary Report for 1902-1903, Vol. 15, Pt. A, pp. 38-54. MAIN SUBJECT: Meteorology OTHER SUBJECTS: Vegetation/Agriculture OTHER MAP SHEETS: 116B 01-0059 115B 6101 13826 MARCUS, M.G. 1965 Icefield Ranges climatology program, St. Elias Mountains, Part I, data presentation. Arctic Institute of North America, Research Paper 31-A. Washington, D.C. 109 pp. MAIN SUBJECT: Meteorology OTHER SUBJECTS: Nil OTHER MAP SHEETS: 115G 01-0060 105D 6101 13826 MARCUS, M.G. 1965 Summer temperature relationships along a transect in the St. Elias Mountains, Alaska and Yukon Territory. Man and Earth, University of Colorado Studies, Series in Earth Sciences No. 3:15-30, University of Colorado Press. Also In Icefield Ranges Research Project, Scientific Results, Vol. 1. American Geographical Society, Arctic Institute of North America, pp. 23-31, 1969. Also In Annals of the Association of American Geographers 55(4). Abstract only. MAIN SUBJECT: Meteorology OTHER SUBJECTS: Nil OTHER MAP SHEETS: 115A 115B 115G 01-0061 115B 6101 13826 MARCUS, M.G., et al. 1966 Icefield Ranges climatology program: 1965 data presentation and programming analysis. Arctic Institute of North America, Research Paper 33. Washington, D.C. 11 pp. MAIN SUBJECT: Meteorology OTHER SUBJECTS: Nil OTHER MAP SHEETS: 115G 01-0062 1158 6036 14030 MARCUS, M.G., J.C. LaBELLE 1970 Summer climatic observations at the 5,360 meter level, Mt. Logan, Yukon: 1969-1969. Arctic and Alpine Research 2(2):103-114. Also In Icefield Ranges Research Project, Scientific Results, Vol. 4. American Geographical Society, Arctic Institute of North America, pp. 107-115, 1974. Also In Marcus, M.G., et al. Science and the North, Proceedings of the 19th Alaska Science Conference, Whitehorse, 1968. MAIN SUBJECT: Meteorology OTHER SUBJECTS: Nil OTHER MAP SHEETS: Nil

```
01-0063 115B 6036 14030
MARCUS. M.G.
1974 The high mountain environment project: Chitistone Pass
      region, Alaska and Mount Logan, Yukon. Icefield Ranges
      Research Project, Scientific Results, Vol. 4. American
      Geographical Society, Arctic Institute of North America,
      pp. 1-11.
      MAIN SUBJECT: Meteorology
      OTHER SUBJECTS: Hydrology
      OTHER MAP SHEETS: Nil
01-0064 115B 6120 13820
MARCUS, M.G.
1974 Investigations in alpine climatology: the St. Elias
     Mountains, 1963-1971. Icefield Ranges Research Project,
      Scientific Results, Vol. 4. American Geographical
      Society, Arctic Institute of North America, pp. 13-26.
     MAIN SUBJECT: Meteorology
      OTHER SUBJECTS: Nil
      OTHER MAP SHEETS: 115G
01-0065 1158 6101 13826
MARCUS, M.G., A.J. BRAZEL
1974 Solar radiation measurements at 5365 meters, Mt. Logan,
      Yukon. Icefield Ranges Research Project, Scientific
      Results, Vol. 4. American Geographical Society, Arctic
      Institute of North America, pp. 117-119.
      MAIN SUBJECT: Meteorology
      OTHER SUBJECTS: Nil
      OTHER MAP SHEETS: 115G
01-0066 115B 6056 14034
MEIER, M.F., A. POST
1962 Recent variations in mass net budgets of glaciers in
      western North America. Colloque d'Obergurg1, 10, 9-18,
      9, 1962. Commission des Neiges et Glaces, Association
      Internationale d'Hydrologie Scientifique Union Geodesique
      et Geophysique, pp. 63-77.
      MAIN SUBJECT: Meteorology
      OTHER SUBJECTS: Nil
      OTHER MAP SHEETS: Nil
01-0067 105A 6007 12849
STOBBE, S.T.
1974 Alaska highway rainstorm of July 15-16, 1974. Unpub-
      lished report. Canada, Dept. of the Environment, Atmos-
      pheric Environment Service, Whitehorse.
      MAIN SUBJECT: Meteorology
      OTHER SUBJECTS: Nil
      OTHER MAP SHEETS: Nil
```

01-0068 115A 6046 13735 STOBBE, S.T. 1974 Occurrence of strong southwesterly winds in the Southwestern Yukon (Shawak Valley), April 24, 1974. Unpublished report. Canada, Dept. of the Environment, Atmospheric Environment Service, Whitehorse. MAIN SUBJECT: Meteorology OTHER SUBJECTS: Nil OTHER MAP SHEETS: Nil 01-0069 1050 6315 13000 STOBBE, S.T. 1975 Tsichu River Airport study (Mactung, N.W.T.). Unpublished report. Canada, Dept. of the Environment, Atmospheric Environment Service, Whitehorse. MAIN SUBJECT: Meteorology OTHER SUBJECTS: Nil OTHER MAP SHEETS: Nil 01-0070 105C 6404 13926 SWAMI, K. 1974 An analysis of selected precipitation characteristics in the Mackenzie Valley, Northwest Territories, and the Yukon. Glaciology Div., Water Resources Branch, Dept. of the Environment. Environmental-Social Committee, Northern Pipelines, Task Force on Northern Oil Development Report 74-31, Ottawa. MAIN SUBJECT: Meteorology OTHER SUBJECTS: Nil OTHER MAP SHEETS: 105D 105M 115A 115I 116B 01-0071 105D 6101 13826 TAYLOR-BARGE, B. 1969 The summer climate of the St. Elias Mountain Range. Arctic Institute of North America Research Paper 53, Washington, D.C. 265 pp. Also In Icefield Ranges Research Project, Scientific Results Vol. 1. American Geographical Society, Arctic Institute of North America, pp. 33-49, 1969. See also M.Sc. Thesis, McGill University, 1967, 160 pp. MAIN SUBJECT: Meteorology OTHER SUBJECTS: Nil OTHER MAP SHEETS: 115A 115B 115G

01-0072 116B 6446 13820 TERASMAE, J. 1968 Some problems on the Quaternary palynology in the western mainland region of the Canadian Arctic. Geological Survey of Canada Paper 68-23. 26 pp. MAIN SUBJECT: Meteorology OTHER SUBJECTS: Quaternary Geoscience/Vegetation OTHER MAP SHEETS: Nil 01-0073 105A 6404 13926 THOMPSON, H.A. 1962 Temperature normals, averages and extremes in the Yukon Territory and Northwest Territories. Arctic 15 (4): 308-312. MAIN SUBJECT: Meteorology OTHER SUBJECTS: Nil OTHER MAP SHEETS: 105C 105D 105M 115A 115H 115J 116B 01-0074 095C 6159 13227 THOMSON, R.B. 1973 The coldest November on record (Southern Yukon, 1973). Unpublished report. Canada, Dept. of the Environment, Atmospheric Environment Service, Whitehorse. MAIN SUBJECT: Meteorology OTHER SUBJECTS: Nil OTHER MAP SHEETS: 095D 095E 105A 105B 105C 105D 105E 105F 105G 105H 115A 115B 115G 115H 01-0075 105D 6043 13504 TITUS, R.L. 1972 1961-1970 mean altitude and temperature values for the 100, 70, 50 and 30 MB levels. Canada, Dept. of the Environment, Atmospheric Environment Service CDS 2072, Toronto. MAIN SUBJECT: Meteorology OTHER SUBJECTS: Nil OTHER MAP SHEETS: Nil 01-0076 105A 6404 13926 VERSCHUREN, J.P., W. MEHERIUK 1973 The precipitation regime of Northwest Canada. ALUR 72-73-41. Canada, Dept. of Indian Affairs and Northern Development, Arctic Land Use Research Program. Ottawa. MAIN SUBJECT: Meteorology OTHER SUBJECTS: Nil OTHER MAP SHEETS: 105C 105D 105M 115A 115H 115I 115J 116B

01-0077 105A 6935 14011 WAHL, H. n.d. 15 year climatic normals - 1959-1973. Unpublished report. Canada, Dept. of the Environment, Atmospheric Environment Service, Whitehorse. MAIN SUBJECT: Meteorology OTHER SUBJECTS: Nil OTHER MAP SHEETS: 105B 105C 105D 105F 105H 105K 105L 105M 115A 115G 115H 115I 115J 116B 116G 116I 1160 117A 117C 01-0078 105D 6222 14024 WEBBER, B.L. 1974 The climate of Kluane National Park, Yukon Territory. Unpublished manuscript. Canada, Dept. of the Environment, Atmospheric Environment Service, Meteorological Applications Branch Project Report No. 15, Toronto. MAIN SUBJECT: Meteorology OTHER SUBJECTS: Nil OTHER MAP SHEETS: 115A 115B 115G 115H 115J 01-0079 105C 6442 14100 WHITE PASS AND YUKON RAILROAD 1902 Meteorological Records (River Division) - B.Y.N. Co., Daily meteorological and activity/conditions reports, Vol. 1-40, 1902-1956. MAIN SUBJECT: Meteorology OTHER SUBJECTS: Hydrology OTHER MAP SHEETS: 105D 105E 105L 115I 115J 1150 116B 01-0080 105D 6247 13722 YORKE, B.J., G.R. KENDALL 1972 Daily bright sunshine, 1941-1970. Canada, Dept. of the Environment, Atmospheric Environment Service CLI 6-72, Toronto. MAIN SUBJECT: Meteorology OTHER SUBJECTS: Nil OTHER MAP SHEETS: 115A 115I 01-0081 ALL 6940 14100 THOMPSON, H.A. 1966 Air temperatures in Northern Canada with emphasis on freezing and thawing indexes. Proceedings, Permafrost International Conference at Purdue University. National Academy of Science, National Research Council Publication no. 1287, pp. 272-280. MAIN SUBJECT: Meteorology OTHER SUBJECTS: Nil OTHER MAP SHEETS: ALL

```
01-0082 115B 6023 13954
OUTCALT, S.I.
1972 The development and application of a simple digital
surface-climate simulator. Journal of Applied
Meteorology 11(4):629-636. Also <u>In</u> Icefield Ranges
Research Project, Scientific Results, Vol. 4. Ameri-
can Geographical Society, Arctic Institute of North
America, pp. 121-128, 1974.
MAIN SUBJECT: Meteorology
OTHER SUBJECTS: Hydrology
OTHER SUBJECTS: Hydrology
OTHER MAP SHEETS: Nil
01-0083 117A 6940 14100
CANADA, METEOROLOGICAL BRANCH
1969 Ice - summary and analysis, Canadian Arctic. Canada,
Dept. of Transport, Meteorological Branch, Toronto.
MAIN SUBJECT: Meteorology
OTHER SUBJECTS: Nil
```

OTHER MAP SHEETS: Nil



YUKON LAND AND RESOURCE INVENTORY

BIBLIOGRAPHIC INDEX BOOK

SUBJECT CATEGORY 02 HYDROLOGY

,

GOVERNMENT OF THE YUKON TERRITORY

Canada Copyrights Reserved 1977

02-0001 115B 6039 14043 ALFORD. D. 1967 Density variations in alpine snow. Journal of Glaciology 6(46):495-503. Also In Icefield Ranges Research Project, Scientific Results, Vol. 2. American Geographical Society, Arctic Institute of North America, pp. 51-57, 1970. MAIN SUBJECT: Hydrology OTHER SUBJECTS: Nil OTHER MAP SHEETS: Nil 02-0002 115B 6039 14043 ALFORD, D., C.M. KEELER 1968 Stratigraphic studies on the winter snow layer, Mount Logan, Saint Elias Range. Arctic 21(4):245-254. Also In Icefield Ranges Research Project, Scientific Results, Vol. 2. American Geographical Society, Arctic Institute of North America, pp. 37-42, 1970. MAIN SUBJECT: Hydrology OTHER SUBJECTS: Nil OTHER MAP SHEETS: Nil 02-0003 105A 6935 14011 ALLEN, W.T.R., B.S.V. CUDBIRD 1971 Freeze-up and break-up dates of waterbodies in Canada. Canada, Dept. of Transport, Meteorological Branch, CLI-1-71, Toronto. 144 pp. MAIN SUBJECT: Hvdrology OTHER SUBJECTS: Nil OTHER MAP SHEETS: 105C 105D 105M 115G 115H 115J 116B 117A 117C 02-0004 1158 6047 13909 ANDERTON, P.W. 1967 Structural glaciology of a glacier confluence, Kaskawulsh Glacier, Yukon Territory, Canada. Ph.D. Thesis, Ohio State University. 205 pp. Also In Icefield Ranges Research Project, Scientific Results, Vol. 2. American Geographical Society, Arctic Institute of North America, pp. 59-76, 1970. MAIN SUBJECT: Hydrology OTHER SUBJECTS: Nil OTHER MAP SHEETS: Nil

02-0005 115B 6047 13909 ANDERTON, P.W. 1970 Deformation of surface ice at a glacier confluence. Kaskawulsh Glacier. Icefield Ranges Research Project, Scientific Results, Vol. 2. American Geographical Society, Arctic Institute of North America, pp. 59-76, 1970. MAIN SUBJECT: Hydrology OTHER SUBJECTS: Nil OTHER MAP SHEETS: Nil 02-0006 105A 6046 13508 ASSOCIATED ENGINEERING SERVICES LTD. 1964 Report to the Government of the Yukon Territory on the results of a well drilling program. Consulting report, Edmonton, Alberta, 13 pp. MAIN SUBJECT: Hydrology OTHER SUBJECTS: Nil OTHER MAP SHEETS: 105D 115A 02-0007 115B 6102 13830 BARNETT, A.P. 1971 Hydrological studies of the Slims River, Yukon Territory, Canada, June - August 1970. M.A. Thesis, Dept. of Geography, University of Michigan, 31 pp. Also In Icefield Ranges Research Project, Scientific Results, Vol. 4. American Geographical Society, Arctic Institute of North America, pp. 143-150, 1974. See also Symposium on the Natural Physiological Environment of the St. Elias Mountains, Alaska and Yukon, 1971. University of Michigan. MAIN SUBJECT: Hydrology OTHER SUBJECTS: Nil OTHER MAP SHEETS: 115G 02-0008 1156 6118 13957 BAYROCK, L.A. 1967 Catastrophic advance of the Steele Glacier, Yukon, Canada. University of Alberta, Boreal Institute for Northern Studies, Occasional Publication no. 3. 35 pp. MAIN SUBJECT: Hydrology OTHER SUBJECTS: Nil OTHER MAP SHEETS: Nil 02-0009 117D 7000 13627 **BEAUFORT SEA PROJECT** 1974 Baseline information on chemical oceanography and petroleum-based hydrocarbons in the South Beaufort Sea. Canada, Dept. of the Environment, Beaufort Sea Project Study C-3, Victoria, B.C. MAIN SUBJECT: Hydrology OTHER SUBJECTS: Nil OTHER MAP SHEETS: Nil

02-0010 116B 6404 13926 BRANDON, L.V. 1973 Summary of the application for a municipal Water Use Licence for the Community of Dawson, Yukon Territory. (Application to use 2,000,000 gallons per day). Yukon Territorial Water Board, Whitehorse. MAIN SUBJECT: Hydrology OTHER SUBJECTS: Nil OTHER MAP SHEETS: Nil 02-0011 105A 6734 13950 BRANDON, L.V. 1965 Groundwater hydrology and water supply in the District of Mackenzie, Yukon Territory, and adjoining parts of British Columbia. Geological Survey of Canada Paper 64-39. 102 pp. MAIN SUBJECT: Hydrology OTHER SUBJECTS: Bedrock Geology/Quaternary Geoscience/ Economic Minerals - Bedrock/Industrial Surficial Deposits OTHER MAP SHEETS: 105B 105C 105D 105M 115A 115G 115I 115J 116B 1160 02-0012 115B 6101 13824 BRAZEL, A.J. 1968 Icefield Ranges climatology program, St. Elias Mountains, 1964. Part II: Presentation and analysis of radiation data; Part III: Presentation and analysis of ablation data. Arctic Institute of North America Research Paper 31-B, Washington, D.C. 69 pp. MAIN SUBJECT: Hydrology OTHER SUBJECTS: Nil OTHER MAP SHEETS: 115G 02-0013 115B 6048 13904 BRECHER, H.H. 1966 Surface velocity measurements on the Kaskawulsh Glacier, Yukon State University, Report no. 21. Also In Icefield Ranges Research Project, Scientific Results, Vol. 1. American Geographical Society, Arctic Institute of North America, pp. 127-143, 1969. MAIN SUBJECT: Hydrology OTHER SUBJECTS: Nil OTHER MAP SHEETS: Nil

```
02-0014 115G 6114 14017
BREWER, T.
1969 A mass-balance study of "Fox Glacier", Yukon Territory,
     Canada. A.M. Thesis, Boston University, Mass.
     MAIN SUBJECT: Hydrology
      OTHER SUBJECTS: Nil
      OTHER MAP SHEETS: Nil
02-0015 1156 6114 14017
BREWER, T.
1972 A two-year mass-balance study of the Rusty Glacier, 1968-
      1969. Icefield Ranges Research Project, Scientific
      Results, Vol. 3. American Geographical Society, Arctic
      Institute of North America, pp. 75-82.
      MAIN SUBJECT: Hydrology
      OTHER SUBJECTS: Nil
      OTHER MAP SHEETS: Nil
02-0016 116B 6425 14037
BROWN, W.L., H. NOREISRATH, H.
1965 Groundwater development, Clinton Creek, Yukon Territory.
     Consulting report. Robinson, Roberts and Brown, Consult-
      ing Geologists, North Vancouver, B.C.
     MAIN SUBJECT: Hydrology
      OTHER SUBJECTS: Nil
     OTHER MAP SHEETS: Nil
02-0017 106L 6900 14000
BRUNSKILL, G.J., et al.
1975 The chemistry, mineralogy, and rates of transport of
      sediments in the Mackenzie and Porcupine River watersheds,
      N.W.T. and Yukon 1971-73. Canada, Dept. of the Environ-
     ment, Fisheries and Marine Service Technical Report No.
      546, Winnipeg, Mánitoba.
     MAIN SUBJECT: Hydrology
      OTHER SUBJECTS: Nil
      OTHER MAP SHEETS: 116H 116G 116I 116J 1160 116P 117A
                         117B
02-0018 115B 6102 13830
BRYAN, M.L.
1972 Variations in quality and quantity of Slims River water,
      Yukon Territory. Canadian Journal of Earth Sciences
      9(11):1469-1478. Also In Icefield Ranges Research Project,
      Scientific Results, Vol. 4. American Geographical
      Society, Arctic Institute of North America, pp. 155-161,
      1974.
     MAIN SUBJECT: Hydrology
      OTHER SUBJECTS: Nil
      OTHER MAP SHEETS: 115G
```

02-0019 115B 6112 13828 BRYAN, M.L. 1974 Sublacustrine morphology and desposition, Kluane Lake, Yukon Territory. Icefield Ranges Research Project, Scientific Results, Vol. 4. American Geographical Society, Arctic Institute of North America, pp. 171-187. MAIN SUBJECT: Hydrology OTHER SUBJECTS: Nil OTHER MAP SHEETS: 115G 02-0020 115B 6104 13818 BRYAN, M.L. 1974 Water masses in southern Kluane Lake. Icefield Ranges Research Project, Scientific Results, Vol. 4. American Geographical Society, Arctic Institute of North America, pp. 163-169. MAIN SUBJECT: Hydrology OTHER SUBJECTS: Nil OTHER MAP SHEETS: 115G 02-0021 1160 6725 14100 CAMPBELL, P., et al. 1975 General physical and chemical data for water and sediment of the Mackenzie and Porcupine watersheds and rates of transport of dissolved and suspended elements at selected stations in the Mackenzie and Porcupine watersheds 1971-74, Part 1. Canada, Dept. of the Environment, Fisheries and Marine Service, Research and Development Directorate. Technical Report No. 556, Winnipeg, Manitoba. MAIN SUBJECT: Hydrology OTHER SUBJECTS: Nil OTHER MAP SHEETS: 116P 117A 117B 117C 117D 02-0022 1160 6725 14100 CAMPBELL, P., et al. 1975 General physical and chemical data for water and sediment of the Mackenzie and Porcupine watersheds and rates of transport of dissolved and suspended elements at selected stations in the Mackenzie and Porcupine watersheds 1971-74, Part 2. Canada, Dept. of the Environment, Fisheries and Marine Service, Research and Development Directorate, Freshwater Institute Technical Report No. 556, Winnipeg, Manitoba. MAIN SUBJECT: Hydrology OTHER SUBJECTS: Nil OTHER MAP SHEETS: 116P 117A 117B 117C 117D

02-0023 117A 7000 13627 CANADA, METEOROLOGICAL SERVICE 1971 Ice summary and analysis, 1969, Canadian Arctic. Canada, Dept. of Transport, Meteorological Service, Ottawa. MAIN SUBJECT: Hydrology OTHER SUBJECTS: Nil OTHER MAP SHEETS: 117C 117D 02-0024 117A 7000 13627 CANADA, DEPT. OF THE ENVIRONMENT n.d. Beaufort Sea atlas. Unpublished. Canada, Dept. of the Environment, Ottawa. MAIN SUBJECT: Hydrology OTHER SUBJECTS: Nil OTHER MAP SHEETS: 117C 117D 02-0025 116B 6425 14037 CANADA, ENVIRONMENTAL PROTECTION SERVICE Water chemistry data, Clinton Creek, Yukon, 1966 to n.d. date. Unpublished data. Canada, Dept. of the Environment, Environmental Protection Service, Pacific Region, Whitehorse. MAIN SUBJECT: Hydrology OTHER SUBJECTS: Nil OTHER MAP SHEETS: Nil 02-0026 105K 6222 13322 CANADA, ENVIRONMENTAL PROTECTION SERVICE n.d. Water chemistry data, Cypress-Anvil Mine, Yukon, 1967 to date. Unpublished data. Canada, Dept. of the Environment, Environmental Protection Service, Pacific Region, Whitehorse. MAIN SUBJECT: Hydrology OTHER SUBJECTS: Nil OTHER MAP SHEETS: Nil 02-0027 105M 6355 13531 CANADA, ENVIRONMENTAL PROTECTION SERVICE n.d. Water chemistry data, United Keno Hill Mines, Yukon, 1970 to date. Unpublished data. Canada, Dept. of the Environment, Environmental Protection Service, Pacific Region, Whitehorse. MAIN SUBJECT: Hydrology OTHER SUBJECTS: Nil OTHER MAP SHEETS: Nil

02-0028 105K 6227 13347

CANADA, ENVIRONMENTAL PROTECTION SERVICE

1974 Rose and Anvil Creek Surveys. Assessment of the effects of Anvil Mine on environmental quality in Rose and Anvil Creeks. Unpublished data. Canada, Dept. of the Environment, Environmental Protection Service, Yukon District Office, Pacific Region, Whitehorse. MAIN SUBJECT: Hydrology OTHER SUBJECTS: Nil OTHER MAP SHEETS: 105L

02-0029 116B 6425 14037

CANADA, ENVIRONMENTAL PROTECTION SERVICE

1974 Water quality data, Clinton Creek, Yukon, 1974. Unpublished data. Canada, Dept. of the Environment, Environmental Protection Service, Pacific Region, Whitehorse. MAIN SUBJECT: Hydrology OTHER SUBJECTS: Nil OTHER MAP SHEETS: Nil

02-0030 105M 6357 13528

CANADA, ENVIRONMENTAL PROTECTION SERVICE

1974 Water quality data for drainages near United Keno Hill Mine, Elsa, Lightning Crystal Flat and South McQuesten, Yukon, 1974. Unpublished data. Canada, Dept. of the Environment, Environmental Protection Service, Pacific Region, Whitehorse. MAIN SUBJECT: Hydrology OTHER SUBJECTS: Nil OTHER MAP SHEETS: 115P

02-0031 105K 6227 13347

CANADA, ENVIRONMENTAL PROTECTION SERVICE

1975 Rose and Anvil Creek Surveys. Assessment of the effects of Anvil Mine on environmental quality in Rose and Anvil Creeks. Unpublished data. Canada, Dept. of the Environment, Environmental Protection Service, Yukon District Office, Pacific Region, Whitehorse. MAIN SUBJECT: Hydrology OTHER SUBJECTS: Nil OTHER MAP SHEETS: 105L

02-0032 105D 6009 13443

CANADA, ENVIRONMENTAL PROTECTION SERVICE

1975 Water quality data, Arctic gold and silver mine survey, Yukon, 1975. Unpublished data. Canada, Dept. of the Environment, Environmental Protection Service, Yukon District Office, Pacific Region, Whitehorse. MAIN SUBJECT: Hydrology OTHER SUBJECTS: Nil OTHER MAP SHEETS: Nil 02-0033 116B 6425 14037 CANADA, ENVIRONMENTAL PROTECTION SERVICE 1975 Water quality data, Clinton Creek mine survey, Yukon, 1975. Unpublished data. Canada, Dept. of the Environment, Environmental Protection Service, Yukon District Office, Pacific Region, Whitehorse. MAIN SUBJECT: Hydrology OTHER SUBJECTS: Nil OTHER MAP SHEETS: Nil 02-0034 105M 6357 13528 CANADA, ENVIRONMENTAL PROTECTION SERVICE 1975 Water quality data for drainages near United Keno Hill Mine, Elsa, Lightning Crystal Flat and South McQuesten, Yukon, 1975. Unpublished data. Canada, Dept. of the Environment, Environmental Protection Service, Yukon District Office, Pacific Region, Whitehorse. MAIN SUBJECT: Hydrology OTHER SUBJECTS: Nil OTHER MAP SHEETS: Nil 02-0035 1050 6315 13000 CANADA, ENVIRONMENTAL PROTECTION SERVICE 1975 Water quality data Mactung mine site, Yukon, 1975. Unpublished data. Canada, Dept. of the Environment, Environmental Protection Service, Yukon District Office, Pacific Region, Whitehorse. MAIN SUBJECT: Hydrology OTHER SUBJECTS: Nil OTHER MAP SHEETS: Nil 02-0036 1151 6243 13717 CANADA, ENVIRONMENTAL PROTECTION SERVICE 1975 Water quality data, Minto mine survey, Yukon, 1975. Unpublished data. Canada, Dept. of the Environment, Environmental Protection Service, Yukon District Office, Pacific Region, Whitehorse. MAIN SUBJECT: Hydrology OTHER SUBJECTS: Nil OTHER MAP SHEETS: Nil 02-0037 105D 6003 13436 CANADA, ENVIRONMENTAL PROTECTION SERVICE 1975 Water quality data, Venus mine survey, Yukon, 1975. Unpublished data. Canada, Dept. of the Environment, Environmental Protection Service, Yukon District Office, Pacific Region, Whitehorse. MAIN SUBJECT: Hydrology OTHER SUBJECTS: Nil OTHER MAP SHEETS: Nil

02-0038 105D 6058 13504 CANADA, ENVIRONMENTAL PROTECTION SERVICE 1975 Water quality data, Yukon River, Whitehorse to Lake Lebarge, 1975. Unpublished data. Canada, Dept. of the Environment, Environmental Protection Service, Yukon District Office, Pacific Region, Whitehorse MAIN SUBJECT: Hydrology OTHER SUBJECTS: Nil OTHER MAP SHEETS: Nil 02-0039 105A 6734 13953 CANADA, INLAND WATERS DIRECTORATE 1972 Historical streamflow summary - Yukon Territory and Northwest Territories - to 1970. Canada, Dept. of the Environment, Inland Waters Directorate, Ottawa. MAIN SUBJECT: Hydrology OTHER SUBJECTS: Nil OTHER MAP SHEETS: 105C 105D 105E 105F 105M 115A 115G 115I 1150 115P 116B 116H 1160 116P 02-0040 105A 6919 13934 CANADA, INLAND WATERS DIRECTORATE 1972 Surface water data, Yukon Territory and Northwest Territories. Annual volumes from 1965 to 1972. Canada, Dept. of the Environment, Inland Waters Directorate, Ottawa. MAIN SUBJECT: Hydrology OTHER SUBJECTS: Nil OTHER MAP SHEETS: 105C 105D 105E 105F 105K 105M 106F 115A 115G 115H 115I 1150 116B 116H 1160 116P 117D 02-0041 095C 6857 13703 CANADA, INLAND WATERS DIRECTORATE 1973 The Mackenzie Basin. Proceedings of the intergovernmental seminar held at Inuvik, N.W.T., June 24-27, 1972. Canada, Dept. of the Environment, Inland Waters Directorate, Ottawa. MAIN SUBJECT: Hydrology OTHER SUBJECTS: Bedrock Geology/Quaternary Geoscience/ Pedology/Settlement Patterns/Archeologic Sites/Transportation/Economic Minerals -Bedrock/Industrial Surficial Deposits/ Oil and Gas/Hydroelectric/Vegetation/ **Fisheries Resources** OTHER MAP SHEETS: 095D 095E 105A 105B 105G 105H 105I 106B 106C 106D 106E 106F 106K 106L 116A 116B 116G 116H 116I 116P 117A

02-0042 105A 6919 13934 CANADA, INLAND WATERS DIRECTORATE 1974 Surface water data reference index - Canada 1974. Canada, Dept. of the Environment, Water Quality Division, Ottawa. MAIN SUBJECT: Hydrology OTHER SUBJECTS: Nil OTHER MAP SHEETS: 105C 105D 105E 105F 105H 105I 105K 105M 106F 115A 115G 115H 115I 1150 115P 116B 116G 116H 116O 116P 117D 02-0043 1050 6321 13042 CANADA, NORTHERN NATURAL RESOURCES AND ENVIRONMENT BRANCH 1973 Water quality sampling stations, background water quality data near Macmillan Pass, Yukon Territory. Unpublished data. Canada, Dept. of Indian Affairs and Northern Development, Northern Natural Resources and Environment Branch, Whitehorse. MAIN SUBJECT: Hydrology OTHER SUBJECTS: Nil OTHER MAP SHEETS: 105P 02-0044 105C 6454 13816 CANADA, NORTHERN NATURAL RESOURCES AND ENVIRONMENT BRANCH 1975 Crest Guage Network, Yukon Territory. 1975 ongoing. Unpublished data. Canada, Dept. of Indian Affairs and Northern Development, Northern Natural Resources and Environment Branch, Whitehorse. MAIN SUBJECT: Hydrology OTHER SUBJECTS: Nil OTHER MAP SHEETS: 105F 105H 105J 105K 1050 115A 116B 02-0045 105E 6317 13915 CANADA, NORTHERN NATURAL RESOURCES AND ENVIRONMENT BRANCH 1975 Hydrologic and geomorphic characteristics of rivers and drainage basins in the Yukon Territory. Canada, Dept. of Indian Affairs and Northern Development, Northern Natural Resources and Environment Branch, Water Management Section, Whitehorse. MAIN SUBJECT: Hydrology OTHER SUBJECTS: Bedrock Geology/Quaternary Geoscience OTHER MAP SHEETS: 1150 02-0046 105A 6734 13953 CANADA, NORTHERN NATURAL RESOURCES AND ENVIRONMENT BRANCH 1975 Index of water quality stations in the Yukon Territory. Unpublished data. Canada, Dept. of Indian Affairs and Northern Development, Northern Natural Resources and Environment Branch, Whithehorse. MAIN SUBJECT: Hydrology OTHER SUBJECTS: Nil OTHER MAP SHEETS: 105C 105D 105E 105F 105I 105K 105M 115G 115I 1150 115P 116B 116H 1160

02-0047 105A 6522 13818 CANADA, NORTHERN NATURAL RESOURCES AND ENVIRONMENT BRANCH 1975 Snow course survey. Unpublished data. Canada, Dept. of Indian Affairs and Northern Development, Northern Natural Resources and Environment Branch, Whitehorse. MAIN SUBJECT: Hydrology OTHER SUBJECTS: Nil OTHER MAP SHEETS: 105B 105C 105D 105E 105F 105H 105J 105K 105M 105P 115H 115I 115J 1150 116B 116G 02-0048 105K 6217 13316 CANADA, NORTHERN NATURAL RESOURCES AND ENVIRONMENT BRANCH 1975 Water quality sampling stations, background water quality data near Faro, Y.T. Unpublished data. Canada, Dept. of Indian Affairs and Northern Development, Northern Natural Resources and Environment Branch, Whitehorse. MAIN SUBJECT: Hydrology OTHER SUBJECTS: Nil OTHER MAP SHEETS: Nil 02-0049 105C 6404 13926 CANADA, WATER RESOURCES BRANCH 1963 Surface water supply of Canada, Pacific drainage, British Columbia and Yukon Territory, water year 1959-60. Canada, Dept. of Northern Affairs and National Resources, Water Resources Branch, Water Resources Paper No. 131, Ottawa. MAIN SUBJECT: Hydrology OTHER SUBJECTS: Nil OTHER MAP SHEETS: 105D 105E 105F 105M 115A 115G 115I 116B 02-0050 105C 6137 13727 CANADA, WATER RESOURCES BRANCH 1973 Inventory of Canadian freshwater lakes. Canada, Dept. of the Environment, Inland Waters Directorate, Water Resources Branch, Ottawa. 34 pp. MAIN SUBJECT: Hydrology OTHER SUBJECTS: Nil OTHER MAP SHEETS: 105D 105E 115A 115G 115H 02-0051 1160 6940 14100 CANADA, WATER RESOURCES BRANCH 1974 Hydrologic aspects of northern pipeline development (a series of 12 reports). Environmental-Social Committee. Northern Pipelines, Task Force on Northern Oil Development Report no. 74-12, Ottawa. MAIN SUBJECT: Hydrology OTHER SUBJECTS: Nil OTHER MAP SHEETS: 116P 117A 117C 117D

02-0052 105A 6734 13950 CANADA, WATER RESOURCES BRANCH 1974 Low flows, Yukon Territory, annual 7 day averages. Canada, Dept. of the Environment, Inland Waters Directorate, Planning and Studies Section, Water Survey of Canada, Vancouver. MAIN SUBJECT: Hydrology OTHER SUBJECTS: Nil OTHER MAP SHEETS: 105C 105D 105E 105F 105M 115A 115G 115I 1150 115P 116B 116H 1160 02-0053 117A 6940 14100 CANADIAN HYDROGRAPHIC SERVICE 1968 Beaufort Sea. Pages 1-35 In Pilot of Arctic Canada, Vol. 3, chap. 1. Canada, Dept. of Energy, Mines and Resources, Marine Sciences Branch, Hydrographic Service, Ottawa. MAIN SUBJECT: Hydrology OTHER SUBJECTS: Nil OTHER MAP SHEETS: 117C 117D 02-0054 117A 7000 13627 CANADIAN HYDROGRAPHIC SERVICE 1968 Chart 7080 - Demarcation Point to Cape Bathurst. Canada, Dept. of the Environment, Hydrographic Service, Ottawa. MAIN SUBJECT: Hydrology OTHER SUBJECTS: Nil OTHER MAP SHEETS: 117C 117D 02-0055 117A 7000 13627 CANADIAN HYDROGRAPHIC SERVICE 1969 Arctic Islands - Davis Strait to Beaufort Sea, including connecting passages. Chart No. 7000, scale 1:4,000,000. Canada, Dept. of the Environment, Hydrographic Service, Ottawa. MAIN SUBJECT: Hydrology OTHER SUBJECTS: Nil OTHER MAP SHEETS: 117C 117D 02-0056 117D 6944 13818 CANADIAN HYDROGRAPHIC SERVICE Herschel Island to Kay Point. Chart No. 7603, scale 1971 1:60,000. Canada, Dept. of the Environment, Hydrographic Service, Ottawa. MAIN SUBJECT: Hydrology OTHER SUBJECTS: Nil OTHER MAP SHEETS: Nil 02-0057 117C 7000 13820 CANADIAN HYDROGRAPHIC SERVICE 1971 Siku Point to Kay Point. Chart No. 7061, scale 1:150,000. Canada, Dept. of the Environment, Hydrographic Service, Ottawa. MAIN SUBJECT: Hydrology OTHER SUBJECTS: Nil OTHER MAP SHEETS: 117D

02-0058 117A 6950 13627 CANADIAN HYDROGRAPHIC SERVICE 1972 Mackenzie Bay. Chart No. 7602, scale 1:150,000. Canada, Dept. of the Environment, Hydrographic Service, Ottawa. MAIN SUBJECT: Hydrology OTHER SUBJECTS: Nil OTHER MAP SHEETS: 117D 02-0059 117A 7000 13827 CANADIAN HYDROGRAPHIC SERVICE 1973 Barter Island to Toker Point. Chart No. 7650, scale 1:500,000. Canada, Dept. of the Environment, Hydrographic Service, Ottawa. MAIN SUBJECT: Hydrology OTHER SUBJECTS: Nil OTHER MAP SHEETS: 117B 117C 117D 02-0060 117D 6934 13855 CANADIAN HYDROGRAPHIC SERVICE 1975 Canadian tide and current tables, 1976: Vol. 4, Arctic and Hudson Bay. Canada, Dept. of the Environment, Fisheries and Marine Service, Ottawa. MAIN SUBJECT: Hydrology OTHER SUBJECTS: Nil OTHER MAP SHEETS: Nil 02-0061 106B 6940 14100 CANALOG LOGISTICS LIMITED, CANADIAN PACIFIC CONSULTING SERVICES LTD. 1974 Route selection and construction. In Arctic oil and gas by rail. Vol. 2. Prepared for Transportation Development Agency, Ministry of Transport, Ottawa. MAIN SUBJECT: Hydrology OTHER SUBJECTS: Nil OTHER MAP SHEETS: 106C 106D 106E 106F 106K 106L 116A 116B 116G 116H 116I 116P 117A 117B 117C 117D 02-0062 115B 6102 13830 CHADHURI, S. 1963 Slims River sedimentation, southeast Yukon Territory, Canada. Mimeo, Arctic Institute of North America, Project 71 (final report). 11 pp. MAIN SUBJECT: Hydrology OTHER SUBJECTS: Quaternary Geoscience OTHER MAP SHEETS: 115G

02-0063 1160 6931 14055 CHURCH, M.A. 1971 Reconnaissance of hydrology and fluvial characteristics of rivers in northern Alaska and northern Yukon Territory. Report prepared for Mackenzie Valley Pipeline Research Ltd. 197 pp. MAIN SUBJECT: Hydrology OTHER SUBJECTS: Nil OTHER MAP SHEETS: 116P 117A 117C 117D 02-0064 105D 6441 14100 CLARK, R.H., E.R. PETERSON 1972 Surface water inventory of Canada's northern territories. Canada, Dept. of the Environment, Inland Waters Directorate Technical Bulletin No. 60. 18 pp. MAIN SUBJECT: Hydrology OTHER SUBJECTS: Nil OTHER MAP SHEETS: 105E 115H 115I 115J 1150 116B 02-0065 115B 6047 13927 CLARKE, G.K.C. 1964 Geophysical measurements on the Kaskawulsh and Hubbard Glaciers. M.A. Thesis, University of Toronto. 102 pp. Also <u>In</u> Icefield Ranges Research Project, Scientific Results, Vol. 1. American Geographical Society, Arctic Institute of North America, pp. 89-106, 1969. See also Arctic Institute of North America, Technical Paper no. 20, 1967. 36 pp. MAIN SUBJECT: Hydrology OTHER SUBJECTS: Nil OTHER MAP SHEETS: Nil 02-0066 1156 6114 14017 CLARKE, G.K.C., D.F. CLASSEN 1970 The Fox Glacier project. Canadian Geographical Journal 81(1):26-29. MAIN SUBJECT: Hydrology OTHER SUBJECTS: Nil OTHER MAP SHEETS: Nil 02-0067 115G 6114 14017 CLARKE, G.K.C. 1971 Temperature measurements in Fox Glacier, Yukon Territory. In Demers, J., editor. Glaciers. Proceedings of workshop seminar sponsored by Canadian National Committee for the International Hydrological Decade, Sept. 24-25, 1970, pp. 47-48. MAIN SUBJECT: Hydrology OTHER SUBJECTS: Nil OTHER MAP SHEETS: Nil

02-0068 115G 6114 14017 CLARKE, G.K.C., D.J. CROSSLEY 1972 "Fox Glacier" in Yukon Territory is now Rusty Glacier. Journal of Glaciology 11(63):456-457. MAIN SUBJECT: Hydrology OTHER SUBJECTS: Nil OTHER MAP SHEETS: Nil 02-0069 1156 6114 14017 CLARKE, G.K.C., R.H. GOODMAN 1975 Radio echo soundings and ice-temperature measurements in a surge-type glacier. Journal of Glaciology 14(70): 71-78. MAIN SUBJECT: Hydrology OTHER SUBJECTS: Nil OTHER MAP SHEETS: Nil 02-0070 115G 6114 14017 CLASSEN, D.F. 1970 Thermal drilling and deep ice-temperature measurements of the Fox Glacier, Yukon. M.Sc. Thesis, University of British Columbia. 66 pp. MAIN SUBJECT: Hydrology OTHER SUBJECTS: Nil OTHER MAP SHEETS: Nil 02-0071 1156 6114 14017 CLASSEN, D.F., G.K.C. CLARKE Basal hot spot on a surge type glacier. Nature 229(5285): 1971 481-483. MAIN SUBJECT: Hydrology OTHER SUBJECTS: Nil OTHER MAP SHEETS: Nil 02-0072 115G 6114 14017 CLASSEN, D.F., G.K.C. CLARKE 1972 Thermal drilling and ice-temperature measurements in the Rusty Glacier. Icefield Ranges Research Project, Scientific Results, Vol. 3. American Geographical Society, Arctic Institute of North America, pp. 103-116. MAIN SUBJECT: Hydrology OTHER SUBJECTS: Nil OTHER MAP SHEETS: Nil

02-0073 115G 6114 14017 COLLINS, S.G. 1971 Exploration on a surging glacier. Explorers Journal 49(2):124-129. MAIN SUBJECT: Hydrology OTHER SUBJECTS: Nil OTHER MAP SHEETS: Nil 02-0074 115G 6115 14017 COLLINS, S.G. 1972 Survey of the Rusty Glacier area, Yukon Territory, Canada, 1967-70. Journal of Glaciology 11(62):235-253. Also In Icefield Ranges Research Project, Scientific Results, Vol. 4. American Geographical Society, Arctic Institute of North America, pp. 259-171, 1974. MAIN SUBJECT: Hydrology OTHER SUBJECTS: Nil OTHER MAP SHEETS: Nil 02-0075 117A 6940 14100 CRAIG, P.C., P.J. McCART 1974 Classification of stream types in Beaufort Sea drainages between Prudhoe Bay, Alaska and the Mackenzie Delta. In Classification of streams in Beaufort Sea drainages and distribution of fish in Arctic and sub-arctic drainages. Canadian Arctic Gas Study Limited, Biological Report Series, Vol. 17, ch. I, pp. 1-47. MAIN SUBJECT: Hydrology OTHER SUBJECTS: Fisheries Resources OTHER MAP SHEETS: 117B 117C 117D 02-0076 117A 6940 14100 CRAIG, P.C., P.J. McCART 1975 Classification of stream types in Beaufort Sea drainages between Prudhoe Bay, Alaska and the Mackenzie Delta, N.W.T. Arctic and Alpine Research 7(2):183-198. MAIN SUBJECT: Hydrology OTHER SUBJECTS: Nil OTHER MAP SHEETS: 117B 117C 117D 02-0077 115G 6114 14817 CROSSLEY, D.J. 1969 Gravity and temperature measurements on the Fox Glacier, Yukon. M.Sc. Thesis, University of British Columbia, Vancouver, B.C. MAIN SUBJECT: Hydrology OTHER SUBJECTS: Nil OTHER MAP SHEETS: Nil

02-0078 1156 6114 14017 CROSSLEY, D.J., G.K.C. CLARKE 1970 Gravity measurements on "Fox Glacier", Yukon Territory, Canada. Journal of Glaciology 9(57):363-374. MAIN SUBJECT: Hydrology OTHER SUBJECTS: Nil OTHER MAP SHEETS: Nil 02-0079 115G 6114 14017 CROSSLEY, D.J., G.K.C. CLARKE 1972 Gravity and shallow-ice temperature measurements on the Rusty Glacier. Icefield Ranges Research Project, Scientific Results, Vol. 3. American Geographical Society, Arctic Institute of North America, pp. 93-101. MAIN SUBJECT: Hydrology OTHER SUBJECTS: Nil OTHER MAP SHEETS: Nil 02-0080 117D 6940 14100 DAVIES, K.F. 1973 Hydrometric data collection in the Mackenzie River Basin. Water Survey of Canada, Dept. of the Environment. Environmental-Social Committee, Northern Pipelines, Task Force on Northern Oil Development Report no. 73-5, Ottawa. MAIN SUBJECT: Hydrology OTHER SUBJECTS: Nil OTHER MAP SHEETS: Nil 02-0081 VOID 02-0082 1158 6047 13909 DEWART, G. 1966 Moulins on Kaskawulsh Glacier, Yukon Territory. Journal of Glaciology 6(44):320-321. Also In Icefield Ranges Research Project, Scientific Results, Vol. 1. American Geographical Society, Arctic Institute of North America, pp. 145-146, 1969. MAIN SUBJECT: Hydrology

> OTHER SUBJECTS: Nil OTHER MAP SHEETS: Nil

02-0083 115B 6047 13909 DEWART, G. 1968 Seismic investigations of ice properties and bedrock topography at the confluence of the north and central arms of the Kaskawulsh Glacier, Yukon Territory. Institute of Polar Studies Report 27, Ohio. 207 pp. Also In Icefield Ranges Research Project, Scientific Results, Vol. 2. American Geographical Society, Arctic Institute of North America, pp. 77-102, 1970. See also Ph.D. Thesis, Ohio State University, 1968. MAIN SUBJECT: Hydrology OTHER SUBJECTS: Bedrock Geology OTHER MAP SHEETS: Nil 02-0084 115A 6046 13735 E B A ENGINEERING CONSULTANTS LTD. 1974 Geotechnician evaluation - Haines Junction water tower and pumphouse. Consulting report dated July 1974. 29 pp. MAIN SUBJECT: Hydrology OTHER SUBJECTS: Nil OTHER MAP SHEETS: Nil 02-0085 115B 6047 13909 EWING, K., et al. 1967 Water spout on Kaskawulsh Glacier, Yukon Territory. Journal of Glaciology 6(48):956-959. Also In Icefield Ranges Research Project, Scientific Results, Vol. 1. American Geographical Society, Arctic Institute of North America, pp. 147-148, 1969. MAIN SUBJECT: Hydrology OTHER SUBJECTS: Nil OTHER MAP SHEETS: Nil 02-0086 115B 6047 13909 EWING, K. 1970 Studies of morphology and stream action on ablating ice -Part 3: Supraglacial streams of the Kaskawulsh Glacier. Arctic Institute of North America Research Paper no. 57, pp. 119-167. Also In Icefield Ranges Research Project, Scientific Results, Vol. 3. American Geographical Society, Arctic Institute of North America, pp. 153-162, 1972. See also M.A. Thesis, University of Michigan, 1969. MAIN SUBJECT: Hvdrology OTHER SUBJECTS: Nil OTHER MAP SHEETS: Nil

02-0087 115G 6114 14017 FABER, T. 1972 Hydrological study of the Rusty Glacier. Icefield Ranges Research Project, Scientific Results, Vol. 3. American Geographical Society, Arctic Institute of North America, pp. 83-92. MAIN SUBJECT: Hydrology OTHER SUBJECTS: Nil OTHER MAP SHEETS: Nil 02-0088 115G 6114 14017 FABER, T. 1973 Rusty Glacier basin, Yukon Territory, Canada: results of the 1968 hydrological field work. Commission of Snow and Ice, International Association Scientific Hydrol., Pub. no. 95, pp. 197. (Abstract only). MAIN SUBJECT: Hydrology OTHER SUBJECTS: Nil OTHER MAP SHEETS: Nil 02-0089 1150 6406 13908 FOSTER, A. 1975 Watershed study in Klondike gold fields. Prepared for Canada, Dept. of Indian Affairs and Northern Development, Water Resources Branch, Ottawa. MAIN SUBJECT: Hydrology OTHER SUBJECTS: Nil OTHER MAP SHEETS: 116B 02-0090 105C 6734 13950 FOUNDATION OF CANADA ENGINEERING CORPORATION LIMITED 1974 Report on Yukon flood study submitted to Dept. of Indian Affairs and Northern Development, Northern Natural Resources and Environment Branch, Whitehorse. MAIN SUBJECT: Hydrology OTHER SUBJECTS: Meteorology OTHER MAP SHEETS: 105D 105E 105F 105L 105M 115I 115J 1150 115P 116B 1160 02-0091 115G 6114 14017 GAGE, M. "Fox Glacier", Yukon Territory, Canada. Journal of 1971 Glaciology 10(60):409. MAIN SUBJECT: Hydrology OTHER SUBJECTS: Nil OTHER MAP SHEETS: Nil

02-0092 105M 6415 13400 GLEESON, C.F. 1968 Manganese content of stream and spring sediments, Keno Hill area, Yukon Territory. Geological Survey of Canada, Preliminary map 55-1965. MAIN SUBJECT: Hydrology OTHER SUBJECTS: Nil OTHER MAP SHEETS: 106D 115P 02-0093 115G 6115 14017 GOODMAN, R.H., et al. 1975 Radio soundings on Trapridge Glacier, Yukon Territory, Canada. Journal of Glaciology 14(70):79-84. MAIN SUBJECT: Hydrology OTHER SUBJECTS: Nil OTHER MAP SHEETS: Nil 02-0094 115B 6103 14021 GREW, E., M. MELLOR 1966 High snowfields of the St. Elias Mountains, Yukon Territory, Canada. Cold Regions Research and Engineering Laboratory, Technical Report 177. Also In Icefield Ranges Research Project, Scientific Results, Vol. 1. American Geographical Society, Arctic Institute of North America, pp. 75-87, 1969. MAIN SUBJECT: Hydrology OTHER SUBJECTS: Meteorology OTHER MAP SHEETS: 115G 02-0095 117A 7000 13627 HERLINVEAUX, R.H., B. de LANGE BOOM 1974 Physical oceanography in the southern Beaufort Sea. Canada, Dept. of the Environment, Beaufort Sea Project Study D4, Interim report. Victoria, B.C. MAIN SUBJECT: Hydrology OTHER SUBJECTS: Nil OTHER MAP SHEETS: 117C 117D 02-0096 115G 6114 14017 HOFFMANN, J.W., G.K.C. CLARKE 1973 Periodic temperature instabilities in sub-polar glaciers. In The role of snow and ice in hydrology. Proceedings of Banff Symposia, Sept. 1972, International Hydrological Decade, Paris, UNESCO; Geneva, WMo; Budapest, IAHS., Vol. 1, pp. 445-453. See Clarke, G.K.C. and Hoffmann, J.W., 1972, Mimeo report. Dept. of Geophysics and Astronomy, University of British Columbia, Vancouver. See also Hoffman, J.W., M.Sc. Thesis, University of British Columbia, Vancouver, 1972. MAIN SUBJECT: Hydrology OTHER SUBJECTS: Nil OTHER MAP SHEETS: Nil

02-0097 115B 6046 13930 HOLDSWORTH, G. 1965 An examination and analysis of the formation of transverse crevasses, Kaskawulsh Glacier, Yukon Territory, Canada. Ohio State University, Institute of Polar Studies Report no. 16. 101 pp. Also In Icefield Ranges Research Project, Scientific Results, Vol. 1. American Geographical Society, Arctic Institute of North America, pp. 109-126, 1969. MAIN SUBJECT: Hydrology OTHER SUBJECTS: Nil OTHER MAP SHEETS: Nil 02-0098 115B 6046 13930 HOLDSWORTH, G. 1969 Primary transverse crevasses. Journal of Glaciology 8(52):107-130. MAIN SUBJECT: Hydrology OTHER SUBJECTS: Nil OTHER MAP SHEETS: Nil 02-0099 1160 6734 13950 HOLLINGSHEAD, A.B. 1973 Bank erosion protection on the Porcupine River at Old Crow, April 1973. Canada, Dept. of Indian Affairs and Northern Development, Northern Natural Resources and Environment Branch, Whitehorse. MAIN SUBJECT: Hydrology OTHER SUBJECTS: Quaternary Geoscience OTHER MAP SHEETS: Nil 02-0100 105A 6919 13934 HOLLINGSHEAD, A.B. 1975 Surface water data, Yukon Territory. Unpublished data. Canada, Dept. of Indian Affairs and Northern Development, Northern Natural Resources and Environment Branch, Whitehorse, Y.T. MAIN SUBJECT: Hydrology OTHER SUBJECTS: Nil OTHER MAP SHEETS: 105C 105D 105E 105F 105J 105K 105M 106F 115A 115G 115H 115I 1150 115P 116B 116H 1160 116P

02-0101 105K 6227 13347 HOOS, R., N. HOLMAN 1973 Rose Creek survey 1973, a preliminary assessment of the effects of Anvil Mine on the environmental quality of Rose Creek, Yukon. Canada, Dept. of the Environment, Environmental Protection Service, Pollution Abatement Branch, Pacific Region, Whitehorse. MAIN SUBJECT: Hydrology OTHER SUBJECTS: Nil OTHER MAP SHEETS: 105L 02-0102 1160 6940 14100 HOWARD, C.D.D. 1974 Mackenzie Gas pipeline, Alaska to Alberta - effects on the aquatic physical environment. In Environmental impact assessment of the portion of the Mackenzie Gas pipeline from Alaska to Alberta, Vol. 4, ch. 7. Environment Protection Board, Winnipeg, Man. MAIN SUBJECT: Hydrology OTHER SUBJECTS: Nil OTHER MAP SHEETS: 116P 117A 117B 117C 117D 02-0103 1160 6734 13950 HOWE, R. 1972 River bank protection, Old Crow. Government of the Yukon Territory, Dept. of Highways and Public Works, Whitehorse. MAIN SUBJECT: Hydrology OTHER SUBJECTS: Quaternary Geoscience OTHER MAP SHEETS: Nil 02-0104 105D 6036 13455 HYDROGEOLOGICAL CONSULTANTS LTD. 1973 Proposed groundwater supply, Wolf Creek Juvenile Training Centre, Yukon Territory. Consulting report prepared for Yukon Territorial Government, dated Aug. 16, 1973, Edmonton, Alberta. 48 pp. MAIN SUBJECT: Hydrology OTHER SUBJECTS: Nil OTHER MAP SHEETS: Nil 02-0105105A 6007 12849 HYDROGEOLOGICAL CONSULTANTS LTD. 1973 Town of Watson Lake 1973 aquifer testing program, production well no. 1. Consulting report dated June 18, 1973, Edmonton, Alberta. 33 pp. MAIN SUBJECT: Hydrology OTHER SUBJECTS: Nil OTHER MAP SHEETS: Nil

02-0106 105D 6042 13502 HYDROGEOLOGICAL CONSULTANTS LTD., et al. 1974 City of Whitehorse, warm water well no. 6. Consulting report dated Nov. 1974, Edmonton, Alberta. 49 pp. MAIN SUBJECT: Hydrology OTHER SUBJECTS: Nil OTHER MAP SHEETS: Nil 02-0107 115A 6045 13730 HYDROGEOLOGICAL CONSULTANTS LTD. 1974 Haines Junction, Yukon Territory, 1974 water well drilling. Consulting report, Edmonton, Alberta. MAIN SUBJECT: Hydrology OTHER SUBJECTS: Nil OTHER MAP SHEETS: Nil 02-0108 115A 6045 13730 HYDROGEOLOGICAL CONSULTANTS LTD. 1974 A review of groundwater data, Haines Junction, Yukon Territory. Consulting report dated Feb. 12, 1974. 16 pp. MAIN SUBJECT: Hydrology OTHER SUBJECTS: Nil OTHER MAP SHEETS: Nil 02-0109 105C 6010 13243 HYDROGEOLOGICAL CONSULTANTS LTD. 1974 A review of groundwater data, Teslin, Yukon Territory. Consulting report dated Feb. 16, 1974, Edmonton, Alberta. 10 pp. MAIN SUBJECT: Hydrology OTHER SUBJECTS: Nil OTHER MAP SHEETS: Nil 02-0110 105F 6159 13226 HYDROGEOLOGICAL CONSULTANTS LTD. 1974 A review of hydrogeological conditions near Ross River, Yukon Territory. Consulting report dated May 27, 1974, Edmonton, Alberta. 12 pp. MAIN SUBJECT: Hydrology OTHER SUBJECTS: Quaternary Geoscience OTHER MAP SHEETS: Nil 02-0111 105D 6051 13512 HYDROGEOLOGICAL CONSULTANTS LTD. 1974 Yukon Lands & Forests Service Takhini tree nursery, 1974 water well aquifer test. Consulting report, Edmonton, Alberta. MAIN SUBJECT: Hydrology OTHER SUBJECTS: Nil OTHER MAP SHEETS: Nil

02-0112 117A 6950 14100 HYDROGRAPHER OF THE NAVY 1966 Beaufort Sea. In Bering Sea and Strait Pilot, Chapter 10, pp. 425-437. 4th edition. Nautical Pilot no. 24, London. MAIN SUBJECT: Hydrology OTHER SUBJECTS: Transportation OTHER MAP SHEETS: 117C 117D 02-0113 105A 6428 14044 INTERA ENVIRONMENTAL CONSULTANTS LTD. 1975 Groundwater management study of the Yukon Territory. Consultants report dated Jan. 1975, for the Dept. of Indian Affairs and Northern Development, Controller of Water Rights, Whitehorse. MAIN SUBJECT: Hydrology OTHER SUBJECTS: Nil OTHER MAP SHEETS: 105C 105D 105F 105K 105M 115A 115G 115I 115J 116B 02-0114 105D 6043 13504 INTERNATIONAL WATER SUPPLY LTD. 1973 City of Whitehorse, Yukon Territory, report on warm water well test drilling program near McIntyre Creek pumping station. 13 pp. MAIN SUBJECT: Hydrology OTHER SUBJECTS: Nil OTHER MAP SHEETS: Nil 02-0115 115G 6115 14017 JARVIS, G.T. 1973 Thermal studies related to surging glacier. M.Sc. Thesis, University of British Columbia, Vancouver, B.C. MAIN SUBJECT: Hydrology OTHER SUBJECTS: Nil OTHER MAP SHEETS: Nil 02-0116 115G 6117 14010 JARVIS, G.T., G.K.C. CLARKE 1974 Thermal effects of crevassing on Steele Glacier, Yukon Territory. Journal of Glaciology 13(68):243-254. See also Jarvis, G.T., M.Sc. Thesis, University of British Columbia, Vancouver, 1973. MAIN SUBJECT: Hydrology OTHER SUBJECTS: Nil OTHER MAP SHEETS: Nil

02-0117 115B 6031 14010 NORTHWOOD, T.D., F.W. SIMPSON 1948 Depth measurements in the Seward icefield by sonic echo-ranging. National Research Council of Canada, Div. of Physics, Report PS-300. MAIN SUBJECT: Hydrology OTHER SUBJECTS: Nil OTHER MAP SHEETS: Nil 02-0118 115G 6114 13935 JOHNSON, P.G. 1972 A possible advanced hypsithermal position of Donjek Glacier. Arctic 25(4):302-305. Also <u>In</u> Icefield Ranges Research Project, Scientific Results, Vol. 4. American Geographical Society, Arctic Institute of North America, DD. 249-251, 1974. MAIN SUBJECT: Hydrology OTHER SUBJECTS: Quaternary Geoscience OTHER MAP SHEETS: Nil 02-0119 VOID 02-0120 115B 6039 14043 KEELER, C.M. 1969 Snow accumulation on Mount Logan, Yukon Territory. Water Resources Research 5(3):719-723. Also In Icefield Ranges Research Project, Scientific Results, Vol. 2. American Geographical Society, Arctic Institute of North America, pp. 33-36, 1970. MAIN SUBJECT: Hydrology OTHER SUBJECTS: Meteorology OTHER MAP SHEETS: Nil 02-0121 115B 13800 KONECNY, G. 1966 Applications of photogrammetry to surveys of glaciers in Canada and Alaska. Canadian Journal of Earth Sciences 3(6):783-798. MAIN SUBJECT: Hydrology OTHER SUBJECTS: Nil OTHER MAP SHEETS: Nil

```
02-0122 105F 6734 13950
KOTYK, E.
n.d. Internal memorandum, Dept. of Highways and Public Works,
      Government of the Yukon Territory: 1. flood control at
      Dawson; 2. flooding and bank stability at Mayo; 3.
      erosion at Old Crow. Whitehorse, Yukon Territory.
     MAIN SUBJECT: Hydrology
     OTHER SUBJECTS: Quaternary Geoscience
     OTHER MAP SHEETS: 116B 1160
02-0123 115G 6114 14017
KROUSE, H.R.
1971 Application of isotope techniques to glacier studies.
     In Demers, J., editor. Glaciers. Proceedings of Work-
      shop Seminar sponsored by Canadian National Committee for
      the International Hydrological Decade, Sept. 24-25, 1970,
      pp. 49-59. See also Krouse, H.R. et al., Symposium on
      isotopes and impurities in ice. 16th General Assembly
      of the I.U.G.G., Grenoble, 1975.
     MAIN SUBJECT: Hydrology
      OTHER SUBJECTS: Nil
      OTHER MAP SHEETS: Nil
02-0124 115B 6036 14030
LaBELLE, J.C.
1974 Snow studies at high elevations, Mt. Logan, Yukon. Ice-
      field Ranges Research Project, Scientific Results, Vol. 4.
     American Geographical Society, Arctic Institute of North
     America, pp. 211-218. See also Symposium on the Natural
      and Physical Environment of the St. Elias Mountains, Alaska
      and Yukon, University of Michigan, 1971.
     MAIN SUBJECT: Hydrology
      OTHER SUBJECTS: Nil
      OTHER MAP SHEETS: Nil
02-0125 115G 6139 14032
LAMBERT, H.F.J.
1920 Notes on the Klutlan Glacier and glaciers of the Pacific
      Coast Ranges through Canada and Alaska. Canadian
      Alpine Journal 11:147-155.
      MAIN SUBJECT: Hydrology
      OTHER SUBJECTS: Quaternary Geoscience
      OTHER MAP SHEETS: Nil
```

```
02-0126 115B 6044 13908
DOZIER, J.
1970 Part II - channel adjustments in supraglacial
      streams. Pages 67-117 In Loomis, S.R., et al.
      Studies of morphology and stream action on ablat-
      ing ice. Arctic Institute of North America, Re-
      search Paper no. 57. Also In Icefield Ranges Re-
      search Project, Scientific Results, Vol. 4.
      American Geographical Society, Arctic Institute
      of North America, pp. 189-205, 1974.
      MAIN SUBJECT: Hydrology
      OTHER SUBJECTS: Nil
      OTHER MAP SHEETS: Nil
02-0127 115B 6100 13800
SHARP, R.P.
1960 Glaciers. Condon lectures. University of Oregon,
      Eugene, Oregon. 78 pp.
      MAIN SUBJECT: Hydrology
      OTHER SUBJECTS: Nil
      OTHER MAP SHEETS: Nil
02-0128 105A 6734 13950
McAULLY, R.S.
1973 Magnitude of floods, Yukon Territory. Canada, Dept.
      of the Environment, Inland Waters Directorate,
      Water Survey of Canada, Planning and Studies Section,
      Vancouver, B.C.
      MAIN SUBJECT: Hydrology
      OTHER SUBJECTS: Nil
      OTHER MAP SHEETS: 105C 105D 105E 105F 105K 105M 106F
                         115A 115G 115I 1150 115P 116B 116H
                         1160
02-0129 117A 7000 13627
MacNEILL, M.
1974 Surface current survey in the southern Beaufort Sea.
      Canada, Dept. of the Environment, Beaufort Sea
      Project Study D3, Interim report, Victoria, B.C.
      MAIN SUBJECT: Hydrology
      OTHER SUBJECTS: Nil
      OTHER MAP SHEETS: 117C 117D
02-0130 115B 6050 13922
MACPHERSON, D.S.
1965 Variations in the abundance of 0<sup>18</sup> in ice and snow
      from the Kaskawulsh Glacier. M.Sc. thesis, University
      of Alberta. 77 pp.
      MAIN SUBJECT: Hydrology
      OTHER SUBJECTS: Nil
      OTHER MAP SHEETS: Nil
```

02-0131 115B 6045 13940 MACPHERSON, D.S., H.R. KROUSE 1967 $0^{18}/0^{16}$ ratios in snow and ice of the Hubbard and Kaskawulsh Glaciers. In Stout, G.E., editor. Isotope techniques in the hydrologic cycle. Symposium, University of Illinois, Urbana, 1965. American Geophysical Union, Geophysical Monograph, Series no. 11, 1967, pp. 180-194. Also In Icefield Ranges Research Project, Scientific Results, Vol. 1. American Geographical Society, Arctic Institute of North America, pp. 63-73, 1969. MAIN SUBJECT: Hydrology OTHER SUBJECTS: Nil OTHER MAP SHEETS: Nil 02-0132 115B 6051 13838 MARCUS, M.G. 1965 A hydrological traverse of glaciers in the St. Elias Mountains, Alaska-Yukon Territory. International Association Quaternary Research, VII Congress abstracts, p. 317, and Mimeo. 11 pp. Also, Unpublished preliminary data, pit locations and densities, ice field ranges, May - June 1965. Presented at International Association Quaternary Research VII Congress, held at Boulder, Colorado. MAIN SUBJECT: Hydrology OTHER SUBJECTS: Nil OTHER MAP SHEETS: Nil 02-0133 115B 6046 13900 MARCUS, M.G., R.H. RAGLE 1970 Snow accumulations in the Icefield Ranges, St. Elias Mountains, Yukon. Arctic and Alpine Research 2(4):277-292. Also In Icefield Ranges Research Project, Scientific results, Vol. 3. American Geographical Society, Arctic Institute of North America, pp. 131-142, 1972. MAIN SUBJECT: Hydrology OTHER SUBJECTS: Meteorology OTHER MAP SHEETS: Nil 02-0134 115B 6046 13941 MARCUS, M.G. 1974 A note on snow accumulation and climatic trends in the Icefield Ranges, 1969-1970. Icefield Ranges Research Project, Scientific Results, Vol. 4. American Geographical Society, Arctic Institute of North America, pp. 219-223. MAIN SUBJECT: Hydrology OTHER SUBJECTS: Nil OTHER MAP SHEETS: Nil

02-0135 1158 6139 14032 MEIER, M.F., A. POST 1969 What are glacier surges? Canadian Journal of Earth Sciences 6:807-817. MAIN SUBJECT: Hydrology OTHER SUBJECTS: Nil OTHER MAP SHEETS: 115G 02-0136 115B 6037 13957 MILLER, M.M. 1958 The role of diastrophism in the regimen of glaciers in the St. Elias District, Alaska. Journal of Glaciology 3(24):292-297. MAIN SUBJECT: Hydrology OTHER SUBJECTS: Meteorology OTHER MAP SHEETS: Nil 02-0137 105D 6355 13518 MONTREAL ENGINEERING COMPANY LIMITED 1974 Waste management - Yukon, base metal mines. Canada, Dept. of Indian Affairs and Northern Development, Whitehorse, Yukon Territory. MAIN SUBJECT: Hydrology OTHER SUBJECTS: Nil OTHER MAP SHEETS: 105K 105M 02-0138 105A 6020 12856 MURRAY, J.M., et al. 1972 Hydrologic and ecologic studies related to land use near Watson Lake, Yukon Territory. ALUR 71-72-03. Canada, Dept. of Indian Affairs and Northern Development, Arctic Land Use Research Program, Ottawa. MAIN SUBJECT: Hydrology OTHER SUBJECTS: Pedology/Vegetation OTHER MAP SHEETS: Nil 02-0139 105A 6020 12856 MURRAY, J.M., et al. 1973 Hydrologic and ecological studies related to land use near Watson Lake, Yukon Territory. ALUR 72-73-03. Canada, Dept. of Indian Affairs and Northern Development, Arctic Land Use Research Program, Ottawa. MAIN SUBJECTS: Hydrology OTHER SUBJECTS: Meteorology/Quaternary Geoscience/ Pedology/Vegetation OTHER MAP SHEETS: Nil

```
02-0140 105A 6020 12856
MURRAY, J.M., et al.
1974 Hydrologic and ecologic studies related to land use near
     Watson Lake, Yukon Territory. ALUR 73-74-03. Canada,
      Dept. of Indian Affairs and Northern Development, Arctic
     Land Use Research Program, Ottawa.
     MAIN SUBJECT: Hydrology
      OTHER SUBJECTS: Meteorology/Quaternary Geoscience/
                       Pedology/Vegetation
      OTHER MAP SHEETS: Nil
02-0141 117A 6926 13945
MUTCH, R.A., P.J. McCART
1974 Springs within the northern Yukon drainage system (Beau-
      fort Sea drainages). In Fisheries research associated
     with proposed gas pipeline routes in Alaska, Yukon and
      Northwest Territories. Canadian Arctic Gas Study Limited,
      Biological Report Series, Vol. 15, ch. 9, pp. 1-30.
     MAIN SUBJECT: Hydrology
     OTHER SUBJECTS: Fisheries Resources/Quaternary Geo-
                       science/Bedrock Geology
     OTHER MAP SHEETS: 117B 117C 117D
02-0142 115B 6110 13935
NELSEN, D.E.
1969 Radar sounding of glaciers in the Icefield Ranges. Ice-
      field Ranges Research Project, Scientific Results, Vol. 1.
     American Geographical Society, Arctic Institute of North
     America, pp. 107.
     MAIN SUBJECT: Hydrology
     OTHER SUBJECTS: Nil
     OTHER MAP SHEETS: 115G
02-0143
CIOV
02-0144 115B 6118 13957
NIELSEN, L.E.
1968 Some hypotheses on surging glaciers. Geological Soc-
      iety of America Bulletin 79(9):1195-1201.
     MAIN SUBJECT: Hydrology
      OTHER SUBJECTS: Nil
     OTHER MAP SHEETS: 115G
```

02-0145 115G 6118 13957 NIELSEN, L.E. 1969 The ice-dam, powder-flow theory of glacier surge. Canadian Journal of Earth Sciences 6:955-961. Also In Icefield Ranges Research Project, Scientific results, Vol. 3. American Geographical Society, Arctic Institute of North America, pp. 71-74, 1972. MAIN SUBJECT: Hydrology OTHER SUBJECTS: Nil OTHER MAP SHEETS: Nil 02-0146 105C 6404 13925 NORTHWEST HYDRAULIC CONSULTANTS LTD. 1974 Hydrologic and geomorphic characteristics of rivers and drainage basins in the Yukon Territory. Consultant report dated March, 1974, for Canada, Dept. of Indian Affairs and Northern Development, Whitehorse. MAIN SUBJECT: Hydrology OTHER SUBJECTS: Bedrock Geology/Quaternary Geoscience OTHER MAP SHEETS: 105D 105M 115G 115I 115P 116B 02-0147 105A 6404 13926 OWEN, E.B. Northern hydrogeological region. In Brown, I.C., edi-1967 tor. Groundwater in Canada. Geological Survey of Canada, Economic Geology Series, Report no. 24, pp. 193-194. MAIN SUBJECT: Hydrology **OTHER SUBJECTS:** Quaternary Geoscience/Economic Minerals -Bedrock/Industrial Surfical Deposits OTHER MAP SHEETS: 105C 105D 105M 115A 115G 115J 1150 116B 02-0148 1158 6056 14034 PAIGE, R.A. 1965 Advance of Walsh Glacier. Journal of Glaciology 5(42): 876-878. MAIN SUBJECT: Hydrology OTHER SUBJECTS: Quaternary Geoscience OTHER MAP SHEETS: Nil 02-0149 115B 6056 14034 POST, A. 1966 The recent surge of Walsh Glacier, Yukon and Alaska. Journal of Glaciology 6(45):375-381. MAIN SUBJECT: Hydrology OTHER SUBJECTS: Nil OTHER MAP SHEETS: Nil

02-0150 115B 6056 14034 POST, A. 1967 Walsh Glacier surge, 1966 observations. Journal of Glaciology 6(47):763-765. MAIN SUBJECT: Hydrology OTHER SUBJECTS: Nil OTHER MAP SHEETS: Nil 02-0151 115B 6127 14005 POST, A. 1969 Distribution of surging glaciers in western North America. Journal of Glaciology 8(53):229-240. MAIN SUBJECT: Hydrology OTHER SUBJECTS: Nil OTHER MAP SHEETS: 115G 02-0152 115B 6020 14037 POST, A. 1972 Periodic surge origin of folded medial moraines on Bering Piedmont Glacier, Alaska. Journal of Glaciology 11(62):219-226. MAIN SUBJECT: Hydrology OTHER SUBJECTS: Nil OTHER MAP SHEETS: Nil 02-0153 115B 102 13824 RAGLE, R.H. 1964 The Icefield Ranges Research Project, 1963. Arctic 17(1):55-57. MAIN SUBJECT: Hydrology OTHER SUBJECTS: Quaternary Geoscience OTHER MAP SHEETS: 115G 02-0154 115G 6114 14017 ROBERTS, B. 1971 Unauthorized names of glaciers. Journal of Glaciology 10(60):409.MAIN SUBJECT: Hydrology OTHER SUBJECTS: Nil OTHER MAP SHEETS: Nil 02-0155 115H 6125 13715 ROBERTSON, R.A., B.R. ELIASEN 1974 Environmental engineering studies associated with the Aishihik River hydroelectric development. Canada, Dept. of the Environment, Fisheries and Marine Service, Northern Operations Branch, Habitat Protection Unit, Pacific Region, Whitehorse. MAIN SUBJECT: Hydrology OTHER SUBJECTS: Nil OTHER MAP SHEETS: Nil

02-0156 115G 6118 13957 SHARP, R.P. 1947 The Wolf Creek Glaciers, St. Elias Range, Yukon Territory. Geographical Review 37(1):26-52. MAIN SUBJECT: Hydrology OTHER SUBJECTS: Nil OTHER MAP SHEETS: Nil 02-0157 115B 6031 14010 SHARP, R.P. 1951 Accumulation and ablation on the Seward-Melaspina glacier system, Canada-Alaska. Geological Society of America Bulletin 62:725-744. See also Abstract of paper presented at the Geological Society of America meeting in Los Angeles, March 23-24, 1959. MAIN SUBJECT: Hydrology OTHER SUBJECTS: Meteorology OTHER MAP SHEETS: Nil 02-0158 115B 6027 13955 SHARP, R.P. 1951 Features of the firn on Upper Seward Glacier, St. Elias Mountains, Canada. Journal of Geology 59:599-621. MAIN SUBJECTS: Hydrology OTHER SUBJECTS: Nil OTHER MAP SHEETS: Nil 02-0159 VOID 02-0160 115G 6118 13957 STANLEY, A.D. 1969 Observations on the surge of Steele Glacier, Yukon Territory, Canada. Canadian Journal of Earth Sciences 6(4): 819-830. Also In Icefield Ranges Research Project, Scientific Results, Vol. 3. American Geographical Society, Arctic Institute of North America, pp. 61-69, 1972. MAIN SUBJECT: Hydrology

OTHER SUBJECTS: Quaternary Geoscience OTHER MAP SHEETS: Nil 02-0161 115G 6118 13957 STANLEY, A.D. Study of the surging of Steele Glacier and pre-surge n.d. condition of Rusty Glacier. Canada, Dept. of the Environment, Inland Waters Directorate, Glaciology Division, Ottawa. In Progress. MAIN SUBJECT: Hydrology OTHER SUBJECTS: Nil OTHER MAP SHEETS: Nil 02-0162 105A 6734 13950 STANLEY ASSOCIATES ENGINEERING LTD. 1973 Pollution abatement in Yukon communities, a report prepared for the Government of the Yukon Territory. Edmonton, Alberta. 87 pp. MAIN SUBJECT: Hydrology OTHER SUBJECTS: Settlement Patterns OTHER MAP SHEETS: 105C 105D 105F 105K 105M 115A 115G 115I 115J 116B 1160 02-0163 115B 6036 14030 STENGLE, T.R., et al. 1973 Sampling of glacial snow for pesticide analysis: the high plateau glacier of Mt. Logan. Arctic 26(4):335-336. Icefield Ranges Research Project, Scientific Results, Vol. 4. American Geographical Society, Arctic Institute of North America, pp. 225-226. See Also Water Pollution Control Research Series, No. 16020 GAG 02/71, Environmental Protection Agency. MAIN SUBJECT: Hydrology OTHER SUBJECTS: Meteorology OTHER MAP SHEETS: Nil 02-0164 105A 6007 12849 THOMPSON, H.A., V. SPORNS 1964 Critical durations of snowmelt periods in the Liard and Hay River floods. Canada, Dept. of Transport, Meteorological Branch, Circular 4030, Tec. 517, Ottawa. MAIN SUBJECT: Hydrology OTHER SUBJECTS: Meteorology OTHER MAP SHEETS: Nil 02-0165 115G 6118 13957 THOMSON, S. 1972 Movement observations on the terminus area of the Steele Glacier. Icefield Ranges Research Project, Scientific Results, Vol. 3. American Geographical Society, Arctic Institute of North America, pp. 29-37. MAIN SUBJECT: Hydrology OTHER SUBJECTS: Nil OTHER MAP SHEETS: Nil

02-0166 115A 6043 13715 UNDERWOOD, McLELLAN AND ASSOCIATES LTD. 1970 Groundwater investigation and water well construction for Hudson Yukon Mining Co. Ltd., Wellgreen, Yukon Territory. Vol. 1, 37 pp.; Vol. 2, Appendix. MAIN SUBJECT: Hydrology OTHER SUBJECTS: Nil OTHER MAP SHEETS: Nil 02-0167 117C 6950 14100 U.S. COAST AND GEODETIC SURVEY 1974 United States Coast Pilot no. 9: Pacific and Arctic Coasts; Alaska, Cape Spencer to Beaufort Sea. U.S. Dept. of Commerce, Washington, D.C. MAIN SUBJECT: Hydrology OTHER SUBJECTS: Transportation OTHER MAP SHEETS: 117D 02-0168 105A 6019 12903 UNIVERSITY OF SASKATCHEWAN 1970 Arctic Land Use Research - LURE no. 1, final report. Prepared for Canada, Dept. of Indian Affairs and Northern Development, Ottawa. MAIN SUBJECT: Hydrology OTHER SUBJECTS: Quaternary Geoscience/Oil and Gas/ Forestry/Vegetation OTHER MAP SHEETS: Nil 02-0169 105D 6053 13522 VAN EVERDINGEN, R.O. 1973 Analytical results for samples from Takhini Hot Spring, Y.T. Unpublished MS N73-7. Canada, Dept. of the Environment, Inland Waters Directorate, Calgary. 9 pp. MAIN SUBJECT: Hydrology OTHER SUBJECTS: Nil OTHER MAP SHEETS: Nil 02-0170 106L 6900 13600 VAN EVERDINGEN, R.O. 1973 Groundwater contribution to rivers of the Porcupine drainage basin, Yukon Territory. Unpublished MS. Canada, Dept. of the Environment, Inland Waters Directorate, Calgary. 26 pp. MAIN SUBJECT: Hydrology OTHER SUBJECTS: Nil OTHER MAP SHEETS: 116G 116H 116I 116J 116O 116P 117A 117B

02-0171 105M 6315 13550 VAN EVERDINGEN, R.O. 1973 Report on investigation of MacArthur Hot Springs, Yukon Territory. Unpublished MS no. N73-6. Canada, Dept. of the Environment, Inland Waters Directorate, Calgary. 8 pp. MAIN SUBJECT: Hydrology OTHER SUBJECTS: Nil OTHER MAP SHEETS: Nil 02-0172 105A 6019 12903 VERSCHUREN, J.P., R.H. COOPER 1971 Arctic Land Use Research - LURE no. 1, final report. Prepared by the University of Alberta for Canada, Dept. of Indian Affairs and Northern Development, Ottawa. MAIN SUBJECT: Hydrology OTHER SUBJECTS: Nil OTHER MAP SHEETS: Nil 02-0173 105A 6159 13222 VERSCHUREN, J.P., M.E. QAZI 1973 Classification of stream flow and fluvial geomorphology characteristics near Watson Lake, Yukon Territory. ALUR 72-73-02. Canada, Dept. of Indian Affairs and Northern Devleopment, Arctic Land Use Research Program, Ottawa. MAIN SUBJECT: Hydrology OTHER SUBJECTS: Meteorology/Quaternary Geoscience/ Pedology/Vegetation OTHER MPA SHEETS: 105B 105C 105D 105F 115A 02-0174 105A 6734 13953 VERSCHUREN, J.P., M.E. QAZI 1973 Hydrograph shape as a function of drainage basin characteristics for selected rivers in Northwest Canada. ALUR 72-73-42. Canada, Dept. of Indian Affairs and Northern Development, Arctic Land Use Research Program, Ottawa. MAIN SUBJECT: Hydrology OTHER SUBJECTS: Nil OTHER MAP SHEETS: 105C 105D 105E 105F 105M 115A 115G 115I 1150 115P 116B 1160 116P 02-0175 105A 6040 12925 VERSCHUREN, J.P., M. BRISTOL 1974 Runoff from small watersheds and river bank erosion near Watson Lake, Yukon Territory. ALUR 73-74-02. Canada, Dept. of Indian Affairs and Northern Development, Arctic Land Use Research Program, Ottawa. MAIN SUBJECT: Hydrology OTHER SUBJECTS: Quaternary Geoscience/Pedology OTHER MAP SHEETS: 105B

02-0176 1158 6047 13925 WAGNER, W.P. 1963 Snow faces on the Kaskawulsh Glacier, Yukon Territory, Canada. M.S. Thesis, University of Michigan. Also In Icefield Ranges Research Project, Scientific Results, Vol. 1. American Geographical Society, Arctic Institute of North America, pp. 55-62, 1969. MAIN SUBJECT: Hydrology OTHER SUBJECTS: Nil OTHER MAP SHEETS: Nil 02-0177 115B 6048 13938 WAGNER, W.P. 1969 Description and evolution of snow and ice features and snow surface forms on the Kaskawulsh Glacier. Icefield Ranges Research Project, Scientific Results, Vol. 1. American Geographical Society, Arctic Institute of North America, pp. 51-53. MAIN SUBJECT: Hydrology OTHER SUBJECTS: Nil OTHER MAP SHEETS: Nil 02-0178 117A 6856 13703 WALKER, H.J., J.M. MCCLOY 1969 Morphologic change in two arctic deltas: Blow River Delta, Yukon Territory and Colville River Delta, Alaska. Arctic Institute of North America Research Paper no. 49. 91 pp. MAIN SUBJECT: Hydrology OTHER SUBJECTS: Quaternary Geoscience OTHER MAP SHEETS: Nil 02-0179 115G 6114 14017 WEST, K.E., H.R. KROUSE 1970 $H_2^{18}O/H_2^{16}O$ variations in snow and ice of the St. Elias Mountain Ranges (Alaska-Yukon border). In Ogata, K. and T. Hayakawa, editors. Recent developments in mass spectroscopy. University of Tokyo Press, Tokyo, pp. 728-734. See also West, K.E., Ph.D. Thesis, University of Alberta, 123 pp., 1972. MAIN SUBJECT: Hydrology OTHER SUBJECTS: Nil OTHER MAP SHEETS: Nil 02-0180 115B 6114 14017 WEST, K.E., H.R. KROUSE 1972 Abundances of isotopic species of water in the St. Elias Mountains. Icefield Ranges Research Project, Scientific Results, Vol. 3. American Geographical Society, Arctic Institute of North America, pp. 117-130. MAIN SUBJECT: Hydrology OTHER SUBJECTS: Nil OTHER MAP SHEETS: 115G

02-0181 117A 7000 13627 WIGEN, S.O., et al. 1974 Near bottom currents and offshore tides. Canada, Dept. of the Environment, Beaufort Sea Project Study D2, Interim report. Victoria, B.C. MAIN SUBJECT: Hydrology OTHER SUBJECTS: Nil OTHER MAP SHEETS: 117D 02-0182 1160 6734 13950 WILLIAMS, C. 1971 Bank protection - Old Crow, March 14, 1971. Canada, Dept. of Indian Affairs and Northern Development, Northern Natural Resources and Environment Branch, Whitehorse. MAIN SUBJECT: Hydrology OTHER SUBJECTS: Quaternary Geoscience OTHER MAP SHEETS: Nil 02-0183 115G 6142 13948 WILLIAMS, P.F., B.R. RUST 1969 The sedimentology of a braided river. Journal of Sedimentary Petrology 39(2):649-679. Also In Icefield Ranges Research Project, Scientific Results, Vol. 3. American Geographical Society, Arctic Institute of North America, pp. 183-210, 1972. MAIN SUBJECT: Hydrology OTHER SUBJECTS: Quaternary Geoscience OTHER MAP SHEETS: Nil 02-0184 105C 6010 13420 WITHLER, I.L. 1956 A limnological survey of Atlin and southern Tagish Lakes, with special reference to their proposed use as hydroelectric storage reservoirs. British Columbia Game Commission, Management Publication no. 5. MAIN SUBJECT: Hydrology OTHER SUBJECTS: Nil OTHER MAP SHEETS: 105D 02-0185 117A 6925 13835 WONG, C.S., et al. 1974 Distribution of tar and other particulate pollutants along the Beaufort Sea Coast. Canada, Dept. of the Environment, Beaufort Sea Project Study C1, interim report. Victoria, B.C. MAIN SUBJECT: Hydrology OTHER SUBJECTS: Quaternary Geoscience/Fisheries Resources OTHER MAP SHEETS: 117D

02-0186 115G 6118 13957 WOOD, W.A. 1967 Glaciology: chaos in nature. Explorers Journal 45(2): 79-87. MAIN SUBJECT: Hydrology OTHER SUBJECTS: Nil OTHER MAP SHEETS: Nil 02-0187 115G 6118 13957 WOOD, W.A. 1967 Steele Glacier surge. American Alpine Journal 15(2): 279-281. MAIN SUBJECT: Hydrology OTHER SUBJECTS: Nil OTHER MAP SHEETS: Nil 02-0188 1156 6118 13957 WOOD, W.A. 1972 Steele Glacier, 1935-1968. Icefield Ranges Research Project, Scientific Results, Vol. 3. American Geographical Society, Arctic Institute of North America, pp. 1-8. MAIN SUBJECT: Hydrology OTHER SUBJECTS: Nil OTHER MAP SHEETS: Nil 02-0189 105D 6043 13504 YUKON TERRITORY, WATER BOARD 1973 The transcript of a public hearing held in the auditorium of the YWCA (City of Whitehorse application to obtain 4¹/₂ million gallons/day and dispose of 3 million gallons/day). October 17, 1973. MAIN SUBJECT: Hydrology OTHER SUBJECTS: Nil OTHER MAP SHEETS: 105E

02-0190 117A 6865 13703 McCLOY, J.M. 1970 Hydrometeorological relationships and their effects on the levees of a small arctic delta. Geografiska Annaler (Ser. A) 52A(3-4):223-241. MAIN SUBJECT: Hydrology OTHER SUBJECTS: Quaternary Geoscience OTHER MAP SHEETS: Nil 02-0191 105A 6940 14100 . VERSCHUREN, J.P., J.P. NUTTALL 1973 River ice in Northwest Canada. ALUR 72-73-43. Canada, Dept. of Indian Affairs and Northern Development, Arctic Land Use Research Program, Ottawa. MAIN SUBJECT: Hydrology OTHER SUBJECTS: Nil OTHER MAP SHEETS: 105C 105D 105E 105F 105M 106F 115A 115G 115H 115I 1150 116B 116H 1160 116P 02-0192 117A 6936 14007 ABRAHAMSSON, K.V. 1966 Arctic environmental changes; final report. Arctic Institute of North America Research Paper no. 39. 79 pp. MAIN SUBJECT: Hydrology OTHER SUBJECTS: Meteorology/Quaternary Geoscience OTHER MAP SHEETS: 117C 117D 02-0193 115B 6031 14010 SHARP, R.P. 1948 Glaciological studies on the Seward ice field, Canada, during 1948. Geological Society of America Bulletin 59(12, Pt.2):1944. MAIN SUBJECT: Hydrology OTHER SUBJECTS: Nil OTHER MAP SHEETS: Nil 02-0194 115B 6031 14010 SHARP, R.P. 1949 Features of the Seward firn field, St. Elias Range, Canada. Geological Society of America Bulletin 60(12, Pt. 2):1919. MAIN SUBJECT: Hydrology OTHER SUBJECTS: Nil OTHER MAP SHEETS: Nil

02-0195 115B 6035 14039 SHARP, R.P. 1951 Thermal regimen of firn on upper Seward Glacier, Yukon Territory, Canada. Journal of Glaciology 1(9):476-487. MAIN SUBJECT: Hydrology OTHER SUBJECTS: Nil OTHER MAP SHEETS: Nil 02-0196 115B 6031 14010 SHARP, R.P. 1952 Meltwater behaviour in firn on upper Seward Glacier, St. Elias Mountains, Canada. California Institute of Technology, Division of Geological Sciences Contribution No. 563. Also In General Assembly of Brussels, International Union of Geodesy and Geophysics, International Association of Scientific Hydrology, Publication No. 32, pp. 246-253. MAIN SUBJECT: Hydrology OTHER SUBJECTS: Nil OTHER MAP SHEETS: Nil 02-0197 106D 6500 13400 SLAYMAKER, H.O. 1972 Sediment yield and sediment control in the Canadian Cordillera. Pages 235-245 In Slaymaker, O., and H.J. McPherson (Eds.). Mountain geomorphology processes in the Canadian Cordillera. B.C. Geographical Series No. 14. Tantalus Research Ltd., Vancouver. MAIN SUBJECT: Hydrology OTHER SUBJECTS: Quaternary Geoscience OTHER MAP SHEETS: 116B 02-0198 1156 6113 14020 HANSON, D.J. 1971 Temperature distributions in surging glaciers. B.A.Sc. thesis, Dept. of Geophysics and Astronomy, University of British Columbia, Vancouver, B.C. 23 pp. + Appendices. MAIN SUBJECT: Hydrology OTHER SUBJECTS: Nil OTHER MAP SHEETS: Nil

02-0199 1156 6115 14017 JARVIS, G.T., G.K.C. CLARKE 1975 The thermal regime of Trapridge Glacier and its relevance to glacier surgery. Journal of Glaciology 14(71):235-250. (See also Jarvis, G.T., 1973, M.Sc. thesis, University of British Columbia, Vancouver.) MAIN SUBJECT: Hydrology OTHER SUBJECTS: Nil OTHER MAP SHEETS: Nil 02-0200 115G 6118 13957 CLARKE, G.K.C. 1976 Thermal regulation of glacier surging. Journal of Glaciology (Thermal Regime Symposium Volume), Vol. 16(74). MAIN SUBJECT: Hydrology OTHER SUBJECTS: Nil OTHER MAP SHEETS: Nil 02-0201 1156 6118 13957 CLARKE, G.K.C., G.T. JARVIS 1976 Post surge temperatures in Steele Glacier. Journal of Glaciology (Thermal Regime Symposium Volume), Vol. 16(74). MAIN SUBJECT: Hydrology OTHER SUBJECTS: Nil OTHER MAP SHEETS: Nil 02-0202 115G 6116 14012 COLLINS, S.G., G.K.C. CLARKE 1976 Bathymetry and mapping of a surge-dammed lake. M.S. Report, Dept. of Geophysics, University of British Columbia, Vancouver, B.C. MAIN SUBJECT: Hydrology OTHER SUBJECTS: Nil OTHER MAP SHEETS: Nil 02-0203 115B 6200 13800 HORVATH, E.V., W.O. FIELD 1969 References to glacier surges in North America. Canadian Journal of Earth Sciences 6(4 pt.2):845-851. MAIN SUBJECT: Hydrology OTHER SUBJECTS: Nil **`**1. OTHER MAP SHEETS: 115G

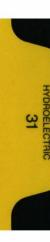
02-0204 115B 6031 14010 SHARP, R.P. 1949 Glaciological studies on the Seward Icefield, Canada, during 1948. Bull. Geological Society of America 60(12, pt. 2):1944. MAIN SUBJECT: Hydrology OTHER SUBJECTS: Nil OTHER MAP SHEETS: Nil 02-0205 115B 6100 13800 MARCUS, M.G. 1969 Icefield Ranges Research Project, 1968. Arctic 22(2): 160-162. MAIN SUBJECT: Hydrology OTHER SUBJECTS: Meteorology OTHER MAP SHEETS: 115G 02-0206 115B 6047 13926 YOSHINO, T. 1972 The effects of a subarctic glacier on radio-wave propogation in summer. Icefield Ranges Research Project, Scientific Results, Vol. 3. American Geographical Society, Arctic Institute of North America, pp. 143-152. MAIN SUBJECT: Hydrology OTHER SUBJECTS: Transportation OTHER MAP SHEETS: Nil 02-0207 115A 6200 13800 RAGLE, R.H. 1967 Icefield Ranges Research Project, St. Elias Mountains, Yukon, 1966. Arctic 20(1):49-53. MAIN SUBJECT: Hydrology OTHER SUBJECTS: Meteorology/Bedrock Geology/ Quaternary Geoscience/Pedology/ Vegetation/Birds OTHER MAP SHEETS: 115B 115G 02-0208 1158 6031 14010 SHARP, R.P. 1949 Status report of glaciological work on the Seward Ice Field, Yukon Territory. American Alpine Journal 7(2):178-183. MAIN SUBJECT: Hydrology OTHER SUBJECTS: Nil OTHER MAP SHEETS: Nil

02-0209 105D 6100 13600 ØSTREM, G. 1972 Height of glaciation level in northern British Columbia and southeastern Alaska. Geografiska Annaler 54(Ser.A): 76-84. MAIN SUBJECT: Hydrology OTHER SUBJECTS: Meteorology OTHER MAP SHEETS: Nil 02-0210 115B 6100 13800 BECKER, A. 1965 Geophysical survey, IRRP 1962, final report. Unpublished Mimeo. Centre de Recherches Geophysiques, Garchy (Nievre), France. 8 pp. MAIN SUBJECT: Hydrology OTHER SUBJECTS: Nil OTHER MAP SHEETS: Nil 02-0211 115B 6200 13800 CAMERON, R.L. 1974 Glaciological studies on the St. Elias Mountains, Alaska -Yukon Territory, 1968. National Geographic Society. Research Reports, In Press. Washington, D.C. MAIN SUBJECT: Hydrology OTHER SUBJECTS: Nil OTHER MAP SHEETS: 115G 02-0212 115B 6047 13927 SHIMIZU, K., G. WAKAHAMA 1965 On the firn study in the accumulation area of Kaskawulsh Glacier, Canada. Teion Kagaku, Series A, No. 23: 137-156. MAIN SUBJECT: Hydrology OTHER SUBJECTS: Nil OTHER MAP SHEETS: Nil 02-0213 115G 6113 14020 STEINKE, T. 1968 "Fox" Glacier studies, 1967. Arctic Institute of North America, Mimeo data report. 93 pp. MAIN SUBJECT: Hydrology OTHER SUBJECTS: Nil OTHER MAP SHEETS: Nil

02-0214 115B 6200 13800 RAGLE, R.H. 1974 Glacier inventory of Donjek River hydrologic basin, St. Elias Mountains, Yukon. Progress Report by the Arctic Institute of North America to the Glaciology Division, Canada Dept. of the Environment. Contract OSP2-0077. 22 pp. MAIN SUBJECT: Hydrology OTHER SUBJECTS: Nil OTHER MAP SHEETS: 115G
02-0215 115A 6200 13800 RAGLE, R.H., S.G. COLLINS 1975 Report on the glacier inventory of the St. Elias Mountains of Canada for year 1974-1975. Progress report by the Arctic Institute of North America to the Glaciology Division, Canada, Dept. of the Environment. Contract OSP4-0010. 16 pp. MAIN SUBJECT: Hydrology OTHER SUBJECTS: Nil OTHER MAP SHEETS: 115B 115G
02-0216 115B 6200 13800 RAGLE, R.H., et al. 1974 Report on the glacier inventory studies during 1973- 1974, Arctic Institute of North America. Progress report by the Arctic Institute of North America to the Glaciology Division, Canada Dept. of the Environment. Contract OSP2-0077. 12 pp. MAIN SUBJECT: Hydrology OTHER SUBJECTS: Nil OTHER MAP SHEETS: 115G
02-0217 115B 6200 13800 RAGLE, R.H., et al. 1973 Glacier inventory of the Donjek River hydrologic basin, St. Elias Mountains, Yukon Territory, Canada. Progress report by the Arctic Institute of North America to the Glaciology Division, Canada Dept. of the Environment. Contract OGR2-0282. 22 pp. MAIN SUBJECT: Hydrology OTHER SUBJECTS: Nil OTHER MAP SHEETS: 115G
02-0218 115G 6123 13944 RAGLE, R.H., et al. 1972 Glacier inventory of Steele Creek drainage basin; a pilot study for an inventory of Canadian glaciers in the St. Elias Mountains, Yukon and British Columbia. Progress Report by the Arctic Institute of North America to the Glaciology Division, Canada Dept. of the Environment. Contract OGR2-0280. 28 pp. MAIN SUBJECT: Hydrology OTHER SUBJECTS: Nil OTHER MAP SHEETS: Nil

02-0219 ALL 6940 14100
HENOCH, W.E.S., A.D STANLEY
1967 Glacier map of Yukon Territory and District of Mackenzie. Canada, Dept. of Energy, Mines and Resources, Inland Waters Branch, Glaciology Section, Ottawa. Scale 1:1,000,000.
MAIN SUBJECT: Hydrology
OTHER SUBJECTS: Nil
OTHER MAP SHEETS: ALL
.
O2-0220 ALL 6940 14100
STICKLING, W.
1973 Sediment loads in Canadian rivers. Pages 38-72 In Fluvial processes and sedimentation. Proceedings, Hydrology Symposium, held at the University of Alberta by the National Research Council, Ottawa.

- MAIN SUBJECT: Hydrology OTHER SUBJECTS: Nil
- OTHER MAP SHEETS: ALL



YUKON LAND AND RESOURCE INVENTORY

BIBLIOGRAPHIC INDEX BOOK

SUBJECT CATEGORY 31 HYDROELECTRIC

,

GOVERNMENT OF THE YUKON TERRITORY

Canada Copyrights Reserved 1977

31-0001 105C 6249 13727 BOYER, L. 1960 A geological investigation of potential dam sites, Yukon Territory. M.Sc. Thesis, Geological Engineering, Washington University, St. Louis, Mo. 62 pp. MAIN SUBJECT: Hydroelectric OTHER SUBJECTS: Quaternary Geoscience/Bedrock Geology OTHER MAP SHEETS: 105E 115I 31-0002 1058 6442 14058 CANADA, WATER RESOURCES BRANCH 1962 Yukon River basin report. Canada, Dept. of Northern Affairs and Natural Resources, Water Resources Branch, Vancouver. 2 appendices. MAIN SUBJECT: Hydroelectric OTHER SUBJECTS: Meteorology/Hydrology/Bedrock Geology/ Pedology/Settlement Patterns/Economic Minerals/Industrial Surficial Deposits OTHER MAP SHEETS: 105C 105D 105E 105F 105G 105J 105K 105L 105M 105N 115A 115G 115H 115I 115J 1150 115P 116B 31-0003 105C 6440 14100 CANADA, WATER RESOURCES BRANCH 1965 Position paper, power development on the Yukon River. Confidential, unpublished report. Canada, Dept. of Northern Affairs and Natural Resources, Water Resources Branch, Ottawa. MAIN SUBJECT: Hydroelectric OTHER SUBJECTS: Nil OTHER MAP SHEETS: 105D 105E 105F 105G 105K 105L 105M 115G 115I 115J 1150 115P 116B 31-0004 106B 6842 14004 CANADA, WATER RESOURCES BRANCH Report on the hydro-electric power resources on the 1965 Porcupine, Peel and Rat River Region, Yukon and Northwest Territories. Canada, Dept. of Northern Affairs and Natural Resources, Water Resources Branch, Ottawa. MAIN SUBJECT: Hydroelectric OTHER SUBJECTS: Hydrology OTHER MAP SHEETS: 106C 106D 106E 106F 106K 106L 116A 116B 116G 116H 116I 116J 1160 116P 117A 117B 31-0005 105C 6157 13514 CANADA, WATER RESOURCES BRANCH 1966 A preliminary appraisal of the Yukon-Taiya and Yukon-Taku storage and power schemes. Confidential, unpublished report. Canada, Dept. of Northern Affairs and Natural Resources, Water Resources Branch, Ottawa. MAIN SUBJECT: Hydroelectric OTHER SUBJECTS: Meteorology/Hydrology/Bedrock Geology/ Quaternary Geoscience OTHER MAP SHEETS: 105D 105E

31-0006 115H 6138 13727 CANADA, WATER RESOURCES BRANCH 1970 A hearing called by Y.T. Water Board pursuant to section 15 (2) of Northern Inland Waters Act, RSC 1970, Chapter 28,883 in connection with an application by NCPC for the use of waters in the Aishihik Drainage Basin. Canada, Dept. of Indian Affairs and Northern Development, Water Resources Branch, Whitehorse, Yukon Territory. MAIN SUBJECT: Hydroelectric OTHER SUBJECTS: Settlement Patterns OTHER MAP SHEETS: Nil 31-0007 105C 6157 13514 CANADA, WATER RESOURCES BRANCH 1970 Revised cost estimates for the Yukon-Taiya and Yukon-Taku storage and power schemes. Canada, Dept. of Indian Affairs and Northern Development, Water Resources Branch, Engineering Division, Project Design and Appraisal Section, Ottawa. MAIN SUBJECT: Hydroelectric OTHER SUBJECTS: Nil OTHER MAP SHEETS: 105D 105E 31-0008 115H 6138 13727 CANADA, WATER RESOURCES BRANCH 1972 Transcript of public hearing held into the proposal by NCPC to develop the hydro-electrical potential of the Aishihik Drainage Basin, Whitehorse, Y.T., May 24, 1972. Canada, Dept. of Indian Affairs and Northern Development, Water Resources Branch, Whitehorse. MAIN SUBJECT: Hydroelectric OTHER SUBJECTS: Nil OTHER MAP SHEETS: Nil 31-0009 115H 6138 13727 CRIPPEN, G.E., AND ASSOCIATES LTD. 1972 Aishihik River power development. Engineering report prepared for Nothern Canada Power Commission, Edmonton, Alberta. Vancouver, B.C. MAIN SUBJECT: Hydroelectric OTHER SUBJECTS: Hydrology OTHER MAP SHEETS: Nil

31-0010 115H 6138 13727 CRIPPEN, G.E., AND ASSOCIATES LTD. 1972 Aishihik River power development: supplementary report. Prepared for Northern Canada power Commission, Edmonton, Alberta. Vancouver, B.C. MAIN SUBJECT: Hydroelectric OTHER SUBJECTS: Bedrock Geology/Pedology OTHER MAP SHEETS: Nil 31-0011 115H 6138 13727 CRIPPEN ENGINEERING LTD. 1975 Aishihik River power development, Aishihik - Whitehorse system study, phase II Report. Prepared for Northern Canada Power Commission, Edmonton, Alberta. MAIN SUBJECT: Hydroelectric OTHER SUBJECTS: Nil OTHER MAP SHEETS: Nil 31-0012 115H 6138 13727 CRIPPEN ENGINEERING LTD., PEARSE BOWDEN ECONOMIC CONSULTANTS LTD. 1975 Review of power system and environmental studies and recommended water licence application, NCPC Aishihik River power development. Prepared for Northern Canada Power Commission, Edmonton, Alberta. MAIN SUBJECT: Hydroelectric OTHER SUBJECTS: Hydrology OTHER MAP SHEETS: Nil 31-0013 095C 6422 14044 GEPAC CONSULTANTS LTD. Power inventory of Canada's northern regions. For Canada, 1971 Dept. of Indian Affairs and Northern Development, Ottawa. Vancouver, B.C. MAIN SUBJECT: Hydroelectric OTHER SUBJECTS: Hydrology/Bedrock Geology/Quaternary Geoscience OTHER MAP SHEETS: 105C 105D 105F 105J 105K 105L 105M 105N 115G 115H 115I 1150 115P 116B 31-0014 106E 6727 14040 GEPAC CONSULTANTS LTD. Yukon and Northwest Territories power survey, pre-recon-1971 aissance study: final report. Prepared for Dept. of Indian Affairs and Northern Development, Ottawa. MAIN SUBJECT: Hydroelectric OTHER SUBJECTS: Nil

OTHER MAP SHEETS: 106K 106L 1160 116P

31-0015 115H 6138 13727 GILL, D., A.D. COOKE 1974 Controversies over hydroelectric developments in subarctic Canada. Polar Record 17(107):109. MAIN SUBJECT: Hydroelectric OTHER SUBJECTS: Nil OTHER MAP SHEETS: Nil 31-0016 105C 6422 14044 INGLEDOW, T., AND ASSOCIATES LTD. 1968 Hydro-electric resources survey of the central Yukon Territory. Prepared for Canada, Dept. of Indian Affairs and Northern Development, Ottawa. 2 Volumes. MAIN SUBJECT: Hydroelectric OTHER SUBJECTS: Hydrology/Bedrock Geology/Quaternary Geoscience OTHER MAP SHEETS: 105D 105F 105K 105L 105M 105N 115G 115H 115I 1150 115P 116B 31-0017 095C 6055 12908 INGLEDOW, T., AND ASSOCIATES LTD. 1970 Power survey of the Liard River Basin, Yukon and Northwest Territories, final report. Prepared for Canada. Dept. of Indian Affairs and Northern Development, Ottawa. MAIN SUBJECT: Hydroelectric OTHER SUBJECTS: Hydrology OTHER MAP SHEETS: 095D 105A 31-0018 105D 6040 13502 McCLELLAN, L.N., L.G. PULS 1948 Report on the potential hydroelectric power of Southeast Alaska and the Yukon Territory. U.S. Dept. of the Interior, Washington, D.C. MAIN SUBJECT: Hydroelectric OTHER SUBJECTS: Nil OTHER MAP SHEETS: Nil 31-0019 105A 6252 13612 MONTREAL ENGINEERING COMPANY LTD. 1966 Power supply for the Yukon, addendum to preliminary appraisal, July 1966. Prepared for Northern Canada Power Commission, Edmonton, Alberta. 28 pp. MAIN SUBJECT: Hydroelectric OTHER SUBJECTS: Hydrology OTHER MAP SHEETS: 1151

```
31-0020 105E 6157 13514
OWEN, E.B.
1959 Big Salmon dam site (map and preliminary report),
      Yukon River drainage basin dam site investigation,
      site no. 4. Unpublished Report. Geological Survey
      of Canada, Topical Report No. 10.
      MAIN SUBJECT: Hydroelectric
      OTHER SUBJECTS: Hydrology/Bedrock Geology/Quaternary
                       Geoscience/Vegetation
      OTHER MAP SHEETS: Nil
31-0021 1151 6217 13621
OWEN, E.B.
1959 Five Finger Rapids dam site, (map and preliminary
      report), Yukon River drainage basin dam site investiga-
      tion, site no. 5. Unpublished Report. Geological
      Survey of Canada, Topical Report No. 11.
      MAIN SUBJECT: Hydroelectric
      OTHER SUBJECTS: Hydrology/Bedrock Geology/Quaternary
                       Geoscience/Vegetation
      OTHER MAP SHEETS: Nil
31-0022 1151 6218 13624
OWEN, E.B.
1959 Five Finger Rapids draw extension, (map and preliminary
      report), Yukon River drainage basin dam site investiga-
      tion, site no. 6. Unpublished Report. Geological Survey of Canada, Topical Report No. 12.
      MAIN SUBJECT: Hydroelectric
      OTHER SUBJECTS: Hydrology/Bedrock Geology/Quaternary
                       Geoscience
      OTHER MAP SHEETS: Nil
31-0023 1151 6248 13727
OWEN, E.B.
1959 Fort Selkirk dam site (map and preliminary report),
      Yukon River drainage basin dam site investigation,
      site no. 9. Unpublished report. Geological Survey
      of Canada, Topical Report No. 15.
      MAIN SUBJECT: Hydroelectric
      OTHER SUBJECTS: Nil
      OTHER MAP SHEETS: Nil
```

31-0024 1151 6247 13729 OWEN, E.B. 1959 Fort Selkirk Saddle dam site (map and preliminary report), Yukon river drainage basin dam site investigation, site no. 10. Unpublished report. Geological Survey of Canada, Topical Report No. 16. MAIN SUBJECT: Hydroelectric OTHER SUBJECTS: Hydrology/Bedrock Geology/Quaternary Geoscience/Vegetation OTHER MAP SHEETS: Nil 31-0025 105E 6134 13453 OWEN, E.B. 1959 Hootalinqua dam site, (map and preliminary report), Yukon River drainage basin dam site investigation, site no. 3. Unpublished report. Geological Survey of Canada, Topical Report No. 9. MAIN SUBJECT: Hydroelectric OTHER SUBJECTS: Hydrology/Bedrock Geology/Quaternary Geoscience/Vegetation OTHER MAP SHEETS: Nil 31-0026 105D 6056 13401 OWEN, E.B. 1959 Northwest Power Industries dam site (map and preliminary report), Yukon River drainage basin dam site investigation, site no. 2. Unpublished report. Geological Survey of Canada, Topical Report no. 8. MAIN SUBJECT: Hydroelectric OTHER SUBJECTS: Hydrology/Bedrock Geology/Quaternary Geoscience/Vegetation OTHER MAP SHEETS: Nil 31-0027 105C 6048 13349 OWEN, E.B. 1959 Swift River dam site, (map and preliminary report), Yukon River drainage basin dim site investigation, site no. 1. Unpublished report. Geological Survey of Canada, Topical Report No. 7. MAIN SUBJECT: Hydroelectric OTHER SUBJECTS: Hydrology/Bedrock Geology/Quaternary Geoscience/Vegetation OTHER MAP SHEETS: Nil

31-0028 1151 6243 13717 OWEN, E.B. 1959 Wolverine dam site, (map and preliminary report), Yukon River drainage basin dam site investigation, site No. 7. Unpublished report. Geological Survey of Canada, Topical Report No. 13. MAIN SUBJECT: Hydroelectric OTHER SUBJECTS: Hydrology/Bedrock Geology/Quaternary Geoscience/Vegetation OTHER MAP SHEETS: Nil 31-0029 1151 6246 13716 OWEN, E.B. 1959 Wolverine draw section, (map and preliminary report), Yukon River drainage basin dam site investigation, site no. 8. Unpublished report. Geological Survey of Canada, Topical Report No. 14. MAIN SUBJECT: Hydroelectric OTHER SUBJECTS: Hydrology/Bedrock Geology/Quaternary Geoscience/Vegetation OTHER MAP SHEETS: Nil 31-0030 116B 6442 14058 OWEN, E.B. 1960 Boundary Dam site (map and preliminary report), Yukon River drainage basin dam site investigation, site no. 17. Unpublished report. Geological Survey of Canada, Topical Report No. 24. MAIN SUBJECT: Hydroelectric OTHER SUBJECTS: Nil OTHER MAP SHEETS: Nil 31-0031 1151 6251 13652 OWEN, E.B. 1960 Braden's Canyon dam site, map and preliminary report, Yukon River drainage basin dam site investigation, site no. 21. Unpublished report. Geological Survey of Canada, Topical Report No. 26. MAIN SUBJECT: Hydroelectric OTHER SUBJECTS: Hydrology/Bedrock Geology/Quaternary Geoscience/Vegetation OTHER MAP SHEETS: Nil

31-0032 115J 6253 13841 OWEN, E.B. 1960 Britannia Dam site, (map and preliminary report), Yukon River drainage basin dam site investigation, site no. 12. Unpublished report. Geological Survey of Canada, Topical Report No. 19. MAIN SUBJECT: Hydroelectric OTHER SUBJECTS: Hydrology/Bedrock Geology/Quaternary Geoscience/Vegetation OTHER MAP SHEETS: Nil 31-0033 1151 6253 13650 OWEN, E.B. 1960 Gerc dam site, (map and preliminary report), Yukon River drainage basin dam site investigation, site no. 20. Unpublished report. Geological Survey of Canada, Topical Report No. 25. MAIN SUBJECT: Hydroelectric OTHER SUBJECTS: Hydrology/Bedrock Geology/Quaternary Geoscience/Vegetation OTHER MAP SHEETS: Ni1 31-0034 116B 6412 13932 OWEN, E.B. 1960 Lower Dawson dam site (map and preliminary report), Yukon River drainage basin dam site investigation, site no. 16. Unpublished report. Geological Survey of Canada, Topical Report No. 23. MAIN SUBJECT: Hydroelectric OTHER SUBJECTS: Hydrology/Bedrock Geology/Quaternary Geoscience/Vegetation OTHER MAP SHEETS: Nil 31-0035 1150 6328 13945 OWEN, E.B. 1960 Lower Ogilvie dam site (map and preliminary report), Yukon River drainage basin dam site investigation, site no. 14. Unpublished report. Geological Survey of Canada, Topical Report no. 21. MAIN SUBJECT: Hydroelectric OTHER SUBJECTS: Hydrology/Bedrock Geology/Quaternary Geoscience/Vegetation OTHER MAP SHEETS: Nil

```
31-0036 115J 6248 13814
OWEN. E.B.
1960 Selwyn dam site (map and preliminary report), Yukon River
      drainage basin dam site investigation, site no. 11.
      Unpublished report. Geological Survey of Canada, Topical
      Report No. 18.
      MAIN SUBJECT: Hydroelectric
      OTHER SUBJECTS: Hydrology/Bedrock Geology/Quaternary
                      Geoscience/Vegetation
      OTHER MAP SHEETS: Nil
31-0037 116B 6403 13927
OWEN, E.B.
1960 Upper Dawson dam site (map and preliminary report), Yukon
      River drainage basin dam site investigation, site no. 15.
      Unpublished report. Geological Survey of Canada, Topical.
      Report No. 22.
      MAIN SUBJECT: Hydroelectric
      OTHER SUBJECTS: Hydrology/Bedrock Geology/Quaternary
                      Geoscience/Vegetation
      OTHER MAP SHEETS: Nil
31-0038 1150 6328 13942
OWEN, E.B.
1960 Upper Ogilvie dam site, (map and preliminary report),
      Yukon River drainage basin dam site investigation, site
      no. 13. Unpublished report. Geological Survey of Canada,
      Topical Report No. 20.
      MAIN SUBJECT: Hydroelectric
      OTHER SUBJECTS: Hydrology/Bedrock Geology/Quaternary
                       Geoscience/Vegetation
      OTHER MAP SHEETS: Nil
31-0039 105A 6041 12908
OWEN, E.B.
1961 False Canyon dam site, (map and preliminary report),
      Mackenzie River drainage basin dam site investigation,
      site no. 1. Unpublished report. Geological Survey of
      Canada, Topical Report No. 40.
      MAIN SUBJECT: Hydroelectric
      OTHER SUBJECTS: Hydrology/Bedrock Geology/Quaternary
                       Geoscience/Vegetation
      OTHER MAP SHEETS: Nil
```

31-0040 115A 6147 13717 OWEN, E.B. 1961 Kathleen Canyon dam site (map and preliminary report), Pacific Coastal drainage, dam site investigation, site no. 30. Unpublished report. Geological Survey of Canada, Topical Report No. 38. MAIN SUBJECT: Hydroelectric OTHER SUBJECTS: Hydrology/Bedrock Geology/Quaternary Geoscience/Vegetation OTHER MAP SHEETS: Nil 31-0041 115A 6036 13714 OWEN, E.B. 1961 Kathleen Lake dam site, (map and preliminary report), Pacific Coastal drainage dam site investigation, site no. 31. Unpublished report. Geological Survey of Canada, Topical Report no. 37. MAIN SUBJECT: Hydroelectric OTHER SUBJECTS: Hydrology/Bedrock Geology/Quaternary Geoscience/Vegetation OTHER MAP SHEETS: Nil 31-0042 1156 6128 13907 OWEN, E.B. 1961 Kluane Canyon dam site, (map and preliminary report), Yukon River drainage basin dam site investigation, site no. 32. Unpublished report. Geological Survey of Canada, Topical Report no. 36. MAIN SUBJECT: Hydroelectric OTHER SUBJECTS: Hydrology/Bedrock Geology/Quaternary Geoscience/Vegetation OTHER MAP SHEETS: Nil 31-0043 105A 5959 12836 OWEN, E.B. 1961 Liard Canyon (lower) dam site, map and preliminary report, Mackenzie River drainage basin dam site investigation, site no. 5. Unpublished report. Geological Survey of Canada, Topical Report no. 43. MAIN SUBJECT: Hydroelectric OTHER SUBJECTS: Hydrology/Bedrock Geology/Quaternary Geoscience/Vegetation OTHER MAP SHEETS: Nil

```
31-0044 105A 6001 12837
OWEN, E.B.
1961 Liard Canyon (upper) dam site, (map and preliminary
      report), Mackenzie River drainage basin dam site inves-
      tigation, site no. 4. Unpublished report. Geological
      Survey of Canada, Topical Report No. 42.
     MAIN SUBJECT: Hydroelectric
      OTHER SUBJECTS: Hydrology/Bedrock Geology/Quaternary
                      Geoscience/Vegetation
      OTHER MAP SHEETS: Nil
31-0045 105A 6027 12911
OWEN, E.B.
1961 Lower Canyon dam site, map and preliminary report,
      Mackenzie River drainage basin dam site investigation.
      site no. 3. Unpublished report. Geological Survey of
      Canada, Topical Report No. 41.
     MAIN SUBJECT: Hydroelectric
      OTHER SUBJECTS: Hydrology/Bedrock Geology/Quaternary
                      Geoscience/Vegetation
     OTHER MAP SHEETS: Nil
31-0046 1156 6158 14033
OWEN, E.B.
1961 Lower Canyon dam site, map and preliminary report, Yukon
      River drainage basin dam site investigation, site no. 26.
      Unpublished report. Geological Survey of Canada, Topical
      Report No. 35.
      MAIN SUBJECT: Hydroelectric
      OTHER SUBJECTS: Hydrology/Bedrock Geology/Quaternary
                      Geoscience/Vegetation
     OTHER MAP SHEETS: Nil
31-0047 105K 6202 13221
OWEN, E.B.
1961 Ross Canyon dam site, (map and preliminary report),
     Yukon River drainage basin dam site investigation, site
      no. 28. Unpublished report. Geological Survey of
      Canada, Topical Report No. 39.
     MAIN SUBJECT: Hydroelectric
     OTHER SUBJECTS: Hydrology/Bedrock Geology/Quaternary
                      Geoscience/Vegetation
     OTHER MAP SHEETS: Nil
```

```
31-0048 116P 6743 13627
OWEN, E.B.
1963 Summit Lake dam site, (map and preliminary report),
     Mackenzie River drainage basin dam site investigation,
      site no. 7. Unpublished report. Geological Survey
      of Canada, Topical Report No. 68.
      MAIN SUBJECT: Hydroelectric
      OTHER SUBJECTS: Hydrology/Bedrock Geology/Quaternary
                       Geoscience/Vegetation
      OTHER MAP SHEETS: Nil
31-0049 106E 6553 13543
OWEN, E.B.
1964 Aberdeen Falls dam site (map and preliminary report),
     Mackenzie River drainage basin dam site investigation.
      Unpublished report. Geological Survey of Canada, Topical
      Report No. 83.
      MAIN SUBJECT: Hydroelectric
      OTHER SUBJECTS: Hydrology/Bedrock Geology/Quaternary
                       Geoscience/Vegetation
      OTHER MAP SHEETS: Nil
31-0050 116P 6723 13747
OWEN, E.B.
1964 Bell dam site (map and preliminary report), Yukon River
      drainage basin dam site investigation, site no. 36.
      Unpublished report. Geological Survey of Canada, Topical
      Report No. 88.
      MAIN SUBJECT: Hydroelectric
      OTHER SUBJECTS: Hydrology/Bedrock Geology/Quaternary
                       Geoscience/Vegetation
      OTHER MAP SHEETS: Nil
31-0051 105A 6723 13747
OWEN, E.B.
1964 Dam site investigations. In Summary of Activities;
      Field 1963. Geological Survey of Canada, Paper 64-1,
      pp. 18.
     MAIN SUBJECT: Hydroelectric
      OTHER SUBJECTS: Nil
      OTHER MAP SHEETS: 105F 105M 116P
```

31-0052 1160 6727 14040 OWEN, E.B. 1964 Upper and lower Porcupine Canyon dam sites, maps and preliminary report, Yukon River drainage basin dam site investigation, sites nos. 34, 35. Unpublished report. Geological Survey of Canada, Topical Report No. 86. MAIN SUBJECT: Hydroelectric OTHER SUBJECTS: Nil OTHER MAP SHEETS: Nil 31-0053 106E 6557 13455 OWEN, E.B. 1964 Wind River and Bonnet Plume dam sites (maps and preliminary report), Mackenzie River drainage basin dam site investigation, sites nos. 17, 18. Unpublished report. Geological Survey of Canada, Topical Report No. 84. MAIN SUBJECT: Hydroelectric OTHER SUBJECTS: Hydrology/Bedrock Geology/Quaternary Geoscience/Vegetation OTHER MAP SHEETS: Nil 31-0054 105F 6159 13236 OWEN, E.B. 1965 Engineering geology investigations of dam sites in the Yukon and Northwest Territories. Page 29 In Report of Activities: Field, 1964. Geological Survey of Canada, Paper 65-1. MAIN SUBJECT: Hydroelectric OTHER SUBJECTS: Nil OTHER MAP SHEETS: Nil 31-0055 105M 6327 13505 OWEN, E.B. 1965 Five Mile Rapids dam site, map and preliminary report, Yukon River drainage basin dam site investigation, site no, 22. Unpublished report. Geological Survey of Canada, Topical Report No. 102. MAIN SUBJECT: Hydroelectric OTHER SUBJECTS: Hydrology/Bedrock Geology/Quaternary Geoscience/Vegetation OTHER MAP SHEETS: Nil

31-0056 105M 6331 13509 OWEN, E.B. 1965 Fraser Falls dam site (map and preliminary report), Yukon River drainage basin dam site investigation, site no. 23. Unpublished report. Geological Survey of Canada, Topical Report No. 98. MAIN SUBJECT: Hydroelectric OTHER SUBJECTS: Hydrology/Bedrock Geology/Quaternary Geoscience/Vegetation OTHER MAP SHEETS: Nil 31-0057 105F 6151 13202 OWEN, E.B. 1965 Hoole Canyon dam site (map and preliminary report), Yukon River drainage basin dam site investigation, site no. 27. Unpublished report. Geological Survey of Canada, Topical Report No. 105. MAIN SUBJECT: Hydroelectric PTHER SUBJECTS: Hydrology/Bedrock Geology/Quaternary Geoscience/Vegetation OTHER MAP SHEETS: Nil 31-0058 115P 6331 13749 OWEN, E.B. 1965 Independence dam site, (map and preliminary report), Yukon River drainage basin dam site investigation, site no. 24. Unpublished report. Geological Survey of Canada, Topical Report No. 100. MAIN SUBJECT: Hydroelectric OTHER SUBJECTS: Hydrology/Bedrock Geology/Quaternary Geoscience/Vegetation OTHER MAP SHEETS: Nil 31-0059 1150 6318 13837 OWEN, E.B. 1965 Porcupine dam site, map and preliminary report, Yukon River drainage basin dam site investigation, site no. 25. Unpublished report. Geological Survey of Canada, Topical Report No. 99. MAIN SUBJECT: Hydroelectric OTHER SUBJECTS: Hydrology/Bedrock Geology/Quaternary Geoscience/Pedology OTHER MAP SHEETS: Nil

31-0060 105A 6056 12908 OWEN, E.B. 1965 Upper Canyon dam site (Frances River), (map and preliminary report), Mackenzie River drainage basin dam site investigation, site no. 1. Unpublished report. Geological Survey of Canada, Topical Report No. 103. MAIN SUBJECT: Hydroelectric OTHER SUBJECTS: Hydrology/Bedrock Geology/Quaternary Geoscience/Vegetation OTHER MAP SHEETS: Nil 31-0061 105L 6240 13438 OWEN, E.B. 1966 Detour dam site (map and preliminary report), Yukon River drainage basin dam site investigation, site no. 18. Unpublished report. Geological Survey of Canada, Topical Report No. 113. MAIN SUBJECT: Hydroelectric OTHER SUBJECTS: Hydrology/Bedrock Geology/Quaternary Geoscience/Vegetation OTHER MAP SHEETS: Nil 31-0062 105F 6240 13359 OWEN, E.B. 1966 Engineering geology investigations of dam sites on Pelly River. Page 47 In Report of Activities, May to October, 1965. Geological Survey of Canada, Paper 66-1. MAIN SUBJECT: Hydroelectric OTHER SUBJECTS: Nil OTHER MAP SHEETS: 105K 105L 31-0063 1151 6352 13612 OWEN, E.B. 1966 Granite Canyon dam site (map and preliminary report), Yukon River drainage basin dam site investigation, site no. 19. Unpublished report. Geological Survey of Canada, Topical Report No. 114. MAIN SUBJECT: Hydroelectric OTHER SUBJECTS: Hydrology/Bedrock Geology/Quaternary Geoscience/Vegetation OTHER MAP SHEETS: Nil

31-0064 105F 6252 13612 OWEN, E.B. 1967 Engineering geology investigations of dam sites, Yukon Territory. Pages 49-50 In Report of Activities, Part A: May to October 1966. Geological Survey of Canada, Paper 67-1. Part A. MAIN SUBJECT: Hydroelectric OTHER SUBJECTS: Nil OTHER MAP SHEETS: 105J 115I 31-0065 105F 6159 13236 OWEN, E.B. 1967 Lower Lapie Canyon dam site, (map and notes), Yukon River drainage basin dam site investigation, site no. 38. Unpublished report. Geological Survey of Canada, Topical Report No. 115. MAIN SUBJECT: Hydroelectric OTHER SUBJECTS: Hydrology/Bedrock Geology/Quaternary Geoscience/Vegetation OTHER MAP SHEETS: Nil 31-0066 105J 6233 13120 OWEN, E.B. 1967 Prevost Canyon dam site, (map and notes), Yukon River drainage basin dam site investigation, site no. 29. Unpublished report. Geological Survey of Canada, Topical Report no. 123. MAIN SUBJECT: Hydroelectric OTHER SUBJECTS: Hydrology/Bedrock Geology/Quaternary Geoscience/Vegetation OTHER MAP SHEETS: Nil 31-0067 105F 6155 13235 OWEN, E.B. 1967 Upper Lapie Canyon dam site, (map and notes), Yukon River drainage basin dam site investigation, site no. 33. Unpublished report. Geological Survey of Canada, Topical Report no. 122. MAIN SUBJECT: Hydroelectric OTHER SUBJECTS: Hydrology/Bedrock Geology/Quaternary Geoscience/Vegetation OTHER MAP SHEETS: Nil

31-0068 106E 6629 13400 OWEN, E.B. 1973 Damsite investigations, Yukon and District of Mackenzie. Pages 236-237 In Report of Activities, Part A: April to October, 1972. Geological Survey of Canada, Paper 73-1 (Pt. A). MAIN SUBJECT: Hydroelectric OTHER SUBJECTS: Nil OTHER MAP SHEETS: 106K 106L 31-0069 115H 6138 13727 PEARSE BOWDEN ECONOMIC CONSULTANTS LTD. 1972 Aishihik River Power Development, Yukon Territory, a preliminary environmental impact statement. Prepared for Northern Canada Power Commission, Edmonton, Alberta. Vancouver, B.C. MAIN SUBJECT: Hydroelectric OTHER SUBJECTS: Hydrology/Forestry/Ungulates/Furbearers and Large Carnivores/Birds OTHER MAP SHEETS: Nil 31-0070 115H 6138 13727 PEARSE BOWDEN ECONOMIC CONSULTANTS LTD. Summary report - supplementary environmental studies -1973 Aishihik power project, Yukon Territory. Prepared for Northern Canada Power Commission, Edmonton, Alberta. Vancouver, B.C. MAIN SUBJECT: Hydroelectric OTHER SUBJECTS: Hydrology/Archeological Resources/ Forestry/Vegetation/Fisheries Resources/Ungulates/Furbearers and Large Carnivores/Birds OTHER MAP SHEETS: Nil 31-0071 115H 6138 13727 PEARSE BOWDEN ECONOMIC CONSULTANTS LTD. 1975 Environmental implications of Aishihik River Power development, Yukon Territory. A compendium report. Prepared for Northern Canada Power Commission, Edmonton, Alberta. Vancouver, B.C. MAIN SUBJECT: Hydroelectric OTHER SUBJECTS: Nil OTHER MAP SHEETS: Nil 31-0072 105C 6442 14058 RAMSDEN, H.T. 1963 Potential hydropower resources of the Yukon. Paper presented at the Northern Resources Conference, Whitehorse, March 20-22. MAIN SUBJECT: Hydroelectric OTHER SUBJECTS: Nil OTHER MAP SHEETS: 105D 105E 105L 105M 115I 1150 115P 116B

31-0073 106E 6606 13404 SCHILDER, V. 1973 Preliminary field investigations of hydro potential dam sites on the Root, Redstone, Keele Mountain, Carcajou, Arctic Red and Peel Rivers. Canada, Dept of Indian Affairs and Northern Development, Northern Natural Re- sources and Environment Branch, Whitehorse. MAIN SUBJECT: Hydroelectric OTHER SUBJECTS: Hydrology OTHER MAP SHEETS: 106L	
<pre>31-0074 095C 6727 14040 SIGMA RESOURCE CONSULTANTS LTD., et al. 1975 Development of power in the Yukon. 3 appendices: 1. technical information; 2. hydrology; 3. environmental and social aspects. Prepared for Northern Canada Power Commission, Edmonton, Alberta. MAIN SUBJECT: Hydroelectric OTHER SUBJECTS: Hydrology/Forestry/Fisheries Resources/ Ungulates/Furbearers and Large Carnivores OTHER MAP SHEETS: 105A 105C 105D 105E 105F 105K 105L 105M 105N 106E 106K 106L 115A 115I 115J 1150 115P 116B 1160 116P</pre>	
31-0075 115A 6047 13717 SMITH, A.G. 1962 Interim report on hydro-electric power possibilities of Kathleen River, Yukon Territory, Kathleen Lake dam site. Canada, Dept. of Northern Affairs and Natural Resources, Water Resources Branch, Vancouver. MAIN SUBJECT: Hydroelectric OTHER SUBJECTS: Meteorology/Hydrology/Bedrock Geology OTHER MAP SHEETS: Nil	
 31-0076 115G 6128 13908 SMITH, A.G. 1962 Interim report on hydro-electric possibilities of Kluane River, Yukon Territory, Kluane Canyon dam site. Canada Dept. of Northern Affairs and Natural Resources, Water Resources Branch, Vancouver. MAIN SUBJECT: Hydroelectric OTHER SUBJECTS: Meteorology/Hydrology/Bedrock Geology OTHER MAP SHEETS: Nil 	

31-0077 105D 6200 14030 SMITH, G.J. 1973 The hydro power potential of the Alsek-Tatshenshini Valley. McElhanney Surveying and Engineering Ltd., Vancouver, B.C. MAIN SUBJECT: Hydroelectric OTHER SUBJECTS: Nil OTHER MAP SHEETS: 105E 115A 115B 115G 115H 115J 31-0078 105D 6042 13503 UNITED STATES, BUREAU OF RECLAMATION 1950 Yukon-Taiya Project. U.S. Dept. of the Interior, Bureau of Reclamation, Washington, D.C. MAIN SUBJECT: Hydroelectric OTHER SUBJECTS: Hydrology OTHER MAP SHEETS: Nil 31-0079 105C 6441 14100 UNITED STATES, DEPARTMENT OF THE INTERIOR 1969 Bibliography and historical notes 1946-68, Upper Yukon River Study. Washington, D.C. MAIN SUBJECT: Hydroelectric OTHER SUBJECTS: Meteorology/Hydrology OTHER MAP SHEETS: 105D 105E 105L 105M 115H 115I 115J 1150 115P 116B 31-0080 105C 6441 14100 UNITED STATES GOVERNMENT, et al. 1970 Upper Yukon River, power market potential; summary report, United States, Canada, July 1970. U.S. Goverment, Canadian Government, and B.C. Government Study Group. MAIN SUBJECT: Hydroelectric OTHER SUBJECTS: Nil OTHER MAP SHEETS: 105D 105E 105K 105L 105M 115G 115I 115J 1150 115P 116B 31-0081 105M 6331 13509 VAN RYSWYK, R.J. 1964 Preliminary dam site investigation, Fraser Falls, Yukon. BA.Sc. thesis, Dept. of Geology, University of British Columbia, Vancouver, B.C. MAIN SUBJECT: Hydroelectric OTHER SUBJECTS: Bedrock Geology OTHER MAP SHEETS: Nil

31-0082 115H 6138 13727 YUKON TERRITORY, WATER BOARD 1972 Transcript of public hearing held into the proposal by Northern Canada Power Commission to develop the hydroelectric potential of the Aishihik drainage basin. Whitehorse, Yukon Territory. MAIN SUBJECT: Hydroelectric OTHER SUBJECTS: Nil OTHER MAP SHEETS: Nil 31-0083 115H 6138 13727 YUKON TERRITORY, WATER BOARD 1973 A hearing called by the Yukon Territory Water Board pursuant to Section 15(2) of the Northern Inland Waters Act, R.S.C. 1970, Chapter 28, (1st Supp.) 883, in connection with an application by Northern Canada Power Commission for the use of waters in the Aishihik drainage basin for a hydro-electric project to provide more hydro-electric power for the City of Whitehorse and areas adjacent thereto. Whitehorse, Y.T. MAIN SUBJECT: Hydroelectric OTHER SUBJECTS: Settlement Patterns OTHER MAP SHEETS: Nil 31-0084 1050 6331 13509 MONTREAL ENGINEERING COMPANY LTD. 1966 Power supply for the Yukon; a preliminary appraisal, March 1966. Prepared for Northern Canada Power Commission, Edmonton, Alberta. MAIN SUBJECT: Hydroelectric OTHER SUBJECTS: Hydrology OTHER MAP SHEETS: 105E 105J 105K 105L 105M 115I



YUKON LAND AND RESOURCE INVENTORY

BIBLIOGRAPHIC INDEX BOOK

SUBJECT CATEGORY 03 BEDROCK GEOLOGY

GOVERNMENT OF THE YUKON TERRITORY

Canada Copyrights Reserved 1977

```
03-0001 105K 6222 13323
ALLAN, R.J.
1975 Bedrock geochemistry in the immediate vicinity of ore
      deposits: Eldorado; Pine Point; Faro. Pages 71-72 In
      Report of activities, Part A: April to October 1974.
      Geological Survey of Canada, Paper 75-1 (Pt. A).
      MAIN SUBJECT: Bedrock Geology
      OTHER SUBJECTS: Nil
      OTHER MAP SHEETS: Nil
03-0002 106D 6532 13308
ASTROVA, G.G.
1972 Some Devonian bryozoa from Western Canada. Proceedings
      of the Geological Association of Canada 24(2):75-86.
      MAIN SUBJECT: Bedrock Geology
      OTHER SUBJECTS: Nil
      OTHER MAP SHEETS: 106F
03-0003 105B 6940 14100
BAADSGAARD, H., et al.
      Caledonian or Acadian granites of the Northern Yukon
1961
      Territory. Pages 458-464 In Raasch, G.O. (Ed.).
      Geology of the Arctic, Vol. 1. Proceedings of the
      1st International Symposium on Arctic Geology. Alberta
      Society of Petroleum Geologists, University of Toronto
      Press.
      MAIN SUBJECT:
                     Bedrock Geology
      OTHER SUBJECTS: Nil
      OTHER MAP SHEETS: 105J 106K 106L 116I 116J 116K 116N
                         1160 116P 117A 117B 117C 117D
03-0004 116C 6458 14054
BAMBER, E.W., M.S. BARSS
1968 Stratigraphy and palynology of a Permian section,
      Tatonduk River, Yukon Territory. Page 7 In Report
      of activities, Part B: November 1967 to March 1968.
      Geological Survey of Canada, Paper 68-1 (Pt. B).
      MAIN SUBJECT: Bedrock Geology
      OTHER SUBJECTS: Nil
      OTHER MAP SHEETS: 116F
03-0005 116C 6458 14054
BAMBER, E.W., M.S. BARSS
1969 Stratigraphy and palynology of a Permian section,
      Taktonduk River, Yukon Territory. Geological Survey
      of Canada, Paper 68-18.
      MAIN SUBJECT: Bedrock Geology
      OTHER SUBJECTS: Nil
      OTHER MAP SHEETS: Nil
```

03-0006 105D 6207 13616 BELL, W.A. 1956 Lower Cretaceous floras of Western Canada. Geological Survey of Canada, Memoir 285. MAIN SUBJECT: Bedrock Geology OTHER SUBJECTS: Nil OTHER MAP SHEETS: 115H 115I 03-0007 105D 6042 13503 BLACK, R.F., A. LAROCHELLE 1965 Paleomagnetic results on the Miles Canyon basalts, Southern Yukon. Pages 2-5 In Report of activities: Part II. Geological Survey of Canada, Paper 65-2. MAIN SUBJECT: Bedrock Geology OTHER SUBJECTS: Nil OTHER MAP SHEETS: Nil 03-0008 095D 6510 14100 BLUSSON, S.L. Tintina Valley, Yukon Territory and its relation to 1960 the Rocky Mountain Trench. B.Sc. thesis, Dept. of Geology, University of British Columbia, Vancouver. MAIN SUBJECT: Bedrock Geology OTHER SUBJECTS: Nil OTHER MAP SHEETS: 105A 105B 105E 105F 105G 105H 105K 105L 105M 115I 1150 115P 116A 116B 116C 116F 03-0009 106C 6500 13230 BLUSSON, S.L. 1974 Geological maps of the Nadaleen River map-area --NTS 106C/6,7,10,11,13,14 and 15. Geological Survey of Canada, Open-File 206. MAIN SUBJECT: Bedrock Geology OTHER SUBJECTS: Nil OTHER MAP SHEETS: Nil 03-0010 105C 6200 13400 BOSTOCK. H.S. 1936 Preliminary report - prospecting possibilities of Teslin -Quiet Lake - Big Salmon area, Yukon. Geological Survey of Canada, Paper 36-2. MAIN SUBJECT: Bedrock Geology OTHER SUBJECTS: Quaternary Geoscience/Economic Minerals OTHER MAP SHEETS: 105D 105E 105F

Ň

03-0011 105M 6415 13515 BOSTOCK, H.S. 1943 Preliminary map -- Upper McQuesten River, Yukon. Geological Survey of Canada, Paper 43-9. MAIN SUBJECT: Bedrock Geology OTHER SUBJECTS: Quaternary Geoscience OTHER MAP SHEETS: 106D 115P 116A 03-0012 1151 6250 13755 BOSTOCK, H.S. 1944 Preliminary map - Selwyn River, Yukon. Geological Survey of Canada, Paper 44-34. MAIN SUBJECT: Bedrock Geology OTHER SUBJECTS: Quaternary Geoscience/Economic Minerals OTHER MAP SHEETS: 115J 03-0013 115B 6241 14100 BOSTOCK, H.S. 1952 Geology of northwest Shakwak Valley, Yukon Territory. Geological Survey of Canada, Memoir 267. MAIN SUBJECT: Bedrock Geology OTHER SUBJECTS: Quaternary Geoscience/Economic Minerals OTHER MAP SHEETS: 115F 115G 115K 03-0014 105M 6359 13503 BOYLE, R.W. 1956 Geology and geochemistry of silver-lead-zinc deposits of Keno Hill and Sourdough Hill, Yukon Territory (Preliminary Report). Geological Survey of Canada, Paper 55-30 (Superceded in part by G.S.C. Paper 57-1). MAIN SUBJECT: Bedrock Geology OTHER SUBJECTS: Quaternary Geoscience/Economic Minerals OTHER MAP SHEETS: Nil 03-0015 105M 6357 13520 BOYLE, R.W. 1957 The geology and geochemistry of the silver-lead-zinc deposits of Galena Hill, Yukon Territory. Geological Survey of Canada, Paper 57-1 (includes Map 4-1957). MAIN SUBJECT: Bedrock Geology OTHER SUBJECTS: Quaternary Geoscience/Economic **Minerals** OTHER MAP SHEETS: Nil

```
03-0016 105M 6415 13420
BOYLE, R.W.
1964 Geology, geochemistry, and origin of the lead-zinc-
      silver deposits of the Keno Hill - Galena Hill area,
      Yukon Territory (with short descriptions of the tin,
      tungsten and gold deposits). Geological Survey of
      Canada, Bulletin 111 (includes Map 1147A).
      MAIN SUBJECT: Bedrock Geology
      OTHER SUBJECTS: Quaternary Geoscience/Pedology/
                       Economic Minerals/Industrial
                       Surficial Deposits
      OTHER MAP SHEETS: 106D
03-0017 105M 6358 13510
BOYLE, R.W.
1965 The geochemistry of silver in the Keno Hill - Galena
      area, Yukon, Canada. Akad. Sci., U.S.S.R. Vernadsky
      Mem. Vol. (Russian with English summary), pp. 326-
      340.
      MAIN SUBJECT: Bedrock Geology
      OTHER SUBJECTS: Economic Minerals
      OTHER MAP SHEETS: Nil
03-0018 105M 6356 13518
BOYLE, R.W.
1965 The geochemistry of cadmium in the lead-zinc-silver
      deposits of the Keno Hill area, Yukon, Canada. Akad.
      Sci., U.S.S.R. A.P. Vinogradov Vol. (in Russian),
      pp. 220-231.
      MAIN SUBJECT: Bedrock Geology
      OTHER SUBJECTS: Economic Minerals
      OTHER MAP SHEETS: Nil
03-0019 1161 6723 13747
BRIDEAUX, W.W., D.J. McINTYRE
1973 <u>Lunatadinium dissolutum gen et sp nov</u>, a dinoflagellate
      cyst from Lower Cretaceous rocks, Yukon Territory and
      northern District of Mackenzie. Bull. Can. Pet. Geol.
     21(3):395-402.
      MAIN SUBJECT: Bedrock Geology
      OTHER SUBJECTS: Nil
      OTHER MAP SHEETS: 116P
03-0020 105D 6353 14100
BROOKS, A.H.
1900 A reconnaissance from Pyramid Harbour to Eagle City,
      Alaska, including a description of the copper depos-
      its of the upper White and Tanana Rivers. U.S. Geol.
      Surv., 21st Annual Report for 1899-1900, Part II, pp.
      331-392.
     MAIN SUBJECT: Bedrock Geology
      OTHER SUBJECTS: Quaternary Geoscience/Economic Minerals
      OTHER MAP SHEETS: 115A 115B 115F 115G 115H 115J 115K
                         115N 1150
```

03-0021 115J 6345 14100 BROOKS, A.H. 1900 A reconnaissance in the Tanana and White River Basins, Alaska in 1898. U.S. Geol. Surv., Annual Report for 1898-99, 20(7):424-494. MAIN SUBJECT: Bedrock Geology OTHER SUBJECTS: Meteorology/Settlement Patterns/ Transportation OTHER MAP SHEETS: 115K 115N 1150 03-0022 115J 6345 14100 BROOKS, A.H. 1900 A reconnaissance from Pyramid Harbour to Forty Mile River, Alaska. Science 11:825-826. MAIN SUBJECT: Bedrock Geology OTHER SUBJECTS: Quaternary Geoscience OTHER MAP SHEETS: 115K 115N 1150 03-0023 105D 6212 13612 CAIRNES, D.D. 1908 Reports on a portion of Conrad and Whitehorse Mining Districts, Yukon. Canada, Dept. of Mines, Geological Survey Branch, Publication 982 (includes Maps 991, 990). MAIN SUBJECT: Bedrock Geology OTHER SUBJECTS: Meteorology/Quaternary Geoscience/ Economic Minerals/Fisheries Resources/ Ungulates OTHER MAP SHEETS: 1151 03-0024 105D 6131 13507 CAIRNES, D.D. 1909 Preliminary report on a portion of the Yukon Territory, west of the Lewes River and between the latitudes of Whitehorse and Tantalus. Geological Survey Branch, Summary Report for 1908 (includes Map 1033). Ottawa. MAIN SUBJECT: Bedrock Geology OTHER SUBJECTS: Quaternary Geoscience/Vegetation/ Economic Minerals OTHER MAP SHEETS: 105E 03-0025 105D 6222 13635 CAIRNES, D.D. 1910 The Wheaton River District, Yukon Territory. Geological Survey Branch, Summary Report for 1909, pp. 47-60. Ottawa. MAIN SUBJECT: Bedrock Geology OTHER SUBJECTS: Quaternary Geoscience/Economic Minerals/Vegetation OTHER MAP SHEETS: 115I

. .

03-0026 105D 6022 13500 CAIRNES, D.D. 1912 Wheaton district, Yukon Territory. Geological Survey of Canada, Memoir 31 (including Map 60A). MAIN SUBJECT: Bedrock Geology OTHER SUBJECTS: Meteorology/Quaternary Geoscience/ Vegetation/Fisheries Resources/ Ungulates/Furbearers and Large Carnivores/Birds OTHER MAP SHEETS: Nil 03-0027 116K 6700 14054 CAIRNES, D.D. 1912 Geology of a portion of the Yukon-Alaska boundary, between Porcupine and Yukon Rivers. Geological Survey of Canada, Summary Report for 1911, pp. 17-33. MAIN SUBJECT: Bedrock Geology OTHER SUBJECTS: Quaternary Geoscience/Forestry/ Vegetation/Ungulates/Birds OTHER MAP SHEETS: Nil 03-0028 116N 6725 14054 CAIRNES, D.D. 1914 Geology of a portion of the Yukon-Alaska boundary, between Porcupine and Yukon Rivers. Geological Survey of Canada, Summary Report for 1912, pp. 9-11. MAIN SUBJECT: Bedrock Geology OTHER SUBJECTS: Quaternary Geoscience OTHER MAP SHEETS: Nil 03-0029 116N 6725 14054 CAIRNES, D.D. 1914 The Yukon-Alaska international boundary between Porcupine and Yukon Rivers. Geological Survey of Canada, Memoir 67(including Maps 140A and 141A). MAIN SUBJECT: Bedrock Geology OTHER SUBJECTS: Quaternary Geoscience/Forestry/ Vegetation/Ungulates/Furbearers and Large Carnivores/Birds OTHER MAP SHEETS: 116N 03-0030 115F 6230 14030 CAIRNES, D.D. 1914 Upper White River district, Yukon. Geological Survey of Canada, Summary Report for 1913, pp. 12-28. MAIN SUBJECT: Bedrock Geology OTHER SUBJECTS: Meteorology/Economic Minerals/Vegetation/Ungulates/Birds OTHER MAP SHEETS: 115K

03-0031 115F 6230 14030 CAIRNES, D.D. 1915 Upper White River district, Yukon. Geological Survey of Canada, Memoir 50 (including Map 123A). MAIN SUBJECT: Bedrock Geology OTHER SUBJECTS: Quaternary Geoscience/Economic Minerals. OTHER MAP SHEETS: 115K 03-0032 115A 6132 13753 CAIRNES, D.D. 1917 Kluane Lake, Yukon Territory. Geological Survey of Canada, Map 152A. MAIN SUBJECT: Bedrock Geology OTHER SUBJECTS: Economic Minerals OTHER MAP SHEETS: 115B 115G 115H 03-0033 115H 6206 13700 CAIRNES, D.D. 1917 Nansen and Victoria Creeks, Nisling River, Yukon Territory. Geological Survey of Canada, Map 151A. MAIN SUBJECT: Bedrock Geology OTHER SUBJECTS: Nil OTHER MAP SHEETS: 1151 03-0034 115J 6255 13814 CAIRNES, D.D. 1917 Investigations and mapping in the Yukon Territory -Klotassin area, Yukon. Geological Survey of Canada, Summary Report for 1916, pp. 20-33. MAIN SUBJECT: Bedrock Geology OTHER SUBJECTS: Quaternary Geoscience/Economic Minerals/Forestry/Vegetation OTHER MAP SHEETS: Nil 03-0035 115J 6255 13814 CAIRNES, D.D. 1918 Klotassin, Yukon Territory. Geological Survey of Canada, Map 1702. MAIN SUBJECT: Bedrock Geology OTHER SUBJECTS: Economic Minerals OTHER MAP SHEETS: Nil

```
03-0036 1051 6228 12936
CALDWELL, W.G.E.
1968 Ambocoeliid brachiopods from the Middle Devonian rocks
      of northern Canada. Pages 601-616 In Oswald, D.H.
      (Ed.). International Symposium on the Devonian System.
      Alberta Society of Petroleum Geologists, Special Pub-
      lication No. 2.
      MAIN SUBJECT: Bedrock Geology
      OTHER SUBJECTS: Nil
      OTHER MAP SHEETS: Nil
03-0037 095C 6512 14039
CAMERON, B.E.B.
1962 Permian fauna from the Yukon Territory. M.Sc. thesis,
      University of Alberta, Edmonton, Alta. 109 pp.
     MAIN SUBJECT: Bedrock Geology
      OTHER SUBJECTS: Nil
      OTHER MAP SHEETS: 116F
03-0038 115F 6158 14033
CAMPBELL, F.A.
1956 Nickeliferous sulphide deposits and associated basic
      rocks at Quill Creek and White River, Yukon Territory.
     M.A. thesis, Queen's University. 155 pp.
     MAIN SUBJECT: Bedrock Geology
      OTHER SUBJECTS: Economic Minerals
     OTHER MAP SHEETS: 115G
03-0039 105L 6246 13450
CAMPBELL, R.B.
1957 The texture, origin and emplacement of the granitic
      rocks of the Glenlyon Range, Yukon, Canada. Ph.D.
      thesis, California Inst. Tech. Univ.
     MAIN SUBJECT: Bedrock Geology
     OTHER SUBJECTS: Nil
     OTHER MAP SHEETS: Nil
03-0040 105L 6300 13400
CAMPBELL, R.B.
1960 Glenlyon, Yukon (map with marginal notes). Geological
     Survey of Canada, Paper 54-12. (Including Preliminary
     Map 54-12).
     MAIN SUBJECT: Bedrock Geology
     OTHER SUBJECTS: Nil
     OTHER MAP SHEETS: Nil
```

03-0041 115A 6200 14000 CAMPBELL, R.B., C.J. DODDS 1974 Operation Saint Elias, Yukon Territory. Pages 51-53 In Report of activities, April to October 1974. Geological Survey of Canada, Paper 75-1 (Pt.A). Also Pages 7-9 In Geological Survey of Canada, Open File No. 237. MAIN SUBJECT: Bedrock Geology OTHER SUBJECTS: Nil OTHER MAP SHEETS: 115B 115F 115G 03-0042 106D 6700 13440 CAMSELL, C., W. MALCOLM 1919 The Mackenzie River basin. Geological Survey of Canada, Memoir 108 (including Map 1585). MAIN SUBJECT: Bedrock Geology OTHER SUBJECTS: Hydrology/Quaternary Geoscience OTHER MAP SHEETS: 106E 106F 106K 106L 03-0043 115C 6036 14030 CARPÉ, A. 1925 The Mount Logan Expedition - observations. Canadian Alpine Journal 15:81-98. MAIN SUBJECT: Bedrock Geology OTHER SUBJECTS: Meteorology OTHER MAP SHEETS: Nil 03-0044 115G 6133 13833 CHRISTOPHER, P.A., et al. 1972 K-Ar dating of the "Cork" (Burwash Creek) Cu-Mo prospect, Burwash Landing area, Yukon Territory. Canadian Journal of Earth Sciences 9(7):918-921. MAIN SUBJECT: Bedrock Geology OTHER SUBJECTS: Nil OTHER MAP SHEETS: Nil 03-0045 1156 6400 13709 CHRISTOPHER, P.A. 1973 Application of K-Ar and fission-track dating to the metallogeny of porphyry and related mineral deposits in the Canadian Cordillera. Ph.D. thesis, Dept. of Geol. Sci., University of British Columbia, Vancouver. MAIN SUBJECT: Bedrock Geology OTHER SUBJECTS: Economic Minerals OTHER MAP SHEETS: 115P

03-0046 116B 6430 13800 COCKFIELD, W.E. 1921 Explorations in the Ogilvie Range, Yukon. Geological Survey of Canada, Summary Report for 1919 (Pt. B), pp. 1-3. MAIN SUBJECT: Bedrock Geology OTHER SUBJECTS: Quaternary Geoscience OTHER MAP SHEETS: Nil 03-0047 115N 6415 14000 COCKFIELD, W.E. 1921 Sixty Mile and Ladue Rivers area, Yukon. Geological Survey of Canada, Memoir 123. MAIN SUBJECT: Bedrock Geology OTHER SUBJECTS: Quaternary Geoscience/Economic Minerals/Transportation/Meteorology/ Vegetation/Fisheries Resources/Ungulates/ Furbearers and Large Carnivores/Birds OTHER MAP SHEETS: Nil 03-0048 106D 6434 13449 COCKFIELD, W.E. 1925 Upper Beaver River area, Mayo District, Yukon. Geological Survey of Canada, Summary Report for 1924 (Pt. A), pp. 1-18 (includes Map No. 2064). MAIN SUBJECT: Bedrock Geology OTHER SUBJECTS: Quaternary Geoscience/Economic Minerals OTHER MAP SHEETS: Nil 03-0049 115A 6045 13600 COCKFIELD, W.E. 1928 Dezadeash Lake area, Yukon. Geological Survey of Canada, Summary Report for 1927 (Pt. A), pp. 1-7. MAIN SUBJECT: Bedrock Geology OTHER SUBJECTS: Quaternary Geoscience/Economic Minerals OTHER MAP SHEETS: Nil 03-0050 106E 6502 13508 COLLINS, D.H. 1969 Devonian nautiloids from northern Canada. Pages 31-50 In Contributions to Canadian Paleontology. Geological Survey of Canada, Bulletin 182. MAIN SUBJECT: Bedrock Geology OTHER SUBJECTS: Nil OTHER MAP SHEETS: Nil

03-0051 106E 6756 13633 COPELAND, M.J. 1966 Some Leperditiid Ostracoda from the Richardson Mountains, Northern Yukon Territory. Proceedings, Geological Association of Canada 17:43-52. MAIN SUBJECT: Bedrock Geology OTHER SUBJECTS: Nil OTHER MAP SHEETS: 116P 03-0052 116A 6500 14015 CRAWFORD, W.J.P. Bedrock geology map. In The geology of the southeastern Ogilvie Mountains, Y.T. B.A.Sc. thesis, Dept. of 1959 Geology, University of British Columbia, Vancouver. MAIN SUBJECT: Bedrock Geology OTHER SUBJECTS: Hydrology/Quaternary Geoscience/ Economic Minerals/Vegetation/ Ungulates OTHER MAP SHEETS: 116B 116C 03-0053 116P 6830 13515 DAVIES, G.R. 1971 A Permian hydrozoan mound, Yukon Territory. Canadian Journal of Earth Sciences 8(8):973-988. MAIN SUBJECT: Bedrock Geology OTHER SUBJECTS: Nil OTHER MAP SHEETS: 117A 03-0054 116J 6700 13800 DEAN, W.T. 1973 Ordovician trilobites from the Keele Range, northwestern Yukon Territory. Geological Survey of Canada, Bulletin 223. MAIN SUBJECT: Bedrock Geology OTHER SUBJECTS: Nil OTHER MAP SHEETS: 116K 03-0055 116J 6603 13935 WARREN, P.S., C.R. STELCK 1962 Western Canadian Givetian. Journal of the Alberta Society of Petroleum Geologists 10(6):273-291. MAIN SUBJECT: Bedrock Geology OTHER SUBJECTS: Nil OTHER MAP SHEETS: Nil

03-0056 115J 6342 14030 DELICH, M. 1972 Petrology of some new ultramafic occurrences between Shakwak and Tintina Trenches, Western Yukon. B.Sc. thesis, Dept. of Geology, University of British Columbia, Vancouver. MAIN SUBJECT: Bedrock Geology OTHER SUBJECTS: Nil OTHER MAP SHEETS: 115K 115N 03-0057 1151 6207 13717 DICKINSON, R.A. 1972 The petrology and alteration of the Mount Nansen porphyry stock and adjacent rocks, near Carmacks, Yukon Territory. B.Sc. thesis, Dept. of Geology, University of British Columbia, Vancouver. MAIN SUBJECT: Bedrock Geology OTHER SUBJECTS: Quaternary Geoscience OTHER MAP SHEETS: Nil 03-0058 105B 6006 13039 DODS, G.A. 1955 The balsaltic lavas at Canyon Creek, Y.T. B.A. thesis, Dept. of Geology and Geography, University of British Columbia, Vancouver. 18 pp. MAIN SUBJECT: Bedrock Geology OTHER SUBJECTS: Nil OTHER MAP SHEETS: Nil 03-0059 105J 6400 13000 DOYLE, P.J. 1972 Regional stream sediment reconnaissance and trace element content of rock, soil and plant material in Eastern Yukon Territory. M.Sc. thesis, Dept. of Geology, University of British Columbia, Vancouver. MAIN SUBJECT: Bedrock Geology OTHER SUBJECTS: Quaternary Geoscience/Pedology/ Vegetation OTHER MAP SHEETS: 105K 105L 105M 105N 1050 03-0060 105J 6400 13047 DOYLE, P., et al. 1973 Regional geochemical reconnaissance and the molybdenum content of bedrock, soils, and vegetation from the eastern Yukon. Pages 369-375 In Hemphill, D.D. (Ed.). Trace elements in environmental health - VI, 1973, a symposium. Symposium Vol., Univ. Missouri, Columbia. Abstract In Dept. Geol., Univ. Brit. Col., Report No. 14. MAIN SUBJECT: Bedrock Geology OTHER SUBJECTS: Pedology/Vegetation OTHER MAP SHEETS: 105K 105L 105M 105N 1050

03-0061 105H 6200 12800 BLUSSON, S.L. 1963 Stratigraphic and structural studies near the Canada Tungsten property. Page 16 In Summary of research: Field, 1962. Geological Survey of Canada, Paper 63-1. MAIN SUBJECT: Bedrock Geology OTHER SUBJECTS: Nil OTHER MAP SHEETS: 1051 03-0062 116P 6802 13623 DYKE, L.D. 1972 Structural investigations in White Uplift, northern Yukon Territory. Pages 204-208 In Report of activities, Part A: April to October, 1971. Geological Survey of Canada, Paper 72-1 (Pt.A):204-208. MAIN SUBJECT: Bedrock Geology OTHER SUBJECTS: Nil OTHER MAP SHEETS: 117A 03-0063 117A 6838 13830 DYKE, L.D. 1974 Structure investigations in Barn Mountains, Northern Yukon Territory. Pages 303-308 In Report of activities, Part A: April to October 1973. Geological Survey of Canada, Paper 74-1 (Pt.A). MAIN SUBJECT: Bedrock Geology OTHER SUBJECTS: Nil OTHER MAP SHEETS: Nil 03-0064 115A 6115 13743 EISBACHER, G.H. 1975 Operation Saint Elias, Yukon Territory: Dezadeash Group and Amphitheatre Formation. Pages 61-62 In Report of activities, Part A: April to October, 1974. Geological Survey of Canada, Paper 75-1(Pt.A). MAIN SUBJECT: Bedrock Geology OTHER SUBJECTS: Nil OTHER MAP SHEETS: 115B 115G 115H 03-0065 105E 6138 13353 FINDLAY, D.C. 1967 Study of ultramafic rocks, Yukon Territory. Page 47 In Report of activities, Part A: May to October, 1966. Geological Survey of Canada, Paper 67-1(Pt.A). MAIN SUBJECT: Bedrock Geology OTHER SUBJECTS: Nil OTHER MAP SHEETS: 105F 115A 115G

03-0066 105J 6300 13045 FINDLAY, D.C. 1970 Magnetic elements of Anvil Range area, Yukon (105K, 105J). Pages 5-9 In Report of activities, Part B: November 1969 to March 1970. Geological Survey of Canada, Paper 70-1 (Pt.B). MAIN SUBJECT: Bedrock Geology OTHER SUBJECTS: Nil OTHER MAP SHEETS: 105K 03-0067 105J 6400 13000 FLETCHER, W.K., P.J. DOYLE 1971 Regional geochemistry of the Hess Mountains and eastern Yukon Plateau. Can. Inst. Min. Metall., Trans. 74:237-243. MAIN SUBJECT: Bedrock Geology OTHER SUBJECTS: Nil OTHER MAP SHEETS: 105K 105L 105M 105N 1050 03-0068 105J 6320 13045 FLETCHER, K., P. DOYLE 1974 Factors influencing trace element distribution in the Eastern Yukon. Can. Inst. Min. Metall., Trans. 77:27-31. MAIN SUBJECT: Bedrock Geology OTHER SUBJECTS: Meteorology/Quaternary Geoscience/ Pedology/Economic Minerals OTHER MAP SHEETS: 105K 105L 105M 105N 1050 105P 03-0069 105J 6400 13000 FLETCHER, K., P. DOYLE Some factors influencing trace element distribution n.d. in Eastern Yukon. In press. Page 12 In Dept. Geol. Sci., University of British Columbia, Report No. 14. (Abstract only). MAIN SUBJECT: Bedrock Geology OTHER SUBJECTS: Nil OTHER MAP SHEETS: 105K 105L 105M 105N 1050 03-0070 105K 6222 13323 FORTESCUE, J.A.C. Geochemical sampling test on the volcanic ash layer, 1967 Anvil area. Pages 12-14 In Mineral deposits of the Yukon. Geological Survey of Canada, Paper 67-40. MAIN SUBJECT: Bedrock Geology OTHER SUBJECTS: Quaternary Geoscience

OTHER MAP SHEETS: Nil

03-0071 106B 6940 14100 FREBOLD, H., et al. 1967 New occurrences of Jurassic rocks and fossils in central and northern Yukon Territory. Geological Survey of Canada, Paper 67-12. MAIN SUBJECT: Bedrock Geology OTHER SUBJECTS: Nil OTHER MAP SHEETS: 106C 106D 106E 106F 106K 106L 116A 116B 116C 116F 116G 116H 116I 116J 116K 116N 1160 116P 117A 117B 117C 117D 03-0072 1050 6352 13026 FRITZ, W.H. 1973 Cambrian biostratigraphy, Mackenzie Mountains and Labrador. Pages 254-259 In Report of activities, Part A: April to October, 1972. Geological Survey of Canada, Paper 73-1 (Pt.A). MAIN SUBJECT: Bedrock Geology OTHER SUBJECTS: Nil OTHER MAP SHEETS: Nil 03-0073 105D 6100 13500 FYLES, J.G. 1950 Geology of the northwest quarter of Whitehorse map area, Yukon and studies of weathered granitic rocks near Whitehorse. M.A.Sc. thesis, Dept. of Geol., University of British Columbia, Vancouver. 156 pp. MAIN SUBJECT: Bedrock Geology OTHER SUBJECTS: Quaternary Geoscience OTHER MAP SHEETS: Nil 03-0074 117D 7000 13600 GOH, R. 1972 A marine magnetic survey in the Mackenzie Bay/Beaufort Sea area, Arctic Canada. M.Sc. thesis, University of British Columbia, Vancouver. MAIN SUBJECT: Bedrock Geology OTHER SUBJECTS: Nil OTHER MAP SHEETS: Nil 03-0075 115H 6127 13713 GORDEY, S. 1973 Petrology and structural relations of volcanic and basement rocks on the west side of Aishihik Lake, Yukon Territory. B.Sc. thesis, Dept. Geol. Sci., University of British Columbia, Vancouver. 70 pp. MAIN SUBJECT: Bedrock Geology OTHER SUBJECTS: Quaternary Geoscience OTHER MAP SHEETS: Nil

03-0076 105B 6015 13100 GOWER, J.A. 1952 The Seagull Creek Batholith and its metamorphic aureole. M.A.Sc. thesis, University of British Columbia, Vancouver. 56 pp. MAIN SUBJECT: Bedrock Geology OTHER SUBJECTS: Nil OTHER MAP SHEETS: Nil 03-0077 105M 6400 13430 GREEN, L.H. 1957 Mayo Lake, Yukon Territory. Geological Survey of Canada, Preliminary Map 5-1956. MAIN SUBJECT: Bedrock Geology OTHER SUBJECTS: Quaternary Geoscience OTHER MAP SHEETS: Nil 03-0078 106D 6415 13430 GREEN, L.H. 1958 McQuesten Lake and Scougale Creek map-areas, Yukon Territory. Geological Šurvey of Canada, Paper 58-4 (including Maps 8-1958 and 9-1958). MAIN SUBJECT: Bedrock Geology OTHER SUBJECTS: Quaternary Geoscience OTHER MAP SHEETS: Nil 03-0079 105M 6418 13425 GREEN, L.H., K.C. MCTAGGART 1960 Structural studies in the Mayo District, Yukon Territory. Proceedings, Geological Association of Canada 12:119-134. MAIN SUBJECT: Bedrock Geology OTHER SUBJECTS: Nil OTHER MAP SHEETS: 106D 03-0080 105M 6415 13430 GREEN, L.H. 1971 Geology of Mayo Lake, Scougale Creek and McQuesten Lake map areas, Yukon Territory (105M/15, 106D/2, 106D/3). Geological Survey of Canada, Memoir 357 (includes Maps 1270A, 1268A, 1269A). MAIN SUBJECT: Bedrock Geology Meteorology/Quaternary Geoscience/ OTHER SUBJECTS: Economic Minerals/Industrial Surficial Deposits OTHER MAP SHEETS: 106D 115P 116A

03-0081 105M 6415 13400 GLEESON, C.F., R.W. BOYLE 1976 The hydrogeochemistry of the Keno Hill area. Yukon Territory. Geological Survey of Canada, Paper 75-14. MAIN SUBJECT: Bedrock Geology OTHER SUBJECTS: Hydrology/Quaternary Geoscience/ Economic Minerals OTHER MAP SHEETS: 106D 03-0082 105C 6120 13420 GWILLIM, J.C. 1902 On the Atlin Mining District, British Columbia. Geological Survey Branch, Annual Report for 1899, Vol. XII (Pt.B), pp. 5-48 (includes Maps 711 and 742). MAIN SUBJECT: Bedrock Geology OTHER SUBJECTS: Meteorology/Hydrology/Quaternary Geoscience/Economic Minerals OTHER MAP SHEETS: 105D 105E 105F 03-0083 105D 6044 13506 HALLIDAY, R.J., et al. 1974 Seismological Bulletin, January-December, 1973. Canada, Dept. of Energy, Mines and Resources, Earth Physics Branch, Seis. Ser. No. 68, pp. 91. MAIN SUBJECT: Bedrock Geology OTHER SUBJECTS: Nil OTHER MAP SHEETS: Nil 03-0084 105F 6116 13310 HAMILTON, J.M. 1965 Geology and magnetic properties of an ultrabasic body at Tower Peak, Yukon Territory. B.A.Sc. thesis, Dept. Geol., University of British Columbia, Vancouver. MAIN SUBJECT: Bedrock Geology OTHER SUBJECTS: Nil OTHER MAP SHEETS: Nil Б 03-0085 095D 6139 12811 HANDFIELD, R.C. 1967 Lower Cambrian biostratigraphic studies, Mackenzie Mountains. Page 202 In Report of activities, Part A: May to October, 1966. Geological Survey of Canada, Paper 67-1 (Pt.A). MAIN SUBJECT: Bedrock Geology OTHER SUBJECTS: Nil OTHER MAP SHEETS: 105I 105P

03-0086 095D 6139 12811 HANDFIELD, R.C. 1970 Archaeocyatha from the Mackenzie and Cassiar Mountains, Western Canada. Ph.D. thesis, Princeton University. 167 pp. MAIN SUBJECT: Bedrock Geology OTHER SUBJECTS: Nil OTHER MAP SHEETS: 105B 105F 105H 03-0087 095D 6139 12811 HANDFIELD, R.C. 1971 Archaeocyatha from the Mackenzie and Cassiar Mountains, Northwest Territories, Yukon Territory and British Columbia. Geological Survey of Canada, Bulletin 201. MAIN SUBJECT: Bedrock Geology OTHER SUBJECTS: Nil OTHER MAP SHEETS: 105B 105F 105H 03-0088 117D 6953 13740 HOFER, H., W. VARGA 1972 Seismogeologic experience in the Beaufort Sea. Geophysics 37(4):605-619. MAIN SUBJECT: Bedrock Geology OTHER SUBJECTS: Nil OTHER MAP SHEETS: Nil 03-0089 116B 6426 14033 HUGHES, O.L. 1970 Incidental observations in Quaternary crustal movements, central Yukon Territory. Canadian Journal of Earth Sciences 7(2 - Pt. 2):569. MAIN SUBJECT: Bedrock Geology OTHER SUBJECTS: Quaternary Geoscience OTHER MAP SHEETS: 116C 03-0090 106E 6700 13452 HUME, G.S. 1954 The lower Mackenzie River area, Northwest Territories and Yukon. Geological Survey of Canada, Memoir 273 (including Map 1034A). MAIN SUBJECT: Bedrock Geology OTHER SUBJECTS: Nil OTHER MAP SHEETS: 106K 106L

03-0091 116B 6428 13840 HYNDMAN, D.W. 1959 A contact metamorphic zone in the Ogilvie Mountains, Yukon. B.A.Sc. thesis, Dept. Geol., University of British Columbia, Vancouver. MAIN SUBJECT: Bedrock Geology OTHER SUBJECTS: Nil OTHER MAP SHEETS: Nil 03-0092 106E 6700 13430 JACKSON, D.E., A.C. LENZ 1962 Zonation of Ordovician and Silurian Graptolites of northern Yukon, Canada. American Association of Petroleum Geologists Bulletin 46:30-45. MAIN SUBJECT: Bedrock Geology OTHER SUBJECTS: Nil OTHER MAP SHEETS: 106L 116G 116H 116I 03-0093 1160 6734 13810 JACKSON, D.E., A.C. LENZ 1969 Latest Silurian Graptolites from Porcupine River, Yukon Territory. Pages 17-20 In Contributions to Canadian Paleontology. Geological Survey of Canada, Bulletin 182. MAIN SUBJECT: Bedrock Geology OTHER SUBJECTS: Nil OTHER MAP SHEETS: Nil 03-0094 106E 6644 13546 JACKSON, D.E., A.C. LENZ 1972 Monograptids from the Upper Silurian and Lower Devonian of Yukon Territory, Canada. Palaeontology 15:579-597. MAIN SUBJECT: Bedrock Geology OTHER SUBJECTS: Nil OTHER MAP SHEETS: 106L 116H 03-0095 1160 6830 13630 JELETZKY, J.A. 1961 Upper Jurassic and Lower Cretaceous rocks, west flank of Richardson Mountains between the headwaters of Blow River and Bell River, Yukon Territory 116P and 117A (parts of). Geological Survey of Canada, Paper 61-9. MAIN SUBJECT: Bedrock Geology OTHER SUBJECTS: Nil OTHER MAP SHEETS: 116P 117A

03-0096 116P 6800 13629 JELETZKY, J.A. 1967 Jurassic and Triassic rocks of the eastern slope of Richardson Mountains, Northwestern District of Mackenzie 106M and 107B (parts of). Geological Survey of Canada, Paper 66-50. MAIN SUBJECT: Bedrock Geology OTHER SUBJECTS: Nil OTHER MAP SHEETS: Nil 03-0097 1160 6712 13842 JELETZKY, J.A. 1975 Sharp Mountain Formation (new): a shoreline facies of the Upper Aptian - Lower Albian flysch division. Eastern Keele Range, Yukon Territory (NTS 116-0). Pages 237-244 In Report of activities, Part B. Geological Survey of Canada, Paper 74-1B. MAIN SUBJECT: Bedrock Geology OTHER SUBJECTS: Nil OTHER MAP SHEETS: Nil 03-0098 105C 6157 14034 FINDLAY, D.C. 1968 Study of ultramafic rocks, Yukon Territory. Pages 109-110 In Report of activities, Part A: May to October, 1967. Geological Survey of Canada, Paper 68-1 (Pt.A). MAIN SUBJECT: Bedrock Geology OTHER SUBJECTS: Economic Minerals OTHER MAP SHEETS: 105E 105F 115A 115F 115G 03-0099 105F 6300 13600 JOHNSTON, J.R. 1936 A reconnaissance of Pelly River between Macmillan River and Hoole Canyon, Yukon. Geological Survey of Canada, Memoir 200 (includes Map 394A). MAIN SUBJECT: Bedrock Geology OTHER SUBJECTS: Quaternary Geoscience/Economic Minerals OTHER MAP SHEETS: 105K 105L 03-0100 1151 6219 13712 JOHNSTON, J.R. 1937 Geology and mineral deposits of Freegold Mountain, Carmacks District, Yukon. Geological Survey of Canada, Memoir 214 (includes Map 450A). MAIN SUBJECT: Bedrock Geology OTHER SUBJECTS: Economic Minerals OTHER MAP SHEETS: Nil

03-0101 1150 6356 13920 JOHNSTON, R.A.A. 1915 Gay Gulch and Skookum meteorites. Geological Survey of Canada, Museum Bulletin No. 15 (Geol. Series No. 26). MAIN SUBJECT: Bedrock Geology OTHER SUBJECTS: Nil OTHER MAP SHEETS: Nil 03-0102 105M 6415 13430 KEELE, J. 1905 The Duncan Creek mining district. Geological Survey of Canada, Summary (or Annual) Report Vol. XVI for 1904 (Pt. A), pp. 18A-42A. (Includes Map 891). MAIN SUBJECT: Bedrock Geology OTHER SUBJECTS: Hydrology/Quaternary Geoscience/ Vegetation/Economic Minerals OTHER MAP SHEETS: 106D 115P 116A 03-0103 105M 6425 13200 KEELE, J. 1906 Upper Stewart River region, Yukon. Geological Survey of Canada, Annual Report for 1904, Vol. XVI, Pt. C, pp. 5-23. (Includes Map 938). MAIN SUBJECT: Bedrock Geology OTHER SUBJECTS: Hydrology/Quaternary Geoscience/ Industrial Surficial Deposits/ Forestry OTHER MAP SHEETS: 105N 106C 106D 03-0104 105M 6425 13200 KEELE, J. 1906 A reconnaissance survey on the Stewart River. Geological Survey of Canada, Summary Report for 1905, pp. 32-36. (Including Map 938). Summary only. MAIN SUBJECT: Bedrock Geology OTHER SUBJECTS: Quaternary Geoscience/Industrial Surficial Deposits OTHER MAP SHEETS: 105N 106C 106D 03-0105 095C 6015 12545 KINDLE, E.D. 1944 Geological reconnaissance along Fort Nelson, Liard and Beaver Rivers, Northeastern British Columbia and Southeastern Yukon. Geological Survey of Canada, Paper 44-16 (Includes Preliminary Map 44-16A). MAIN SUBJECT: Bedrock Geology OTHER SUBJECTS: Quaternary Geoscience OTHER MAP SHEETS: Nil

03-0106 105C 6325 12955 KINDLE, E.D. 1945 Geological reconnaissance along the Canol Road, from Teslin River to Macmillan Pass, Yukon. Geological Survey of Canada, Paper 45-21 (Including Preliminary Map 45-21A). MAIN SUBJECT: Bedrock Geology Quaternary Geoscience/Economic Min-OTHER SUBJECTS: erals/Hydroelectric OTHER MAP SHEETS: 105F 105J 105K 1050 105P 03-0107 115A 6100 13600 KINDLE, E.D. 1947 Dezadeash map-area, Yukon (preliminary account). Geological Survey of Canada, Paper 47-15 (Including Preliminary Map 47-15A). MAIN SUBJECT: Bedrock Geology OTHER SUBJECTS: Quaternary Geoscience/Economic Minerals OTHER MAP SHEETS: Nil 03-0108 115A 6100 13600 KINDLE, E.D. 1949 Dezadeash map-area, Yukon (second preliminary account). Geological Survey of Canada, Paper 48-24 (with Preliminary Map 48-24A). MAIN SUBJECT: Bedrock Geology OTHER SUBJECTS: Quaternary Geoscience/Economic Minerals OTHER MAP SHEETS: Nil 03-0109 105M 6400 13500 KINDLE, E.D. 1955 Geology, Keno Hill, Yukon Territory. Geological Survey of Canada, Paper 55-12 (Includes Map 1105A with marginal notes). MAIN SUBJECT: Bedrock Geology OTHER SUBJECTS: Quaternary Geoscience/Economic Minerals OTHER MAP SHEETS: Nil 03-0110 116B 6422 13841 KNIGHT, C.W. 1906 A new occurrence of pseudoleucite. American Journal of Science 21:286-293. MAIN SUBJECT: Bedrock Geology OTHER SUBJECTS: Nil OTHER MAP SHEETS: Nil

03-0111 116F 6512 14058 KOBAYASHI, T. 1936 Cambrian and Lower Ordovician trilobites from northwestern Canada. Journal of Paleontology 10:157-167. MAIN SUBJECT: Bedrock Geology OTHER SUBJECTS: Nil OTHER MAP SHEETS: Nil 03-0112 117A 6906 13910 KUPSCH, W.O. 1973 Geology of Crow River - Spring River area, British Mountain front Yukon, Canada. Bulletin of Canadian Petroleum Geology 21(1):123-130. MAIN SUBJECT: Bedrock Geology OTHER SUBJECTS: Nil OTHER MAP SHEETS: 117D 03-0113 115H 6207 13703 LAMB, J. 1947 The geology and mineralogy of the Brown McDade Mine. M.A. thesis, Dept. of Geology and Geography, University of British Columbia, Vancouver. MAIN SUBJECT: Bedrock Geology OTHER SUBJECTS: Quaternary Geoscience/Economic Minerals. OTHER MAP SHEETS: 115I 03-0114 116B 6430 13841 LAMBERT, M.B. 1966 Geology of the Mount Brenner Stock near Dawson City, Yukon Territory. M.Sc. Thesis, Dept. of Geology, University of British Columbia, Vancouver. MAIN SUBJECT: Bedrock Geology OTHER SUBJECTS: Nil OTHER MAP SHEETS: Nil 03-0115 105D 6005 13509 LAMBERT, M.B. 1968 Wheaton River and Homan Lake, Yukon and British Columbia (105D/5, 104M/14). Page 32 In Report of activities, Part A: May to October, 1967. Geological Survey of Canada, Paper 68-1(Pt.A). MAIN SUBJECT: Bedrock Geology OTHER SUBJECTS: Nil OTHER MAP SHEETS: Nil

03-0116 105D 6005 13509 LAMBERT, M.B. 1969 Study of a Tertiary cauldron subsidence complex, Bennett Lake, British Columbia and Yukon Territory (104M/14, 105D/5). Pages 21-23 In Report of activities, Part A: April to October, 1968. Geological Survey of Canada, Paper 69-1 (Pt. A). MAIN SUBJECT: Bedrock Geology OTHER SUBJECTS: Nil OTHER MAP SHEETS: Nil 03-0117 105D 6005 13509 LAMBERT, M.B. 1972 Evolution of the Bennett Lake cauldron subsidence complex Southwestern Yukon Territory, Canada. 24th International Geological Congress, Section 2, pp. 191-197. MAIN SUBJECT: Bedrock Geology OTHER SUBJECTS: Nil OTHER MAP SHEETS: Nil 03-0118 105D 6005 13509 LAMBERT, M.B. 1972 The Bennett Lake cauldron subsidence complex, British Columbia and Yukon Territory. Ph.D. thesis, Carleton University, Ottawa. MAIN SUBJECT: Bedrock Geology OTHER SUBJECTS: Quaternary Geoscience OTHER MAP SHEETS: Nil 03-0119 105D 6005 13509 LAMBERT, M.B. 1974 The Bennett Lake cauldron subsidence complex, British Columbia and Yukon Territory. Geological Survey of Canada, Bulletin No. 227. MAIN SUBJECT: Bedrock Geology OTHER SUBJECTS: Quaternary Geoscience OTHER MAP SHEETS: Nil 03-0120 105K 6222 13308 LeCOUTEUR, P.C. 1973 A study of lead isotopes from mineral deposits in Southeastern British Columbia and from the Anvil Range, Yukon Territories. Ph.D. thesis, Dept. of Geology, University of British Columbia, Vancouver. MAIN SUBJECT: Bedrock Geology OTHER SUBJECTS: Nil OTHER MAP SHEETS: Nil

03-0121 105C 6116 13316 LEES, E.J. 1936 Geology of Teslin-Quiet Lake area, Yukon. Geological Survey of Canada, Memoir 203. MAIN SUBJECT: Bedrock Geology OTHER SUBJECTS: Quaternary Geoscience/Economic Minerals OTHER MAP SHEETS: 105D 105E 105F 03-0122 095C 6030 12556 LENZ, A.C., D.E. JACKSON 1964 New occurrences of graptolites from the South Nahanni region, Northwest Territories and Yukon. Bulletin of Canadian Petroleum Geology 12(4):892-900. MAIN SUBJECT: Bedrock Geology OTHER SUBJECTS: Nil OTHER MAP SHEETS: Nil 03-0123 106D 6447 13510 KLAPPER, G. 1969 Lower Devonian Conodont sequence, Royal Creek, Y.T. and Devon Is., Canada. Journal of Paleontology 43: 1-27, 855. MAIN SUBJECT: Bedrock Geology OTHER SUBJECTS: Nil OTHER MAP SHEETS: Nil 03-0124 106D 6447 13510 LENZ, A.C. 1966 Upper Silurian and Lower Devonian paleontology and correlations, Royal Creek, Y.T. - a preliminary report. Bulletin of Canadian Petroleum Geology 14: 604-612. MAIN SUBJECT: Bedrock Geology OTHER SUBJECTS: Nil OTHER MAP SHEETS: Nil 03-0125 106D 6447 13510 LENZ, A.C. 1968 Upper Silurian and Lower Devonian biostratigraphy, Royal Creek, Yukon Territory, Canada. Pages 587-599 In Oswald, D.H. (Ed.). International Symposium on the Devonian System, Calgary, 1967. Alberta Society of Petroleum Geologists, Special Publication, Vol. 2. MAIN SUBJECT: Bedrock Geology OTHER SUBJECTS: Nil OTHER MAP SHEETS: Nil

03-0126 106C 6700 13800 LENZ, A.C., A.E.H. PEDDER 1972 Lower and Middle Paleozoic sediments and paleontology of Royal Creek and Peel River, Yukon and Powell Creek, N.W.T. 24th International Congress, Montreal Field Excursion Guidebook A-14. MAIN SUBJECT: Bedrock Geology OTHER SUBJECTS: Nil OTHER MAP SHEETS: 106D 106E 106F 106K 106L 116A 116H 116I 03-0127 1160 6940 14100 LENZ, A.C., D.G. PERRY 1973 Regional geology of Northern Yukon: discussion. Bulletin of Canadian Petroleum Geology 21(4):553-557. MAIN SUBJECT: Bedrock Geology OTHER SUBJECTS: Nil OTHER MAP SHEETS: 116P 117A 117C 117D 03-0128 115F 6157 14032 FINDLAY, D.C. 1967 Notes on nickel-copper mineralization associated with ultramafic intrusions of the Kluane area, Yukon Territory. Geological Survey of Canada, Paper 67-40, pp. 13-16. MAIN SUBJECT: Bedrock Geology OTHER SUBJECTS: Nil OTHER MAP SHEETS: 115G 03-0129 105C 6025 13338 LINK, P.K. Stratigraphy of the Mount White - eastern Little 1965 Atlin Lake area, Yukon Territory, Canada. Ph.D. thesis, University of Wisconsin. MAIN SUBJECT: Bedrock Geology OTHER SUBJECTS: Nil OTHER MAP SHEETS: Nil 03-0130 105A 6033 13320 LORD, C.S. 1944 Geological reconnaissance along the Alaska Highway between Watson Lake and Teslin River, Yukon and British Columbia. Geological Survey of Canada, Paper 44-25 (Includes Preliminary Map 44-25A). MAIN SUBJECT: Bedrock Geology OTHER SUBJECTS: Quaternary Geoscience/Economic **Minerals** OTHER MAP SHEETS: 105B 105C

```
03-0131 116G 6541 13726
LUDVIGSEN, R.
1970 Age and fauna of the Michelle Formation, Northern
      Yukon Territory. Bulletin of Canadian Petroleum
      Geology 18(3):407-429.
      MAIN SUBJECT: Bedrock Geology
      OTHER SUBJECTS: Nil
      OTHER MAP SHEETS: 116H
03-0132 106E 6551 13415
LUDVIGSEN, R.
1972 Late Early Devonian dacryoconarid tentaculites, North-
      ern Yukon Territory. Canadian Journal of Earth Sciences
      9(3):297-323.
      MAIN SUBJECT: Bedrock Geology
      OTHER SUBJECTS: Nil
      OTHER MAP SHEETS: 116G 116H
03-0133 116N 6847 14055
MADDREN, A.G.
1912 Geologic investigations along the Canada-Alaska bound-
      ary. Pages 297-314 In Brooks, A.H., et al. Mineral
      Resources of Alaska, 1911. U.S. Geological Survey,
      Bulletin 520.
      MAIN SUBJECT: Bedrock Geology
      OTHER SUBJECTS: Nil
      OTHER MAP SHEETS: 117B
03-0134 117A 6850 14000
MAMET, B.L., D. MASON
1970 Lisburne Group, lithostratigraphy and foraminiferal
      zonation, British Mountains, Northern Yukon Territory.
      Bulletin of Canadian Petroleum Geology 18:556-565.
      MAIN SUBJECT: Bedrock Geology
      OTHER SUBJECTS: Nil
      OTHER MAP SHEETS: Nil
03-0135 105C 6153 13455
McCONNELL, R.G.
1901 Yukon District. Pages 46-55 In Summary report of the
      Geological Survey Department for the year 1898, by the
      Director. Geological Survey of Canada, Annual Report
      for 1898 (new series), Vol. XI (Pt. A).
      MAIN SUBJECT: Bedrock Geology
      OTHER SUBJECTS: Quaternary Geoscience
      OTHER MAP SHEETS: 105E 105F
```

03-0136 1150 6405 13829 McCONNELL, R.G. 1902 Report on the Klondike gold fields. Geological Survey of Canada, Annual Report (n.s.) for 1901, Vol. 14 (Pt. B), pp. 1-71 (Includes Maps 772, 885, 886). Or Geological Survey of Canada, Publication No. 884. MAIN SUBJECT: Bedrock Geology OTHER SUBJECTS: Hydrology/Quaternary Geoscience/ Economic Minerals OTHER MAP SHEETS: 116B 03-0137 115A 6130 13730 McCONNELL, R.G. 1905 The Kluane mining district. Geological Survey of Canada, Annual (or Summary) Report for 1904, XVI (Pt. A)., pp. 1-18 (Includes Map 894). MAIN SUBJECT: Bedrock Geology OTHER SUBJECTS: Hydrology/Quaternary Geoscience OTHER MAP SHEETS: 115B 115G 115H 03-0138 105D 6010 13440 McCONNELL, R.G. 1906 Windy Arm district, northwestern British Columbia. Geological Survey of Canada, Summary Report for 1905 (Includes Maps 916, 917). MAIN SUBJECT: Bedrock Geology OTHER SUBJECTS: Economic Minerals OTHER MAP SHEETS: Nil 03-0139 105M 6359 13504 McTAGGART, K.C. 1950 Keno and Galena Hills, Yukon. Geological Survey of Canada, Paper 50-20 (Including Preliminary Maps 50-20A and 50-20B). MAIN SUBJECT: Bedrock Geology Quaternary Geoscience/Economic OTHER SUBJECTS: Minerals OTHER MAP SHEETS: Nil 03-0140 105M 6359 13503 McTAGGART, K.C. 1960 The geology of Keno and Galena Hills, Yukon Territory (105M). Geological Survey of Canada, Bulletin 58. MAIN SUBJECT: Bedrock Geology OTHER SUBJECTS: Quaternary Geoscience OTHER MAP SHEETS: Nil

03-0141 106E 6637 13924 MEHROTA, P.N. 1967 Middle Devonian stromatoporoids from northern Yukon Territory and adjacent District of Mackenzie. M.Sc. thesis, McGill University. 112 pp. MAIN SUBJECT: Bedrock Geology OTHER SUBJECTS: Nil OTHER MAP SHEETS: 106F 116G 116H 116J 03-0142 106E 6637 13924 STEARN, C.W., P.N. MEHROTA 1970 Lower and Middle Devonian stromatoporoids from northwestern Canada. Geological Survey of Canada, Paper 70-13. MAIN SUBJECT: Bedrock Geology OTHER SUBJECTS: Nil OTHER MAP SHEETS: 106F 116G 116H 116J 03-0143 1160 6940 14100 MIALL, A.D. 1973 Regional geology of northern Yukon. Bulletin of Canadian Petroleum Geology 21:81-116. MAIN SUBJECT: Bedrock Geology OTHER SUBJECTS: Nil OTHER MAP SHEETS: 116P 117A 117C 117D ALL 03-0144 105C 6020 13400 MONGER. J.W.H. 1968 Late Paleozoic rocks of northwestern British Columbia and south-central Yukon: a progress report. Pages 49-50 In Program and Abstracts, 19th Alaskan Science Congress. Alaska Division, American Association for the Advancement of Science, Whitehorse. 72 pp. MAIN SUBJECT: Bedrock Geology OTHER SUBJECTS: Nil OTHER MAP SHEETS: 105D 03-0145 105C 6020 13400 MONGER, J.W.H. 1969 Late Paleozoic rocks of the Atlin Horst, northwestern British Columbia and south-central Yukon (104M, N; 105C, D). Pages 23-27 In Report of activities, Part A: April to October, 1968. Geological Survey of Canada, Paper 69-1 (Pt. A). MAIN SUBJECT: Bedrock Geology OTHER SUBJECTS: Nil OTHER MAP SHEETS: 105D

03-0146 105J 6243 13340 MORTON, P.C. 1973 Geochemistry of bedrock and soils in the vicinity of Anvil Mine, Yukon Territory. M.Sc. thesis, University of British Columbia, Vancouver. MAIN SUBJECT: Bedrock Geology OTHER SUBJECTS: Quaternary Geoscience/Pedology OTHER MAP SHEETS: 105K 105L 105M 105N 03-0147 106D 6926 14000 MOUNTJOY, E.W. Triassic stratigraphy of Northern Yukon Territory. 1967 Geological Survey of Canada, Paper 66-19. MAIN SUBJECT: Bedrock Geology OTHER SUBJECTS: Nil OTHER MAP SHEETS: 106L 116B 116C 116F 116G 116I 117A 117B 117D 03-0148 106E 6940 14100 MOUNTJOY, E.W., T.P. CHAMNEY 1969 Lower Cretaceous (Albian) of the Yukon: stratigraphy and foraminiferal subdivisions, Snake and Peel Rivers. Geological Survey of Canada, Paper 68-26. 71 pp. MAIN SUBJECT: Bedrock Geology OTHER SUBJECTS: Nil OTHER MAP SHEETS: 106F 106K 106L 116F 116G 116H 116I 116J 116K 116N 1160 116P 117A 117B 117C 117D 03-0149 106E 6630 13330 MOUNTJOY, E.W., R.M. PROCTOR 1969 Eleven field descriptions of some Jurassic and Cretaceous rocks in Arctic Plateau and Arctic Coastal Plain. Geological Survey of Canada, Open file 16. MAIN SUBJECT: Bedrock Geology OTHER SUBJECTS: Nil OTHER MAP SHEETS: 106F 106K 106L 03-0150 115G 6200 13900 MULLER, J.E. 1954 Preliminary map, Kluane Lake (West Half), Yukon Territory. Geological Survey of Canada, Paper 53-20. MAIN SUBJECT: Bedrock Geology OTHER SUBJECTS: Economic Minerals OTHER MAP SHEETS: Nil

03-0151 115F 6200 13800 MULLER, J.E. 1958 Kluane Lake map-area, Yukon Territory. Geological Survey of Canada, Paper 58-9 (Including Map 19-1958). MAIN SUBJECT: Bedrock Geology OTHER SUBJECTS: Quaternary Geoscience/Economic Minerals OTHER MAP SHEETS: 115G 03-0152 105B 6005 13129 MULLIGAN, R. 1967 Tin and beryllium in the Cassiar District, Yukon and British Columbia. Page 13 In Report of activities, Part B: November 1966 to April 1967. Geological Survey of Canada, Paper 67-1 (Pt. B). MAIN SUBJECT: Bedrock Geology OTHER SUBJECTS: Nil OTHER MAP SHEETS: Nil 03-0153 105B 6403 13854 MULLIGAN, R. 1973 Lithium distribution in Canadian granitoid rocks. Canadian Journal of Earth Sciences 10(2):316-323. MAIN SUBJECT: Bedrock Geology OTHER SUBJECTS: Nil OTHER MAP SHEETS: 105L 105M 106D 115P 116B 03-0154 105F 6139 13253 NASSICHUK, W.W. 1960 The ultramafic rocks of northern British Columbia, Yukon and eastern and southeastern Alaska. B.Sc. thesis, Dept. of Geology, University of British Columbia, Vancouver, B.C. MAIN SUBJECT: Bedrock Geology OTHER SUBJECTS: Quaternary Geoscience OTHER MAP SHEETS: ALL 03-0155 116D 6734 13817 NASSICHUK, W.W. 1971 Permian biostratigraphy, northern British Columbia and northern Yukon. In Report of activities, Part A: April to October, 1970. Geological Survey of Canada, Paper 71-1 (Pt. A):103-105. MAIN SUBJECT: Bedrock Geology OTHER SUJECTS: Nil OTHER MAP SHEETS: 116P

03-0156 116H 6726 13746 NASSICHUK, W.W. 1971 Permian ammonoids and nautiloids, southeastern Eagle Plain, Yukon Territory. Journal of Paleontology 45(4):1001-1021. MAIN SUBJECT: Bedrock Geology OTHER SUBJECTS: Nil OTHER MAP SHEETS: 116P 03-0157 116H 6553 13610 NELSON, S.J. 1962 Permo-carboniferous tabulate corals from western Canada. Journal of Paleontology 36(5):953-964. MAIN SUBJECT: Bedrock Geology OTHER SUBJECTS: Nil OTHER MAP SHEETS: 116J 03-0158 116F 6732 13626 NELSON, S.J., C.E. JOHNSON 1968 Permo-Pennsylvanian brachythyrid and horridonid brachiopods from the Yukon Territory, Canada. Journal of Paleontology 42(3):715-746. MAIN SUBJECT: Bedrock Geology OTHER SUBJECTS: Nil OTHER MAP SHEETS: 116G 116H 116J 116P 03-0159 095B 6100 12200 NOBLE, J.P.A., R.D. FERGUSON 1973 Facies relations at edge of early Mid-Devonian carbonate shelf, South Nahanni River area, N.W.T. Pages 83-96 In Pitcher, M.G. (Ed.). Arctic Geology. Proceedings, 2nd International Symposium, Arctic Geology. American Association of Petroleum Geologists Memoir No. 19. MAIN SUBJECT: Bedrock Geology OTHER SUBJECTS: Nil OTHER MAP SHEETS: 095C 095D 03-0160 106L 6625 13414 NORFORD, B.S., et al. 1970 Biostratigraphic determinations of fossils from the subsurface of the Yukon Territory and the Districts of Mackenzie and Franklin. Geological Survey of Canada, Paper 70-15. MAIN SUBJECT: Bedrock Geology OTHER SUBJECTS: Nil OTHER MAP SHEETS: 1161

03-0161 116H 6704 13836 NORFORD, B.S., et al. 1971 Biostratigraphic determinations of fossils from the subsurface of the Yukon Territory and the District of Mackenzie. Geological Survey of Canada, Paper 71-15. MAIN SUBJECT: Bedrock Geology OTHER SUBJECTS: Nil OTHER MAP SHEETS: 116I 116J 1160 03-0162 106E 6514 13512 NORFORD, B.S. 1973 Lower Silurian species of the trilobite Scotoharpes from Canada and northwestern Greenland. Pages 9-34 In Contributions to Canadian Paleontology. Geological Survey of Canada, Bulletin 222. MAIN SUBJECT: Bedrock Geology OTHER SUBJECTS: Nil OTHER MAP SHEETS: Nil 03-0163 1161 6648 13808 NORFORD, B.S., et al. 1973 Biostratigraphic determinations of fossils from the subsurface of the Yukon Territory and the Districts of Franklin, Keewatin and Mackenzie. Geological Survey of Canada, Paper 72-38. MAIN SUBJECT: Bedrock Geology OTHER SUBJECTS: Nil OTHER MAP SHEETS: 116J 03-0164 106E 6734 13810 NORRIS, A.W. 1967 Descriptions of Devonian sections in northern Yukon Territory and northwestern District of Mackenzie (106G, 107C; 116F, G, H, J and P). Geological Survey of Canada, Paper 66-39. MAIN SUBJECT: Bedrock Geology OTHER SUBJECTS: Nil OTHER MAP SHEETS: 106F 116F 116G 116H 116J 1160 116P 03-0165 117A 6900 13200 NORRIS, D.K. 1970 Structural and stratigraphic studies, Blow River area, Yukon Territory and western District of Mackenzie (117A, East Half, 107B). Pages 230-235 In Report of activities, Part A: April to October, 1969. Geological Survey of Canada, Paper 70-1 (Pt. A). MAIN SUBJECT: Bedrock Geology OTHER SUBJECTS: Oil and Gas OTHER MAP SHEETS: Nil

03-0166 105B 6130 13215 OKULITCH, V.J., R.G. GREGGS 1958 Archeocyathid localities in Washington, British Columbia and the Yukon Territory. Journal of Paleontology 32:617-623. MAIN SUBJECT: Bedrock Geology OTHER SUBJECTS: Nil OTHER MAP SHEETS: 105F 03-0167 095D 6237 14100 OLDHAM, C.H. 1958 Gravity and magnetic observations along the Alaska Highway. Publication, Dominion Observatory 21:1-22. MAIN SUBJECT: Bedrock Geology OTHER SUBJECTS: Nil OTHER MAP SHEETS: 105A 105B 105C 105D 115A 115B 115F 115G 115K 03-0168 117A 6940 14100 O'NEILL, J.J. 1915 Canadian Arctic Expedition, 1914 - geological reconnaissance of the Arctic coast between Demarcation Point, and the Mackenzie River; with a section inland up the Firth River, Mackenzie District. Geological Survey of Canada, Summary Report for 1914, pp. 112-115. MAIN SUBJECT: Bedrock Geology OTHER SUBJECTS: Quaternary Geoscience OTHER MAP SHEETS: 117C 117D 03-0169 115F 6153 14026 ONGYERTH, G. 1972 Geology of a part of a dioritic batholith in the Kluane Range near Koidern, Yukon Territory. B.A.Sc. thesis, Dept. of Geology, University of British Columbia, Vancouver. MAIN SUBJECT: Bedrock Geology OTHER SUBJECTS: Quaternary Geoscience/Economic Minerals OTHER MAP SHEETS: Nil 03-0170 116C 6554 13613 ORMISTON, A.R. 1973 Lower Permian trilobites from northern Yukon Territory and Ellesmere Island, District of Franklin. Pages 129-140 In Contributions to Canadian geology. Geological Survey of Canada, Bulletin 222. MAIN SUBJECT: Bedrock Geology OTHER SUBJECTS: Nil OTHER MAP SHEETS: 116H

```
03-0171 115C 6034 14024
PAGE, M.L.
1974 A petrographic study of Mt. Logan, Yukon. Icefield
      Ranges Research Project, Scientific results, Vol. 4.
      American Geographical Society, Arctic Institute of
      North America, pp. 227-234.
      MAIN SUBJECT: Bedrock Geology
      OTHER SUBJECTS: Nil
      OTHER MAP SHEETS: Nil
03-0172 106D 6545 13511
PEDDER, A.E.H.
1975 Sequence and the relationships of three Lower Devon-
      ian coral faunas from Yukon Territory. Pages 285-
      296 In Report of activities, Part B. Geological Sur-
      vey of Canada, Paper 75-1B.
      MAIN SUBJECT: Bedrock Geology
      OTHER SUBJECTS: Nil
      OTHER MAP SHEETS: 106E 116H
03-0173 105B 6043 13107
POOLE, W.H.
1955 Wolf Lake, Yukon Territory. Geological Survey of
      Canada, Paper 55-21 (Including Preliminary Map 55-
      21).
      MAIN SUBJECT: Bedrock Geology
      OTHER SUBJECTS: Economic Minerals
      OTHER MAP SHEETS: Nil
03-0174 105B 6043 13107
POOLE, W.H.
1956 Geology of the Cassiar Mountains in the vicinity of
      the Yukon-B.C. boundary. Ph.D. thesis, Princeton
      University.
      MAIN SUBJECT: Bedrock Geology
      OTHER SUBJECTS: Nil
      OTHER MAP SHEETS: Nil
03-0175 105B 6040 13000
POOLE, W.H.
1958 Wolf Lake, Yukon Territory. Geological Survey of
      Canada, Preliminary Map 22-1957.
      MAIN SUBJECT: Bedrock Geology
      OTHER SUBJECTS: Nil
      OTHER MAP SHEETS: Nil
```

ı.

1

03-0176 105M 6015 13500 POOLE, W.H. 1965 Mount Haldane (105 M/13) and Dublin Gulch (106D/4) map-areas. Pages 32-35 In Report of activities: Field, 1964. Geological Survey of Canada, Paper 65-1. MAIN SUBJECT: Bedrock Geology OTHER SUBJECTS: Nil OTHER MAP SHEETS: 106D 03-0177 106C 6551 13517 RAASCH, G.O., et al. 1961 The Silurian Aulacopleura socialis in the Yukon Territory. Pages 466-480 In Raasch, G.O. (Ed.). Geology of the Arctic. University of Toronto Press. MAIN SUBJECT: Bedrock Geology OTHER SUBJECTS: Nil OTHER MAP SHEETS: 106D 106E 116A 116H 03-0178 105D 6030 13430 RALFS, K. 1975 A study of the mineralogy, paragenesis, zoning and wallrock alteration, Venus Vein, Montana Mtn., S.W. Yukon. B.Sc. thesis, Dept. of Geological Sciences, University of British Columbia, Vancouver, B.C. MAIN SUBJECT: Bedrock Geology OTHER SUBJECTS: Economic Minerals OTHER MAP SHEETS: Nil 03-0179 105M 6358 13513 READ, P.B. 1957 The petrology of the greenstones of Keno Hill. B.A.Sc. thesis, Dept. of Geology, University of British Columbia, Vancouver, B.C. MAIN SUBJECT: Bedrock Geology OTHER SUBJECTS: Nil OTHER MAP SHEETS: Nil 03-0180 115A 6137 14058 READ, P.B. 1974 Operation Saint Elias, Yukon Territory: The Mush Lake Group and Permo-Triassic rocks in the Kluane Ranges. Geological Survey of Canada, Open file No. 237, pp. 10-14. (See also Report of activities, April to October, 1974. Geological Survey of Canada, Paper 75-1 (Pt. Å), pp. 55-59). MAIN SUBJECT: Bedrock Geology OTHER SUBJECTS: Nil OTHER MAP SHEETS: 115F 115G

```
03-0181 115B 6035 14013
RICKER, K.E.
1959 The Canadian Mt. Logan Expedition. Varsity Outdoor
      Club Journal (Univ. Brit. Col.) 2:33-82.
      MAIN SUBJECT: Bedrock Geology
      OTHER SUBJECTS: Meteorology/Hydrology
      OTHER MAP SHEETS: 115C 115G
03-0182 115B 6035 14013
RICKER, K.E.
1960 All Canadian Mt. Logan expedition. Canadian Alpine
      Journal 43:1-29.
      MAIN SUBJECT: Bedrock Geology
      OTHER SUBJECTS: Meteorology/Hydrology/Quaternary
                      Geoscience
      OTHER MAP SHEETS: 115C 115G
03-0183 115H 6153 13730
RIDGWAY, W.R.
1973 The petrology of Nisling and Ruby Range volcanic and
      plutonic rocks, Yukon Territory. B.Sc. thesis, Dept.
      of Geological Sciences, University of British Col-
      umbia, Vancouver, B.C.
      MAIN SUBJECT: Bedrock Geology
      OTHER SUBJECTS: Nil
      OTHER MAP SHEETS: Nil
03-0184 095D 6510 14100
RODDICK, J.A.
1965 Right-lateral movement along the Tintina Fault.
      Page 57 In Report of activities, Part II. Geological
      Survey of Canada, Paper 65-2.
      MAIN SUBJECT: Bedrock Geology
      OTHER SUBJECTS: Quaternary Geoscience
      OTHER MAP SHEETS:
                        105A 105B 105E 105F 105G 105H 105K 105L
                         105M 115I 1150 115P 116A 116B 116C 116F
03-0185 095D 6510 14100
RODDICK, J.A.
     Tintina Trench. Journal of Geology 75(1):23-33.
1967
      MAIN SUBJECT: Bedrock Geology
      OTHER SUBJECTS: Quaternary Geoscience
      OTHER MAP SHEETS:
                        105A 105B 105C 105D 105E 105F 105G
                         105H 105J 105K 105L 105M 105N 1050
                         115A 115F 115G 115H 115I 115J 115K
                         1150 115P 116A 116B 116C 116F
```

```
03-0186 116C 6842 13800
ROSS, C.A.
1967 Late Paleozoic Fusulinacea from northern Yukon.
     Journal of Paleontology 41(3):709-725.
     MAIN SUBJECT: Bedrock Geology
     OTHER SUBJECTS: Nil
     OTHER MAP SHEETS: 116F 116J 1160 117A
03-0187 116A 6756 13631
ROSS, C.A.
1969 Upper Paleozoic Fusulinacea: Eowaeringella and
     Wedekindellina from Yukon Territory and giant Para-
      fusulina from British Columbia. Pages 129-134 In
     Contributions to Canadian Paleontology. Geological
     Survey of Canada, Bulletin 182
     MAIN SUBJECT: Bedrock Geology
     OTHER SUBJECTS: Nil
     OTHER MAP SHEETS: 116P
03-0188 105J 6254 13130
SANFORD, G.R.
1969 Geology of the Spearhead Mountain stock, Sheldon
     Lake map-sheet, Yukon Territory. B.A.Sc. thesis,
     Dept. of Geology, University of British Columbia,
     Vancouver, B.C.
     MAIN SUBJECT: Bedrock Geology
     OTHER SUBJECTS: Nil
     OTHER MAP SHEETS: Nil
03-0189 115F 6121 13947
SHARP, R.P.
1943 Geology of the Wolf Creek Area (Steele Creek), St.
      Elias Range. Geological Society of America Bulletin
      54:625-650. Also In Icefield Ranges Research Proj-
     ect, Scientific results, Vol. 4. American Geographi-
      cal Society, Arctic Institute of North America, pp.
      11-27, 1974.
      MAIN SUB JECT: Bedrock Geology
      OTHER SUBJECTS: Nil
      OTHER MAP SHEETS: Nil
03-0190 115B 6032 14000
SHARP, R.P., G.P. RIGSBY
1956 Some rocks of the central St. Elias Mountains, Yukon
      Territory, Canada. American Journal of Science 254:
      110-122.
     MAIN SUBJECT: Bedrock Geology
      OTHER SUBJECTS: Nil
      OTHER MAP SHEETS: 115C
```

03-0191 105D 6043 13503 SOUTHER, J.G., M.B. LAMBERT 1972 Volcanic rocks of the northern Canadian Cordillera. 24th International Geological Congress, Montreal, Field Excursion Guidebook A-12. MAIN SUBJECT: Bedrock Geology OTHER SUBJECTS: Quaternary Geoscience OTHER MAP SHEETS: Nil 03-0192 115A 6136 14051 SOUTHER, J.G., C. STANCIU 1975 Operation Saint Elias, Yukon Territory: Tertiary volcanic rocks. Pages 63-70 In Report of activities, Part A: April to October, 1974. Geological Survey of Canada, Paper 75-1 (Pt. A). MAIN SUBJECT: Bedrock Geology OTHER SUBJECTS: Economic Minerals OTHER MAP SHEETS: 115B 115F 03-0193 116P 6940 14100 STEVENS, A.E., W.G. MILNE 1973 Seismic risk in the northern Yukon and adjacent areas. Div. of Seismology, Earth Physics Branch, Dept. of Energy, Mines and Resources. Environmental-Social Committee, Northern Pipelines, Task Force on Northern Oil Development, Report No. 73-7. MAIN SUBJECT: Bedrock Geology OTHER SUBJECTS: Nil OTHER MAP SHEETS: ALL 03-0194 105H 6215 12745 BLUSSON, S.L. 1965 Geology and tungsten deposits near the headwaters of Flat River, Yukon and S.W. District of Mackenzie, Canada. Ph.D. thesis, University of California at Berkeley. 193 pp. MAIN SUBJECT: Bedrock Geology OTHER SUBJECTS: Quaternary Geoscience OTHER MAP SHEETS: 095L 105T 03-0195 105K 6246 13335 STOCKWELL, J.E. 1970 Cobalt, nickel and manganese in pyrite from Faro #1, Vangorda, and Swim Lakes Deposits, Anvil Range, Yukon Territory. B.Sc. thesis, Dept. of Geology, University of British Columbia, Vancouver, B.C. MAIN SUBJECT: Bedrock Geology OTHER SUBJECTS: Economic Minerals OTHER MAP SHEETS: 105L

03-0196 115A 6046 13745 STURROCK, D.L. 1975 The Pyroxenite Creek ultramafic complex: an Alaska type ultramafic intrusion in the southwest Yukon. B.Sc. thesis, Dept. of Geological Sciences, University of British Columbia, Vancouver, B.C. MAIN SUBJECT: Bedrock Geology OTHER SUBJECTS: Nil OTHER MAP SHEETS: Nil 03-0197 105M 6407 13537 TEMPELMAN-KLUIT, D.J. Geology of the Haggart Creek, Dublin Gulch area, 1964 Mayo District, Yukon Territory. M.Sc. thesis, Dept. of Geological Sciences, University of British Columbia, Vancouver, B.C. MAIN SUBJECT: Bedrock Geology OTHER SUBJECTS: Quaternary Geoscience/Economic Minerals OTHER MAP SHEETS: 106D 115P 116A 03-0198 116B 6430 13830 TEMPELMAN-KLUIT, D. 1965 Tombstone River (116B/7) map-area. Pages 35-36 In Report of activities: Field, 1964. Geological Survey of Canada, Paper 65-1. MAIN SUBJECT: Bedrock Geology OTHER SUBJECTS: Nil OTHER MAP SHEETS: Nil 03-0199 105M 6940 14100 TEMPELMAN-KLUIT, D.J. 1966 The stratigraphy and structure of the "Keno Hill Quartzite" in Tombstone area, central Yukon. Ph.D. thesis, McGill University. 144 pp. MAIN SUBJECT: Bedrock Geology OTHER SUBJECTS: Nil OTHER MAP SHEETS. 105N 106D 106E 106F 106K 106L 1150 115P 116A 116B 116C 116F 116G 116H 116I 116J 116K 116N 1160 116P 117A 117B 117C 117D 03-0200 116B 6430 13800 TEMPELMAN-KLUIT, D. "Keno Hill Quartzite" in Tombstone River and Upper 1966 Klondike River areas. Pages 48-49 In Report of activities, May to October, 1965. Geological Survey of Canada, Paper 66-1. MAIN SUBJECT: Bedrock Geology OTHER SUBJECTS: Nil OTHER MAP SHEETS: Nil

03-0201 105K 6235 13245 TEMPELMAN-KLUIT, D.J. 1968 Geologic setting of the Faro, Vangorda and Swim base metal deposits, Yukon Territory (105K). Pages 43-52 In Report of activities, Part A: May to October, 1967. Geological Survey of Canada, Paper 68-1 (Pt. A). MAIN SUBJECT: Bedrock Geology OTHER SUBJECTS: Nil OTHER MAP SHEETS: Nil 03-0202 116B 6427 13840 TEMPELMAN-KLUIT, D.J. 1969 A re-examination of pseudoleucite from Spotted Fawn Creek, west-central Yukon. Canadian Journal of Earth Sciences 6(1):55-62. MAIN SUBJECT: Bedrock Geology OTHER SUBJECTS: Nil OTHER MAP SHEETS: Nil 03-0203 105K 6218 13324 TEMPELMAN-KLUIT, D.J. 1969 Anvil-Vangorda District, Yukon (105K). Pages 38-39 In Report of activities, Part A: April to October, 1968. Geological Survey of Canada, Paper 69-1 (Pt.A). MAIN SUBJECT: Bedrock Geology OTHER SUBJECTS: Nil OTHER MAP SHEETS: Nil 03-0204 106B 6449 13042 TEMPELMAN-KLUIT, D.J. 1969 Structural cross-section, Bonnet Plume Lake map-area, Yukon (106B). Pages 40-41 In Report of activities, Part A: April to October, 1968. Geological Survey of Canada, Paper 69-1 (Pt. A). MAIN SUBJECT: Bedrock Geology OTHER SUBJECTS: Nil OTHER MAP SHEETS: Nil 03-0205 105M 6430 13800 TEMPELMAN-KLUIT, D.J. 1970 Stratigraphy and structure of the "Keno Hill Quartzite" in Tombstone River - Upper Klondike River mapareas, Yukon Territory (116B/7, B/8). Geological Survey of Canada, Bulletin 180 (Including Map 1248A). MAIN SUBJECT: Bedrock Geology OTHER SUBJECTS: Nil OTHER MAP SHEETS: 106C 106D 106E 106F 106K 106L 1150 115P 116A 116B 116F 116G 116H 116I 116J 116K 116N 1160 116P 117A 117B 117C 117D

03-0206 105K 6222 12233 TEMPELMAN-KLUIT, D.J. 1970 The relationship between sulphide grain size and metamorphic grade of host rocks in some strata-bound pyritic ores. Canadian Journal of Earth Sciences 7(5):1339-1345. MAIN SUBJECT: Bedrock Geology OTHER SUBJECTS: Economic Minerals OTHER MAP SHEETS: Nil 03-0207 105K 6218 13327 TEMPELMAN-KLUIT, D.J. 1970 An occurrence of eclogite near Tintina Trench, Yukon. Pages 19-22 In Report of activities, Part B: November 1969 to March 1970. Geological Survey of Canada, Paper 70-1 (Pt. B). MAIN SUBJECT: Bedrock Geology OTHER SUBJECTS: Nil OTHER MAP SHEETS: Nil 03-0208 105A 6200 13200 TEMPELMAN-KLUIT, D.J., et al. 1973 Stratigraphy and structure of Pelly Mountains. Geological Survey of Canada, Open File 175, pp. 50-52. See also Geological Survey of Canada, Paper 74-1 (Pt. A), pp. 43-44. MAIN SUBJECT: Bedrock Geology OTHER SUBJECTS: Nil OTHER MAP SHEETS: 105F 105G 03-0209 105F 6200 13227 TEMPELMAN-KLUIT, D.J., et al. 1974 Stratigraphic and structural studies in the Pelly Mountains, Yukon. Geological Survey of Canada, Open File No. 237, pp. 3-6. (See also Geological Survey of Canada, Paper 75-1, Part A: 45-48). MAIN SUBJECT: Bedrock Geology OTHER SUBJECTS: Nil OTHER MAP SHEETS: 105G 03-0210 105E 6136 13500 TOZER, E.T. 1958 Stratigraphy of the Lewes River Group (Triassic), central Laberge area, Yukon Territory. Geological Survey of Canada, Bulletin 43. MAIN SUBJECT: Bedrock Geology OTHER SUBJECTS: Nil OTHER MAP SHEETS: Nil

03-0211 105K 6853 13845 TOZER, E.T. 1961 The sequence of marine Triassic faunas in Western Canada. Geological Survey of Canada, Paper 61-16. MAIN SUBJECT: Bedrock Geology OTHER SUBJECTS: Nil OTHER MAP SHEETS: 106C 117A 03-0212 105K 6222 13323 TUPPER, W.M., J. HESLOP n.d. Characteristics and genesis of polymetallic base metal deposits associated with volcanic piles. Carleton University, Ottawa. MAIN SUBJECT: Bedrock Geology OTHER SUBJECTS: Economic Minerals OTHER MAP SHEETS: Nil 03-0213 1150 6404 13925 TYRRELL, J.B. 1899 The geology of the Klondike region. Engineering and Mining Journal 67:116. Or In Scientific American Supp. Vol. 49:20101(1900). MAIN SUBJECT: Bedrock Geology OTHER SUBJECTS: Quaternary Geoscience/Economic Minerals. OTHER MAP SHEETS: 116B 03-0214 105D 6008 13440 TYRRELL, J.B., P.P.D. GRAHAM 1913 Yukonite, a new hydrous arsenate of iron and calcium from Tagish Lake, Yukon Territory, Canada, with a note on the associated symplesite. Proceedings and Transactions, Royal Society of Canada, 3rd Series, Vol. 4, pp. 13-18. MAIN SUBJECT: Bedrock Geology OTHER SUBJECTS: Nil OTHER MAP SHEETS: Nil 03-0215 105E 6131 13506 WESTERMANN, C.E.G. 1966 New occurrences of Monotis from Canada (Triassic Pelecypoda). Canadian Journal of Earth Sciences 3(7):975-986.MAIN SUBJECT: Bedrock Geology OTHER SUBJECTS: Nil OTHER MAP SHEETS: Nil

03-0216 115B 6100 13800 WHEELER, J.O. 1963 Geology, Kaskawulsh (Mount St. Elias, East Half) Yukon Territory. Geological Survey of Canada, Map 1134A. MAIN SUBJECT: Bedrock Geology OTHER SUBJECTS: Quaternary Geoscience OTHER MAP SHEETS: Nil 03-0217 095D 6002 12725 WILLIAMS, M.Y. 1944 Geological reconnaissance along the Alaska Highway from Fort Nelson, British Columbia, to Watson Lake, Yukon. Geological Survey of Canada, Paper 44-28 (Including Preliminary Map 44-28A). MAIN SUBJECT: Bedrock Geology OTHER SUBJECTS: Quaternary Geoscience OTHER MAP SHEETS: 105A 03-0218 117C 7000 13627 YORATH, C.J., et al. 1971 Seismic and sediment studies in the Beaufort Sea. Pages 242-243 In Report of activities, Part A: April to October, 1970. Geological Survey of Canada, Paper 71-1 (Pt. A). MAIN SUBJECT: Bedrock Geology OTHER SUBJECTS: Quaternary Geoscience OTHER MAP SHEETS: 117D 117E 117H 03-0219 117C 6953 13735 YORATH, C.J. 1973 Geology of Beaufort - Mackenzie Basins and eastern part of the northern Interior Plains. Pages 41-47 In Pitcher, M.G. (Ed.). Arctic Geology. American Association of Petroleum Geologists, Memoir 19. MAIN SUBJECT: Bedrock Geology OTHER SUBJECTS: Nil OTHER MAP SHEETS: Nil 03-0220 117A 6845 13612 YOUNG, F.G. 1972 Cretaceous stratigraphy between Blow and Fish Rivers, Yukon Territory. Pages 229-234 In Report of activities, Part A: April to October, 1971. Geological Survey of Canada, Paper 72-1 (Pt. A). MAIN SUBJECT: Bedrock Geology OTHER SUBJECTS: Nil OTHER MAP SHEETS: Nil

```
03-0221 117A 6900 13820
YOUNG, F.G.
1973 Jurassic and Cretaceous stratigraphy between Babbage
      and Blow Rivers, Yukon Territory. Pages 277-281 In
      Report of activities, Part A: April to October, 1972.
      Geological Survey of Canada, Paper 73-1 (Pt. A).
      MAIN SUBJECT: Bedrock Geology
      OTHER SUBJECTS: Nil
      OTHER MAP SHEETS: Nil
03-0222 1161 6750 13600
YOUNG, F.G.
1975 Stratigraphic and sedimentologic studies in north-
      eastern Eagle Plain, Yukon Territory. Pages 309-319
      In Report of activities, Part B. Geological Survey
      of Canada, Paper 75-1B.
      MAIN SUBJECT: Bedrock Geology
      OTHER SUBJECTS: Nil
      OTHER MAP SHEETS: 116J 1160 116P
03-0223 116F 6600 14000
BAMBER, E.W.
1964 Biostratigraphic studies of the Carboniferous and
      Permian rocks on the Northern Ogilvie Mountains.
      Page 18 In Summary of activities: Field, 1963.
      Geological Survey of Canada, Paper 64-1.
      MAIN SUBJECT: Bedrock Geology
      OTHER SUBJECTS: Nil
      OTHER MAP SHEETS: Nil
03-0224 095E 6200 12823
BLUSSON, S.L.
1968 Geology and tungsten deposits near the headwater of
      Flat River, Yukon Territory and southwestern Dis-
      trict of Mackenzie, Canada. Geological Survey of
      Canada, Paper 67-22 (Including Map 4-1967).
      MAIN SUBJECT: Bedrock Geology
      OTHER SUBJECTS: Quaternary Geoscience/Economic
                       Minerals
      OTHER MAP SHEETS: 105H
03-0225 115N 6357 14035
CHOLACH, M.S.
1969 A geochemical survey and the nature of lead-silver
      ores in the Sixty Mile River area, Yukon Territory.
      M.Sc. thesis, Dept. of Geology, University of Alber-
      ta, Edmonton. 85 pp.
      MAIN SUBJECT: Bedrock Geology
      OTHER SUBJECTS: Economic Minerals
      OTHER MAP SHEETS: 116C
```

03-0226 1150 6402 13906 GLEESON, C.F. 1970 Heavy mineral studies in the Klondike area, Yukon Territory. Geological Survey of Canada, Bulletin 173. MAIN SUBJECT: Bedrock Geology OTHER SUBJECTS: Quaternary Geoscience/Economic Minerals OTHER MAP SHEETS: 116B 03-0227 105D 6219 13622 FREBOLD, H. 1963 Lower and middle Jurassic faunas of northwestern British Columbia and southern Yukon. Pages 6-7 In Summary of activities: Office and Laboratory, 1962. Geological Survey of Canada, Paper 63-2. MAIN SUBJECT: Bedrock Geology OTHER SUBJECTS: Nil OTHER MAP SHEETS: 115I 03-0228 105D 6219 13622 FREBOLD, H. 1964 Lower Jurassic and Bajocian ammonoid faunas of northwestern British Columbia and southern Yukon. Geological Survey of Canada, Bulletin 116. MAIN SUBJECT: Bedrock Geology OTHER SUBJECTS: Nil OTHER MAP SHEETS: 1151 03-0229 1050 6318 13015 FRITZ, W.H. 1973 Medial Lower Cambrian trilobites from the Mackenzie Mountains. Geological Survey of Canada, Paper 73-24. MAIN SUBJECT: Bedrock Geology OTHER SUBJECTS: Nil OTHER MAP SHEETS: Nil 03-0230 115J 6300 13800 GODWIN, C.I. 1975 Alternative interpretations for the Casino Complex and Klotassin Batholith in the Yukon Crystalline Terrane. Canadian Journal of Earth Sciences 12(11): 1910-1916. MAIN SUBJECT: Bedrock Geology OTHER SUBJECTS: Nil OTHER MAP SHEETS: Nil

.

03-0231 115J 6247 13845 GODWIN, C.I. 1975 Geology of Casino porphyry copper-molybdenum deposit, Dawson Range, Y.T. PH.D. thesis, University of British Columbia, Vancouver. 245 pp. MAIN SUBJECT: Bedrock Geology OTHER SUBJECTS: Economic Minerals OTHER MAP SHEETS: Nil 03-0232 115G 6300 13800 GODWIN, C.I. 1975 Imbricate subduction zones and their relationship with Upper Cretaceous to Tertiary porphyry deposits in the Canadian Cordillera. Canadian Journal of Earth Sciences 12(8):1362-1378. MAIN SUBJECT: Bedrock Geology OTHER SUBJECTS: Economic Minerals OTHER MAP SHEETS: 115J 03-0233 105B 6131 13215 KAWASE, Y. 1956 Lower Cambrian Archaeocyatha from the Yukon Territory. M.A. thesis, Dept. of Geology and Geography, University of British Columbia, Vancouver, B.C. MAIN SUBJECT: Bedrock Geology OTHER SUBJECTS: Nil OTHER MAP SHEETS: 105F 03-0234 106E 6743 13628 JOHNSON, C.E. 1963 Permian Spiriferella from the Y.T. M.Sc. thesis, University of Alberta, Edmonton. 68 pp. MAIN SUBJECT: Bedrock Geology OTHER SUBJECTS: Nil OTHER MAP SHEETS: 116F 116G 116H 116J 116K 116P 03-0235 095D 6522 14016 STELCK, C.R., A.S. HEDINGER 1975 Archaeocyathids and the Lower Cambrian Continental Shelf of the Canadian Cordillera. Canadian Journal of Earth Sciences 12(12):2014-2020. MAIN SUBJECT: Bedrock Geology OTHER SUBJECTS: Nil OTHER MAP SHEETS: 095E 105A 105B 105F 105G 105H 105K 1050 106B 106C 106E 106L 116F 116G

03-0236 095B 7000 14100 ZEIGLER, P.A. 1969 The development of sedimentary basins in western and arctic Canada. Alberta Society of Petroleum Geologists, Calgary, Alta. MAIN SUBJECT: Bedrock Geology OTHER SUBJECTS: Nil OTHER MAP SHEETS: 095C 095D 095E 105A 105F 105G 105H 105I 105J 105K 105M 105N 1050 105P 106B 106C 106D 106E 106F 106K 106L 115I 115J 115K 115N 1150 115P 116A 116B 116C 116F 116G 116H 116I 116J 116K 116N 1160 116P 03-0237 117A 6846 13727 PALEO SERVICES LTD. 1975 Paleontological reports with biostratigraphic zonation on seven wells drilled in Arctic Canada -- biostratigraphic zonation; I.O.E. Blow River YT E-47 well, Yukon Territory. Geological Survey of Canada, Open File 297. 36 pp., 1 chart, and 1 biostratigraphic log. MAIN SUBJECT: Bedrock Geology OTHER SUBJECTS: Nil OTHER MAP SHEETS: Nil 03-0238 106L 6923 14100 BELL, J.S. 1973 Late Paleozoic orogeny in the northern Yukon. Pages Pro-23-38 In Aitken, J.D., and D.J. Glass (Eds.). ceedings of the symposium on the geology of the Canadian Arctic. Geol. Assoc. Can., and Can. Soc. Pet. Geol. MAIN SUBJECT: Bedrock Geology OTHER SUBJECTS: Nil OTHER MAP SHEETS: 1161 116J 116K 116N 1160 116P 117A 117B 117C 117D 03-0239 105M 6400 13430 BOYLE, R.W., et al. 1970 Sulfur isotope investigations of the lead-zinc-silvercadmium deposits of the Keno Hill - Galena Hill area, Yukon, Canada. Economic Geology 65(1):1-10. MAIN SUBJECT: Bedrock Geology OTHER SUBJECTS: Economic Minerals OTHER MAP SHEETS: Nil 03-0240 116C 6725 14054 CAIRNES, D.L.D. 1914 Geological section along the Yukon-Alaska boundary line between Yukon and Porcupine Rivers. Geological Society of America Bulletin 25:179-204. MAIN SUBJECT: Bedrock Geology OTHER SUBJECTS: Nil OTHER MAP SHEETS: 116F 116K 116N

03-0241 116F 6553 13610 GORVEATT, A.C. 1967 Permo-Pennsylvanian spiriferids from the Yukon Territory. M.Sc. thesis, Dept. of Geology, University of Calgary. 93 pp. MAIN SUBJECT: Bedrock Geology OTHER SUBJECTS: Nil OTHER MAP SHEETS: 116G 116H 03-0242 106E 6558 13413 BERDAN, J.M., M.J. COPELAND 1973 Ostracodes from Lower Devonian formations in Alaska and Yukon Territory. U.S. Geological Survey, Professional Paper 825. MAIN SUBJECT: Bedrock Geology OTHER SUBJECTS: Nil OTHER MAP SHEETS: 116C 116H 03-0243 116P 6743 13610 GREGORY, J. 1972 The structure and geologic history of the Summit Lake anticline, North Richardson Mountains, Yukon and N.W.T. B.Sc. thesis, Carleton University. 37 pp. MAIN SUBJECT: Bedrock Geology OTHER SUBJECTS: Nil OTHER MAP SHEETS: Nil 03-0244 106K 6700 13200 HORNAL, R.W., et al. 1970 Preliminary results of gravity surveys over the Mackenzie Basin and Beaufort Sea. Canada, Dept. of Energy, Mines and Resources, Earth Physics Branch, Gravity Map Series. 12 pp. and Map 118. MAIN SUBJECT: Bedrock Geology OTHER SUBJECTS: Nil OTHER MAP SHEETS: 106L 03-0245 116J 6940 14100 JUDGE, A. 1973 Geothermal measurements in northern Canada. Pages 301-311 In Aitken, J.D., and D.J. Glass (Eds.). Proceedings of the symposium on the geology of the Canadian Arctic. Geol. Assoc. Can., and Can. Soc. Pet. Geol. MAIN SUBJECT: Bedrock Geology OTHER SUBJECTS: Nil OTHER MAP SHEETS: ALL

03-0246 116F 6511 14044 LAUDON, L.R. 1966 Middle and Late Paleozoic stratigraphy, Alaska -Yukon border area between Yukon and Porcupine Rivers. Bull. Amer. Assoc. Pet. Geol. 50(9):1868-1889 MAIN SUBJECT: Bedrock Geology OTHER SUBJECTS: Nil OTHER MAP SHEETS: Nil 03-0247 106E 6642 13545 LENZ, A.C. 1956 Ordovician and Silurian graptolite faunas of the southern Richardson Mountains and adjacent areas, Y.T. M.Sc. thesis, University of Alberta, Edmonton. 118 pp. MAIN SUBJECT: Bedrock Geology OTHER SUBJECTS: Nil OTHER MAP SHEETS: 106L 116H 116I 03-0248 1151 6434 14100 McCONNELL, R.G. 1902 Note on the so-called basal granite of Yukon valley. American Geologist 30:55-62 (July No.). MAIN SUBJECT: Bedrock Geology OTHER SUBJECTS: Nil OTHER MAP SHEETS: 115J 115N 115O 115P 116B 116C 03-0249 116N 6940 14100 YOUNG, F.G. 1974 Cretaceous stratigraphic displacements across Blow Fault Zone, northern Yukon Territory. Pages 291-296 In Report of activities, Part B: November 1973 to March 1974. Geological Survey of Canada, Paper 74-1 (Pt. B). MAIN SUBJECT: Bedrock Geology OTHER SUBJECTS: Nil OTHER MAP SHEETS: 1160 116P 117A 117D 03-0250 117A 6940 14100 YOUNG, F.G. 1975 Upper Cretaceous stratigraphy, Yukon Coastal Plain and northwestern Mackenzie Delta. Geological Survey of Canada, Bulletin 249. 83 pp. MAIN SUBJECT: Bedrock Geology OTHER SUBJECTS: Nil OTHER MAP SHEETS: 117B 117C 117D

03-0251 1151 6708 13747 WHITEAVES, J.F. 1889 On some Cretaceous fossils from British Columbia, the North West Territory and Manitoba. Geological Survey of Canada, Contributions to Canadian Paleontology 1 (Pt. 2):151-196. MAIN SUBJECT: Bedrock Geology OTHER SUBJECTS: Nil OTHER MAP SHEETS: 116P 03-0252 117A 6806 13818 HOPKINS, W.S. JR., D.K. NORRIS 1974 An occurrence of Paleogene sediments in the Old Crow structural depression, northern Yukon Territory. Geological Survey of Canada, Paper 74-1 (Pt. A), pp. 315-316. MAIN SUBJECT: Bedrock Geology OTHER SUBJECTS: Nil OTHER MAP SHEETS: Nil 03-0253 106E 6630 13400 MACQUEEN, R.W. 1974 Lower and Middle Paleozoic studies, northern Yukon Territory (106E, F, L). Geological Survey of Canada, Paper 74-1 (Pt. A), pp. 323-326. MAIN SUBJECT: Bedrock Geology OTHER SUBJECTS: Nil OTHER MAP SHEETS: 106F 106L 03-0254 106E 6518 13540 PEDDER, A.E.H. 1971 An Upper Silurian (Pridolian) coral faunule from northwestern Yukon Territory. Pages 13-21 In Contributions to Canadian Paleontology. Geological Survey of Canada, Bulletin 197. MAIN SUBJECT: Bedrock Geology OTHER SUBJECTS: Nil OTHER MAP SHEETS: Nil 03-0255 106E 6534 13529 PEDDER, A.E.H. 1971 Dohmophyllum and a new related genus of corals from the Middle Devonian of northwestern Canada. Pages 37-77 In Contributions to Canadian Paleontology. Geological Survey of Canada, Bulletin 197. MAIN SUBJECT: Bedrock Geology OTHER SUBJECTS: Nil OTHER MAP SHEETS: 116H

03-0256 116H 6534 13655 NASSICHUK, W.W. 1971 An Upper Pennsylvanian ammonoid from the Ogilvie Mountains, Yukon Territory. Pages 79-87 In Contributions to Canadian Paleontology. Geological Survey of Canada, Bulletin 197. MAIN SUBJECT: Bedrock Geology OTHER SUBJECTS: Nil OTHER MAP SHEETS: Nil 03-0257 095D 6655 13554 LENZ, A.C., D.E. JACKSON 1971 Latest Silurian (Pridolian) and early Devonian Monograptus of northwestern Canada. Pages 1-26 In Pedder, A.E.H., et al. (Eds.). Contributions to Canadian Paleontology. Geological Survey of Canada, Bulletin 192. MAIN SUBJECT: Bedrock Geology OTHER SUBJECTS: Nil OTHER MAP SHEETS: 105I 106D 106E 106L 116H 116I 03-0258 116A 6342 13727 ORMITSON, A.R. 1971 Lower Devonian trilobites from the Michelle Formation, Yukon Territory. Pages 27-43 In Pedder, A.E.H., et al. (Eds.). Contributions to Canadian Paleontology. Geological Survey of Canada, Bulletin 192. MAIN SUBJECT: Bedrock Geology OTHER SUBJECTS: Nil OTHER MAP SHEETS: 116G 116H 03-0259 106E 6551 13422 CORGAN, J.X. 1963 Lower Devonian (Onesquethawan) marine faunules of Yukon and Northwest Territories, Canada. American Association of Petroleum Geologists, Bulletin 47(1): 150-157. MAIN SUBJECT: Bedrock Geology OTHER SUBJECTS: Nil OTHER MAP SHEETS: 116H 03-0260 1160 6845 13745 LENZ, A.C., D.G. PERRY 1972 The Neruokpuk Formation of the Barn Mountains and Driftwood Hills, Northern Yukon, its age and graptolite fauna. Canadian Journal of Earth Sciences 9(9):1129-1138.MAIN SUBJECT: Bedrock Geology OTHER SUBJECTS: Nil OTHER MAP SHEETS: 116P 117A

```
03-0261 106E 6559 13453
ROUSE, G.E., S.K. SRIVASTAVA
1972 Palynological zonation of Cretaceous and early Ter-
      tiary rocks of Bonnet Plume Formation, northeastern
      Yukon. Canadian Journal of Earth Sciences 9(9):1163-
      1179.
     MAIN SUBJECT: Bedrock Geology
      OTHER SUBJECTS: Nil
      OTHER MAP SHEETS: Nil
03-0262 105M 6355 13518
BOYLE, R.W.
1963 Keno Hill - Galena Hill area, Yukon. Geological Sur-
      vey of Canada, Paper 63-23, pp. 42-44. Reprinted
      from: Noakes, L.C. (Ed.). Liaison symposium on
      regional geochemistry in the British Commonwealth,
      1962.
      MAIN SUBJECT: Bedrock Geology
      OTHER SUBJECTS: Nil
      OTHER MAP SHEETS: Nil
03-0263 105K 6223 13447
COCKFIELD, W.E.
1929 Little Salmon area, Yukon. Geological Survey of Can-
      ada, Summary Report for 1928 (Pt. A), pp. 1-10 (Includ
      ing Map 227A).
      MAIN SUBJECT: Bedrock Geology
      OTHER SUBJECTS: Economic Minerals
      OTHER MAP SHEETS: 105L
03-0264 115A 6138 ·13725
COCKFIELD, W.E.
1927 Aishihik Lake District, Yukon. Geological Survey of
      Canada, Summary Report for 1926 (Pt. A), pp. 1-13
      (Including Map 192A).
      MAIN SUBJECT: Bedrock Geology
      OTHER SUBJECTS: Nil
      OTHER MAP SHEETS: 115H
03-0265 115J 6248 13845
MULLIGAN, R.
1973 Geology of lithophile elements. Geological Survey
      of Canada, Paper 73-1 (Pt. A), pp. 127-128.
      MAIN SUBJECT: Bedrock Geology
      OTHER SUBJECTS: Nil
      OTHER MAP SHEETS: Nil
```

03-0266 115F 6147 14047 SINCLAIR, A.J., et al. Mineralography and petrography of the native copper n.d. basalt association, White River, Yukon. Abstract, Dept. of Geol. Sci., University of British Columbia, Vancouver, B.C. (Based on two MS reports by Bentzen and McLeod respectively). MAIN SUBJECT: Bedrock Geology OTHER SUBJECTS: Economic Minerals OTHER MAP SHEETS: Nil 03-0267 106E 6525 13445 MACQUEEN, R.W. 1975 Lower and Middle Paleozoic sediments, northern Yukon Territory. Pages 291-302 In Report of activities (Part C). Geological Survey of Canada, Paper 75-1 (Pt. C). MAIN SUBJECT: Bedrock Geology OTHER SUBJECTS: Nil OTHER MAP SHEETS: Nil 03-0268 116C 6433 14027 HOPKINS, W.S., et al. 1975 Some coal-bearing Eocene sediments and comments on their combined microflora, Cliff Ck., Yukon Territory. Pages 37-39 In Report of activities: Part C. Geological Survey of Canada, Paper 75-1 (Part C). MAIN SUBJECT: Bedrock Geology OTHER SUBJECTS: Nil OTHER MAP SHEETS: Nil 03-0269 115A 6200 14030 READ, P.B. 1976 Operation Saint Elias, Yukon Territory: Pre-Cenozoic volcanic assemblages in the Kluane Ranges. Pages 187-193 In Report of activities, Part A. Geological Survey of Canada, Paper 76-1A. MAIN SUBJECT: Bedrock Geology OTHER SUBJECTS: Nil OTHER MAP SHEETS: 115B 115F 115G 03-0270 106D 6446 13514 JOHNSON, J.G., M.A. MURPHY 1969 Age and position of Lower Devonian graptolite zones relative to the Appalachians Standards Succession. Geological Society of America, Bulletin 80(7):1275-1282. MAIN SUBJECT: Bedrock Geology OTHER SUBJECTS: Nil OTHER MAP SHEETS: Nil

03-0271 105K 6222 13328 RIMSAITE, J.Y.H. 1973 Mica group minerals and related silicates in Canadian mineral deposits. Geological Survey of Canada, Paper 73-1 (Pt. A), pp. 131-134. MAIN SUBJECT: Bedrock Geology OTHER SUBJECTS: Nil OTHER MAP SHEETS: Nil 03-0272 116H 6730 13600 MOORHOUSE, M.D. 1966 Eagle Plain Basin of Yukon Territory. Amer. Assoc. Pet. Geol. Bull. 50:628. MAIN SUBJECT: Bedrock Geology OTHER SUBJECTS: Nil OTHER MAP SHEETS: 116I 116J 116P 03-0273 115J 6415 13800 MacINTYRE, D.G. 1971 Geology, aeromagnetics and magnetic susceptibility of igneous and metamorphic rocks of the Klondike Plateau and Dawson Range areas, Yukon Territory. B.Sc. thesis, Dept. of Geological Sciences, University of British Columbia, Vancouver, B.C. MAIN SUBJECT: Bedrock Geology OTHER SUBJECTS: Economic Minerals OTHER MAP SHEETS: 115K 115N 1150 116B 116C 03-0274 116P 6840 13920 GABRIELSE, H. 1957 Geological reconnaissance in the northern Richardson Mountains, Yukon and Northwest Territories. Geological Survey of Canada, Paper 56-6 (Including Map 12-1956). MAIN SUBJECT: Bedrock Geology OTHER SUBJECTS: Quaternary Geoscience OTHER MAP SHEETS: 117A 03-0275 0958 6100 12200 HAGE, C.O. Geological reconnaissance along Lower Liard River, 1945 British Columbia, Yukon and Northwest Territories. Geological Survey of Canada, Paper 45-22 (Includes Preliminary Map 45-22A). MAIN SUBJECT: Bedrock Geology OTHER SUBJECTS: Quaternary Geoscience OTHER MAP SHEETS: 095C

03-0276 105D 6770 13642 LEBLANC, G., H.S. HASEGAWA 1974 Earthquake data and design ground motions for the Yukon Territory and the Mackenzie Valley. Div. of Seismology, Earth Physics Branch, Dept. of Energy, Mines and Resources. Environmental-Social Committee, Northern Pipelines, Task Force on Northern Oil Development, Report No. 74-15, Ottawa. MAIN SUBJECT: Bedrock Geology OTHER SUBJECTS: Nil OTHER MAP SHEETS: 105M 106E 106K 106L 116B 116I 116J 116P 03-0277 105M 6355 13523 BOYLE, R.W. 1961 Native zinc at Keno Hill. Canadian Mineralogist 6(5):692-694.MAIN SUBJECT: Bedrock Geology OTHER SUBJECTS: Nil OTHER MAP SHEETS: Nil 03-0278 105M 6400 13430 BOYLE, R.W., J.L. JAMBOR 1963 The geochemistry and geothermometry of sphalerite in the lead-zinc-silver lodes of the Keno Hill - Galena Hill area, Yukon. Canadian Mineralogist 7(3):479-496. MAIN SUBJECT: Bedrock Geology OTHER SUBJECTS: Economic Minerals OTHER MAP SHEETS: Nil 03-0279 095C 6524 13325 BROAD, D.S., A.C. LENZ 1972 A new Upper Silurian species of Vernonaspis (Heterostraci) from Yukon Territory, Canada. Journal of Paleontology 46(3):415-420. MAIN SUBJECT: Bedrock Geology OTHER SUBJECTS: Nil OTHER MAP SHEETS: 106F 03-0280 106E 6551 13415 FAHRAEUS, L.E. 1971 Lower Devonian conodonts from the Michelle and Prongs Creek Formations, Yukon Territory. Journal of Paleontology 45(4):665-683. MAIN SUBJECT: Bedrock Geology OTHER SUBJECTS: Nil OTHER MAP SHEETS: 116H

```
03-0281 1051 6346 12956
FLETCHER, K.W., P.J. DOYLE
1971 Regional geochemistry of the Hess Mountains and east-
      ern Yukon plateau. Canadian Mining and Metallurgical
      Bulletin 64(714):61-67.
      MAIN SUBJECT: Bedrock Geology
      OTHER SUBJECTS: Meteorology/Quaternary Geoscience/
                      Pedology/Economic Minerals
      OTHER MAP SHEETS: 105J 105K 105L 105M 105N 105O 105P
03-0282 1050 6322 12934
FLETCHER, K., P. DOYLE
1974 Factors influencing trace-element distribution in
      the eastern Yukon. Canadian Mining and Metallurgical
      Bulletin 67(741):61-65.
     MAIN SUBJECT: Bedrock Geology
      OTHER SUBJECTS: Hydrology/Quaternary Geoscience/
                      Pedology/Economic Minerals
      OTHER MAP SHEETS: 105P
03-0283 1166 6536 13624
HOUSE, M.R., A.E.H. PEDDER
1963 Devonian goniatites and stratigraphical correlations
      in western Canada. Paleontology 6(3):491-539.
      MAIN SUBJECT: Bedrock Geology
      OTHER SUBJECTS: Nil
      OTHER MAP SHEETS: 116H
03-0284 106D 6655 13554
JACKSON, D.E., A.C. LENZ
1963 A new species of Monograptus from the Road River
      Formation, Yukon. Paleontology 6(4):751-753.
      MAIN SUBJECT: Bedrock Geology
      OTHER SUBJECTS: Nil
      OTHER MAP SHEETS: 106E 106L
03-0285 1161 6648 13607
JACKSON, D.E.
1967 Psigraptus, a new graptolite genus from the Tremado-
      cian of Yukon, Canada. Geological Magazine 104(4):
      317-321.
      MAIN SUBJECT: Bedrock Geology
      OTHER SUBJECTS: Nil
      OTHER MAP SHEETS: Nil
```

03-0286 105M 6400 13430 JAMBOR, J.L., R.W. BOYLE 1962 Gunningite, a new zinc sulphate from the Keno Hill -Galena Hill area, Yukon. Canadian Mineralogist 7(2):209-218. MAIN SUBJECT: Bedrock Geology OTHER SUBJECTS: Nil OTHER MAP SHEETS: Nil 03-0287 105B 6131 13215 KAWASE, Y., V.J. OKULITCH 1957 Archaeocyatha from the Lower Cambrian of the Yukon Territory. Journal of Paleontology 31(5):913-930. MAIN SUBJECT: Bedrock Geology OTHER SUBJECTS: Nil OTHER MAP SHEETS: 105F 03-0288 106F 6521 13330 LENZ, A.C., M. CHURKIN, JR. 1966 Upper Ordovician trilobites from northern Yukon. Paleontology 9(1):39-47. MAIN SUBJECT: Bedrock Geology OTHER SUBJECTS: Nil OTHER MAP SHEETS: Nil 03-0289 106D 6446 13513 LENZ, A.C. 1967 Thliborhynchia, a new Lower Devonian rhynchonellid from Royal Creek, Yukon, Canada. Journal of Paleontology 41(5):1188-1192. MAIN SUBJECT: Bedrock Geology OTHER SUBJECTS: Nil OTHER MAP SHEETS: Nil 03-0290 106D 6447 13514 LENZ, A.C. 1968 Two new Lower Devonian atrypid brachiopods from Royal Creek, Yukon Territory. Journal of Paleontology 42(1):180-185.MAIN SUBJECT: Bedrock Geology OTHER SUBJECTS: Nil OTHER MAP SHEETS: Nil

```
03-0291 106E 6519 13534
LENZ, A.C.
1970 Late Silurian brachiopods of Prongs Creek, northern
      Yukon. Journal of Paleontology 44(3):480-500.
      MAIN SUBJECT: Bedrock Geology
      OTHER SUBJECTS: Nil
      OTHER MAP SHEETS: Nil
03-0292 106D 6447 13514
LENZ, A.C.
1972 Plicocyrtin and Plicoplasia (Brachiopoda) from the
      Lower Devonian of the northern Canadian Cordillera.
      Journal of Paleontology 46(1):99-103.
      MAIN SUBJECT: Bedrock Geology
      OTHER SUBJECTS: Nil
      OTHER MAP SHEETS: 106E
03-0293 106D 6447 13514
BONCOT, A.J., et al.
1967 Lower and Middle Devonian provinces based on Brachio-
      poda. Pages 1239-1254 In International Symposium on
      the Devonian system, Vol. 2. Alberta Society of
      Petroleum Geologists, Calgary, Alta.
      MAIN SUBJECT: Bedrock Geology
      OTHER SUBJECTS: Nil
      OTHER MAP SHEETS: Nil
03-0294 105J 6254 13013
MONTGOMERY, J.H., et al.
1972 Pellyite: a new barium silicate mineral from the
      Yukon Territory. Canadian Mineralogist 11:444-447.
      MAIN SUBJECT: Bedrock Geology
      OTHER SUBJECTS: Nil
      OTHER MAP SHEETS: Nil
03-0295 105I 6300 12955
MONTGOMERY, J.H.
1960 A study of barium minerals from the Yukon Territory.
      M.Sc. thesis, Dept. of Geology, University of British
      Columbia, Vancouver, B.C.
      MAIN SUBJECT: Bedrock Geology
      OTHER SUBJECTS: Economic Minerals
      OTHER MAP SHEETS: 105J
```

```
03-0296 116F 6525 14040
ROSS, C.A.
1972 Paleobiological analysis of Fusulinacean (Foramini-
      fera) shell morphology. Journal of Paleontology
      46(5):719-728.
     MAIN SUBJECT: Bedrock Geology
     OTHER SUBJECTS: Nil
     OTHER MAP SHEETS: Nil
03-0297 106E 6524 13308
ZIEGLER, P.A.
1960 Frühpalazoische Tillite im ostlichen Yukon - Terri-
     torium, Kanada. (Early Paleozoic tillites in east-
     ern Yukon Territory). Ecologae Geologicae Helvetia
     52(2):735-741. Special issue, Festschrift Professor
     Dr. Rudolf Staub publ., Jan. 20, 1960.
     MAIN SUBJECT: Bedrock Geology
     OTHER SUBJECTS: Nil
     OTHER MAP SHEETS: 106F
03-0298 1050 6500 13226
BLUSSON, S.L.
1974 Operation Stewart (northern Selwyn Basin): Mount
     Eduni (106A), Bonnet Plume Lake (106B), Nadaleen
     River (106C), Lansing (105N) and Niddery Lake (105-0).
     Geological Survey of Canada, Open File 205.
     MAIN SUBJECT: Bedrock Geology
     OTHER SUBJECTS: Nil
     OTHER MAP SHEETS: 105N 106A 106B 106C
03-0299 105P 6400 12800
BLUSSON, S.L.
1971 Sekwi Mountain map-area (105P, Y.T. and District
     of Mackenzie. Geological Survey of Canada, Open
      File 130.
     MAIN SUBJECT: Bedrock Geology
     OTHER SUBJECTS: Nil
     OTHER MAP SHEETS: Nil
03-0300 105H 6200 12800
BLUSSON, S.L.
1966 Frances Lake map-area. Geological Survey of Canada,
     Preliminary Map 6-1966.
     MAIN SUBJECT: Bedrock Geology
     OTHER SUBJECTS: Nil
     OTHER MAP SHEETS: Nil
```

03-0301 105P 6400 12800 BLUSSON, S.L. 1971 Sekwi Mountain map-area, Yukon Territory and District of Mackenzie. Geological Survey of Canada, Paper 71-22 (Including Map 1333A). MAIN SUBJECT: Bedrock Geology OTHER SUBJECTS: Nil OTHER MAP SHEETS: Nil 03-0302 1150 6400 13800 BOSTOCK, H.S. 1942 Ogilvie, Yukon Territory. Geological Survey of Canada, Map 711A. MAIN SUBJECT: Bedrock Geology OTHER SUBJECTS: Nil OTHER MAP SHEETS: Nil 03-0303 115P 6400 13600 BOSTOCK, H.S. 1948 Preliminary map, McQuesten, Yukon Territory (Map and descriptive notes). Geological Survey of Canada, Paper 48-25 (Including Preliminary Map 48-25A). MAIN SUBJECT: Bedrock Geology OTHER SUBJECTS: Quaternary Geoscience/Economic Minerals OTHER MAP SHEETS: Nil 03-0304 115P 6400 13600 BOSTOCK, H.S. 1964 Geology, McQuesten, Yukon Territory. Geological Survey of Canada, Map 1143A. MAIN SUBJECT: Bedrock Geology OTHER SUBJECTS: Quaternary Geoscience OTHER MAP SHEETS: Nil 03-0305 1151 6300 13600 BOSTOCK, H.S. 1936 Carmacks District, Yukon. Geological Survey of Canada, Memoir 189 (Including Map 340A). MAIN SUBJECT: Bedrock Geology OTHER SUBJECTS: Quaternary Geoscience/Economic Minerals OTHER MAP SHEETS: Nil

03-0306 105E 6200 13400 BOSTOCK, H.S., E.J. LEES 1938 Laberge map-area, Yukon. Geological Survey of Canada, Memoir 217 (Includes Map 372A). MAIN SUBJECT: Bedrock Geology OTHER SUBJECTS: Quaternary Geoscience/Economic Minerals OTHER MAP SHEETS: Nil 03-0307 105M 6400 13400 BOSTOCK, H.S. 1947 Mayo, Yukon Territory. Geological Survey of Canada, Map 890A. MAIN SUBJECT: Bedrock Geology OTHER SUBJECTS: Quaternary Geoscience/Economic Minerals OTHER MAP SHEETS: Nil 03-0308 105L 6300 13400 CAMPBELL, R.B. Geology of the Glenlyon map-area. Geological Survey 1967 of Canada, Memoir 352 (Includes Maps 1221-A and 1222-A). MAIN SUBJECT: Bedrock Geology OTHER SUBJECTS: Quaternary Geoscience/Economic Minerals OTHER MAP SHEETS: 1151 03-0309 105L 6300 13400 CAMPBELL, R.B., J.O. WHEELER 1960 Geology, Glenlyon, Yukon Territory. Geological Survey of Canada, Preliminary Map 25-1960. MAIN SUBJECT: Bedrock Geology OTHER SUBJECTS: Nil OTHER MAP SHEETS: Nil 03-0310 105D 6100 13400 COCKFIELD, W.E., A.H. BELL 1926 Whitehorse District, Yukon. Geological Survey of Canada, Memoir 150 (Including Map 2071). MAIN SUBJECT: Bedrock Geology OTHER SUBJECTS: Quaternary Geoscience/Forestry/ Economic Minerals OTHER MAP SHEETS: Nil

03-0311 105D 6100 13400 COCKFIELD, W.E., A.H. BELL 1944 Whitehorse District, Yukon. Geological Survey of Canada, Paper 44-14 (Includes Map 2071). MAIN SUBJECT: Bedrock Geology OTHER SUBJECTS: Economic Minerals OTHER MAP SHEETS: Nil 03-0312 095B 6100 12200 DOUGLAS, R.J.W., D.K. NORRIS 1959 Fort Liard and LaBiche map-areas, Northwest Territories and Yukon - 95B and 95C. Geological Survey of Canada, Paper 59-6 (Includes Maps 32-1959, 31-1959). MAIN SUBJECT: Bedrock Geology OTHER SUBJECTS: Quaternary Geoscience OTHER MAP SHEETS: 095C 03-0313 095E 6400 12600 GABRIELSE, H., et al. 1973 Geology of the Flat River, Glacier Lake and Wrigley Lake map-areas (95 E, L, M), District of Mackenzie and Yukon Territory. Geological Survey of Canada, Memoir 366 (Includes Maps 1313A, 1314A, 1315A). MAIN SUBJECT: Bedrock Geology OTHER SUBJECTS: Quaternary Geoscience/Economic Minerals/Oil and Gas OTHER MAP SHEETS: Nil 03-0314 105A 6100 12800 GABRIELSE, H. 1967 Geology, Watson Lake, Yukon Territory. Geological Survey of Canada, Preliminary Map 19-1966. MAIN SUBJECT: Bedrock Geology OTHER SUBJECTS: Quaternary Geoscience OTHER MAP SHEETS: Nil 03-0315 095E 6400 12600 GABRIELSE, H., et al. 1965 Flat River, Glacier Lake, and Wrigley Lake, District of Mackenzie and Yukon Territory. Geological Survey of Canada, Paper 64-52 (Includes Map 35-1964, 36-1964, 37-1964). MAIN SUBJECT: Bedrock Geology OTHER SUBJECTS: Quaternary Geoscience OTHER MAP SHEETS: 095L 095M

03-0316 0950 6100 12600 GABRIELSE, H., S.L. BLUSSON 1969 Geology of the Coal River map-area, Yukon Territory and District of Mackenzie (95D). Geological Survey of Canada, Paper 68-38 (Includes Preliminary Map 11-1968). MAIN SUBJECT: Bedrock Geology OTHER SUBJECTS: Nil OTHER MAP SHEETS: Nil 03-0317 106D 6500 13400 GREEN, L.H. 1972 Geology of Nash Creek, Larsen Creek and Dawson mapareas, Yukon. Geological Survey of Canada, Memoir 364 (Includes Maps 1282A, 1283A, 1284A). MAIN SUBJECT: Bedrock Geology OTHER SUBJECTS: Quaternary Geoscience/Economic Minerals OTHER MAP SHEETS: 116A 116B 116C 03-0318 106D 6500 13400 GREEN, L.H., J.A. RODDICK 1962 Dawson, Larsen Creek, and Nash Creek map-areas, Yukon Territory - 116B and 116C (E_2) , 116A and 106D (Report and maps 13-1962, 14-1962, and 15-1962). Geological Survey of Canada, Paper 62-7. MAIN SUBJECT: Bedrock Geology OTHER SUBJECTS: Quaternary Geoscience/Economic Minerals OTHER MAP SHEETS: 116A 116B 116C 03-0319 105H 6300 12800 GREEN, L.H., J.A. RODDICK 1961 Geology, Nahanni, Yukon and Mackenzie. Geological Survey of Canada, Preliminary Map 14-1961. MAIN SUBJECT: Bedrock Geology OTHER SUBJECTS: Nil OTHER MAP SHEETS: 1051 03-0320 105I 6300 12800 GREEN, L.H., et al. 1968 Geology, Nahanni, District of Mackenzie and Yukon Territory. Geological Survey of Canada, Preliminary Map 8-1967. MAIN SUBJECT: Bedrock Geology OTHER SUBJECTS: Quaternary Geoscience OTHER MAP SHEETS: Nil

```
03-0321 095B 6100 12200
HARKER, P.
1963 Carboniferous and Permian rocks, southwestern District
      of Mackenzie. Geological Survey of Canada, Bulletin
      95 (Includes Map 1141A).
      MAIN SUBJECT: Bedrock Geology
      OTHER SUBJECTS: Nil
      OTHER MAP SHEETS: 095C
03-0322 115A 6100 13600
KINDLE, E.D.
1953 Dezadeash map-area. Geological Survey of Canada,
      Memoir 268 (Includes Map 1019A).
      MAIN SUBJECT: Bedrock Geology
      OTHER SUBJECTS: Quaternary Geoscience
      OTHER MAP SHEETS: Nil
03-0323 115F 6200 13800
MULLER, J.E.
1967 Kluane Lake map-area, Yukon Territory (115G, 115F-E½).
Geological Survey of Canada, Memoir 340 (Includes
      Maps 1177A and 1178A).
      MAIN SUBJECT: Bedrock Geology
      OTHER SUBJECTS: Quaternary Geoscience/Economic
                       Minerals
      OTHER MAP SHEETS: 115G
03-0324 105C 6100 13200
MULLIGAN, R.
1955 Teslin map-area, Yukon Territory (Map and preliminary
      account). Geological Survey of Canada, Paper 54-20.
      MAIN SUBJECT: Bedrock Geology
      OTHER SUBJECTS: Economic Minerals
      OTHER MAP SHEETS: Nil
03-0325 105C 6100 13200
MULLIGAN. R.
1963 Geology of Teslin map-area, Yukon Territory (105C).
      Geological Survey of Canada, Memoir 326 (Including
      Map 1125A).
      MAIN SUBJECT: Bedrock Geology
      OTHER SUBJECTS:
                       Meteorology/Quaternary Geoscience/
                        Industrial Surficial Deposits/
                       Vegetation
      OTHER MAP SHEETS: Nil
```

03-0326 106E 6600 13400 NORRIS, D.K. 1975 Hart River (116H), Wind River (106E) and Snake River (106F) geology maps. Geological Survey of Canada, Open File No. 279. MAIN SUBJECT: Bedrock Geology OTHER SUBJECTS: Nil OTHER MAP SHEETS: 106F 116H 03-0327 105B 6100 13000 POOLE, W.H., et al. 1960 Geology, Wolf Lake, Yukon Territory. Geological Survey of Canada, Preliminary Map 10-1960. MAIN SUBJECT: Bedrock Geology OTHER SUBJECTS: Economic Minerals OTHER MAP SHEETS: Nil 03-0328 105J 6300 13000 RODDICK, J.A., L.H. GREEN 1961 Geology, Sheldon Lake, Yukon. Geological Survey of Canada, Preliminary Map 12-1961. MAIN SUBJECT: Bedrock Geology OTHER SUBJECTS: Economic Minerals OTHER MAP SHEETS: Nil 03-0329 105K 6300 13200 RODDICK, J.A., L.H. GREEN 1961 Geology, Tay River, Yukon. Geological Survey of Canada, Preliminary Map 13-1961. MAIN SUBJECT: Bedrock Geology OTHER SUBJECTS: Economic Minerals OTHER MAP SHEETS: Nil 03-0330 115H 6400 14000 TEMPELMAN-KLUIT, D.J. 1973 Reconnaissance geology of Aishihik Lake, Snag and part of Stewart River map-areas, west-central Yukon. Geological Survey of Canada, Open File 161. MAIN SUBJECT: Bedrock Geology OTHER SUBJECTS: Meteorology/Quaternary Geoscience/ Economic Minerals OTHER MAP SHEETS: 115J 115K 115N

```
03-0331 105F 6300 13000
TEMPELMAN-KLUIT, D.J.
1974 Reconnaissance geology of Quiet Lake (105F), Finlayson
      Lake (105G), Sheldon Lake (105J) and Tay River (105K)
      map-areas, Yukon Territory. Geological Survey of Can-
      ada, Open File 212. (Available only for viewing at G.S.C.
      Library, Vancouver; not for sale).
      MAIN SUBJECT: Bedrock Geology
      OTHER SUBJECTS: Quaternary Geoscience/Economic Minerals
      OTHER MAP SHEETS: 105G 105J 105K
03-0332 115H 6400 14000
TEMPELMAN-KLUIT, D.J.
1974 Reconnaissance geology of Aishihik Lake, Snag and
      part of Stewart River map-areas, west-central Yukon.
      Geological Survey of Canada, Paper 73-41 (Includes
      Maps 16-1973, 17-1973, 18-1973).
      MAIN SUBJECT: Bedrock Geology
      OTHER SUBJECTS: Quaternary Geoscience/Vegetation/
                       Ungulates/Furbearers and Large Carni-
                       vores/Birds
      OTHER MAP SHEETS: 115J 115K 115N
03-0333 1151 6300 13600
TEMPELMAN-KLUIT, D.J.
1974
      Geology of Carmacks area, Yukon Territory. Geologic-
      al Survey of Canada, Open File 200.
      MAIN SUBJECT: Bedrock Geology
      OTHER SUBJECTS: Nil
      OTHER MAP SHEETS: Nil
03-0334 105D 6100 13400
WHEELER, J.O.
1952 Geology and mineral deposits of Whitehorse map-area,
      Yukon Territory (Preliminary Account). Geological
      Survey of Canada, Paper 52-30 (Including Preliminary
      Map 52-30A).
      MAIN SUBJECT: Bedrock Geology
      OTHER SUBJECTS: Economic Minerals
      OTHER MAP SHEETS: Nil
03-0335 1050 6500 13200
WHEELER, J.O.
1954 A geological reconnaissance of the northern Selwyn
      Mountains region, Yukon and Northwest Territories.
      Geological Survey of Canada, Paper 53-7.
      MAIN SUBJECT: Bedrock Geology
      OTHER SUBJECTS: Quaternary Geoscience/Economic
                       Minerals/Forestry/Fisheries Resources/
                       Ungulates
      OTHER MAP SHEETS: 106B 106C
```

03-0336 105C 6300 13200 WHEELER, J.O. 1956 Evolution and history of the Whitehorse trough as illustrated by the geology of the Whitehorse map-area. Yukon. Ph.D. thesis, Columbia University. MAIN SUBJECT: Bedrock Geology OTHER SUBJECTS: Quaternary Geoscience OTHER MAP SHEETS: 105D 105E 105F 105K 105L 115A 115H 115I 03-0337 105G 6200 13000 WHEELER, J.O., et al. 1960 Geology, Finlayson Lake, Yukon Territory. Geological Survey of Canada, Preliminary Map 8-1960. MAIN SUBJECT: Bedrock Geology OTHER SUBJECTS: Nil OTHER MAP SHEETS: Nil 03-0338 105K 6222 13323 MORTENSEN, E. 1965 Mineralogy and petrology of Dynasty Tay River base metals prospect, Yukon Territory. B.Sc. thesis, Dept. of Geology, University of British Columbia, Vancouver, B.C. MAIN SUBJECT: Bedrock Geology OTHER SUBJECTS: Economic Minerals OTHER MAP SHEETS: Nil 03-0339 106E 6558 13451 DECKER, C.E., et al. 1947 Ordovician and Silurian rocks in the Yukon Territory, Northwestern Canada. American Association of Petroleum Geologists, Bulletin 31(1):149-155. MAIN SUBJECT: Bedrock Geology OTHER SUBJECTS: Nil OTHER MAP SHEETS: Nil 03-0340 105C 6044 13400 MONGER, J.W.H. 1975 Upper Paleozoic rocks of the Atlin Terrane, northwestern British Columbia and south-central Yukon. Geological Survey of Canada, Paper 74-47. 63 pp. + Figures. MAIN SUBJECT: Bedrock Geology OTHER SUBJECTS: Nil OTHER MAP SHEETS: 105D

03-0341 116H 6558 13711 BARNES, C.R., et al. 1974 Biostratigraphic determinations of fossils from the subsurface of the Northwest and Yukon Territories. Geological Survey of Canada, Paper 74-11. 30 Illus. Maps. MAIN SUBJECT: Bedrock Geology OTHER SUBJECTS: Nil OTHER MAP SHEETS: Nil 03-0342 106F 6519 13242 PETRUK, W. 1962 Mineralogical examination of an iron ore from the Snake River area in Yukon Territory for Crest Exploration Ltd. Canada, Dept. of Mines and Technical Surveys, Mines Branch, Investigation Report IR 62-83. 6 pp. MAIN SUBJECT: Bedrock Geology OTHER SUBJECTS: Economic Minerals OTHER MAP SHEETS: Nil 03-0343 105D 6100 13400 WHEELER, J.O. 1961 Whitehorse map-area. Geological Survey of Canada, Memoir 312 (Includes Map 1093A). MAIN SUBJECT: Bedrock Geology OTHER SUBJECTS: Quaternary Geoscience/Economic Minerals OTHER MAP SHEETS: Nil 03-0344 105M 6355 13524 TRAILL, R.J., R.W. BOYLE 1955 Hawleyite, isometric cadmium sulphide, a new mineral. American Mineralogist 40:555-559. MAIN SUBJECT: Bedrock Geology OTHER SUBJECTS: Nil OTHER MAP SHEETS: Nil 03-0345 106E 6600 13400 HOPKINS, W.S., D.K. NORRIS Geology of Bonnet Plume Basin. Geological Survey of n.d. Canada, Paper 76-8. In press. MAIN SUBJECT: Bedrock Geology OTHER SUBJECTS: Nil OTHER MAP SHEETS: Nil

03-0346 105F 6200 13200 WHEELER, J.O., et al. 1960 Geology, Quiet Lake, Yukon Territory. Geological Survey of Canada, Preliminary Map 7-1960. MAIN SUBJECT: Bedrock Geology OTHER SUBJECTS: Economic Minerals OTHER MAP SHEETS: Nil 03-0347 106L 6830 13430 JELETZKY, J.A. 1975 Jurassic and Lower Cretaceous paleogeography and depositional tectonics of Porcupine Plateau, adjacent areas of northern Yukon and those of Mackenzie District. Geological Survey of Canada, Paper 74-16. MAIN SUBJECT: Bedrock Geology OTHER SUBJECTS: Nil OTHER MAP SHEETS: 116I 116J 116K 116N 116O 116P 117A 117B 03-0348 1050 6427 13122 FRITZ, W.H. 1976 Lower Cambrian stratigraphy, Mackenzie Mountains, Northwestern Canada. Geological Survey of Canada, Open File Report No. 333. 20 pp. + Table and Figs. MAIN SUBJECT: Bedrock Geology OTHER SUBJECTS: Nil OTHER MAP SHEETS: 106B 03-0349 106F 6542 13320 LUDVIGSEN, R., D.G. PERRY The brachiopod Warrenella in the Lower and Middle 1975 Devonian Formations of northwestern Canada. Pages 59-107 In Contributions to Canadian Paleontology. Geological Survey of Canada, Bulletin 235. MAIN SUBJECT: Bedrock Geology OTHER SUBJECTS: Nil OTHER MAP SHEETS: 116G 116H 03-0350 106D 6458 13459 DOOGE, J., G.O. RAASCH 1966 Lithologic and faunal aspects of the Lower Paleozoic at Royal Creek, Yukon Territory. Paper presented to the Symposium on Lower Paleozoic strata, Edmonton, May, 1966. (Abstract In Bulletin of Canadian Petroleum Geology 14(4):601). MAIN SUBJECT: Bedrock Geology OTHER SUBJECTS: Nil OTHER MAP SHEETS: Nil

03-0351 115G 6144 13903 FORBES, R.B., et al. 1974 Comparative petrology and structure of the McLaren, Ruby Range and Coast Range belts: implications for offset along the Denali Fault System. Geological Society of America, Abst. with Programs 6(3):177. MAIN SUBJECT: Bedrock Geology OTHER SUBJECTS: Nil OTHER MAP SHEETS: Nil 03-0352 116F 6653 13610 GORVEATT, A.C., S.J. NELSON 1975 Broad ribbed spiriferid brachiopods from Permo-Pennsylvanian of northern Yukon Territory, Canada. Bulletin of Canadian Petroleum Geology 23(3):684-712. MAIN SUBJECT: Bedrock Geology OTHER SUBJECTS: Nil OTHER MAP SHEETS: 116G 116I 03-0353 095C 6027 12547 DENISON, R.H., et al. 1963 New Silurian Heterostraci from southeastern Yukon. Introduction by H.R. Hovdebo and E.W. Bamber. Chicago, Natural History Museum, Fieldiana: Geology 14(7):105-141. MAIN SUBJECT: Bedrock Geology OTHER SUBJECTS: Nil OTHER MAP SHEETS: Nil 03-0354 095C 6030 12547 HOVDEBO, H.R., et al. 1963 Introduction. Pages 105-108 In Denison, R.H., et al. (Eds.). New Silurian Heterostraci from southeastern Yukon. Chicago, Natural History Museum, Fieldiana: Geology 14(7). MAIN SUBJECT: Bedrock Geology OTHER SUBJECTS: Nil OTHER MAP SHEETS: Nil 03-0355 105M 6355 13518 SMITHERINGALE, W.V. 1950 Geology of the Keno Hill area. Western Miner 23(6): 43-46. MAIN SUBJECT: Bedrock Geology OTHER SUBJECTS: Economic Minerals OTHER MAP SHEETS: Nil

03-0356 095C 6027 12547 DENISON, R.H. 1962 The Cyalhaspididae - a family of Silurian and Devonian jawless vertebrates. Chicago, Natural History Museum, Fieldiana: Geology 13(5):309-473. MAIN SUBJECT: Bedrock Geology OTHER SUBJECTS: Nil OTHER MAP SHEETS: 106C 106F 03-0357 105B 6300 13000 GREEN, L.H., et al. 1960 A geological reconnaissance of Pelly Mountains and vicinity, southeastern Yukon. Canadian Mining Journal 81(4):96-99. See also Entry No. 03-0358. MAIN SUBJECT: Bedrock Geology OTHER SUBJECTS: Economic Minerals OTHER MAP SHEETS: 105F 105G 105J 105K 03-0358 105B 6300 13000 GREEN, L.H., et al. 1960 Geological reconnaissance of Pelly River District, Yukon. Canadian Oil and Gas Industries 13(7):51-54. MAIN SUBJECT: Bedrock Geology OTHER SUBJECTS: Economic Minerals OTHER MAP SHEETS: 105F 105G 105J 105K 03-0359 105D 6043 13509 PETRUK, W., et al. 1971 An occurrence of valleriite from New Imperial Mine, Yukon. Canadian Mineralogist 10(5):885-888. MAIN SUBJECT: Bedrock Geology OTHER SUBJECTS: Nil OTHER MAP SHEETS: Nil 03-0360 105N 6335 13248 MEAGHER, E.P., et al. 1973 Jagowerite: a new barium phosphate mineral from the Yukon Territory. Canadian Mineralogist 12:135-136. MAIN SUBJECT: Bedrock Geology OTHER SUBJECTS: Nil OTHER MAP SHEETS: Nil

03-0361 105G 6109 13109 MOOREHOUSE, W.W. 1964 Structure of Tintina Silver Mines Limited, Yukon. Geological Association of Canada, Proceedings 15(2): 69-89. MAIN SUBJECT: Bedrock Geology OTHER SUBJECTS: Economic Minerals OTHER MAP SHEETS: Nil 03-0362 105B 6700 14054 OKULITCH, V.J. 1956 The Lower Cambrian of western Canada and Alaska. Pages 701-734 In El Sistems Cambrico su Paleogeografia y el Problema de su Base. 20th International Geological Congress, Mexico, Vol. 2. MAIN SUBJECT: Bedrock Geology OTHER SUBJECTS: Nil OTHER MAP SHEETS: 105F 116K 03-0363 1151 6251 13707 ADAMS, F.D. 1891 On some granites from British Columbia and adjacent parts of Alaska and the Yukon district. Canadian Record of Science, July 1891, pp. 344-358. MAIN SUBJECT: Bedrock Geology OTHER SUBJECTS: Nil OTHER MAP SHEETS: Nil 03-0364 1178 6930 14100 MANGUS, M.D. 1953 Regional interpretation of the geology of the Kangakut-Firth Rivers area, Alaska. U.S. Geological Survey, Special Report No. 43. MAIN SUBJECT: Bedrock Geology OTHER SUBJECTS: Nil OTHER MAP SHEETS: 117C 03-0365 116F 6555 13643 BARSS, M.S. 1972 A problem in Pennsylvanian - Permian palynology of Yukon Territory. Geoscience and Man 4:67-71. MAIN SUBJECT: Bedrock Geology OTHER SUBJECTS: Nil OTHER MAP SHEETS: 116G 116H

03-0366 115B 6021 14045 NOVARESE, I.V. 1900 Rocks and minerals of South Alaska. Pages 232-239 In de Filippi, F. (Ed.). The ascent of Mt. St. Elias, Appendix E. Archibald Constable and Co., Westminster. MAIN SUBJECT: Bedrock Geology OTHER SUBJECTS: Nil OTHER MAP SHEETS: 115C 03-0367 105B 6131 13215 KAWASE, Y. 1956 Lower Cambrian Archaeocyatha from the Yukon Territory. Canadian Mining Journal 77(6):165. MAIN SUBJECT: Bedrock Geology OTHER SUBJECTS: Nil OTHER MAP SHEETS: 105F 03-0368 105A 6500 14100 AHO, A.E. 1959 Similar trench-like lineaments in Yukon. Canadian Mining and Metallurgical Bulletin 62:337-338. MAIN SUBJECT: Bedrock Geology OTHER SUBJECTS: Quaternary Geoscience OTHER MAP SHEETS: 105F 105G 105H 105K 105L 115A 115F 115G 115K 1150 115P 116B 116C 03-0369 105C 6100 13200 AITKEN, J.D. 1955 Granitic rocks of northern British Columbia and southern Yukon - some regional aspects. Paper given at 6th Alaska Science Congress, June 1-4, 1955. Geological Society of America, Bulletin 66:1701 (Abstract Only). MAIN SUBJECT: Bedrock Geology OTHER SUBJECTS: Nil OTHER MAP SHEETS: Nil 03-0370 095C 6500 13226 ARMSTRONG, J.E. 1935 The stratigraphy, structure and ore deposits of the southern Yukon. M.A.Sc. thesis, University of British Columbia, Vancouver, B.C. 149 pp. MAIN SUBJECT: Bedrock Geology **OTHER SUBJECTS:** Quaternary Geoscience/Economic Minerals OTHER MAP SHEETS: 095D 095E 105A 105B 105C 105D 105E 105F 105G 105H 105I 105J 105K 105L 105M 105N 105O 105P 106B 106C 115A 115B 115C 115F 115G 115H 115I 115J 115K 115N 1150 115P 116A 116B 116C 116F 116K 116N

03-0371 106C 6940 14100 BAMBER, E.W., J.B. WATERHOUSE 1971 Carboniferous and Permian stratigraphy, and paleontology, northern Yukon Territory, Canada. Bulletin of Canadian Petroleum Geology 19(1):29-250. MAIN SUBJECT: Bedrock Geology OTHER SUBJECTS: Nil OTHER MAP SHEETS: 106E 106F 106L 116F 116H 116I 116J 116K 116N 1160 116P 117A 117B 117C 117D 03-0372 106M 6940 14100 BAMBER, E.W. 1972 Description of Carboniferous and Permian stratigraphic sections, northern Yukon Territory and Northwestern District of Mackenzie (N.T.S. 106M, 116C, F, G, H, I, J, P; 117 A, B, C). Geological Survey of Canada, Paper 72-19. MAIN SUBJECT: Bedrock Geology OTHER SUBJECTS: Nil OTHER MAP SHEETS: 116C 116F 116G 116H 116I 116J 116K 116P 117A 117B 117C 03-0373 106M 6940 14100 BAMBER, E.W. 1972 Lithologic descriptions of thirty-three measured sections of Carboniferous and Permian strata, northern Yukon Territory. Geological Survey of Canada, Open File 115. MAIN SUBJECT: Bedrock Geology OTHER SUBJECTS: Nil OTHER MAP SHEETS: 116C 116F 116G 116H 116I 116J 116P 117A 117B 117C 03-0374 106B 6940 14100 BASSETT, H.G., J.G. STOUT 1968 Devonian of western Canada. Pages 717-752 In International Symposium on the Devonian System. Alberta Society of Petroleum Geologists, Vol. 1. MAIN SUBJECT: Bedrock Geology OTHER SUBJECTS: Nil 106C 106D 106E 106F 106K 106L 116A OTHER MAP SHEETS: 116B 116C 116F 116G 116H 116I 116J 116K 116N 1160 116P 117A 117B 117C 117D 03-0375 105D 6100 13400 BELL, R. 1903 Pages 1-37 In Annual Report. Geological Survey of Canada, Annual report for 1900, Vol. XIII (Pt. A):1-37. MAIN SUBJECT: Bedrock Geology OTHER SUBJECTS: Quaternary Geoscience/Economic Minerals OTHER MAP SHEETS: 105M 1150 115P 116B

03-0376 105D 6200 13400 BLACK, R.F. 1965 Geological collecting. Page 162 In Report of activities: Field, 1964. Geological Survey of Canada, Paper 65-1. MAIN SUBJECT: Bedrock Geology OTHER SUBJECTS: Nil OTHER MAP SHEETS: 105E 03-0377 095E 6200 12600 BLUSSON, S.L. 1964 Upper Flat River area. Page 16 In Summary of activities: Field, 1963. Geological Survey of Canada, Paper 64-1. MAIN SUBJECT: Bedrock Geology OTHER SUBJECTS: Economic Minerals OTHER MAP SHEETS: 105H 03-0378 105H 6400 12800 BLUSSON, S.L. 1966 Sekwi Mountain, Nahanni and Frances Lake map-area. Pages 38-41 In Report of activities, May to October, 1965. Geological Survey of Canada, Paper 66-1. MAIN SUBJECT: Bedrock Geology OTHER SUBJECTS: Economic Minerals OTHER MAP SHEETS: 105I 105P 03-0379 105H 6400 12800 BLUSSON, S.L. 1967 Sekwi Mountain, Nahanni and Frances Lake map-area. Pages 44-45 In Report of activities, Part A: May to October, 1966. Geological Survey of Canada, Paper 67-1 (Pt. A). MAIN SUBJECT: Bedrock Geology OTHER SUBJECTS: Economic Minerals OTHER MSP SHEETS: 105I 105P 03-0380 1051 6400 12800 BLUSSON. S.L. 1968 Sekwi Mountain (105P) and Nahanni (105I) map-areas, District of Mackenzie and Yukon Territory. Page 14 In Report of activities, Part A: May to October, 1967. Geological Survey of Canada, Paper 68-1 (Pt. A). MAIN SUBJECT: Bedrock Geology OTHER SUBJECTS: Nil OTHER MAP SHEETS: 105P

03-0381 105N 6500 13226 BLUSSON, S.L., D.J. TEMPELMAN-KLUIT 1970 Operation Stewart, Yukon Territory, District of Mackenzie (105N, 0; 106B, C). Pages 29-32 In Report of activities, Part A: April to October, 1969. Geological Survey of Canada, Paper 70-1 (Pt. A). MAIN SUBJECT: Bedrock Geology OTHER SUBJECTS: Economic Minerals OTHER MAP SHEETS: 1050 106B 106C 03-0382 106B 6500 13226 BLUSSON, S.L. 1971 Operation Stewart, Yukon Territory and District of Mackenzie. Page 19 In Report of activities, Part A: April to October, 1970. Geological Survey of Canada, Paper 71-1 (Pt. A). MAIN SUBJECT: Bedrock Geology OTHER SUBJECTS: Nil OTHER MAP SHEETS: 106C 03-0383 105N 6500 13226 BLUSSON, S.L. 1973 Operation Stewart, Yukon Territory and District of Mackenzie. Pages 17-18 In Report of activities, Part A: April to October 1972. Geological Survey of Canada, Paper 73-1 (Pt. A). MAIN SUBJECT: Bedrock Geology OTHER SUBJECTS: Nil OTHER MAP SHEETS: 1050 105P 106C 03-0384 105F 6500 13100 BLUSSON, S.L. 1976 Selwyn Basin, Yukon and District of Mackenzie. Pages 131-132 In Report of activities, Part A. Geological Survey of Canada, Paper 76-1A. MAIN SUBJECT: Bedrock Geology OTHER SUBJECTS: Nil OTHER MAP SHEETS: 105I 105J 105K 1050 106B 03-0385 117A 7000 13627 BOBERSCHMIDT, L.J. 1971 Arctic ocean floor. National Geographic Magazine 140(4). MAIN SUBJECT: Bedrock Geology OTHER SUBJECTS: Nil OTHER MAP SHEETS: 117C 117D

1

03-0386 1150 6400 13800 BOSTOCK, H.S. 1936 Preliminary map, Ogilvie sheet. Geological Survey of Canada, Paper 36-14. MAIN SUBJECT: Bedrock Geology OTHER SUBJECTS: Nil OTHER MAP SHEETS: Nil 03-0387 115A 6300 14100 BOUCHER, G., R.J. FITCH 1969 Microearthquake seismicity of the Denali Fault. Journal of Geophysical Research 71:6638-6648. MAIN SUBJECT: Bedrock Geology OTHER SUBJECTS: Nil OTHER MAP SHEETS: 115B 115F 115G 115K 04-0388 105M 6400 13500 BOYLE, R.W., et al. 1963 Lead and sulphur isotope geology of Keno and Galena Hills, Yukon Territory. Page 39 In Summary of activities: office and laboratory, 1962. Geological Survey of Canada, Paper 63-2. MAIN SUBJECT: Bedrock Geology OTHER SUBJECTS: Nil OTHER MAP SHEETS: Nil 04-0389 105D 6300 13400 CAIRNES, D.D., W.H. BOYD 1917 Southwestern Yukon. Geological Survey of Canada, Map 154A. MAIN SUBJECT: Bedrock Geology Quaternary Geoscience/Economic OTHER SUBJECTS: Minerals 105E 105L 115A 115B 115F 115G 115H OTHER MAP SHEETS: 115I 115J 115K 03-0390 117A 6828 13752 CAMPBELL, F.A. 1962 Lazulite from Yukon, Canada. American Mineralogist 47(1-2):157-160.MAIN SUBJECT: Bedrock Geology OTHER SUBJECTS: Nil OTHER MAP SHEETS: Nil

03-0391 115A 6200 13800 CAMPBELL, R.B., G.H. EISBACHER 1974 Operation St. Elias. Pages 11-12 In Report of activities, Part A: April to October 1973. Geological Survey of Canada, Paper 74-1 (Pt. A). MAIN SUBJECT: Bedrock Geology OTHER SUBJECTS: Nil OTHER MAP SHEETS: 115B 115C 115F 115G 03-0392 115F 6157 14032 CAMPBELL, S.W. Mafic to ultramafic intrusions, Ni - Cu deposits, and n.d. Triassic volcanic rocks, Kluane Ranges, Yukon Territory. Dept. of Geological Sciences, University of British Columbia, Vancouver, B.C. Abstract Only. MAIN SUBJECT: Bedrock Geology OTHER SUBJECTS: Economic Minerals OTHER MAP SHEETS: 115G 03-0393 106C 6700 13400 CAMSELL, C. 1906 Peel River, in the Yukon and Mackenzie Districts. Geological Survey of Canada, Summary Report for 1905, pp. 36-46. MAIN SUBJECT: Bedrock Geology OTHER SUBJECTS: Hydrology/Quaternary Geoscience OTHER MAP SHEETS: 106D 106E 106F 106K 106L 03-0394 106C 6700 13300 CAMSELL, C. 1906 Peel River and tributaries, Yukon and Mackenzie. Geological Survey of Canada, Annual (or Summary) Report for 1904, Vol. XVI (Pt. CC), pp. 7-49 (Includes Map 942). MAIN SUBJECT: Bedrock Geology OTHER SUBJECTS: Hydrology/Quaternary Geoscience OTHER MAP SHEETS: 106D 106E 106F 106K 106L 03-0395 117C 7100 13600 GEOLOGICAL SURVEY OF CANADA 1971 Computer print out of preliminary values of gravity anomaly, total magnetic field, and magnetic anomaly taken during the 1970 "Hudson" cruise of the Beaufort Sea. Geological Survey of Canada, Open File No. 60. MAIN SUBJECT: Bedrock Geology OTHER SUBJECTS: Nil OTHER MAP SHEETS: 117D

03-0396 105D 6100 13400 COCKFIELD, W.E. 1923 Explorations in the southern Yukon. Geological Survey of Canada, Summary Report for 1922 (Pt. A), pp. 1-8. MAIN SUBJECT: Bedrock Geology OTHER SUBJECTS: Quaternary Geoscience/Economic Minerals OTHER MAP SHEETS: Nil 03-0397 105C 6100 13400 COCKFIELD, W.E. 1930 Atlin sheet, British Columbia and Yukon. Geological Survey of Canada, Map 218A. MAIN SUBJECT: Bedrock Geology OTHER SUBJECTS: Economic Minerals OTHER MAP SHEETS: 105D 115A 115B 03-0398 105D 6200 13400 COCKFIELD, W.E., E.J. LEES 1931 The occurrence of marine Triassic in Southern Yukon. Transactions of the Royal Society of Canada 25 (Sec. IV):101-104. MAIN SUBJECT: Bedrock Geology OTHER SUBJECTS: Nil OTHER MAP SHEETS: 105E 03-0399 106L 6940 14100 DAWSON, G.M. 1887 Notes to accompany a geological map of the northern portion of the Dominion of Canada. Geological and Natural History Survey of Canada, Annual Report for 1886 (N.S.), Vol. II (Pt. R):28-29. MAIN SUBJECT: Bedrock Geology OTHER SUBJECTS: Quaternary Geoscience OTHER MAP SHEETS: 116P 117A 117C 117D 03-0400 105A 6300 13000 DAWSON, G.M. 1889 Report on an exploration in the Yukon District, N.W.T., and adjacent northern portion of British Columbia. Geol. and Nat. Hist. Surv. Can., Annual Report for 1887-88, Vol. 3 (Pt. 1); Rept. B:5-261 (Including Maps 275, 276, 277). See Also Geological Survey of Canada, Publication No. 629 (Includes Maps 274-277 incl.), published in 1888. MAIN SUBJECT: Bedrock Geology OTHER SUBJECTS: Meteorology/Quaternary Geoscience/ Economic Minerals/Vegetation/Fisheries Resources/Agriculture/Settlement Patterns OTHER MAP SHEETS: 105B 105D 105E 105F 105G 105H 105J 105K 105L 115I

03-0401 105A 6300 13000 DAWSON, G.M. 1889 Summary reports of the operations of the Geological Survey for the years 1887 and 1888, by the director. Geol. and Nat. Hist. Surv. Can., Annual Report for 1887-1888 (New Series) II(1):4A-13A. MAIN SUBJECT: Bedrock Geology OTHER SUBJECTS: Meteorology/Quaternary Geoscience OTHER MAP SHEETS: 105B 105D 105E 105F 105G 105H 105J 105K 105L 115I 03-0402 0958 6600 13232 DERRY, D.R. 1950 A tectonic map of Canada. Geological Association of Canada, Proceedings 3:39-53. MAIN SUBJECT: Bedrock Geology OTHER SUBJECTS: Nil OTHER MAP SHEETS: 095C 095D 095E 105A 105B 105C 105D 105E 105F 105G 105H 105I 105J 105K 105L 105M 105N 1050 106B 106C 106D 106E 106F 115A 115B 115C 115F 115G 115H 115I 115J 115K 115N 1150 115P 116A 116B 116C 116F 116G 116H 03-0403 0958 6100 12200 DOUGLAS, R.W. 1975 Geology, Trout River, District of Mackenzie. Scale 1:500,000. Geological Survey of Canada, Map 1371A. MAIN SUBJECT: Bedrock Geology OTHER SUBJECTS: Nil OTHER MAP SHEETS: Nil 03-0404 117A 6940 14100 FRANKLIN, J. 1828 Narrative of a second expedition to the shores of the Polar Sea in the years 1825-1827 (Appendix i by J. Richardson). London. MAIN SUBJECT: Bedrock Geology OTHER SUBJECTS: Economic Minerals OTHER MAP SHEETS: 117C 117D 03-0405 105D 6812 13753 FREBOLD, H. 1963 Illustrations of Canadian fossils, Jurassic of western and arctic Canada. Geological Survey of Canada, Paper 63-4. 107 pp. MAIN SUBJECT: Bedrock Geology OTHER SUBJECTS: Nil OTHER MAP SHEETS: 105E 116J 116K 116N 1160 116P 117A

03-0406 105D 6100 13400 FREBOLD, H. 1970 Pliensbachian ammonoids from British Columbia and southern Yukon. Canadian Journal of Earth Sciences 7(2, Pt. 1):435-456. MAIN SUBJECT: Bedrock Geology OTHER SUBJECTS: Nil OTHER MAP SHEETS: Nil 03-0407 105D 6200 13400 FREBOLD, H., H.W. TIPPER 1970 Status of the Jurassic in the Canadian Cordillera of British Columbia, Alberta, and southern Yukon. Canadian Journal of Earth Sciences 7(1):1-22. MAIN SUBJECT: Bedrock Geology OTHER SUBJECTS: Nil OTHER MAP SHEETS: 105E 105G 03-0408 095B 6600 13232 FRESHWATER, N.G.M. 1930 Geology and ore deposits of the Yukon Territory. M.A. thesis, Dept. of Geology, University of British Columbia, Vancouver, B.C. MAIN SUBJECT: Bedrock Geology OTHER SUBJECTS: Quaternary Geoscience/Economic Minerals OTHER MAP SHEETS: 095C 095D 095E 105A 105B 105C 105D 105E 105F 105G 105H 105I 105J 105K 105L 105M 105N 1050 105P 106C 106D 106E 106F 115A 115B 115C 115F 115G 115H 115I 115J 115K 115N 1150 115P 116A 116B 116C 116F 116G 116H 03-0409 106E 6800 13600 FRITZ, W.H. 1974 Cambrian biostratigraphy, northern Yukon Territory and adjacent areas. Pages 309-313 In Report of activities, Part A: April to October 1973. Geological Survey of Canada, Paper 74-1 (Pt. A). MAIN SUBJECT: Bedrock Geology OTHER SUBJECTS: Nil OTHER MAP SHEETS: 106L 116F 116P 03-0410 105F 6135 13213 FRITZ, W.H. 1975 Broad correlations of some Lower and Middle Cambrian strata in the North American Cordillera. Pages 533-540 In Report of activities, Part A: April to October 1974. Geological Survey of Canada, Paper 75-1 (Pt. A). MAIN SUBJECT: Bedrock Geology OTHER SUBJECTS: Nil OTHER MAP SHEETS: Nil

```
03-0411 095C 6300 12939
GABRIELSE, H., J.O. WHEELER
1961 Tectonic framework of southern Yukon and northwest-
      ern British Columbia. Geological Survey of Canada,
      Paper 60-24.
      MAIN SUBJECT: Bedrock Geology
      OTHER SUBJECTS: Nil
      OTHER MAP SHEETS: 095D 105A 105B 105C 105D 105E 105F
                         105G 105H 105J 105K 105L 115A 115B
                         115C 115F 115G 115H 115I 115J
03-0412 095E 6200 12600
GABRIELSE, H.
     Operation Nahanni. Pages 16-17 In Summary of activities:
1964
      Field, 1963. Geological Survey of Canada, Paper 64-1.
      MAIN SUBJECT: Bedrock Geology
      OTHER SUBJECTS: Nil
      OTHER MAP SHEETS: Nil
03-0413 105A 6100 12800
GABRIELSE, H.
1966 Operation Selwyn. Pages 42-45 In Report of activities,
      May to October, 1965. Geological Survey of Canada,
      Paper 66-1.
      MAIN SUBJECT: Bedrock Geology
      OTHER SUBJECTS: Nil
      OTHER MAP SHEETS: Nil
03-0414 105A 6100 12800
GABRIELSE, H.
1967 Operation Selwyn, 1966. Pages 47-48 In Report of
      activities, Part A: May to October, 1966. Geologi-
      cal Survey of Canada, Paper 67-1 (Pt. A).
      MAIN SUBJECT: Bedrock Geology
      OTHER SUBJECTS: Economic Minerals
      OTHER MAP SHEETS: Nil
03-0415 095D 6400 12800
GABRIELSE, H.
1968 Operation Selwyn, 1967, Yukon Territory, District
      of Mackenzie, British Columbia. Pages 24-27 In Re-
      port of activities, Part A: May to October, 1967.
      Geological Survey of Canada, Paper 68-1 (Pt. A).
      MAIN SUBJECT: Bedrock Geology
      OTHER SUBJECTS: Economic Minerals
      OTHER MAP SHEETS: 105A 105H 105I 105P
```

03-0416 0958 6940 14100 GABRIELSE, H. Younger Precambrian of the Canadian Cordillera. 1972 American Journal of Science 272:521-536. MAIN SUBJECT: Bedrock Geology OTHER SUBJECTS: Economic Minerals OTHER MAP SHEETS: 095C 095D 095E 105A 105B 105F 105G 105H 105J 105K 105L 105M 105N 1050 105P 106B 106C 106D 106E 106F 106K 106L 1150 115P 116A 116B 116C 116F 116G 116H 116I 116J 116K 116N 1160 117A 117B 117C 117D 03-0417 0958 6900 13600 GABRIELSE, H., J.E. REESOR Nature and setting of granitic plutons in the central 1974 and eastern parts of the Canadian Cordillera. Pacific Geology 8:109-138. MAIN SUBJECT: Bedrock Geology OTHER SUBJECTS: Nil OTHER MAP SHEETS: 095C 095D 095E 105A 105B 105C 105D 105E 105F 105G 105H 105I 105J 105K 105M 105N 1050 105P 106B 106C 106D 106E 106F 106K 106L 115A 115B 115C 115F 115G 115H 115I 115J 115K 115N 1150 115P 116A 116N 1160 117A 117B 03-0418 105A 6400 13047 GABRIELSE, H., et al. Macmillan River sheet (NTS 105 and part of NTS 115), 1974 Yukon and Northwest Territories. Geological Survey of Canada, Open File 209. MAIN SUBJECT: Bedrock Geology OTHER SUBJECTS: Ni] 105B 105C 105D 105E 105F 105G 105H OTHER MAP SHEETS: 105I 105J 105K 105L 105M 105N 1050 105P 115A 115B 115C 115F 115G 115H 115I 115J 115K 115N 1150 115P 03-0419 105N 6500 13400 GARRETT, R.G. 1970 Regional geochemical census of plutonic rocks in the eastern Yukon (105N, 1050, 106D). Page 62 In Report of activities, Part A: April to October, 1969. Geological Survey of Canada, Paper 70-1 (Pt. A). MAIN SUBJECT: Bedrock Geology OTHER SUBJECTS: Economic Minerals OTHER MAP SHEETS: 1050 106D 03-0420 1051 6400 13047 GARRETT, R.G. 1971 Regional geochemical census of plutonic rocks in eastern Yukon Territory. Pages 72-73 In Report of activities, Part A: April to October, 1970. Geological Survey of Canada, Paper 71-1 (Pt. A). MAIN SUBJECT: Bedrock Geology OTHER SUBJECTS: Economic Minerals OTHER MAP SHEETS: 105M 1050

03-0421 1051 6500 13400 GARRETT, R.G. 1971 Molybdenum and tungsten in some acid plutonic rocks of southeast Yukon Territory. Geological Survey of Canada, Open File 51. MAIN SUBJECT: Bedrock Geology OTHER SUBJECTS: Economic Minerals OTHER MAP SHEETS: 105J 105K 105M 105N 105O 105P 106D 115P 116B 03-0422 095E 6300 12939 GARRETT, R.G. 1972 Regional geochemical census of plutonic rocks in eastern Yukon Territory. Pages 71-72 In Report of activities, Part A: April to October, 1971. Geological Survey of Canada, Paper 72-1 (Pt. A). MAIN SUBJECT: Bedrock Geology OTHER SUBJECTS: Economic Minerals OTHER MAP SHEETS: 105H 105I 03-0423 116N 6940 14100 GLEESON, C.F. 1963 Reconnaissance heavy metal study in northern Yukon Territory. Geological Survey of Canada, Paper 63-32. MAIN SUBJECT: Bedrock Geology OTHER SUBJECTS: Economic Minerals OTHER MAP SHEETS: 1160 117A 117B 117C 117D 03-0424 106F 6900 13730 GOODMAN, A.J. 1951 Tectonics of east side of Cordillera in western Canada. American Association of Petroleum Geologists, Bulletin 35(4):783-796. MAIN SUBJECT: Bedrock Geology OTHER SUBJECTS: Nil OTHER MAP SHEETS: 106L 116I 116P 117A 03-0425 105A 6500 13226 GORANSON, E.A. 1928 Geology of the Yukon Territory. B.A. Sc. thesis, Dept. of Geology, University of British Columbia, Vancouver, B.C. MAIN SUBJECT: Bedrock Geology OTHER SUBJECTS: Quaternary Geoscience/Settlement Patterns OTHER MAP SHEETS: 105B 105C 105D 105E 105F 105G 105H 105I 105J 105K 105L 105M 105N 1050 105P 106B 106C 106D 115A 115B 115C 115F 115G 115H 115I 115J 115K 115N 1150 115P 116A 116B 116C 116F

03-0426 106E 6800 13627 GRAHAM, A.D. 1973 Carboniferous and Permian stratigraphy, southern Eagle Plain, Yukon Territory, Canada. Pages 159-180 In Aitken, J.D., and D.J. Glass (Eds.). Proceedings, Symposium on the geology of the Canadian Arctic. Geological Association of Canada, and Canadian Society of Petroleum Geologists. MAIN SUBJECT: Bedrock Geology OTHER SUBJECTS: 0il and Gas OTHER MAP SHEETS: 106F 116G 116H 116I 116J 03-0427 095E 6500 13200 GREEN, L.H. 1963 Preliminary reconnaissance studies of unmapped areas in Yukon and adjacent District of Mackenzie. Page 17 In Summary of research: Field, 1962. Geological Survey of Canada, Paper 63-1. MAIN SUBJECT: Bedrock Geology OTHER SUBJECTS: Nil OTHER MAP SHEETS: 1050 105P 106B 106C 1150 03-0428 115H 6400 14000 GREEN, L.H. 1968 Reconnaissance of Aishihik Lake (115H), Snag (115J and K-E¹₂) and a portion of Stewart River (115N E¹₂) map-areas, Yukon Territory. Pages 30-31 In Report of activities, Part A: May to October, 1967. Geological Survey of Canada, Paper 68-1 (Pt. A). MAIN SUBJECT: Bedrock Geology OTHER SUBJECTS: Economic Minerals OTHER MAP SHEETS: 115J 115K 115N 03-0429 105B 6800 14000 GUNNING, H.C. 1957 Possible Proterozoic occurrences in British Columbia, the Yukon and Northwest Territories. Pages 178-182 In Gill, J.E. (Ed.). The Proterozoic in Canada. Royal Society of Canada, Special Publication No. 2. MAIN SUBJECT: Bedrock Geology OTHER SUBJECTS: Nil OTHER MAP SHEETS: 105F 115I 116C 116F 116K 116N 03-0430 ALL 6940 14100 HORNER, R.B., et al. 1974 Canadian earthquakes - 1969. Canada, Dept. of Energy, Mines and Resources, Earth Physics Branch, Seis. Ser. No. 67, pp. 7, 10-15. (Yearly catalogue - authorship varies; sample only - there is no attempt to list all annual earthquake inventory reports.) MAIN SUBJECT: Bedrock Geology OTHER SUBJECTS: Nil OTHER MAP SHEETS: ALL

```
03-0431 106K 6900 13627
JELETZKY, J.A.
1961 Eastern slope, Richardson Mountains: Cretaceous and
      Tertiary structural history and regional significance.
      Pages 532-583 In Raasch, G.O. (Ed.). Geology of the
      Arctic, Vol. 1. Proceedings, 1st International Sym-
      posium on Arctic Geology. Alberta Society of Petrol-
      eum Geologists, Calgary.
      MAIN SUBJECT: Bedrock Geology
      OTHER SUBJECTS: Nil
      OTHER MAP SHEETS: 106L 116N 1160 116P 117A 117B
03-0432 106E 6900 13600
JELETZKY, J.A.
1963 Pre-Cretaceous Richardson Mountain Trough: its place
      on the tectonic framework of Arctic Canada and its
      bearing on some geosynclinal concepts. Transactions,
      Royal Society of Canada, Series 3, Sec. IV, Vol. 56,
      pp. 55-83.
      MAIN SUBJECT: Bedrock Geology
      OTHER SUBJECTS: Nil
      OTHER MAP SHEETS: 106L 116I 116P 117A
03-0433 106L 6830 13600
JELETZKY, J.A.
1971 Stratigraphy, facies and paleogeography of Mesozoic
      rocks of northern and west central Yukon. Pages
      203-221 In Report of activities, Part A: April to
      October, 1970. Geological Survey of Canada, Paper
      71-1 (Pt. A).
      MAIN SUBJECT:
                    Bedrock Geology
      OTHER SUBJECTS: Nil
      OTHER MAP SHEETS: 116F 116I 116J 116K 116N 1160 116P
                         117A 117B
03-0434 1160 6830 13600
JELETZKY, J.A.
1972 Stratigraphy, facies and paleogeography of Mesozoic
      and Tertiary rocks of northern Yukon and northwest-
      ern District of Mackenzie. Pages 212-215 In Report
      of activities, Part A: April to October, 1971.
      Geological Survey of Canada, Paper 72-1 (Pt. A).
      MAIN SUBJECT: Bedrock Geology
      OTHER SUBJECTS: Nil
      OTHER MAP SHEETS: 117A
03-0435 116H 6830 13600
JELETZKY, J.A.
1972 Stratigraphy, facies, and palaeogeography of Meso-
      zoic and Tertiary rocks of northern Yukon and north-
      west Mackenzie District, N.W.T. (NTS 107B, 106M,
      117A, 1160-N<sup>1</sup><sub>2</sub>, 116I, 116H, 116J, 116K-E<sup>1</sup><sub>2</sub>). Geologi-
      cal Survey of Canada, Open File 82.
      MAIN SUBJECT: Bedrock Geology
      OTHER SUBJECTS: Nil
      OTHER MAP SHEETS: 106M 107B 116I 116J 116K 1160 117A
```

03-0436 106L 6830 13627 JELETZKY, J.A. 1973 Stratigraphy, facies and paleogeography of Jurassic and Cretaceous rocks of northern Yukon Territory and District of Mackenzie, N.W.T. (NTS 116I, J, L, O, P and 117A). Geological Survey of Canada, Open File 177. MAIN SUBJECT: Bedrock Geology OTHER SUBJECTS: Nil OTHER MAP SHEETS: 116I 116J 116K 116N 1160 116P 117A 117B 03-0437 106B 6940 14100 JELETZKY, J.A. 1973 Biochronology of the marine boreal latest Jurassic, Berriasian and Valanginian in Canada. Pages 41-80 In Casey, R., and P.F. Rawson (Eds.). The Boreal Lower Cretaceous; the proceedings of an international symposium organized by Queen Mary College (Univ. of London) and the Institute of Geological Sciences, 17-30 Sept. 1972. Geological Journal, Special Issue 5. MAIN SUBJECT: Bedrock Geology OTHER SUBJECTS: Ni1 OTHER MAP SHEETS: 106C 106D 106E 106F 106K 106L 116A 116B 116C 116F 116G 116H 116I 116J 116K 116N 116O 116P 117A 117B 117C 117D 03-0438 106E 6830 13627 JELETZKY, J.A. 1974 Jurassic and Lower Cretaceous palaeogeography and depositional tectonics of Porcupine Plateau and adjacent areas of northern Yukon Territory and Mackenzie District, Northwest Territories. Geological Survey of Canada, Open File 203. MAIN SUBJECT: Bedrock Geology Ni1 OTHER SUBJECTS: OTHER MAP SHEETS: 106F 106K 106L 116F 116G 116H 116I 116J 116K 116N 1160 116P 117A 03-0439 1161 6830 13600 JELETZKY, J.A. 1974 Stratigraphy, facies, and palaeogeography of Jurassic and Cretaceous rocks of northern Yukon and District of Mackenzie, (NTS 116I, 116J, 1160, 116P, 117A). Page 393 In Report of activities, Part A: April to October, 1973. Geological Survey of Canada, Paper 74-1 (Pt. A). MAIN SUBJECT: Bedrock Geology OTHER SUBJECTS: Nil OTHER MAP SHEETS: 116J 1160 116P 117A

03-0440 106K 6830 13627 JELETZKY, J.A. 1974 Contribution to the Jurassic and Cretaceous geology of northern Yukon Territory and District of Mackenzie, Northwest Territories. Geological Survey of Canada, Paper 74-10. MAIN SUBJECT: Bedrock Geology OTHER SUBJECTS: Nil OTHER MAP SHEETS: 106L 116I 116J 116K 116N 1160 116P 117A 117B 03-0441 105F 6430 13800 KEELE, J. 1909 Explorations on the Pelly, Ross and Gravel Rivers, in the Yukon and Northwest Territories. Geological Survey Branch, Summary Report for 1908. MAIN SUBJECT: Bedrock Geology OTHER SUBJECTS: Quaternary Geoscience/Industrial Surficial Deposits 105G 105H 105I 105J 105K 105N 1050 OTHER MAP SHEETS: 105P 106B 106C 03-0442 105F 6430 13800 KEELE, J. 1910 A reconnaissance across the Mackenzie Mountains on the Pelly, Ross and Gravel Rivers, Yukon, and Northwest Territories. Canada, Dept. of Mines, Geological Survey Branch, Publication No. 1097 (Including Map 1099). MAIN SUBJECT: Bedrock Geology OTHER SUBJECTS: Meterology/Quaternary Geoscience/ Economic Minerals/Forestry/Ungulates/ Furbearers and Large Carnivores OTHER MAP SHEETS: 105G 105H 105I 105J 105K 105N 1050 105P 106B 106C 03-0443 106E 6940 14100 KNIPPING, H.D. 1960 Late Paleozoic orogeny - north Yukon. In Frontiers of exploration in Canada. Preprint for A.A.P.G. -A.S.P.G. Regional Meeting, held in Banff, Alta., May 25-28. MAIN SUBJECT: Bedrock Geology OTHER SUBJECTS: Nil OTHER MAP SHEETS: 106F 106K 106L 116F 116G 116H 116I 116J 116K 116N 1160 116P 117A 117B 117C 117D

03-0444 105D 6100 13400 LEAMING, S.F. 1973 Mineral occurrences, British Columbia and Yukon. Page 290 In Report of activities, Part A: April to October 1972. Geological Survey of Canada, Paper 73-1 (Pt. A). MAIN SUBJECT: Bedrock Geology OTHER SUBJECTS: Nil OTHER MAP SHEETS: Nil 03-0445 105B 6700 13515 LEBLANC, G., R.J. WETMILLER 1974 Earthquake hazard along proposed Mackenzie Valley pipeline routes. Div. of Seismology, Earth Physics Br., Dept. of Energy, Mines and Resources. Environmental-Social Committee, Northern Pipelines, Task Force on Northern Oil Development, Report No. 74-37, Ottawa. MAIN SUBJECT: Bedrock Geology OTHER SUBJECTS: Nil OTHER MAP SHEETS: 105G 105J 106E 106F 106K 106L 115G 115J 03-0446 ALL 6940 14100 LEBLANC, G., R.J. WETMILLER 1974 An evaluation of seismological data available for the Yukon Territory and the Mackenzie Valley. Canadian Journal of Earth Sciences 11(10):1435-1454. MAIN SUBJECT: Bedrock Geology OTHER SUBJECTS: Nil OTHER MAP SHEETS: ALL 106C 106D 106E 106F 106K 106L 116A 116H 116I 03-0447 105D 6500 13800 LE COUTEUR, P.C., D.J. TEMPELMAN-KLUIT 1976 Rb/Sr ages and a profile of initial Sr^{87}/Sr^{86} ratios for plutonic rocks across the Yukon Crystalline Terrane. Canadian Journal of Earth Sciences 13(2):319-330. MAIN SUBJECT: Bedrock Geology OTHER SUBJECTS: Nil OTHER MAP SHEETS: 105E 115A 115F 115G 115H 115I 115J 115K 115N 1150 115P 116B 116C

03-0448 105E 6200 13400 LEES, E.J. 1934 Geology of the Laberge area, Yukon. Transactions, Royal Canadian Institute 20(1). Toronto, Ont. MAIN SUBJECT: Bedrock Geology OTHER SUBJECTS: Nil OTHER MAP SHEETS: Nil 03-0449 106B 6940 14100 LENZ, A.C. 1972 Ordovician to Devonian history of northern Yukon and adjacent District of Mackenzie. Bulletin of Canadian Petroleum Geology 20:321-361. MAIN SUBJECT: Bedrock Geology OTHER SUBJECTS: Nil OTHER MAP SHEETS: 106C 106D 106E 106F 106K 106L 116A 116B 116C 116F 116G 116H 116I 116J 116K 116N 1160 116P 117A 117B 117C 117D 03-0450 095E 6200 12800 LUDVIGSEN. R. 1974 Ordovician formations and faunas, southern Mackenzie Mountains. Dept. of Geology, University of Western Ontario. Paper prepared for Dept. of Indian Affairs and Northern Development. 76 pp. MAIN SUBJECT: Bedrock Geology OTHER SUBJECTS: Nil OTHER MAP SHEETS: 105H 03-0451 106E 6940 14100 MARTIN, L.J. 1957 Stratigraphy and depositional tectonics of the North Yukon - Lower Mackenzie area. Ph.D. thesis, Northwestern University. MAIN SUBJECT: Bedrock Geology OTHER SUBJECTS: Nil OTHER MAP SHEETS: 106F 106K 106L 116F 116G 116H 116I 116J 116K 116N 1160 116P 117A 117B 117C 117D 03-0452 106E 6940 14100 MARTIN, L.J. 1959 Stratigraphy and depositional tectonics of north Yukon - Lower Mackenzie area, Canada. American Association of Petroleum Geologists 43(10):2399-2455. MAIN SUBJECT: Bedrock Geology OTHER SUBJECTS: Quaternary Geoscience OTHER MAP SHEETS: 106 F 106 K 106 L 116 F 116 G 116 H 116 I 116J 116K 116N 1160 116P 117A 117B 117C 117D

03-0453 106E 6940 14100 MARTIN, L.J. 1961 Tectonic framework of Northern Canada. Pages 442-457 In Raasch, G.O. (Ed.). Geology of the Arctic, Vol. II. Proceedings of the 1st International Symposium on Arctic Geology, Alberta Society of Petroleum Geologists. University of Toronto Press. MAIN SUBJECT: Bedrock Geology OTHER SUBJECTS: Nil 106F 106K 106L 116F 116G 116H 116I OTHER MAP SHEETS: 116J 116K 116N 1160 116P 117A 117B 117C 117D 03-0454 095C 6900 13627 MARTIN, L.J. 1963 Tectonics of Northern Cordillera in Canada. Pages 243-254 In Childs, O.E., and B.W. Beebe (Eds.). Backbone of the Americas: tectonic history from pole to pole; a symposium. American Association of Petroleum Geologists, Memoir 2. MAIN SUBJECT: Bedrock Geology OTHER SUBJECTS: Nil OTHER MAP SHEETS: 095D 095E 105H 105I 105J 105K 105M 105N 1050 105P 106B 106C 106D 106E 106K 106L 116A 116B 116C 116F 116G 116H 116I 116J 116K 116N 1160 116P 117A 117B 117C 117D 03-0455 116G 6800 13627 MARTIN, H.L. 1971 Upper Paleozoic stratigraphy of the Eagle Plain Basin, Yukon Territory. Geological Survey of Canada, Open File 65. MAIN SUBJECT: Bedrock Geology OTHER SUBJECTS: Oil and Gas OTHER MAP SHEETS: 116H 116I 116J 1160 116P 03-0456 116G 6800 13627 MARTIN, H.L. 1972 Upper Paleozoic stratigraphy of the Eagle Plain Basin, Yukon Territory. Geological Survey of Canada, Paper 71-14. MAIN SUBJECT: Bedrock Geology OTHER SUBJECTS: Oil and Gas OTHER MAP SHEETS: 116H 116I 116J 1160 116P 03-0457 ALL 6940 14100 MATHEWS, W.H. 1976 Later Tertiary geomorphology of the Canadian Cordillera. Page 25 In Geomorphology of the Canadian Cordillera and its bearing on mineral deposits. Cordilleran Section, Geological Association of Canada, Program and Abstracts. MAIN SUBJECT: Bedrock Geology OTHER SUBJECTS: Quaternary Geoscience OTHER MAP SHEETS: ALL

03-0458 116F 6800 13627 MOORHOUSE, M.D. 1966 Eagle Plain basin of Yukon Territory. American Association of Petroleum Geologists, 51st Annual Meeting, and Society of Economic Paleontologists and Mineralogists, 40th Annual Meeting, St. Louis, April. Abstract In American Association of Petroleum Geologists, Bulletin 50(3, Pt. 1):628(1966). MAIN SUBJECT: Bedrock Geology OTHER SUBJECTS: Oil and Gas OTHER MAP SHEETS: 116G 116H 116I 116J 116K 116N 1160 116P 03-0459 105D 6800 13627 McCONNELL, R.G. 1890 Report on an exploration in the Yukon and Mackenzie Basins, N.W.T. Geol. and Nat. Hist. Surv. Can., Annual Report 1888-89, Vol. 4 (Pt. D), pp. 5-144. MAIN SUBJECT: Bedrock Geology OTHER SUBJECTS: Meteorology/Quaternary Geoscience/ Vegetation OTHER MAP SHEETS: 105E 105L 106E 106K 106L 115I 115J 1150 116B 116H 116I 116J 1160 116P 03-0460 105J 6340 13100 McCONNELL, R.G. 1903 The Macmillan River, Yukon District. Geological Survey of Canada, Annual Report for 1902-03, Vol. XV (Pt. A), pp. 22-38 (Includes Map 805). MAIN SUBJECT: Bedrock Geology OTHER SUBJECTS: Quaternary Geoscience/Economic Minerals OTHER MAP SHEETS: 105K 105L 105M 105N 1050 115I 115P 03-0461 115B 6300 13800 McCONNELL, R.G. 1906 Headwaters of White River, Yukon. Geological Survey of Canada, Summary Report for 1905, pp. 19-26. MAIN SUBJECT: Bedrock Geology OTHER SUBJECTS: Hydrology/Quaternary Geoscience/ Vegetation OTHER MAP SHEETS: 115G 115J 03-0462 105E 6500 13400 McLEARN, F.H. 1953 Correlations of the Triassic formations of Canada. Geological Society of America Bulletin 64:1205-1228. MAIN SUBJECT: Bedrock Geology OTHER SUBJECTS: Nil OTHER MAP SHEETS: 105F 106D

03-0463 115N 6400 13800 MERTIE, J.B. 1929 The Pre-Cambrian sequence of Alaska and Yukon Territory with particular references to the Pelly gneiss. Washington Academy of Science Journal 19(13):288-289. MAIN SUBJECT: Bedrock Geology OTHER SUBJECTS: Nil OTHER MAP SHEETS: 1150 03-0464 106E 6940 14100 MOUNTJOY, E.W. 1967 Upper Cretaceous and Tertiary stratigraphy, northern Yukon Territory and northwestern District of Mackenzie. Geological Survey of Canada, Paper 66-16. MAIN SUBJECT: Bedrock Geology OTHER SUBJECTS: Economic Minerals OTHER MAP SHEETS: 106L 116F 116G 116H 116I 116J 116K 116N 116O 116P 117A 117B 117C 117D 03-0465 106L 6900 13730 MOUNTJOY, E.W. 1970 Mesozoic stratigraphy, sedimentology and paleogeography of northern Yukon, Canada. American Association of Petroleum Geologists, Bulletin 54(12):2497. MAIN SUBJECT: Bedrock Geology OTHER SUBJECTS: Nil OTHER MAP SHEETS: 116I 116P 117A 03-0466 115A 6300 14100 MULLER, J.E. 1958 Tectonics of the Shakwak lineament, southwest Yukon and eastern Alaska. Geological Society of America Bulletin 69(12 Pt. 2):1619-1620. MAIN SUBJECT: Bedrock Geology OTHER SUBJECTS: Nil OTHER MAP SHEETS: 115B 115C 115F 115G 115H 115K 03-0467 116N 6940 14100 MYHR, D.W., F.G. YOUNG 1975 Lower Cretaceous (Neocomian) sandstone sequence of Mackenzie Delta and Richardson Mountains area. Pages 247-266 In Report of activities, Part C. Geological Survey of Canada, Paper 75-1 (Pt. C). MAIN SUBJECT: Bedrock Geology OTHER SUBJECTS: Nil OTHER MAP SHEETS: 1160 116P 117A 117B 117C 117D

03-0468 106E 6940 14100 NELSON, S.J. 1961 Permo-Carboniferous of the northern Yukon Territory. Journal of the Alberta Society of Petroleum Geoloqists 9(1):1-9. MAIN SUBJECT: Bedrock Geology OTHER SUBJECTS: Nil OTHER MAP SHEETS: 106F 106K 106L 116F 116G 116H 116I 116J 116K 116N 1160 116P 117A 117B 117C 117D 03-0469 106E 6940 14100 NELSON. S.J. 1962 Horridonid brachiopods as horizon indicators, Permo-Pennsylvanian of the Yukon Territory. Journal of the Alberta Society of Petroleum Geologists 10(4): 192-197. MAIN SUBJECT: Bedrock Geology OTHER SUBJECTS: Nil OTHER MAP SHEETS: 106F 106K 106L 116F 116G 116H 116I 116J 116K 116N 1160 116P 117A 117B 117C 117D 03-0470 105D 6100 13400 NEVIN, A.E., T.L. SADLER-BROWN 1973 Exploration and economic potential of geothermal steam in Western Canada. Canadian Institute of Mining and Metallurgy, Bulletin 76(740):77-81. MAIN SUBJECT: Bedrock Geology OTHER SUBJECTS: Nil OTHER MAP SHEETS: Nil 03-0471 106E 6900 13627 NORFORD, B.S. 1964 Reconnaissance of the Ordovician and Silurian rocks of northern Yukon Territory. Geological Survey of Canada, Paper 63-39. MAIN SUBJECT: Bedrock Geology OTHER SUBJECTS: 0il and Gas OTHER MAP SHEETS: 106F 106L 116B 116F 116G 116H 116I 116J 116K 116N 1160 116P 117A 03-0472 106E 6940 14100 NORRIS, D.K., et al. 1963 Geology, northern Yukon Territory and northwestern District of Mackenzie. Geological Survey of Canada, Preliminary Map 10-1963. MAIN SUBJECT: Bedrock Geology OTHER SUBJECTS: 011 and Gas OTHER MAP SHEETS: 106F 106K 106L 116F 116G 116H 116I 116J 116K 116N 1160 116P 117A 117B 117C 117D

03-0473 106E 6940 14100 NORRIS, D.K. 1963 Operation Porcupine. Pages 17-19 In Summary of research: Field, 1962. Geological Survey of Canada, Paper 63-1. MAIN SUBJECT: Bedrock Geology OTHER SUBJECTS: Nil OTHER MAP SHEETS: 106F 106K 106L 107C 107D 107E 107F 116F 116G 116H 116I 116J 116K 116N 1160 116P 117A 117B 117C 03-0474 106E 6940 14100 NORRIS, A.W. 1965 Reconnaissance Devonian stratigraphy of the northern Yukon Territory and northwestern District of Mackenzie. Pages 78-79 In Report of activities, Part II. Geological Survey of Canada, Paper 65-2. MAIN SUBJECT: Bedrock Geology OTHER SUBJECTS: Nil OTHER MAP SHEETS: 106F 106K 106L 116F 116G 116H 116I 116J 116K 116N 1160 116P 117A 117B 117C 117D 03-0475 106E 6940 14100 NORRIS, D.K., A. LAROCHELLE 1967 Tectonic analysis of the Northern Cordillera. Pages 44-45 In Report of activities, Part A: May to October, 1966. Geological Survey of Canada, Paper 67-1 (Pt. A). MAIN SUBJECT: Bedrock Geology OTHER SUBJECTS: Nil OTHER MAP SHEETS: 106F 106K 106L 116F 116G 116H 116I 116J 116K 116N 1160 116P 117A 117B 117C 117D 03-0476 106E 6900 13600 NORRIS. A.W. 1967 Devonian of northern Yukon Territory and adjacent District of Mackenzie. Pages 753-780 In Proceedings, International Symposium on the Devonian System, Vol. 1. Alberta Society of Petroleum Geologists. MAIN SUBJECT: Bedrock Geology OTHER SUBJECTS: Nil 106F 106K 106L 116F 116G 116H 116I OTHER MAP SHEETS: 116J 116K 116N 1160 116P 117A 117B

03-0477 106E 6800 13600 NORRIS, A.W. 1968 Reconnaissance Devonian stratigraphy of northern Yukon Territory and northwestern District of Mackenzie. Geological Survey of Canada, Paper 67-53. MAIN SUBJECT: Bedrock Geology OTHER SUBJECTS: Nil OTHER MAP SHEETS: 106F 106K 106L 116F 116G 116H 116I 116J 116K 116N 1160 116P 03-0478 106B 6940 14100 NORRIS, D.K. 1969 Structural studies in eastern and northern Cordillera of Canada (82G, H, J, O; 106, 107, 116, 117). Pages 241-242 In Report of activities, Part A: April to October, 1968. Geological Survey of Canada, Paper 69-1 (Pt. A). MAIN SUBJECT: Bedrock Geology OTHER SUBJECTS: Nil OTHER MAP SHEETS: 106C 106D 106E 106F 106K 106L 116A 116B 116C 116F 116G 116H 116I 116J 116K 116N 1160 116P 117A 117B 117C 117D 03-0479 106E 6940 14100 NORRIS, A.W. 1971 Devonian biostratigraphy of northern Yukon Territory and adjacent District of Mackenzie. Page 61 In Report of activities, Part A: April to October, 1970. Geological Survey of Canada, Paper 71-1 (Pt. A). MAIN SUBJECT: Bedrock Geology OTHER SUBJECTS: Nil **OTHER MAP SHEETS:** 106 F 106K 106L 116F 116G 116H 116I 116J 116K 116N 1160 116P 117A 117B 117C 117D 03-0480 106E 6940 14100 NORRIS, D.K. 1971 Tectonic complex, northern Yukon Territory and western District of Mackenzie, Canada. Geological Society of America, Abstracts with Programs 3(6):398-399. MAIN SUBJECT: Bedrock Geology OTHER SUBJECTS: Nil OTHER MAP SHEETS: 106F 106K 106L 116F 116G 116H 116I 116J 116K 116N 1160 116P 117A 117B 117C 117D

03-0481 116N 6940 14100 NORRIS, D.K. 1972 Tectonic styles of northern Yukon Territory and northwestern District of Mackenzie. Geological Survey of Canada, Open File 102. MAIN SUBJECT: Bedrock Geology OTHER SUBJECTS: Nil OTHER MAP SHEETS: 1160 116P 117A 117B 117C 117D 03-0482 1068 6940 14100 NORRIS, D.K. 1972 En echelon folding in the northern Cordillera of Canada. Bulletin of Canadian Petroleum Geology 20(3): 634-642. MAIN SUBJECT: Bedrock Geology OTHER SUBJECTS: Nil 106C 106D 106E 106F 106K 106L 116A OTHER MAP SHEETS: 116B 116C 116F 116G 116H 116I 116J 116K 116N 1160 116P 117A 117B 117C 117D 03-0483 116N 6940 14100 NORRIS, D.K. 1972 Structural and stratigraphic studies in the tectonic complex of northern Yukon Territory, north of Porcupine River. Pages 91-99 In Report of activities, Part B: November 1971 to March 1972. Geological Survey of Canada, Paper 72-1 (Pt. B). MAIN SUBJECT: Bedrock Geology OTHER SUBJECTS: Nil OTHER MAP SHEETS: 1160 116P 117A 117B 117C 117D 03-0484 116N 6940 14100 NORRIS, D.K. 1973 Tectonic styles of northern Yukon Territory and northwestern District of Mackenzie, Canada. Pages 23-40 In Pitcher, M.G. (Ed.). Arctic Geology. American Association of Petroleum Geologists, Tulsa. MAIN SUBJECT: Bedrock Geology OTHER SUBJECTS: Nil OTHER MAP SHEETS: 1160 116P 117A 117B 117C 117D 03-0485 106B 6940 14100 NORRIS, D.K. 1973 The structural geometry and geological history of the northern Canadian Cordillera. Geological Survey of Canada, Open File 149. MAIN SUBJECT: Bedrock Geology OTHER SUBJECTS: Nil 106C 106D 106E 106F 106K 106L 115P OTHER MAP SHEETS: 116A 116B 116C 116F 116G 116H 116I 116J 116K 116N 1160 116P 117A 117B 117C 117D

03-0486 106F 6937 14000 NORRIS, D.K. 1973 Structural and stratigraphic studies in the northern Canadian Cordillera. Geological Survey of Canada, Open File 175, pp. 27-36. MAIN SUBJECT: Bedrock Geology OTHER SUBJECTS: Economic Minerals/Oil and Gas OTHER MAP SHEETS: 106L 116F 116G 116I 116N 1160 116P 117D 03-0487 105A 6200 13000 TEMPELMAN-KLUIT, D.J. 1976 Stratigraphic and structural studies in the Pelly Mountains, Yukon Territory. Pages 97-106 In Report of activities, Part A. Geological Survey of Canada, Paper 76-1A. MAIN SUBJECT: Bedrock Geology OTHER SUBJECTS: Nil OTHER MAP SHEETS: 105B 105C 105D 105E 105F 105G 105K 105L 115A 115G 115H 115I 115J 115K 115N 1150 115P 116A 116B 116C 03-0488 106E 6940 14100 NORRIS, D.K. 1974 Structural geometry and geological history of the northern Canadian Cordillera. Pages 18-45 In Wren, A.E., and R.B. Cruz (Eds.). Proceedings, 1973 National Convention, Calgary, Alberta. Canadian Society of Exploration Geophysicists, Calgary, Alta. MAIN SUBJECT: Bedrock Geology OTHER SUBJECTS: Nil OTHER MAP SHEETS: 106F 106K 106L 116F 116G 116H 116I 116J 116K 116N 1160 116P 117A 117B 117C 117D 03-0489 106K 6700 13200 NORRIS, D.K. 1976 Geological maps of Northwest Territories and Yukon Territory - Martin House (106K); Trail River (106L), Fort McPherson (106M) and Arctic River 106N. Scale 1:250,000. Geological Survey of Canada, Open File 303. 15 pp., 4 Maps. MAIN SUBJECT: Bedrock Geology OTHER SUBJECTS: Nil OTHER MAP SHEETS: 106L 106M 106N

03-0490 106E 6940 14100 NORRIS, D.K. n.d. Geological map of the northern Yukon, scale 1:500,000. Geological Survey of Canada, Open File Report (to be released in late 1976). MAIN SUBJECT: Bedrock Geology OTHER SUBJECTS: Nil OTHER MAP SHEETS: 106F 106K 106L 116F 116G 116H 116I 116J 116K 116N 1160 116P 117A 117B 117C 117D 03-0491 1050 6427 13122 FRITZ, W.H. 1976 Ten stratigraphic sections from the Lower Cambrian Sekuri Formation, Mackenzie Mountains, Northwestern Canada. Geological Survey of Canada, Open File No. 346. 98 pp. + Figures. MAIN SUBJECT: Bedrock Geology OTHER SUBJECTS: Nil OTHER MAP SHEETS: 106B 03-0492 1161 6900 13730 OWENS, B., M. STREEL 1970 Palynology of the Devonian-Carboniferous boundary. Pages 113-120 In Colloque sur la stratigraphie du Carbonifere. Liege, Belgium, Liege University Press. MAIN SUBJECT: Bedrock Geology OTHER SUBJECTS: Nil OTHER MAP SHEETS: 116P 117A 03-0493 105B 6500 13226 PARLIAMENT, J.H. 1945 The composition, distribution and age of the intrusive rocks of the Yukon. B.A.Sc. thesis, Dept. of Geology, University of British Columbia, Vancouver. MAIN SUBJECT: Bedrock Geology OTHER SUBJECTS: Nil 105C 105D 105E 105F 105K 105L 105M OTHER MAP SHEETS: 105N 106C 106D 115A 115F 115G 115H 115I 115J 115K 1150 115P 03-0494 105M 6400 13400 PARRY, E.J. 1942 A geological reconnaissance of a portion of the Yukon plateau between 63° and 64° North Latitude. B.A. thesis, Dept. of Geology, University of British Columbia. MAIN SUBJECT: Bedrock Geology OTHER SUBJECTS: Nil OTHER MAP SHEETS: 1150 115P

03-0495 106C 6800 13627 PERRY, D.G. 1971 Age and faunas of the Ogilvie Formation (Devonian), northern Yukon. M.Sc. thesis, University of Western Ontario. MAIN SUBJECT: Bedrock Geology OTHER SUBJECTS: Nil OTHER MAP SHEETS: 106D 106E 106F 116A 116B 116C 116F 116G 116H 116I 116J 116K 1160 116P 03-0496 106C 6800 13627 PERRY, D.G., et al. 1974 Age of the Ogilvie Formation (Devonian), Northern Yukon: based primarily on the occurrence of brachiopods and conodonts. Canadian Journal of Earth Sciences 11(8):1055-1097. MAIN SUBJECT: Bedrock Geology OTHER SUBJECTS: Nil OTHER MAP SHEETS: 106D 106E 106F 116A 116B 116C 116F 116G 116H 116I 116J 116K 1160 116P 03-0497 116N 6800 13600 PETITOT, E. 1875 Géographie de l'Athabaskaw - Mackenzie et des grands lacs du Bassin Artique. Bull. Soc. de Géog., sixième serie, Tome 10: 5-42, 126-183, 242-290. MAIN SUBJECT: Bedrock Geology OTHER SUBJECTS: Nil OTHER MAP SHEETS: 1160 116P 03-0498 095C 6900 13730 ROSS, R.J., JR. 1961 Distribution of Ordovician graptolites in eugeosynclinal facies in western North America and its paleographic implications. American Association of Petroleum Geologists, Bulletin 45(3):330-331. MAIN SUBJECT: Bedrock Geology OTHER SUBJECTS: Nil OTHER MAP SHEETS: 095D 105F 105J 105K 106K 106L 116F 116G 116I 116P 117A 03-0499 105D 6441 14100 RUSSELL, I.C. 1889 Notes on the surface geology of Alaska. Geological Society of America, Bulletin 1:99-162. MAIN SUBJECT: Bedrock Geology OTHER SUBJECTS: Nil OTHER MAP SHEETS: 105E 115H 115I 1150 115P 116B 116C

03-0500 0950 6237 14100 SABINA, A.P. 1972 Mineral collecting areas along the Alaska Highway. Pages 237-238 In Report of activities, Part A: April to October, 1971. Geological Survey of Canada, Paper 72-1 (Pt. A). MAIN SUBJECT: Bedrock Geology OTHER SUBJECTS: Tourism and Recreation/Historic Resources **OTHER MAP SHEETS:** 105A 105B 105C 105D 115A 115B 115F 115G 115K 03-0501 117A 7030 13600 SHEARER, J.M. 1972 Geological structure of the Mackenzie Canyon area of the Beaufort Sea. Pages 179-180 In Report of activities, Part A: April to October, 1971. Geological Survey of Canada, Paper 72-1 (Pt. A). MAIN SUBJECT: Bedrock Geology OTHER SUBJECTS: Nil OTHER MAP SHEETS: 117D 117E 03-0502 117A 7000 13600 SOBCZAK, L.W. 1975 Gravity and deep structure of the Continental margin of Banks Island and Mackenzie Delta. Canadian Journal of Earth Sciences 12(3):378-394. MAIN SUBJECT: Bedrock Geology OTHER SUBJECTS: Nil OTHER MAP SHEETS: 117B 117C 117D 03-0503 1058 6500 13800 SOUTHER, J.G. 1970 Volcanism and its relationship to recent crustal movements in the Canadian Cordillera. Canadian Journal of Earth Sciences 7(2, Pt. 2):553-568. MAIN SUBJECT: Bedrock Geology OTHER SUBJECTS: Quaternary Geoscience 105C 105D 105E 105F 105G 105K 105L OTHER MAP SHEETS: 115A 115B 115C 115F 115G 115H 115I 115J 115K 115N 1150 115P 116B 116C 03-0504 ALL 6700 14100 SPURR, J.E., H.B. GOODRICH 1898 Geology of the Yukon gold district. U.S. Geological Survey, 18th Annual Report (Part III), pp. 87-392. MAIN SUBJECT: Bedrock Geology OTHER SUBJECTS: Quaternary Geoscience/Economic Minerals OTHER MAP SHEETS: ALL 1150 116C

03-0505 105D 6215 14100 ST. AMAND, P. 1957 Geological and geophysical synthesis of the tectonics of portions of British Columbia, the Yukon Territory, and Alaska. Geological Society of America, Bulletin 68:1343-1370. MAIN SUBJECT: Bedrock Geology OTHER SUBJECTS: Nil OTHER MAP SHEETS: 115A 115B 115C 115F 115G 115K 03-0506 095B 6100 12200 STOTT, D.F. 1960 Cretaceous rocks in the region of Liard and Mackenzie Rivers, Northwest Territories. Geological Survey of Canada, Bulletin 63. MAIN SUBJECT: Bedrock Geology OTHER SUBJECTS: Nil OTHER MAP SHEETS: 095C 03-0507 117A 7000 13627 STURMAN, B.D., J.A. MANDARINO 1975 Phosphate minerals from the Yukon Territory, Canada. Pages 865-866 In Abstracts with Programs. Geological Society of America, North Central Section 7(6). MAIN SUBJECT: Bedrock Geology OTHER SUBJECTS: Nil OTHER MAP SHEETS: Nil 03-0508 105A 6940 14100 TANNER, J.G., R.A. GIBB 1971 Gravity measurements in Canada, January 1, 1967 to December 31, 1970. Dept. of Energy, Mines and Resources, Earth Physics Branch, Publication 42(2): 25-46. MAIN SUBJECT: Bedrock Geology OTHER SUBJECTS: Nil OTHER MAP SHEETS: 105B 105C 105D 105E 105H 105K 105L 106K 106L 115A 115B 115G 115I 115J 1150 115P 116B 117A 117C 117D 03-0509 115H 6400 14000 TEMPELMAN-KLUIT, D.J. 1971 Operation Snag, Yukon Territory. Page 34 In Report of activities, Part A: April to October, 1970. Geological Survey of Canada, Paper 71-1 (Pt. A). MAIN SUBJECT: Bedrock Geology OTHER SUBJECTS: Nil OTHER MAP SHEETS: 115J 115K 115N

03-0510 095C 6400 13047 TEMPELMAN-KLUIT, D.J. 1972 Regional geology. Proceedings of the 4th Northern Resources Conference, Whitehorse, pp. 91-94. MAIN SUBJECT: Bedrock Geology OTHER SUBJECTS: Nil OTHER MAP SHEETS: 095D 095E 105A 105B 105C 105D 105E 105F 105G 105H 105I 105J 105K 105L 105M 105N 1050 105P 115A 115B 115C 115F 115G 115H 115I 115J 115K 115N 1150 115P 03-0511 115H 6400 14000 TEMPELMAN-KLUIT, D.J. 1972 Operation Snag - Yukon. Pages 36-38 In Report of activities, Part A: April to October, 1971. Geological Survey of Canada, Paper 72-1 (Pt. A). MAIN SUBJECT: Bedrock Geology OTHER SUBJECTS: Economic Minerals OTHER MAP SHEETS: 115J 115K 115N 03-0512 105L 6400 14000 TEMPELMAN-KLUIT, D.J. 1973 Operation Snag - Yukon. Pages 48-49 In Report of activities, Part A: April to October, 1972. Geological Survey of Canada, Paper 73-1 (Pt. A). MAIN SUBJECT: Bedrock Geology OTHER SUBJECTS: Economic Minerals OTHER MAP SHEETS: 115H 115I 115J 115K 115N 03-0513 115I 6300 13600 TEMPELMAN-KLUIT, D.J. 1974 Carmacks, Yukon Territory. Geological Survey of Canada, Open File 237, pp. 1-2. MAIN SUBJECT: Bedrock Geology OTHER SUBJECTS: Economic Minerals OTHER MAP SHEETS: Nil 03-0514 105A 6400 13800 TEMPELMAN~KLUIT, D.J., R.K. WANLESS 1975 Potassium-argon age determinations of metamorphic and plutonic rocks in the Yukon Crystalline Terrane. Canadian Journal of Earth Sciences 12(11):1895-1909. MAIN SUBJECT: Bedrock Geology OTHER SUBJECTS: Nil OTHER MAP SHEETS: 105B 105C 105D 105E 105F 105G 105K 105L 105M 115A 115B 115F 115G 115H 115I 115J 115K 115N 1150 115P 116B 116C

03-0515 1151 6300 13600 TEMPELMAN-KLUIT, D.J. 1975 Carmacks map-area, Yukon Territory. Pages 41-44 In Report of activities, Part A: April to October 1974. Geological Survey of Canada, Paper 75-1 (Pt. A). MAIN SUBJECT: Bedrock Geology OTHER SUBJECTS: Economic Minerals OTHER MAP SHEETS: Nil 03-0516 115J 6354 14051 WANLESS, R.K., TEMPELMAN-KLUIT, D.J. n.d. Paleozoic zircon age for the Pelly Gneiss in the Yukon Crystalline Terrane. Canadian Journal of Earth Sciences (In Press). MAIN SUBJECT: Bedrock Geology OTHER SUBJECTS: Nil OTHER MAP SHEETS: 115N 03-0517 105A 6400 13800 TEMPELMAN-KLUIT, D.J. n.d. The Yukon Crystalline Terrane - enigma in the Canadian Cordillera. Geological Society of America, Bulletin. (In Press). MAIN SUBJECT: Bedrock Geology OTHER SUBJECTS: Nil OTHER MAP SHEETS: 105B 105C 105D 105E 105F 105G 105K 105L 105M 115A 115B 115F 115G 115H 115I 115J 115K 115N 1150 115P 116B 116C 03-0518 115A 6800 13800 TYRRELL, J.B. 1901 Summary report of the Geological Survey Department for the year 1898, by the Director. Geological Survey of Canada, Annual Report for 1898 (new series), Vol. XI (Pt. A), pp. 36-62. MAIN SUBJECT: Bedrock Geology OTHER SUBJECTS: Quaternary Geoscience OTHER MAP SHEETS: 115H 115J 115K 03-0519 1158 6100 13800 WHEELER. J.O. 1956 The Kaskawulsh area, St. Elias Mountains, Yukon Territory. Canadian Alpine Journal 39:109-111. MAIN SUBJECT: Bedrock Geology OTHER SUBJECTS: Tourism and Recreation Services OTHER MAP SHEETS: Nil

03-0520 105C 6300 13200 WHEELER, J.O. 1959 Mesozoic tectonics of central southern Yukon. Geological Association of Canada, Proceedings 11:23-44. MAIN SUBJECT: Bedrock Geology OTHER SUBJECTS: Nil OTHER MAP SHEETS: 105D 105E 105F 105K 105L 115A 115H 115I 03-0521 105C 6300 13400 WHEELER, J.O. 1961 Mesozoic tectonics of the northwestern Canadian Cordillera. Pages 128-135 In Proceedings of the 9th Pacific Science Congress, Bangkok, Thailand, Vol. 12, Geology and Geophysics. Bangkok, Secretariat, Ninth Pacific Congress. MAIN SUBJECT: Bedrock Geology OTHER SUBJECTS: Nil OTHER MAP SHEETS: 105D 105E 105F 105L 115A 115H 115I 03-0522 106C 6900 13600 YOUNG, F.G. 1971 Mesozoic stratigraphic studies, northern Yukon Territory and northwestern District of Mackenzie. Pages 245-247 In Report of activities, Part A: April to October, 1970. Geological Survey of Canada, Paper 71-1 (Pt. A). MAIN SUBJECT: Bedrock Geology OTHER SUBJECTS: Nil OTHER MAP SHEETS: 116F 116G 116J 117A 117B 03-0523 117A 6940 14100 YOUNG, F.G. 1973 Mesozoic epicontinental, flyschoid and molassoid depositional phases of Yukon's north slope. Pages 181-202 In Aitken, J.D., and D.J. Glass (Eds.). Proceedings, Symposium on the geology of the Canadian Arctic. Geological Association of Canada, and Canadian Society of Petroleum Geologists. MAIN SUBJECT: Bedrock Geology OTHER SUBJECTS: Nil OTHER MAP SHEETS: 117D 03-0524 106L 6528 13536 BERRY, W.B.N., B.S. NORFORD 1976 Early Late Cambrian dendroid graptolites from the northern Yukon. Pages 1-12 In Contributions to Canadian Paleontology. Geological Survey of Canada, Bulletin No. 256. MAIN SUBJECT: Bedrock Geology OTHER SUBJECTS: Nil OTHER MAP SHEETS: Nil

03-0525 105C 6300 13400 LEAMING, S.F. 1976 Nephrite jade occurrences in British Columbia and Yukon Territory. Pages 127-129 In Report of Activities, Part A. Geological Survey of Canada, Paper 76-1A. MAIN SUBJECT: Bedrock Geology OTHER SUBJECTS: Economic Minerals OTHER MAP SHEETS: 105D 105F 105G 105H 105K 115G 03-0526 116F 6940 14100 NORRIS, D.K. 1976 Structural and stratigraphic studies in the Northern Canadian Cordillera. Pages 457-466 In Report of activities, Part A. Geological Survey of Canada, Paper 76-1A. MAIN SUBJECT: Bedrock Geology OTHER SUBJECTS: Economic Minerals OTHER MAP SHEETS: 116K 116N 1160 117A 117B 117C 03-0527 115B 6024 13850 MILLER, M.M. 1971 Glaciological and geological investigations on the 1965 Mount Kennedy, Yukon Expedition. National Geographic Society, Research Reports, pp. 161-169. MAIN SUBJECT: Bedrock Geology OTHER SUBJECTS: Hydrology OTHER MAP SHEETS: Nil 03-0528 105K 6222 13323 LEWIS, P.F. 1976 Sulphide fabrics in the Faro zinc-lead-silver deposit, Yukon. Page 79 In Program with Abstracts, Vol. 1. Annual Meetings, Geological Association of Canada, and Mineralogical Association of Canada. MAIN SUBJECT: Bedrock Geology OTHER SUBJECTS: Economic Minerals OTHER MAP SHEETS: Nil 03-0529 105K 6222 13323 LEWIS, P.F. 1976 Geometry of the Faro zinc-lead-silver deposit, Yukon. Page 79 In Program with Abstracts, Vol. 1. Annual Meetings, Geological Association of Canada, and Mineralogical Association of Canada. MAIN SUBJECT: Bedrock Geology OTHER SUBJECTS: Economic Minerals OTHER MAP SHEETS: Nil

03-0530 105D 6100 13400 MORRISON, G.W. 1976 Granitic rocks and associated mineral deposits of the Whitehorse map-area, Yukon Territory. Page 72 In Program with Abstracts, Vol. 1. Annual Meetings, Geological Association of Canada, and Mineralogical Association of Canada. MAIN SUBJECT: Bedrock Geology OTHER SUBJECTS: Economic Minerals OTHER MAP SHEETS: Nil 03-0531 115A 6200 14100 EISBACHER, G.H. 1976 Possible dextral displacement of 300 km. along the Denali Fault: Yukon Territory and Alaska. Page 69 In Program with Abstracts, Vol. 1. Annual Meetings, Geological Association of Canada, and Mineralogical Association of Canada. MAIN SUBJECT: Bedrock Geology OTHER SUBJECTS: Nil OTHER MAP SHEETS: 115B 115C 115F 115G 115H 115J 03-0532 106F 6600 13200 YEO, G.M., G.M. YOUNG 1976 Stratigraphy, sedimentation, and geochemistry of the Rapitan Group, Yukon and Northwest Territories. Page 63 In Program with Abstracts, Vol. 1. Annual Meetings, Geological Association of Canada, and Mineralogical Association of Canada. MAIN SUBJECT: Bedrock Geology OTHER SUBJECTS: Nil OTHER MAP SHEETS: Nil 03-0533 117A 6820 13715 STURMAN, B.D., J.A. MANDARINO 1976 Baricite: a new mineral from the Yukon. Page 65 In Program with Abstracts, Vol. 1. Annual Meetings, Geological Association of Canada, and Mineralogical Association of Canada. MAIN SUBJECT: Bedrock Geology OTHER SUBJECTS: Nil OTHER MAP SHEETS: Nil 03-0534 106C 6600 13200 MORRIS, W.A. 1976 Palaeomagnetism, age and correlation of the Rapitan Formation, Mackenzie Mountains, N.W.T. Page 63 In Program with Abstracts, Vol. 1. Annual Meetings, Geological Association of Canada, and Mineralogical Association of Canada. MAIN SUBJECT: Bedrock Geology OTHER SUBJECTS: Nil OTHER MAP SHEETS: 106F

```
03-0535 105K 6222 13323
KUO, S.L., R.D. MORTON
1976 Conditions of stratiform ore deposition on the Anvil
      Range District, Yukon -- fluid inclusion and sulfur
      isotope studies. Page 56 In Program with Abstracts,
      Vol. 1. Annual Meetings, Geological Association of
      Canada, and Mineralogical Association of Canada.
      MAIN SUBJECT: Bedrock Geology
      OTHER SUBJECTS: Economic Minerals
      OTHER MAP SHEETS: Nil
03-0536 106L 6800 13600
POULTON, T.P.
1976 Major features of the biostratigraphy and stratigraphy
      of the pre-Upper Oxfordian Jurassic rocks of Northern
      Richardson Mountains. Page 45 In Program with Ab-
      stracts, Vol. 1. Annual Meetings, Geological Associa-
      tion of Canada, and Mineralogical Association of Canada.
      MAIN SUBJECT: Bedrock Geology
      OTHER SUBJECTS: Nil
      OTHER MAP SHEETS: 116I 116J 116K 116N 1160 116P 117A
03-0537 ALL 6940 14100
CHATTERTON, B.D.E.
1976 Aspects of the Lower and Middle Devonian conodont
      biostratigraphy of western Canada. Page 40 In
      Program with Abstracts, Vol. 1. Annual Meetings,
      Geological Association of Canada, and Mineralogical
      Association of Canada.
      MAIN SUBJECT: Bedrock Geology
      OTHER SUBJECTS: Nil
      OTHER MAP SHEETS: ALL
03-0538 ALL 6940 14100
PERRY, D.G., A.C. LENZ
1976 Emsian paleogeography and shelly fauna biostratigraphy
      of Arctic Canada. Page 39 In Program with Abstracts,
      Vol. 1. 1976 Annual Meetings, Geological Association
      of Canada, and Mineralogical Association of Canada.
      MAIN SUBJECT: Bedrock Geology
      OTHER SUBJECTS: Nil
      OTHER MAP SHEETS: ALL
03-0539 115H 6400 14000
CURRIE, R., D. TEMPELMAN-KLUIT
n.d. Magnetic susceptibility measurements in part of the
      Yukon Crystalline Terrane and application for inter-
      pretation of aeromagnetic maps. Geological Survey
      of Canada, Vancouver. In preparation.
      MAIN SUBJECT: Bedrock Geology
      OTHER SUBJECTS: Nil
      OTHER MAP SHEETS: 115J 115K 115N
```

03-0540 115H 6400 14000 TEMPELMAN-KLUIT, D.J., et al. n.d. Bedrock geochemistry for Snag, Stewart River and Aishihik map-areas, Yukon Territory (approx. title). Geological Survey of Canada, Paper. In preparation. MAIN SUBJECT: Bedrock Geology OTHER SUBJECTS: Nil OTHER MAP SHEETS: 115J 115K 115N 03-0541 095B 6100 12200 WEBB, J.B. 1954 Geological history of plains of western Canada. Pages 3-28 In Clark, L.M. (Ed.). Western Canada sedimentary basin -- a symposium. American Association of Petroleum Geologists. 521 pp. MAIN SUBJECT: Bedrock Geology OTHER SUBJECTS: Nil OTHER MAP SHEETS: 095C 03-0542 115A 6200 13800 DENTON, G.H., R.L. ARMSTRONG 1969 Miocene-Pliocene glaciations in southern Alaska. American Journal of Science 267(12):1121-1142. See also Icefield Ranges Research Project, scientific results, Vol. 4. American Geographical Society, Arctic Institute of North America, pp. 235-247, 1974. -MAIN SUBJECT: Bedrock Geology OTHER SUBJECTS: Nil OTHER MAP SHEETS: 115B 115C 115F 115G 03-0543 105K 6222 13323 IRVINE, W.T., et al. 1972 Geology of the Anvil Mine. Pages 20-25 In Major lead-zinc deposits of western Canada. 24th International Geological Congress, Guidebook, Field Excursion A24-C24. 36 pp. MAIN SUBJECT: Bedrock Geology OTHER SUBJECTS: Economic Minerals OTHER MAP SHEETS: Nil 03-0544 106D 6447 13514 LENZ, A.C. 1969 Preliminary submission for the Silurian-Devonian boundary stratotype, Royal Creek area, northern Yukon. Geological Newsletter, pp. 337-344. MAIN SUBJECT: Bedrock Geology OTHER SUBJECTS: Nil OTHER MAP SHEETS: Nil

03-0545 106B 6940 14100 LENZ, A.C. 1972 Ordovician to Devonian history of northern Yukon and adjacent District Mackenzie. Bulletin of Canadian Petroleum Geology 20(2):321-361. MAIN SUBJECT: Bedrock Geology OTHER SUBJECTS: Nil 106C 106D 106E 106F 106K 106L 116F OTHER MAP SHEETS: 116G 116H 116I 116J 116K 1160 116P 117A 117B 117C 117D 03-0546 ALL 6940 14100 ALBERTA SOCIETY OF PETROLEUM GEOLOGISTS 1960 Geologic map of the Arctic. Calgary, Alta. MAIN SUBJECT: Bedrock Geology OTHER SUBJECTS: Nil OTHER MAP SHEETS: ALL 03-0547 ALL 6940 14100 BAMBER, E.W., et al. 1970 Biochronology: standard of Phanerozoic Time. Pages 592-674 In Douglas, R.W. (Ed.). Geology and economic minerals of Canada. Geological Survey of Canada, Economic Geology Report No. 1. MAIN SUBJECT: Bedrock Geology OTHER SUBJECTS: Nil OTHER MAP SHEFTS: ALL 03-0548 ALL 6940 14100 BOSTOCK, H.S. 1957 Yukon Territory - selected field reports of the Geological Survey of Canada 1898-1933. Geological Survey of Canada, Memoir 284 (Including Map 1048A). MAIN SUBJECT: Bedrock Geology OTHER SUBJECTS: Economic Minerals OTHER MAP SHEETS: ALL 03-0549 ALL 6940 14100 BOSTROM, R.C. 1968 The ocean ridge system in the Northeast Pacific. Pacific Geology 1:1-21. MAIN SUBJECT: Bedrock Geology OTHER SUBJECTS: Nil OTHER MAP SHEETS: ALL

03-0550 ALL 6940 14100 COCKFIELD, W.E. 1953 Structural features of the Canadian Cordilleran region. Pages 115-128 In Proceedings of the 7th Pacific Science Congress held in New Zealand, Feb. 2 - Mar. 4, 1949. Volume 2, Geology. Wellington, Harry H. Tombs Ltd., 1953. MAIN SUBJECT: Bedrock Geology OTHER SUBJECTS: Nil OTHER MAP SHEETS: ALL 03-0551 ALL 6940 14100 JACKSON, D.E. 1965 Litho- and chrono-stratigraphic units in the graptolitic facies of the Cordillera and Arctic Archipelago. Royal Society of Canada, Meeting, Vancouver, June. MAIN SUBJECT: Bedrock Geology OTHER SUBJECTS: Nil OTHER MAP SHEETS: ALL 03-0552 ALL 6940 14100 DAWSON, G.M. 1903 Summary report of the Geological Survey Department for the year 1900 by the Director. Pages 1A-37A, 185A In Annual Report (New Series), Vol. 13 (Part A). Geological Survey of Canada, Publication No. 830. MAIN SUBJECT: Bedrock Geology OTHER SUBJECTS: Quaternary Geoscience/Economic Minerals OTHER MAP SHEETS: ALL 03-0553 ALL 6940 14100 DERCOURT, J. 1972 The Canadian Cordillera, the Hellenides, and the seafloor spreading theory. Canadian Journal of Earth Sciences 9(6):709-743. MAIN SUBJECT: Bedrock Geology OTHER SUBJECTS: Nil OTHER MAP SHEETS: ALL 03-0554 ALL 6940 14100 DOUGLAS, R.J.W., B. McLEAN (COMPILERS) 1963 Geology, Yukon Territory and Northwest Territories. Geological Survey of Canada, Preliminary Map 30-1963. MAIN SUBJECT: Bedrock Geology OTHER SUBJECTS: Nil OTHER MAP SHEETS: ALL

03-0555 ALL 6940 14100 DOUGLAS, R.J.W. 1963 Geology and petroleum potentialities of northern Canada. Sixth World Petroleum Congress, Frankfurt am Main, 19-26 June, 1963, pp. 1-52. See also Geological Survey of Canada, Paper 63-31. MAIN SUBJECT: Bedrock Geology OTHER SUBJECTS: 0il and Gas OTHER MAP SHEETS: ALL 03-0556 ALL 6940 14100 DOUGLAS, R.J.W. (COMPILER) 1969 Geological map of Canada. Geological Survey of Canada, Map 1250A. MAIN SUBJECT: Bedrock Geology OTHER SUBJECTS: Nil OTHER MAP SHEETS: ALL 03-0557 ALL 6940 14100 DOUGLAS, R.J.W., et al. 1970 Geology of western Canada. Pages 366-488 In Douglas, R.J.W. (Ed.). Geology and economic minerals of Canada. Geological Survey of Canada, Economic Geology Report No. 1. MAIN SUBJECT: Bedrock Geology OTHER SUBJECTS: Nil OTHER MAP SHEETS: ALL 106E 106F 106K 106L 116H 116I 03-0558 ALL 6940 14100 DOWLING, D.B. 1922 Geological structure of the Mackenzie River region. Geological Survey of Canada, Summary Report for 1921 (Pt. B), pp. 79-90 (Includes Map 1585). MAIN SUBJECT: Bedrock Geology OTHER SUBJECTS: Nil OTHER MAP SHEETS: ALL 03-0559 ALL 6940 14100 GABRIELSE, H. 1967 Tectonic evolution of the northern Canadian Cordillera. Canadian Journal of Earth Sciences 4:271-298. MAIN SUBJECT: Bedrock Geology OTHER SUBJECTS: Nil OTHER MAP SHEETS: ALL

03-0560 ALL 6940 14100 HAITES, T.B. 1960 Transcurrent faults in Western Canada. Journal of the Alberta Society of Petroleum Geologists 8(2):33-77. MAIN SUBJECT: Bedrock Geology OTHER SUBJECTS: Nil OTHER MAP SHEETS: ALL 03-0561 ALL 6940 14100 HASEGAWA, H.S. 1974 A theoretical evaluation of design ground seismic motions for pipelines in the Yukon Territory and Mackenzie Valley. Canada, Dept. of Energy, Mines and Resources, Earth Physics Branch, Publication 44(12): 261-271. MAIN SUBJECT: Bedrock Geology OTHER SUBJECTS: Nil OTHER MAP SHEETS: ALL 03-0562 ALL 6940 14100 JACKSON, D.E. 1966 Graptolitic species of the Canadian Cordillera and Arctic Archipelago: a review. Bulletin of Canadian Petroleum Geology 14(4):469-485. MAIN SUBJECT: Bedrock Geology OTHER SUBJECTS: Nil OTHER MAP SHEETS: ALL 03-0563 ALL 6940 14100 LATHRAM, E.H. 1972 Interpretation of lineaments observed on a 1971 satellite photograph of Alaska and western Canada. Science 175:1423-1427. See also Proceedings, Geological Association of Canada 25:13. MAIN SUBJECT: Bedrock Geology. OTHER SUBJECTS: Nil OTHER MAP SHEETS: ALL 03-0564 ALL 6940 14100 MEIDLER, S.S. 1962 Seismic activity in the Canadian Arctic 1899-1955. Dominion Observatory, Seis. Ser. 1961-4. 9 pp. MAIN SUBJECT: Bedrock Geology OTHER SUBJECTS: Nil OTHER MAP SHEETS: ALL

03-0565 ALL 6940 14100 MILNE, W.G. 1956 Seismic activity in Canada, west of the 113th meridian 1841-1951. Dominion Observatory, Publ. 18:119-146. MAIN SUBJECT: Bedrock Geology OTHER SUBJECTS: Nil OTHER MAP SHEETS: ALL 03-0566 ALL 6940 14100 MILNE, W.G. 1967 Earthquake epicenters and strain release in Canada. Canadian Journal of Earth Sciences 4(5):797-814. MAIN SUBJECT: Bedrock Geology OTHER SUBJECTS: Nil OTHER MAP SHEETS: ALL 03-0567 ALL 6940 14100 MILNE, W.G., A.G. DAVENPORT 1969 Distribution of earthquake risk in Canada. Seis. Soc. Amer. Bull. 59:729-754. MAIN SUBJECT: Bedrock Geology OTHER SUBJECTS: Nil OTHER MAP SHEETS: ALL 03-0568 ALL 6940 14100 MILNE, W.G., W.E.T. SMITH n.d. Canadian earthquakes - 1960, 1961, 1962, 1963. Dominion Observatory, Seismol. Ser. 1960-2, 1961-4, 1962-2, 1963-4. (Published from 1961-1966). MAIN SUBJECT: Bedrock Geology OTHER SUBJECTS: Nil OTHER MAP SHEETS: ALL 03-0569 1050 6940 14100 MONGER, J.W.H. 1969 Upper Paleozoic eugeosynclinal rocks of the northwestern British Columbia and south-central Yukon. Pages 43-44 In Abstracts with Programs for 1969, Part III. Geological Society of America, Cordillera Section, and Paleontology Society, Pacific Coast Section, 65th Annual Meeting, Eugene, Oregon, March. MAIN SUBJECT: Bedrock Geology OTHER SUBJECTS: Nil OTHER MAP SHEETS: 105D

03-0570 ALL 6940 14100 MONGER, J.W.H. 1975 Correlation of eugeosynclinal tectono-stratigraphic belts in the North American Cordillera. Geoscience Canada 2(1):4-10. MAIN SUBJECT: Bedrock Geology OTHER SUBJECTS: Nil OTHER MAP SHEETS: ALL 03-0571 ALL 6940 14100 MONGER, J.W., et al. 1974 Evolution of the Canadian Cordillera in the light of plate tectonics (Abstract). Geotectonics 2:70. MAIN SUBJECT: Bedrock Geology OTHER SUBJECTS: Nil OTHER MAP SHEETS: ALL 03-0572 ALL 6940 14100 MONGER, J.W.H., W.W. HUTCHISON 1971 Metamorphic map of the Canadian Cordillera. Geological Survey of Canada, Paper 70-33 (Including Map 1322A). MAIN SUBJECT: Bedrock Geology OTHER SUBJECTS: Nil OTHER MAP SHEETS: ALL 03-0573 ALL 6940 14100 MONGER, J.W.H., et al. 1972 Evolution of the Canadian Cordillera. American Journal of Science 272:577-602. MAIN SUBJECT: Bedrock Geology OTHER SUBJECTS: Nil OTHER MAP SHEETS: ALL 03-0574 ALL 6940 14100 MONGER, J., et al. 1974 Evolution of the Canadian Cordillera in the light of plate tectonics. In Russian. (Evolyostia Kanadskix Kordiler i sbete tektoniki plit). Geotektonika, No. 2 (Mart-Aprel):15-39. MAIN SUBJECT: Bedrock Geology OTHER SUBJECTS: Nil OTHER MAP SHEETS: ALL

03-0575 ALL 6940 14100 MORLEY, L.W., et al. 1968 Magnetic anomaly map of Canada. Geological Survey of Canada, Map 1255A. MAIN SUBJECT: Bedrock Geology OTHER SUBJECTS: Nil OTHER MAP SHEETS: ALL 03-0576 ALL 6940 14100 MULLIGAN, R. 1966 Geology of Canadian tin occurrences. Geological Survey of Canada, Map 32-1964 (included in G.S.C. Paper 64-54). MAIN SUBJECT: Bedrock Geology OTHER SUBJECTS: Nil OTHER MAP SHEETS: ALL 03-0577 ALL 6940 14100 NELSON, S.J. 1961 Mississippian faunas of western Canada. In Reference fossils of western Canada, Part 2. Geological Association of Canada, Special Paper No. 2. 39 pp. MAIN SUBJECT: Bedrock Geology OTHER SUBJECTS: Nil OTHER MAP SHEETS: ALL 03-0578 ALL 6940 14100 NELSON, S.J. 1975 Paleontological field guides - northern Canada and Alaska. Bulletin of Canadian Petroleum Geology 23(3):426-683. MAIN SUBJECT: Bedrock Geology OTHER SUBJECTS: Nil OTHER MAP SHEETS: ALL 03-0579 ALL 6940 14100 PETO, P. 1974 Plutonic evolution of the Canadian Cordillera. Geological Society of America, Bulletin 85(8): 1269-1275. MAIN SUBJECT: Bedrock Geology OTHER SUBJECTS: Nil OTHER MAP SHEETS: ALL

03-0580 ALL 6940 14100 RODDICK, J.A. 1966 Age and nature of the Canadian part of the circum-Pacific orogenic belt. Symposium on the Age and Nature of the Circum-Pacific Orogenesis, Abstracts of Papers. 11th Pacific Science Congress, Tokyo, 1966. MAIN SUBJECT: Bedrock Geology OTHER SUBJECTS: Nil OTHER MAP SHEETS: ALL 03-0581 ALL 6940 14100 RODDICK, J.A., et al. 1967 Age and nature of the Canadian part of the circum-Pacific orogenic belt. Tectonophysics 4(6):319-337. MAIN SUBJECT: Bedrock Geology OTHER SUBJECTS: Nil OTHER MAP SHEETS: ALL 03-0582 ALL 6940 14100 RODDICK, J.A., et al. 1975 Plutonic evolution of the Canadian Cordillera: discussion and reply. Geological Society of America, Bulletin 86(11):1610-1612. MAIN SUBJECT: Bedrock Geology OTHER SUBJECTS: Nil OTHER MAP SHEETS: ALL 03-0583 ALL 6940 14100 SATER, J.E. (COORD.) 1969 The Arctic Basin. Revised edition. Arctic Institute of North America. MAIN SUBJECT: Bedrock Geology Meteorology/Hydrology/Quaternary OTHER SUBJECTS: Geoscience/Settlement Patterns/ Transportation/Fisheries Resources/ Ungulates/Furbearers and Large Carnivores/Birds OTHER MAP SHEETS: ALL 03-0584 ALL 6940 14100 SHAW, E.W. 1963 Canadian Rockies - orientation in time and space. Pages 231-242 In Childs, O.E., B.W. Beebe (Eds.). Backbone of the Americas: tectonic history from pole to pole; a symposium. American Association of Petroleum Geologists, Memoir 2. MAIN SUBJECT: Bedrock Geology OTHER SUBJECTS: Nil OTHER MAP SHEETS: ALL

03-0585 ALL 6940 14100 SMITH, W.E.T. 1961 Earthquakes of the Canadian Arctic - 1956-1959. Dominion Observatory, Seismol. Ser. 1961-2. MAIN SUBJECT: Bedrock Geology OTHER SUBJECTS: Nil OTHER MAP SHEETS: ALL 03-0586 ALL 6940 14100 SMITH, W.E.T., W.G. MILNE 1970 Canadian earthquakes - 1964, 1965. Dominion Observatory, Seismol. Ser. 1964-2 (Publ.1969); and 1965-2 (Pub].1970). MAIN SUBJECT: Bedrock Geology OTHER SUBJECTS: Nil OTHER MAP SHEETS: ALL 03-0587 ALL 6940 14100 STEVENS, A.E., W.G. MILNE 1974 A study of seismic risk near pipeline corridors in northwestern Canada and eastern Alaska. Canadian Journal of Earth Sciences 11(1):147-164. MAIN SUBJECT: Bedrock Geology OTHER SUBJECTS: Nil OTHER MAP SHEETS: ALL 03-0588 ALL 6940 14100 STEVENS, A.E., et al. 1973 Canadian earthquakes - 1966, 1967. Canada, Dept. of Energy, Mines and Resources, Earth Physics Branch, Seismol. Ser. No. 62, No. 65. (Publ. 1972-73). MAIN SUBJECT: Bedrock Geology OTHER SUBJECTS: Nil OTHER MAP SHEETS: ALL 03-0589 ALL 6940 14100 STEVENS, A.E. 1973 Seismicity studies on Mackenzie Valley, Yukon and Eastern Alaska. Transactions, American Geophysical Union 54:143. MAIN SUBJECT: Bedrock Geology OTHER SUBJECTS: Nil OTHER MAP SHEETS: ALL

03-0590 ALL 6940 14100 STOCKWELL, C.H. (CHAIRMAN) 1969 Tectonic map of Canada. Geological Survey of Canada, Map 1251A. MAIN SUBJECT: Bedrock Geology OTHER SUBJECTS: Nil OTHER MAP SHEETS: ALL 03-0591 106F 6902 13832 NORRIS, D.K. 1974 Structural and stratigraphic studies in the northern Canadian Cordillera. Pages 343-349 In Report of activities, Part A: April to October 1973. Geological Survey of Canada, Paper 74-1 (Pt.A). MAIN SUBJECT: Bedrock Geology OTHER SUBJECTS: Economic Minerals/Oil and Gas OTHER MAP SHEETS: 106L 116F 116G 116I 1160 116P 117D 03-0592 ALL 6940 14100 VON BITTER, P.H. Pennsylvanian and Permian conodont biostratigraphy n.d. of strata at the type locality of the Ettrain Formation, Ogilvie Mountains, Yukon Territory. Royal Ontario Museum. In Progress. MAIN SUBJECT: Bedrock Geology OTHER SUBJECTS: Nil OTHR MAP SHEETS: ALL 03-0593 ALL 6940 14100 WANLESS. R.K. 1970 Isotopic age map of Canada. Geological Survey of Canada, Map 1256A. MAIN SUBJECT: Bedrock Geology OTHER SUBJECTS: Nil OTHER MAP SHEETS: ALL 03-0594 ALL 6940 14100 WARREN, P.S., C.R. STELCK 1958 Continental margins of western Canada in pre-Jurassic time. Journal of the Alberta Society of Petroleum Geologists 6(2):29-42. MAIN SUBJECT: Bedrock Geology OTHER SUBJECTS: Nil OTHER MAP SHEETS: ALL


03-0595 ALL 6940 14100 WATERHOUSE, J.B. 1) Permian - Carboniferous boundary in Ogilvie Mountn.d. ains, Yukon, 1972-74. 2) Paleoecology of Permian brachiopods in Yukon and Canadian Arctic. University of Toronto. In Progress. MAIN SUBJECT: Bedrock Geology OTHER SUBJECTS: Nil OTHER MAP SHEETS: ALL 03-0596 ALL 6940 14100 WETMILLER, R.J. 1976 Canadian earthquakes - 1973. Seismological Service of Canada. Seismol. Ser. No. 72. 51 pp. MAIN SUBJECT: Bedrock Geology OTHER SUBJECTS: Nil OTHER MAP SHEETS: ALL 03-0597 ALL 6940 14100 WHEELER, J.O., et al. 1972 The Cordilleran structural province. Pages 1-82 In Price, R.A., and R.J.W. Douglas (Eds.). Variations in Tectonic styles in Canada. Geological Association of Canada, Special Paper No. 11. MAIN SUBJECT: Bedrock Geology OTHER SUBJECTS: Quaternary Geoscience OTHER MAP SHEETS: ALL 03-0598 ALL 6940 14100 WHITLAM, K., et al. 1970 The new seismic zoning map for Canada, 1970 edition. The Canadian Underwriter, June 15. MAIN SUBJECT: Bedrock Geology OTHER SUBJECTS: Quaternary Geoscience OTHER MAP SHEETS: ALL 03-0599 ALL 6940 14100 WILSON, J.J. 1950 An analysis of the pattern and possible cause of young mountain ranges and island arcs. Proceedings, Geological Association of Canada 3:141-166. MAIN SUBJECT: Bedrock Geology OTHER SUBJECTS: Nil OTHER MAP SHEETS: ALL

03-0600 ALL 6940 14100 WILSON, D.W.R. n.d. Biostratigraphy of Siluro-Devonian of the Northwest Territories and Yukon. University of Alberta. In Progress. MAIN SUBJECT: Bedrock Geology OTHER SUBJECTS: Nil OTHER MAP SHEETS: ALL 03-0601 ALL 6940 14100 EISBACHER, G.H., H. GABRIELSE 1975 The molasse facies of the Colombian orogen, Canadian Cordillera. Geol. Rundschau 64(1):85-100. MAIN SUBJECT: Bedrock Geology OTHER SUBJECTS: Nil **OTHER MAP SHEETS:** ALL 03-0602 ALL 6940 14100 COLES, R.L., et al. 1976 Large scale magnetic anomalies over western Canada and the Arctic: a discussion. Canadian Journal of Earth Sciences 13(6):790-802. MAIN SUBJECT: Bedrock Geology OTHER SUBJECTS: Nil OTHER MAP SHEETS: ALL 03-0603 ALL 6940 14100 BRAUN, W.K. 1976 Devonian ostracods and biostratigraphy of Western Canada. Page 83 In Program with Abstracts, Vol. 1. Annual Meetings. Geological Association of Canada, and Mineralogical Association of Canada. MAIN SUBJECT: Bedrock Geology OTHER SUBJECTS: Nil OTHER MAP SHEETS: ALL 03-0604 ALL 6940 14100 COPELAND, M.J. 1976 Early Paleozoic Ostracode assemblages, northwestern Canada. Page 39 In Program with Abstracts, Vol. 1. 1976 Annual Meetings, Geological Association of Canada, and Mineralogical Association of Canada. MAIN SUBJECT: Bedrock Geology OTHER SUBJECTS: Nil OTHER MAP SHEETS: ALL

03-0605 ALL 6940 14100 RZHONSNITSKAYA, M.A. 1972 The Omulevka, Kolyma - Brooks and Yukon sedimentary basin. In Vereschagin, V.N. (Ed.). Geologiya severovostochnoy azii, Tom 2, Stratigrafiya; Paleogeografiya; Devonskaya Sistema. Izd. Nedra, Leningrad, Otd. (In Russian). MAIN SUBJECT: Bedrock Geology OTHER SUBJECTS: Nil OTHER MAP SHEETS: ALL 03-0606 ALL 6940 14100 LINK, T.A. 1954 Interpretations of foothills structures Alberta, Canada. Pages 355-381 In Clark, L.M. (Ed.). Western Canada sedimentary basin. American Association of Petroleum Geologists. 351 pp. MAIN SUBJECT: Bedrock Geology OTHER SUBJECTS: Nil OTHER MAP SHEETS: ALL 03-0607 ALL 6940 14100 NANDI, B.N., et al. 1971 Study of two naturally carbonized crab. Paper presented at the International Congress of Carboniferous Stratigraphy and Geology, Krefeld, West Germany, August 23-28, 1971. MAIN SUBJECT: Bedrock Geology OTHER SUBJECTS: Nil OTHER MAP SHEETS: ALL 03-0608 115A 6132 13933 READ, P.B., J.W.H. MONGER 1976 Maps 1A, 2A, and 3A. In Geology and mineral deposit maps of Kluane and Alsek Ranges, Yukon Territory. Geological Survey of Canada, Open File 381. MAIN SUBJECT: Bedrock Geology OTHER SUBJECTS: Economic Minerals OTHER MAP SHEETS: 115B 115G

03-0609 115A 6300 14000 EISBACHER, G.H. 1976 Sedimentology of the Dezadeash flysch and its implications for strike slip faulting along the Denali Fault, Yukon Territory and Alaska. Canadian Journal of Earth Sciences 13(11):1495-1513. MAIN SUBJECT: Bedrock Geology OTHER SUBJECTS: Nil OTHER MAP SHEETS: 115B 115C 115F 115G 115H 115K 03-0610 ALL 6940 14100 LEWIS, T.J. 1976 Heat generation in the Coast Range complex and other areas of British Columbia. Canadian Journal of Earth Sciences 13(11):1634-1642. MAIN SUBJECT: Bedrock Geology OTHER SUBJECTS: Nil OTHER MAP SHEETS: ALL 03-0611 115A 6300 14100 FORBES, R.B., et al. 1973 Cenozoic offset along the Denali Fault, Alaska. Abst. Eos 54:495. MAIN SUBJECT: Bedrock Geology OTHER SUBJECTS: Nil OTHER MAP SHEETS: 115F 115G 115H 115K 03-0612 115A 6300 14100 TURNER, D.L., et al. 1974 Geochronology of offset along the Denali Fault system in Alaska. Abstract only. Geological Society of America, Cordillera Section Meeting, Abst., pp. 268. MAIN SUBJECT: Bedrock Geology OTHER SUBJECTS: Nil OTHER MAP SHEETS: 115F 115G 115H 115K 03-0613 115A 6300 14100 RICHTER, D.H., N.A. MATSON 1971 Quaternary faulting in the eastern Alaska Range. Geological Society of America Bulletin 82:1529-1540. MAIN SUBJECT: Bedrock Geology OTHER SUBJECTS: Nil OTHER MAP SHEETS: 115B 115F 115G 115J 115K

03-0614 115A 6300 14100 REED, B.L., M.A. LANPHERE 1974 Offset plutons and history of movement along the McKinley segment of the Denali Fault System. Geological Society of America Bulletin 85:1883-1892. MAIN SUBJECT: Bedrock Geology OTHER SUBJECTS: Nil OTHER MAP SHEETS: 115B 115F 115G 115K 03-0615 095B 6500 13215 EISBACHER, G.H. 1974 Evolution of successor basins in the Canadian Cordillera. Pages 274-291 In Dott, R.H., and R.H. Shaver (Eds.). Modern and ancient geosynclinal sedimentation. Society of Economic Paleontologists and Mineralogists, Special Paper 19. MAIN SUBJECT: Bedrock Geology OTHER SUBJECTS: Nil OTHER MAP SHEETS: 105D 105E 115A 115B 115F 115G 115H 115I 03-0616 095B 6100 12200 DOUGLAS, R.J.W., D.K. NORRIS 1976 Geology, Fort Liard, District of Mackenzie. Geological Survey of Canada, Map 1379A. MAIN SUBJECT: Bedrock Geology OTHER SUBJECTS: Nil OTHER MAP SHEETS: Nil 03-0617 095C 6100 12400 DOUGLAS, R.J.W. Geology, La Biche River, District of Mackenzie. 1976 Geological Survey of Canada, Map 1380A. MAIN SUBJECT: Bedrock Geology OTHER SUBJECTS: Nil OTHER MAP SHEETS: Nil



YUKON LAND AND RESOURCE INVENTORY

BIBLIOGRAPHIC INDEX BOOK

SUBJECT CATEGORY 04 QUATERNARY GEOSCIENCE

GOVERNMENT OF THE YUKON TERRITORY

Canada Copyrights Reserved 1977

```
04-0001 105M 6400 13500
BACON, W.R.
1938 Glaciation in the Mayo District, Yukon Territory.
      B.A.Sc. thesis, Dept. of Geology, University of
      British Columbia, Vancouver, B.C.
      MAIN SUBJECT: Quaternary Geoscience
      OTHER SUBJECTS: Nil
      OTHER MAP SHEETS: Nil
04-0002 115F 6135 14011
BERGER, A.R.
1960 On a recent volcanic ash deposit, Yukon Territory.
      Proceedings, Geological Association of Canada 12:
      117-118.
      MAIN SUBJECT: Quaternary Geoscience
      OTHER SUBJECTS: Nil
      OTHER MAP SHEETS: Nil
04-0003 1158 6048 13837
BORNS, H.W., R.P. GOLDTHWAIT
1966 Late Pleistocene fluctuations of Kaskawulsh Glacier,
      Southwestern Yukon Territory, Canada. American Journal
      of Science 264:600-619. Also In Icefield Ranges Re-
      search Project, Scientific Results, Vol. 1. American
      Geographical Society, Arctic Institute of North America,
      pp. 187-196, 1969.
      MAIN SUBJECT: Quaternary Geoscience
      OTHER SUBJECTS: Pedology/Vegetation
      OTHER MAP SHEETS: 115G
04-0004 1158 6138 13841
BRYAN, M.L.
1971 Sedimentation in glacially fed Kluane Lake, Yukon
      Territory. Ph.D. thesis, University of Michigan.
      203 pp.
      MAIN SUBJECT: Quaternary Geoscience
      OTHER SUBJECTS: Hydrology
      OTHER MAP SHEETS: 115G
04-0005 115B 6150 13800
BOSTOCK, H.S.
1969 Kluane Lake, its drainage and allied problems (115G,
      and 115F, E<sup>1</sup>/<sub>2</sub>). Geological Survey of Canada, Paper
      69-28. Also In Icefield Ranges Research Project, Sci-
      entific Results, Vol. 1. American Geographical Society,
      Arctic Institute of North America, pp. 149-160, 1969.
      MAIN SUBJECT: Quaternary Geoscience
      OTHER SUBJECTS: Bedrock Geology
      OTHER MAP SHEETS: 115G
```

04-0006 117D 6938 13907 BOUCHARD, M. 1971 Surficial deposits, Herschel Island, Yukon Territory. In Report of activities, Part A: April to October, 1970. Geological Survey of Canada, Paper 71-1 (Pt.A): 158. MAIN SUBJECT: Quaternary Geoscience OTHER SUBJECTS: Nil OTHER MAP SHEETS: Nil 04-0007 117D 6938 13907 BOUCHARD, M. 1972 Etude de phenomènes glaciaires et periglaciaires à l'île Herschel, Territories du Yukon, 1970-72. M.Sc. thesis, University of Montreal, Quebec. MAIN SUBJECT: Quaternary Geoscience OTHER SUBJECTS: Nil OTHER MAP SHEETS: Nil 04-0008 115G 6118 13958 BROSCOE, A.J., S. THOMSON 1969 Observations on an alpine mudflow, Steele Creek. Canadian Journal of Earth Sciences 6:219-229. Also In Icefield Ranges Research Project, Scientific Results, Vol. 3. American Geographical Society, Arctic Institute of North America, pp. 53-60, 1972. MAIN SUBJECT: Quaternary Geoscience OTHER SUBJECTS: Nil OTHER MAP SHEETS: Nil 04-0009 115G 6118 13958 BROSCOE, A.J. 1972 Some aspects of the geomorphology of meltwater streams, Steele Glacier terminus. Icefield Ranges Research Project, Scientific Results, Vol. 3. American Geographical Society, Arctic Institute of North America, pp. 47-54. MAIN SUBJECT: Quaternary Geoscience OTHER SUBJECTS: Hydrology OTHER MAP SHEETS: Nil 04-0010 115B 6110 13818 BRYAN, M.L. 1970 Sedimentation in Kluane Lake, Yukon Territory, Canada. Proceedings of the Association of American Geographers, Vol. 2, pp. 31-35. Also Summary In Icefield Ranges Research Project, Scientific Results, Vol. 4. American Geographical Society, Arctic Institute of North America, pp. 151-154, 1974. MAIN SUBJECT: Quaternary Geoscience OTHER SUBJECTS: Hydrology OTHER MAP SHEETS: Nil

04-0011 105L 6300 13400 CAMPBELL, R.B. 1951 Continental glaciation in Glenlyon area, Pelly River District, Yukon, Canada. M.Sc. thesis, California Institute of Technology. MAIN SUBJECT: Quaternary Geoscience OTHER SUBJECTS: Nil OTHER MAP SHEETS: Nil 04-0012 1150 6404 13925 CAMPBELL, J.D. 1952 The paleobotany and stratigraphic sequence of the Pleistocene Klondike "muck deposits". Ph.D. thesis, McGill University, Montreal, Quebec. 131 pp. MAIN SUBJECT: Quaternary Geoscience OTHER SUBJECTS: Nil OTHER MAP SHEETS: 116B 04-0013 117A 6934 13938 LEWIS, C.P., D.L. FORBES 1974 Sediments and sedimentary processes Yukon Beaufort Sea Coast. Interim report. Canada, Dept. of the Environment, Beaufort Sea Project Study F3, Dec. 1974. Victoria, B.C. MAIN SUBJECT: Quaternary Geoscience OTHER SUBJECTS: Nil OTHER MAP SHEETS: 117D 04-0014 095D 6230 14100 CANADA, DEPARTMENT OF PUBLIC WORKS 1966 Engineering study, Alaska Highway, Canadian section. Queen's Printer, Ottawa. 113 pp. MAIN SUBJECT: Quaternary Geoscience OTHER SUBJECTS: Bedrock Geology/Transportation/ Industrial Surficial Deposits OTHER MAP SHEETS: 105A 105B 105C 105D 115A 115B 115G 115K 04-0015 116B 6708 13600 CANADA, ENVIRONMENTAL PROTECTION SERVICE 1974 Environmental overview of the Dempster Highway. Canada, Dept. of the Environment, Environmental Protection Service, Ottawa, ca.1974. MAIN SUBJECT: Quaternary Geoscience OTHER SUBJECTS: Archaeological Resources/Vegetation/ Fisheries Resources/Transportation OTHER MAP SHEETS: 116G 116H 116I 116P

```
04-0016 117A 6940 14100
CRAIG, B.G., J.G. FYLES
1960 Pleistocene geology of Arctic Canada. Geological
      Survey of Canada, Paper 60-10.
      MAIN SUBJECT: Quaternary Geoscience
      OTHER SUBJECTS: Nil
      OTHER MAP SHEETS: 117C 117D
04-0017 116A 6445 13715
CRAWFORD, W.J.P.
1959 The geology of southeastern Ogilvie Mountains, Yukon
      Territory. B.A.Sc. thesis, Dept. of Geology, Univers-
      ity of British Columbia, Vancouver, B.C.
      MAIN SUBJECT: Quaternary Geoscience
      OTHER SUBJECTS: Bedrock Geology/Economic Minerals/
                       Industrial Surficial Deposits
      OTHER MAP SHEETS: 116B 116C
04-0018 115F 6138 14032
DRISCOLL, F.G.
1974 Meltout rates of ice-cored moraines. Geological
      Society of America, Abstracts with Programs 6(7):
      715-716.
      MAIN SUBJECT: Quaternary Geoscience
      OTHER SUBJECTS: Hydrology
      OTHER MAP SHEETS: Nil
04-0019 1160 6751 13948
CROSSMAN, E.J., C.R. HARINGTON
1970 Pleistocene pike, Esox lucius and Esox sp. from the
      Yukon Territory and Ontario. Canadian Journal of
      Earth Sciences 7(4):1130-1138.
      MAIN SUBJECT: Quaternary Geoscience
      OTHER SUBJECTS: Nil
      OTHER MAP SHEETS: Nil
04-0020 105D 6237 14100
DENNY, C.S., J.H. STICHT
1950 Late Quaternary geology and frost phenomena along the
     Alaska Highway. Unpublished MS. United States
      Geological Survey, Washington, D.C.
     MAIN SUBJECT: Quaternary Geoscience
     OTHER SUBJECTS: Nil
     OTHER MAP SHEETS: 115A 115B 115G 115J
```

04-0021 095D 6043 13504 DENNY, W.M. 1952 Late Quaternary geology and frost phenomena along Alaska Highway, northern British Columbia and southeastern Yukon. Geological Society of America Bulletin 63:883-921. MAIN SUBJECT: Quaternary Geoscience OTHER SUBJECTS: Meteorology/Bedrock Geology/Vegetation/ Archaeological Resources OTHER MAP SHEETS: 105A 105B 105C 105D 115A 115B 115G 115J 04-0022 115A 6240 13650 DENTON. G.H. 1965 Late Pleistocene glacial chronology, northeastern St. Elias Mountains, Canada. Ph.D. thesis, Yale University, New Haven, Conn. 88 pp. MAIN SUBJECT: Quaternary Geoscience OTHER SUBJECTS: Hydrology/Vegetation OTHER MAP SHEETS: 115B 115C 115F 115G 115H 115I 115J 115K 04-0023 1158 6115 13935 DENTON, G.H., M. STUIVER 1966 Neoglacial chronology, northeastern St. Elias Mountains, Canada. American Journal of Science 264:577-599. Also In Icefield Ranges Research Project, Scientific Results, Vol. 1. American Geographical Society, Arctic Institute of North America, pp. 173-186, 1969. MAIN SUBJECT: Quaternary Geoscience OTHER SUBJECTS: Nil OTHER MAP SHEETS: 115G 04-0024 1158 6110 13810 DENTON, G.H., M. STUIVER 1967 Late Pleistocene glacial stratigraphy and chronology, northeastern St. Elias Mountains, Yukon Territory, Canada. Geological Society of America Bulletin 78(4): 485-510. Also In Icefield Ranges Research Project, Scientific Results, Vol. 1. American Geographical Society, Arctic Institute of North America, pp. 197-217, 1969. MAIN SUBJECT: Quaternary Geoscience OTHER SUBJECTS: Meteorology/Pedology OTHER MAP SHEETS: 115G 04-0025 1150 6904 13750 DYCK, W., J.G. FYLES 1964 Geological Survey of Canada radiocarbon dates III. Geological Survey of Canada, Paper 64-40. Also In Radiocarbon 6:167-181. MAIN SUBJECT: Quaternary Geoscience OTHER SUBJECTS: Nil OTHER MAP SHEETS: 116B 116G 1160 117D

04-0026 106F 6541 13326 DYCK, W., et al. 1965 Geological Survey of Canada radiocarbon dates IV. Radiocarbon 7:24-46. MAIN SUBJECT: Quaternary Geoscience OTHER SUBJECTS: Nil OTHER MAP SHEETS: Nil 04-0027 105A 6904 13750 DYCK, W., et al. 1966 Geological Survey of Canada radiocarbon dates V. Geological Survey of Canada, Paper 66-48. Also In Radiocarbon 8:96-127. MAIN SUBJECT: Quaternary Geoscience OTHER SUBJECTS: Nil OTHER MAP SHEETS: 105M 106D 1150 116B 117A 117D 04-0028 105C 6210 13400 EVANS, C.S. 1924 Report on Marsh Lake area, Yukon. B.A.Sc. thesis, Dept. of Geology, University of British Columbia, Vancouver, B.C. MAIN SUBJECT: Quaternary Geoscience OTHER SUBJECTS: Bedrock Geology OTHER MAP SHEETS: 105D 105E 105L 115A 115H 115I 04-0029 115B 6100 13830 FAHNESTOCK, R.K. 1969 Morphology of the Slims River. Icefield Ranges Research Project, Scientific Results, Vol. 1. American Geographical Society, Arctic Institute of North America, pp. 161-172. See Also Geological Society of America, 1966, Annual Meeting Prog. Abst., pp. 64. MAIN SUBJECT: Quaternary Geoscience OTHER SUBJECTS: Hydrology OTHER MAP SHEETS: Nil 04-0030 117D 6920 13814 FORBES, D.L. 1975 Sedimentary processes and sediments, Babbage River Delta, Yukon coast. In Report of Activities, Part B. Geological Survey of Canada, Paper 75-1B, pp. 157-160. MAIN SUBJECT: Quaternary Geoscience OTHER SUBJECTS: Nil OTHER MAP SHEETS: Nil

04-0031 117A 6940 14100 FYLES, J.G. 1966 Quaternary stratigraphy, Mackenzie Delta and Arctic coastal plain. In Report of activities, May to October 1965. Geological Survey of Canada, Paper 66-1, pp. 30-31. MAIN SUBJECT: Quaternary Geoscience OTHER SUBJECTS: Nil OTHER MAP SHEETS: 117C 117D 04-0032 116N 6813 14100 GEIST, O.W. 1955 Vertebrate paleontological reconnaissance of the Old Crow River area, Yukon Territory, Canada. Bulletin of the Geological Society of America 66:1702. MAIN SUBJECT: Quaternary Geoscience OTHER SUBJECTS: Nil OTHER MAP SHEETS: 1160 117A 117B 04-0033 106D 6451 13403 GRAY, J.T. 1968 Mass wasting studies in the Ogilvie and Wernecke Mountains, Yukon Territory. In Report of Activities, Part A: May to October, 1967. Geological Survey of Canada, Paper 68-1 (Pt. A), pp. 165-166. MAIN SUBJECT: Quaternary Geoscience OTHER SUBJECTS: Economic Minerals OTHER MAP SHEETS: 116B 04-0034 106D 6451 13403 GRAY, J.T. 1969 Mass wasting forms and processes in a mountain environment, Yukon Territory (106D, 116B, C (East half)). In Report of activities, Part A: April to October, 1968. Geological Survey of Canada, Paper 69-1 (Pt.A), pp. 62-63. MAIN SUBJECT: Quaternary Geoscience OTHER SUBJECTS: Nil OTHER MAP SHEETS: 116B 116C 04-0035 106D 6451 13403 GRAY, J.T. 1969 Differences in talus forms in the Ogilvie and Wernecke Mountains, Yukon Territory. <u>In</u> Report of activities, Part B: November 1968 to March 1969. Geological Survey of Canada, Paper 69-1 (Pt.B), pp. 62-65. MAIN SUBJECT: Quaternary Geoscience OTHER SUBJECTS: Nil OTHER MAP SHEETS: 116B

```
04-0036 106D 6500 13400
GRAY, J.T.
1970 Mass wasting studies in the Ogilvie and Wernecke
     Mountains, Central Yukon Territory (106D, E, 116B,
      G). In Report of activities, Part A: April to
      October, 1969. Geological Survey of Canada, Paper
     70-1 (Pt.A), pp. 192-195.
MAIN SUBJECT: Quaternary Geoscience
      OTHER SUBJECTS: Nil
      OTHER MAP SHEETS: 106E 116B 116G
04-0037 106D 6451 13403
GRAY, J.T.
1971 Processes and rates of development of talus slopes
      and protalus rock glaciers in the Ogilvie and Wernecke
      Mountains, Central Yukon Territory. Ph.D. thesis,
      Dept. of Geography, McGill University, Montreal,
      Ouebec. 285 pp.
     MAIN SUBJECT: Quaternary Geoscience
     OTHER SUBJECTS: Nil
     OTHER MAP SHEETS: 116B
04-0038 106D 6451 13403
GRAY, J.T.
1972 Debris accretion on talus slopes in the Central Yukon
      Territory. In Slaymaker, 0., and H.J. McPherson, eds.
      Mountain Geomorphology. B.C. Geographical Series,
      Number 14, pp. 75-84.
      MAIN SUBJECT: Quaternary Geoscience
      OTHER SUBJECTS: Nil
      OTHER MAP SHEETS: 116B
04-0039 105A 6237 14100
HANSEN, H.P.
1953 Postglacial forests in the Yukon Territory and Alaska.
      American Journal of Science 251:505-542.
      MAIN SUBJECT: Quaternary Geoscience
      OTHER SUBJECTS: Meteorology/Vegetation
      OTHER MAP SHEETS: 105B 105C 105D 115A 115B 115G 115K
04-0040 1150 6343 13841
HARINGTON, C.R., F.V. CLULOW
1973 Pleistocene mammals from Gold Run Creek, Yukon
      Territory. Canadian Journal of Earth Sciences 10(5):
      697-759.
     MAIN SUBJECT: Quaternary Geoscience
      OTHER SUBJECTS: Nil
      OTHER MAP SHEETS: Nil
```

04-0041 1150 6347 13906 HARINGTON, C.R. 1969 Pleistocene remains of the lion-like cat (Panthera atrox) from the Yukon Territory and northern Alaska. Canadian Journal of Earth Sciences 6(5):1277-1288. MAIN SUBJECT: Quaternary Geoscience OTHER SUBJECTS: Nil OTHER MAP SHEETS: Nil 04-0042 095C 6010 12400 HEGINBOTTOM, J.A. 1974 Terrain, performance, Pointed Mountain gas pipeline. In Report of activities, Part B: November 1973 to March 1974. Geological Survey of Canada, Paper 74-1 (Pt. B), pp. 201-202. MAIN SUBJECT: Quaternary Geoscience OTHER SUBJECTS: Hydrology OTHER MAP SHEETS: Nil 04-0043 1160 6929 14100 HOW, G.T.S. 1974 Effects on the terrain of the construction and operation of the proposed Mackenzie gas pipeline project. In Environmental impact assessment of the portion of the Mackenzie gas pipeline from Alaska to Alberta, Vol. IV, Research Reports, ch. 1. Environment Protection Board, Winnipeg, Manitoba. MAIN SUBJECT: Quaternary Geoscience OTHER SUBJECTS: Transportation OTHER MAP SHEETS: 116P 117A 117C 117D 04-0044 105M 6407 13915 HUGHES, O.L. 1965 Surficial geology studies in Central Yukon. In Report of activities: field, 1964. Geological Survey of Canada, Paper 65-1, pp. 31-32. MAIN SUBJECT: Quaternary Geoscience OTHER SUBJECTS: Pedology OTHER MAP SHEETS: 1150 115P 116B 04-0045 1160 6732 14000 HUGHES, O.L. 1971 Quaternary stratigraphy, Old Crow Basin and Porcupine River valley. In Report of activities. Geological Survey of Canada, Paper 71-1 (Pt. A), pp. 168. MAIN SUBJECT: Quaternary Geoscience OTHER SUBJECTS: Nil OTHER MAP SHEETS: Nil

04-0046 106L 6800 13660 HUGHES, O.L., et al. 1973 Surficial geology and geomorphology - terrain maps (Mackenzie Valley): Trail River (106L), Bell River (116P), and part of Old Crow (1160, $N(E_{\flat})$). Geological Survey of Canada, Open File 167. MAIN SUBJECT: Quaternary Geoscience OTHER SUBJECTS: Bedrock Geology/Pedology/Vegetation OTHER MAP SHEETS: 1160 116P 04-0047 1150 6358 13858 HUNTER, H.A., W. LANGSTON 1964 Odontoma in a northern mammoth. Paleontology 7(4): 674-681. MAIN SUBJECT: Quaternary Geoscience OTHER SUBJECTS: Nil OTHER MAP SHEETS: Nil 04-0048 105A 6314 13001 CANADA, DEPT. OF PUBLIC WORKS 1975 Design and construction; resources (civil); structures (bridges) section; Yukon Territory. Highways 8 and 10; Bridge upgrading. Interim report. Dept. of Public Works, Ottawa. MAIN SUBJECT: Quaternary Geoscience OTHER SUBJECTS: Industrial Surficial Deposits/Transportation OTHER MAP SHEETS: 105C 105F 105H 105I 105J 105K 1050 04-0049 105M 6400 13400 HUGHES, O.L. n.d. Surficial and glacial geology, Mayo map areas (105M/9-16). Unpublished MS maps. Geological Survey of Canada. MAIN SUBJECT: Quaternary Geoscience OTHER SUBJECTS: Nil OTHER MAP SHEETS: Nil 04-0050 105C 6300 13400 JOHNSTON, J.R. 1933 The geology and physiography of Lewes Basin, Yukon Territory. B.A.Sc. thesis, Dept. of Geology, University of British Columbia, Vancouver, B.C. MAIN SUBJECT: Quaternary Geoscience OTHER SUBJECTS: Bedrock Geology OTHER MAP SHEETS: 105D 105E 105F 105L 115H 115I

04-0051 115G 6115 13935 JOHNSON, P.G. 1971 Ice-cored moraine formation and degradation, Donjek Glacier, Yukon Territory, Canada. Geografiska Annaler, Series A 53(3-4):198-202. See also Inst. Brit. Geographers 3(1):abstract. MAIN SUBJECT: Quaternary Geoscience OTHER SUBJECTS: Nil OTHER MAP SHEETS: Nil 04-0052 1156 6115 13935 JOHNSON, P.G. 1972 The morphological effects of surges of the Donjek Glacier, St. Elias Mountains, Yukon Territory, Canada. Journal of Glaciology 11(62):227-234. Also In Icefield Ranges Research Project, Scientific Results, Vol. 4. American Geographical Society, Arctic Institute of North America, pp. 253-258, 1974. MAIN SUBJECT: Quaternary Geoscience OTHER SUBJECTS: Hydrology OTHER MAP SHEETS: Nil 04-0053 1156 6115 13935 JOHNSON, P.G. 1972 Recent crevasse fillings at the terminus of the Donjek Glacier, Saint Elias Mountains, Yukon Territory. Geoscope 3(1):15-24. MAIN SUBJECT: Quaternary Geoscience OTHER SUBJECTS: Nil OTHER MAP SHEETS: Nil 04-0054 1158 6101 13843 JOHNSON, P.G. 1974 Mass movement of ablation complexes and their relationship to rock glaciers. Geografiska Annaler Series A 56(1-2):93-101. MAIN SUBJECT: Quaternary Geoscience OTHER SUBJECTS: Hydrology OTHER MAP SHEETS: 115G 04-0055 115B 6056 13818 JOHNSON, P.G. 1974 Glacier load variations, west lobe Kaskawulsh Glacier terminus, Yukon Territory. Geoscope 5(1):63-76. MAIN SUBJECT: Quaternary Geoscience OTHER SUBJECTS: Hydrology/Bedrock Geology OTHER MAP SHEETS: Nil

04-0056 115B 6101 13843 JOHNSON, P.G. 1975 Mass movement processes in Metalline Creek, southwest Yukon Territory. Arctic 28(2):130-139. See also Proc. Can. Assoc. Geographers (Ontario Div.), Occasional Paper No. 5:22-23. Dept. of Geography, Trent University, Ontario. MAIN SUBJECT: Quaternary Geoscience OTHER SUBJECTS: Nil OTHER MAP SHEETS: 115G 04-0057 1150 6404 13925 HEILPRIN, A. 1899 Geology of the Klondike gold fields. Popular Science Monthly 55:300-317. MAIN SUBJECT: Quaternary Geoscience OTHER SUBJECTS: Bedrock Geology/Economic Minerals OTHER MAP SHEETS: 116B 04-0058 106K 6940 14100 ENVIRONMENTAL-SOCIAL COMMITTEE, NORTHERN PIPELINES 1975 Mackenzie Valley and northern Yukon pipelines: regional analysis - terrain sensitivity of lower Mackenzie Region and Coastal Region. Environmental-Social Committee, Northern Pipelines, Task Force on Northern Oil Development, Open File ESP 106, Ottawa. MAIN SUBJECT: Quaternary Geoscience OTHER SUBJECTS: Nil OTHER MAP SHEETS: 106L 116I 1160 116P 117A 117B 117C 117D 04-0059 105A 6704 13613 CANADA, DEPT. OF PUBLIC WORKS 1975 Design and construction; resources (civil); structures (bridges) section; Yukon Territory. Highways 2,3,5,6, 9 and 11; bridge upgrading. Final report. Canada, Dept. of Public Works, Ottawa. MAIN SUBJECT: Quaternary Geoscience OTHER SUBJECTS: Transportation/Industrial Surficial Deposits OTHER MAP SHEETS: 105D 105E 105F 105G 105H 105K 105L 105M 115H 115I 1150 115P 116B 116C 116G 116H 116I 116P 04-0060 105M 6400 13530 KINDLE, E.D. 1955 Keno Hill, Yukon Territory. Geological Survey of Canada, Preliminary Map 55-12 (with marginal notes). MAIN SUBJECT: Quaternary Geoscience OTHER SUBJECTS: Bedrock Geology/Economic Minerals OTHER MAP SHEETS: Nil

04-0061 115G 6119 13938 KOSTER, E.H. n.d. The sedimentation of alluvial fans, Donjek Valley, Yukon. In Progress. Ph.D. project, University of Ottawa, Ontario. MAIN SUBJECT: Quaternary Geoscience OTHER SUBJECTS: Hydrology OTHER MAP SHEETS: Nil 04-0062 115F 6240 13915 KRINSLEY, D.B. 1965 Pleistocene geology of the southwest Yukon Territory, Canada. Journal of Glaciology 5(40):385-398. MAIN SUBJECT: Quaternary Geoscience OTHER SUBJECTS: Nil OTHER MAP SHEETS: 115G 115J 115K 04-0063 115F 6141 14032 KRINSLEY, D.B. 1966 The post-hypsithermal history of the Klutlan Glacier, southwest Yukon Territory, Canada. Geological Society of America, Program for 1966 Annual Meeting, pp. 115. MAIN SUBJECT: Quaternary Geoscience OTHER SUBJECTS: Nil OTHER MAP SHEETS: Nil 04-0064 105A 6400 12800 LERBEKMO, J.F., F.A. CAMPBELL 1969 Distribution, composition and source of the White River ash, Yukon Territory. Canadian Journal of Earth Sciences 6:109-116. MAIN SUBJECT: Quaternary Geoscience OTHER SUBJECTS: Nil OTHER MAP SHEETS: 105B 105C 105D 105E 105F 105G 105H 105I 105J 105K 105L 105M 105N 1050 105P 115A 115B 115F 115G 115H 115I 115J 115K 115N 1150 115P 04-0065 105A 6400 12800 LERBEKMO, J.F., D.G.W. SMITH 1972 Temporal distinction between lobes of the White River ash by composition of non-titanium oxide minerals. Geological Society of America, Abstracts of Meetings 4(3):190. MAIN SUBJECT: Quaternary Geoscience OTHER SUBJECTS: Nil OTHER MAP SHEETS: 105B 105C 105D 105E 105F 105G 105H 105I 105J 105K 105L 105M 105N 1050 105P 115A 115B 115F 115G 115H 115I 115J 115K 115N 1150 115P

04-0066 117A 6934 13938 LEWIS, C.P. 1975 Sediments and sedimentary processes, Yukon - Beaufort Sea coast. In Report of activities, Part B. Geological Survey of Canada, Paper 75-1B, pp. 165-170. MAIN SUBJECT: Quaternary Geoscience OTHER SUBJECTS: Vegetation OTHER MAP SHEETS: 117D 04-0067 1160 6817 14022 LICHTI-FEDEROVICH, S. 1973 Palynology of six sections of Late Quaternary sediments from the Old Crow River, Yukon Territory. Canadian Journal of Botany 51(3):553-564. MAIN SUBJECT: Quaternary Geoscience OTHER SUBJECTS: Nil OTHER MAP SHEETS: 117A 117B 04-0068 116N 6817 14022 LICHTI-FEDEROVICH, S. 1974 Palynology of two sections of Late Quaternary sediments from the Porcupine River. Geological Survey of Canada, Paper 74-23. MAIN SUBJECT: Quaternary Geoscience OTHER SUBJECTS: Vegetation OTHER MAP SHEETS: 1160 117A 117B 04-0069 105F 6541 13326 LOWDON, J.A., W. BLAKE 1968 Geological Survey of Canada radiocarbon dates VII. Geological Survey of Canada, Paper 68-2 (Pt. B), pp. 207-245. Also In Radiocarbon 10:207-245. MAIN SUBJECT: Quaternary Geoscience OTHER SUBJECTS: Nil OTHER MAP SHEETS: 106F 115F 115G 1150 115P 116B 116C 04-0070 117D 6934 13928 MacKAY, J.R., W.H. MATHEWS 1956 Superficial geology of the Firth River archaeological site, Yukon Territory. Arctic 9:210-211. MAIN SUBJECT: Quaternary Geoscience OTHER SUBJECTS: Archaeological Resources OTHER MAP SHEETS: Nil

_

04-0071 117D 6938 13907 MacKAY, J.R. 1957 Structural features formed by glacier ice at Nicholson Peninsula and Herschel Island, N.W.T., Canada. Ann. Assoc. American Geographers 47:168-169. Abstract only. MAIN SUBJECT: Quaternary Geoscience OTHER SUBJECTS: Nil OTHER MAP SHEETS: Nil 04-0072 117D 6922 13931 MacKAY, J.R., et al. 1961 Geology of the Engigstciak archaeological site, Yukon Territory. Arctic 14:25-52. MAIN SUBJECT: Quaternary Geoscience OTHER SUBJECTS: Bedrock Geology/Archaeological Resources Vegetation OTHER MAP SHEETS: Nil 04-0073 117A 6938 13907 MacKAY, J.R. 1963 Notes on the shoreline recession along the coast of the Yukon Territory. Arctic 16(3):195-197. MAIN SUBJECT: Quaternary Geoscience OTHER SUBJECTS: Nil OTHER MAP SHEETS: 117D 04-0074 117A 6940 14100 MacKAY, J.R. 1971 The origin of massive icy beds in permafrost, western Arctic coast, Canada. Canadian Journal of Earth Sciences 8(4):397-422. MAIN SUBJECT: Quaternary Geoscience OTHER SUBJECTS: Nil OTHER MAP SHEETS: 117C 117D 04-0075 117A 6940 14100 MacKAY, J.R., et al. 1972 Relic Pleistocene permafrost. Science 176:1321-1323. MAIN SUBJECT: Quaternary Geoscience OTHER SUBJECTS: Nil OTHER MAP SHEETS: 117C 117D

04-0076 115A 6102 13823 MacLEAN, D.A. 1973 Landforms of Kluane National Park, Vol. II. Report prepared by Thurber Consultants Ltd. for Park Advisory Services, Canadian Wildlife Service, Department of the Environment, Edmonton, Alberta. MAIN SUBJECT: Quaternary Geoscience OTHER SUBJECTS: Nil OTHER MAP SHEETS: 115B 115C 115F 115G 04-0077 115A 6102 13823 MacLEAN, D.A. 1973 Landforms of Kluane National Park, Vol. I. Report prepared by Thurber Consultants Ltd. for Park Advisory Services, Canadian Wildlife Service, Department of the Environment, Edmonton, Alberta. MAIN SUBJECT: Quaternary Geoscience OTHER SUBJECTS: Nil OTHER MAP SHEETS: 115B 115C 115F 115G 04-0078 ALL 6940 14100 JOURNAUX, M.A. 1969 Phénomènes périglaciares dans le nord de l'Alaska et du Yukon. Association de Géographes français, Bulletin No. 369, pp. 337-350. MAIN SUBJECT: Quaternary Geoscience OTHER SUBJECTS: Nil OTHER MAP SHEETS: ALL 04-0079 1160 6728 13954 McALLISTER, D.E., C.R. HARINGTON 1969 Pleistocene grayling, Thymallus, from Yukon, Canada. Canadian Journal of Earth Sciences 6(5):1185-1190. MAIN SUBJECT: Quaternary Geoscience OTHER SUBJECTS: Vegetation OTHER MAP SHEETS: Nil 04-0080 117A 6859 13722 McCLOY, J.M. 1969 Morphologic characteristics of the Blow River Delta, Yukon Territory, Canada. Ph.D. thesis, Louisiana State University and Agricultural and Mechanical College. 143 pp. MAIN SUBJECT: Quaternary Geoscience OTHER SUBJECTS: Meteorology/Hydrology/Bedrock Geology OTHER MAP SHEETS: Nil

.

04-0081 117A 7000 13400 McDONALD, B.C., C.P. LEWIS 1973 Geomorphic and sedimentologic processes of rivers and coast, Yukon Coastal Plain. Environmental-Social Committee, Northern Pipelines, Task Force on Northern Oil Development, Report No. 73-39, Ottawa. MAIN SUBJECT: Quaternary Geoscience OTHER SUBJECTS: Hydrology/Oil and Gas OTHER MAP SHEETS: 117B 117C 117D 04-0082 117A 6940 14100 LEWIS, C.P., B.C. McDONALD 1973 Discussion paper - Rivers of the Yukon north slope. Pages 251-271 In Fluvial processes and sedimentation. Proc. Hydrology Symposium, University of Alberta, by the National Research Council, Ottawa. MAIN SUBJECT: Quaternary Geoscience OTHER SUBJECTS: Hydrology OTHER MAP SHEETS: 117B 117C 117D 04-0083 117A 6940 14100 McDONALD, B.C., C.P. LEWIS 1973 Sedimentary and geomorphic processes, Yukon coastal plain. Pages 233-235 In Report of activities, Part A: April to October 1972. Geological Survey of Canada, Paper 73-1 (Pt. A). MAIN SUBJECT: Quaternary Geoscience OTHER SUBJECTS: Hydrology OTHER MAP SHEETS: 117D 04-0084 116N 6734 13950 LYDEKKER, R. 1885 Catalogue of the fossil mammalia in the British Museum (Natural History), Part II, pp. 1-323. MAIN SUBJECT: Quaternary Geoscience OTHER SUBJECTS: Nil OTHER MAP SHEETS: 1160 04-0085 116N 6929 14100 MOLLARD, J.D. AND ASSOCIATES 1971 Air photo typing for the Pipeline Route Study, Northwest Project Study Group. Prepared by Mackenzie Valley Pipeline Research Ltd. for Williams Bros. Canada Ltd. MAIN SUBJECT: Quaternary Geoscience OTHER SUBJECTS: Nil OTHER MAP SHEETS: 1160 116P 117A 117C 117D

04-0086 1160 6757 14011 MOLLARD, J.D. 1972 Air-photo terrain classification and mapping for northern feasibility studies. National Research Council of Canada, Technical Memorandum 104, pp. 105-127. MAIN SUBJECT: Quaternary Geoscience **OTHER SUBJECTS: Nil** OTHER MAP SHEETS: Nil 04-0087 117A 6934 13855 NAYLOR, D., et al. 1972 Pleistocene deposits exposed along the Yukon coast. Arctic 25(1):49-55. MAIN SUBJECT: Quaternary Geoscience OTHER SUBJECTS: Nil OTHER MAP SHEETS: 117D 04-0088 117D 6938 13907 O'NEILL, J.J. 1916 Geological reports, Canadian Arctic Expedition, 1915 -reconnaissance on Herschel Island, Yukon Territory. Geological Survey of Canada, Summary Report for 1915, pp. 236-237. MAIN SUBJECT: Quaternary Geoscience OTHER SUBJECTS: Nil OTHER MAP SHEETS: Nil 04-0089 117A 6940 14100 O'NEILL, J.J. 1924 Geology of the Arctic coast of Canada, west of the Kent Peninsula. Report of the Canadian Arctic Expedition 1913-1918, Vol. 9 (Geology and Geography) Pt. A, pp. 1A-107A. MAIN SUBJECT: Quaternary Geoscience OTHER SUBJECTS: Bedrock Geology OTHER MAP SHEETS: 117C 117D 04-0090 095C 6010 12400 OWEN, E.B. 1971 Soils along Westcoast Transmission Company's proposed pipeline, Pointed Mountain, N.W.T. to Beaver River, B.C., Canada. Unpublished report. Geological Survey of Canada. 5 pp. MAIN SUBJECT: Quaternary Geoscience OTHER SUBJECTS: Transportation/Oil and Gas OTHER MAP SHEETS: Nil

04-0091 095C 6010 12400 OWEN, E.B., D.W. VAN EYK 1975 Observations on the right-of-way of the Pointed Mountain gas pipeline. Northern Natural Resources and Environment Branch, Dept. of Indian Affairs and Northern Development. Environmental-Social Committee, Northern Pipelines, Task Force on Northern Oil Development Report no. 74-30, Ottawa. MAIN SUBJECT: Quaternary Geoscience OTHER SUBJECTS: Vegetation/Transportation/Oil and Gas OTHER MAP SHEETS: Nil 04-0092 106B 6940 14100 PIPELINE APPLICATION ASSESSMENT GROUP Mackenzie Valley pipeline assessment. Environmental 1974 and socio-economic effects of the proposed Canadian Arctic Gas pipeline on the Northwest Territories and Yukon. Minister of Indian Affairs and Northern Development, Ottawa. 442 pp. MAIN SUBJECT: Quaternary Geoscience OTHER SUBJECTS: 0il and Gas OTHER MAP SHEETS: 106C 106D 106E 106F 106K 106L 116G 116H 116I 116J 116K 116N 1160 116P 117A 117B 117C 117D 04-0093 116B 6404 13925 PARKER, M.L. 1969 Dendrochronological investigations in Canada. In Report of activities, Part B: November 1968 to March 1969. Geological Survey of Canada, Paper 68-1 (Pt.B), pp. 67-68. MAIN SUBJECT: Quaternary Geoscience OTHER SUBJECTS: Vegetation OTHER MAP SHEETS: Nil 04-0094 116K 6700 14054 CAIRNES, D.D. 1912 Differential erosion and equiplanation in portions of Yukon and Alaska. Bulletin of the Geological Society of America 23:333-348. MAIN SUBJECT: Quaternary Geoscience OTHER SUBJECTS: Bedrock Geology OTHER MAP SHEETS: Nil 04-0095 095D 6237 14100 CLARK, A.C. 1943 Design problems presented by soil and climatic conditions on the Alcan Highway. Pacific Builder and Engineer 49(3):38, 40, 42-45. MAIN SUBJECT: Quaternary Geoscience OTHER SUBJECTS: Transportation OTHER MAP SHEETS: 105A 105B 105C 105D 115A 115B 115F 115G 115K

04-0096 1168 6450 13821 COOK. R.D. 1975 Bridge site; geotechnical investigation; Lower Blackstone River; Mile 72.8 Dempster Highway, Yukon Territory. Canada, Dept. of Public Works, Western Region. MAIN SUBJECT: Quaternary Geoscience OTHER SUBJECTS: Transportation OTHER MAP SHEETS: Nil 04-0097 1160 6728 13954 DE LORME, L.D. 1968 Pleistocene freshwater Ostracoda from Yukon, Canada. Canadian Journal of Zoology 46(5):859-876. MAIN SUBJECT: Quaternary Geoscience OTHER SUBJECTS: Nil OTHER MAP SHEETS: Nil 04-0098 1050 6318 13010 KERSHAW, G.P. n.d. Geomorphic and ecologic analysis of the Mactung area, MacMillan Pass, Y.T. and N.W.T. Unpublished and In Progress. Masters thesis, Geography Dept., University of Waterloo, Ontario. MAIN SUBJECT: Quaternary Geoscience OTHER SUBJECTS: Economic Minerals/Forestry/ Vegetation/Transportation OTHER MAP SHEETS: Nil 04-0099 105A 6001 12833 HANSEN, H.P. 1950 Postglacial forests along the Alaska Highway in British Columbia. Proceedings, American Philosophical Society 94(5):411-421. MAIN SUBJECT: Quaternary Geoscience OTHER SUBJECTS: Vegetation OTHER MAP SHEETS: Nil 04-0100 1150 6341 13836 HAY, O.P. 1923 Characteristics of sundry fossil vertebrates. 1. Additional of Equus lambei from the Yukon. Pan-American Geology, March issue, pp. 101-103. MAIN SUBJECT: Quaternary Geoscience OTHER SUBJECTS: Nil OTHER MAP SHEETS: Nil

04-0101 115F 6245 13930 RAMPTON, V.N. 1967 Pleistocene geology, Snag-Kluane Lake, southwestern Yukon. In Report of activities, Part A: May to October, 1966. Geological Survey of Canada, Paper 67-1 (Pt. A), pp. 50-51. MAIN SUBJECT: Quaternary Geoscience OTHER SUBJECTS: Nil OTHER MAP SHEETS: 115G 115J 115K 04-0102 115F 6245 13930 RAMPTON, V.N. 1967 Pleistocene chronology and comparative landforms study. Ice 23:4-5. MAIN SUBJECT: Quaternary Geoscience OTHER SUBJECTS: Nil OTHER MAP SHEETS: 115G 115J 04-0103 115F 6245 13930 RAMPTON, V.N. 1968 Pleistocene geology, Snag-Kluane Lake, southwestern Yukon (115F - E_{2}^{1} , G, J, K - E_{2}^{1}). In Report of activities, Part A: May to October, 1968. Geological Survey of Canada, Paper 68-1 (Pt. A), pp. 179-180. MAIN SUBJECT: Quaternary Geoscience OTHER SUBJECTS: Nil OTHER MAP SHEETS: 115G 115J 115K 04-0104 115F 6245 13930 RAMPTON, V.N. 1969 Pleistocene geology of the Snag-Klutlan area, southwestern Yukon Territory, Canada. Ph.D. thesis, University of Minnesota, Minn. MAIN SUBJECT: Quaternary Geoscience OTHER SUBJECTS: Meteorology/Bedrock Geology/ Vegetation OTHER MAP SHEETS: 115G 115J 04-0105 115F 6245 13930 RAMPTON, V.N. 1970 Late Quaternary vegetation changes in the western Yukon Territory, Canada: their relationship to the regional Late Wisconsin glacial history. American Quaternary Association, 1st meeting, 1970, pp. 109. Abstract only. MAIN SUBJECT: Quaternary Geoscience OTHER SUBJECTS: Meteorology/Vegetation OTHER MAP SHEETS: 115G 115J 115K

04-0106 115F 6245 13930 RAMPTON, V.N. 1971 Late Quaternary vegetation and climatic history of the Snaq-Klutlan area, southwestern Yukon Territory, Canada. Bulletin of the Geological Society of America 82:595-978. MAIN SUBJECT: Quaternary Geoscience OTHER SUBJECTS: Meteorology/Vegetation OTHER MAP SHEETS: 115G 115J 115K 04-0107 115F 6245 13930 RAMPTON, V.N. 1971 Late Pleistocene glaciations of the Snag-Klutlan area, Yukon Territory. Arctic 24(4):277-300. MAIN SUBJECT: Quaternary Geoscience OTHER SUBJECTS: Nil OTHER MAP SHEETS: 115G 115J 115K 04-0108 105D 6237 14100 RAMPTON, V.N. 1972 Surficial deposits; Alaska Highway, Whitehorse, to Alaska-Yukon boundary. In Report of activities, Part B: November 1971 to March 1972. Geological Survey of Canada, Paper 72-1 (Pt.B), pp. 118-122. MAIN SUBJECT: Quaternary Geoscience OTHER SUBJECTS: Nil OTHER MAP SHEETS: 115A 115B 115F 115G 115K 04-0109 115A 6102 13823 RAMPTON, V.N. 1975 Surficial deposits and landforms of Kluane National Park. Canada, Dept. of Indian Affairs and Northern Development, Parks Canada, Winnipeg, Man. MAIN SUBJECT: Quaternary Geoscience OTHER SUBJECTS: Nil OTHER MAP SHEETS: 115B 115C 115F 115G 04-0110 116B 6425 13847 RICKARD, T.A. 1909 The Yukon ditch. Mining and Scientific Press 98:117-120, and 148-152. MAIN SUBJECT: Quaternary Geoscience OTHER SUBJECTS: Historic Resources OTHER MAP SHEETS: Nil

04-0111 1150 6510 13800 RICKER, K.E. 1968 Quaternary geology in the southern Ogilvie Ranges, Yukon Territory, and an investigation of morphological, periglacial, pedological and botanical criteria for possible use in the chronology of morainal sequences. M.Sc. thesis, University of British Columbia, Vancouver, B.C. MAIN SUBJECT: Quaternary Geoscience OTHER SUBJECTS: Meteorology/Bedrock Geology/ Pedology/Vegetation/Ungulates OTHER MAP SHEETS: 115P 116A 116B 116G 04-0112 115F 6141 13946 RUST, B.R. 1972 Pebble orientation in fluvial sediments. Journal of Sedimentary Petrology 42(2):384-388. MAIN SUBJECT: Quaternary Geoscience OTHER SUBJECTS: Nil OTHER MAP SHEETS: 115G 04-0113 115G 6105 13906 RUTTER, N.W. 1968 Morainal studies of the Bighorn and Grizzly Glaciers, Yukon Territory (115G). In Report of activities, Part A: May to October, 1967. Geological Survey of Canada, Paper 68-1 (Pt.A), pp. 180-181. MAIN SUBJECT: Quaternary Geoscience OTHER SUBJECTS: Nil OTHER MAP SHEETS: Nil 04-0114 115G 6105 13906 RUTTER, N.W. 1969 Comparisons of moraines formed by surging and normal glaciers. Canadian Journal of Earth Sciences 6:991-999. Also In Icefield Ranges Research Project, Scientific Results, Vol. 3. American Geographical Society, Arctic Institute of North America, pp. 39-46, 1972. MAIN SUBJECT: Quaternary Geoscience OTHER SUBJECTS: Nil OTHER MAP SHEETS: Nil 04-0115 115F 6230 14000 RAMPTON, V.N. 1970 Neoglacial fluctuations of the Natazhat and Klutlan Glaciers, Yukon Territory, Canada. Canadian Journal of Earth Sciences 7:1236-1263. MAIN SUBJECT: Quaternary Geoscience OTHER SUBJECTS: Meteorology/Pedology/Vegetation OTHER MAP SHEETS: 115G 115J 115K

04-0116 1150 6940 14100 RUTTER, N.W. 1969 Pleistocene paleosol investigations in parts of Western Canada. Pages 83-102 In Pawluk, S. (Ed.). Pedology and Quaternary Research, Symposium, held at the University of Alberta, Edmonton, by the National Research Council of Canada. 218 pp. MAIN SUBJECT: Quaternary Geoscience OTHER SUBJECTS: Pedology OTHER MAP SHEETS: 115P ALL 04-0117 1150 6357 13839 RUTTER, N.W. 1970 Paleosol studies in Central Yukon (115P). In Report of activities, Part A: April to October, 1969. Geological Survey of Canada, Paper 70-1 (Pt.A), pp. 182. MAIN SUBJECT: Quaternary Geoscience OTHER SUBJECTS: Pedology OTHER MAP SHEETS: 115P 04-0118 115F 6119 13948 SHARP, R.P. 1942 Soil structures in the St. Elias Range, Yukon Territory. Journal of Geomorphology 5:275-301. MAIN SUBJECT: Quaternary Geoscience OTHER SUBJECTS: Nil OTHER MAP SHEETS: 115G 04-0119 115F 6119 13948 SHARP, R.P. 1942 Mudflow levees. Journal of Geomorphology 5(3): 222-228. MAIN SUBJECT: Quaternary Geoscience OTHER SUBJECTS: Nil OTHER MAP SHEETS: 115G 04-0120 115F 6119 13948 SHARP, R.P. 1951 Glacial history of Wolf Creek, St. Elias Range, Canada. Journal of Geology 59(2):97-117. MAIN SUBJECT: Quaternary Geoscience OTHER SUBJECTS: Hydrology OTHER MAP SHEETS: 115G

04-0121 115B 6050 13835 STUIVER, M., et al. 1964 Age of a widespread layer of volcanic ash in the southwestern Yukon Territory. Arctic 17(4): 259-260. Also In Icefield Ranges Research Project, Scientific results, Vol. 1. American Geographical Society, Arctic Institute of North America, pp. 219-220, 1969. MAIN SUBJECT: Quaternary Geoscience OTHER SUBJECTS: Nil OTHER MAP SHEETS: Nil 04-0122 115B 6115 14016 STUIVER, M. 1969 Yale natural radiocarbon measurements IX. Radiocarbon 11:545-658. MAIN SUBJECT: Quaternary Geoscience OTHER SUBJECTS: Nil OTHER MAP SHEETS: 115F 115G 04-0123 116B 6527 13942 TERASMAE, J., O.L. HUGHES 1966 Late Wisconsin chronology and history of vegetation in the Ogilvie Mountains, Yukon Territory, Canada. The Palaeobotanist 15:235-242. MAIN SUBJECT: Quaternary Geoscience OTHER SUBJECTS: Meteorology/Vegetation OTHER MAP SHEETS: 116G 04-0124 105M 6358 13504 WERNECKE. L. 1932 Glaciation, depth of frost, and ice veins of Keno Hill and vicinity, Yukon Territory. Engineering and Mining Journal 133(1):38-43. MAIN SUBJECT: Quaternary Geoscience OTHER SUBJECTS: Hydrology OTHER MAP SHEETS: 106D 04-0125 105M 6400 13600 BOSTOCK, H.S. 1966 Notes on glaciation in Central Yukon Territory. Geological Survey of Canada, Paper 65-36. MAIN SUBJECT: Quaternary Geoscience OTHER SUBJECTS: Nil OTHER MAP SHEETS: 106D 115I 115J 1150 115P 116A

04-0126 115H 6200 13600 CAMPBELL, R.B. n.d. Glacial geology, Aishihik Lake map-area. Unpublished MS map. Geological Survey of Canada. MAIN SUBJECT: Quaternary Geoscience OTHER SUBJECTS: Nil OTHER MAP SHEETS: Nil 04-0127 115A 6100 13600 CAMPBELL, R.B. Glacial geology, Dezadeash map-area. Unpublished n.d. MS map. Geological Survey of Canada. MAIN SUBJECT: Quaternary Geoscience OTHER SUBJECTS: Nil OTHER MAP SHEETS: Nil 04-0128 105E 6200 13400 CAMPBELL, R.B. n.d. Glacial geology, Laberge map-area. Unpublished MS map. Geological Survey of Canada. MAIN SUBJECT: Quaternary Geoscience OTHER SUBJECTS: Nil OTHER MAP SHEETS: Nil 04-0129 105L 6300 13400 CAMPBELL, R.B. 1967 Glacial geology - Glenlyon map-area. Geological Survey of Canada, Map 1222A. See also Geological Survey of Canada, Memoir 352. MAIN SUBJECT: Quaternary Geoscience OTHER SUBJECTS: Nil OTHER MAP SHEETS: Nil 04-0130 1151 6300 13600 - HUGHES, O.L. Surficial geology - Carmacks map-area. Unpublished n.d. MS map. Geological Survey of Canada. MAIN SUBJECT: Quaternary Geoscience OTHER SUBJECTS: Nil OTHER MAP SHEETS: Nil

```
04-0131 115N 6400 13800
HUGHES, O.L.
     Surficial geology, Stewart River map-area. Unpublished
n.d.
     map. Geological Survey of Canada.
     MAIN SUBJECT: Quaternary Geoscience
      OTHER SUBJECTS: Nil
      OTHER MAP SHEETS: 1150
04-0132 115H 6200 13600
HUGHES, O.L.
n.d. Surficial and glacial geology, Aishihik Lake map-
      area. Unpublished MS map. Geological Survey of
      Canada.
      MAIN SUBJECT: Quaternary Geoscience
      OTHER SUBJECTS: Nil
      OTHER MAP SHEETS: Nil
04-0133 115P 6400 13600
HUGHES, O.L.
     Surficial geology, McQuesten map-area. Unpublished
n.d.
      MS map. Geological Survey of Canada.
      MAIN SUBJECT: Quaternary Geoscience
      OTHER SUBJECTS: Nil
      OTHER MAP SHEETS: Nil
04-0134 106E 6940 14100
HUGHES. O.L.
1972 Surficial geology of northern Yukon Territory and
      northwestern District of Mackenzie. Geological
      Survey of Canada, Paper 69-36. (Includes G.S.C. Map
      1319A).
      MAIN SUBJECT: Quaternary Geoscience
      OTHER SUBJECTS: Nil
      OTHER MAP SHEETS: 106F 106K 106L 116F 116G 116H 116I
                         116J 116K 116N 1160 116P 117A 117B
                         117C 117D
04-0135 106K 6700 13200
HUGHES, O.L.
1972 Unedited drafts of three surficial geology maps with
      legend comprising: surficial geology and geomorphology
      of Ontaratue River (NTS 106J), Martin House (NTS 106K),
      and Travaillant Lake (NTS 1060) at a scale of 1:125,000.
      Geological Survey of Canada, Open-file 108.
      MAIN SUBJECT: Quaternary Geoscience
      OTHER SUBJECTS: Nil
      OTHER MAP SHEETS: Nil
```

04-0136 115A 6100 13600 KINDLE, E.D. 1953 Dezadeash map-area, Yukon Territory. Geological Survey of Canada, Map 1019A. See also Geological Survey of Canada, Memoir 268. MAIN SUBJECT: Quaternary Geoscience OTHER SUBJECTS: Bedrock Geology OTHER MAP SHEETS: Nil 04-0137 115F 6200 13800 MULLER, J.E. 1966 Kluane Lake, Yukon Territory - glaciation. Geological Survey of Canada, Map 1178A. See also Geological Survey of Canada, Memoir 340. MAIN SUBJECT: Quaternary Geoscience OTHER SUBJECTS: Nil OTHER MAP SHEETS: 115G 04-0138 115J 6300 13800 RAMPTON, V.N. n.d. Glacial geology, Snag map-area. Unpublished MS map. Geological Survey of Canada. MAIN SUBJECT: Quaternary Geoscience OTHER SUBJECTS: Nil OTHER MAP SHEETS: 115K 04-0139 106C 6500 13200 RICKER, K.E. 1974 Surficial geology of the Nadaleen River map-area, Yukon and Northwest Territories (106C). Geological Survey of Canada, Open file 207. 34 pp. + map. MAIN SUBJECT: Quaternary Geoscience OTHER SUBJECTS: Nil OTHER MAP SHEETS: Nil 04-0140 117A 6800 13600 RAMPTON, V.N. 1974 Terrain evaluation with respect to pipeline construction, Mackenzie transportation corridor, northern part, Lat. 68⁰N. to coast. Environmental-Social Committee, Northern Pipelines, Task Force on Northern Oil Development Report no. 73-47, Ottawa. MAIN SUBJECT: Quaternary Geoscience OTHER SUBJECTS: Nil OTHER MAP SHEETS: 117C 117D

04-0141 106C 6500 13400 VERNON, P., O.L. HUGHES 1966 Surficial geology, Dawson, Larsen Creek, and Nash Creek map-areas. Geological Survey of Canada, Bulletin no. 136 (includes maps 1170-A, 1171-A, 1172-A). MAIN SUBJECT: Quaternary Geoscience OTHER SUBJECTS: Vegetation OTHER MAP SHEETS: 106D 116A 116B 116C 116G 04-0142 1056 6200 13000 WHEELER, J.O. Glacial geology, Finlayson Lake map-area. Unpubn.d. lished MS map. Geological Survey of Canada. MAIN SUBJECT: Quaternary Geoscience OTHER SUBJECTS: Nil OTHER MAP SHEETS: Nil 04-0143 105F 6200 13200 WHEELER, J.O. n.d. Glacial geology, Quiet Lake map-area. Unpublished MS map. Geological Survey of Canada. MAIN SUBJECT: Quaternary Geoscience OTHER SUBJECTS: Nil OTHER MAP SHEETS: Nil 04-0144 105B 6100 13000 WHEELER, J.O. n.d. Glacial map, Wolf Lake map-area. Unpublished MS map. Geological Survey of Canada. MAIN SUBJECT: Quaternary Geoscience OTHER SUBJECTS: Nil OTHER MAP SHEETS: Nil 04-0145 105K 6300 13200 WHEELER, J.O. n.d. Glacial geology, Tay River map-area. Unpublished MS map. Geological Survey of Canada. MAIN SUBJECT: Quaternary Geoscience OTHER SUBJECTS: Nil OTHER MAP SHEETS: Nil

04-0146 117A 6846 13727 PAMENTER, B. 1970 Drill pads can mollify permafrost. Oilweek 21(42):47-48.MAIN SUBJECT: Quaternary Geoscience OTHER SUBJECTS: Oil and Gas OTHER MAP SHEETS: Nil 04-0147 105C 6100 13200 WHEELER, J.O. n.d. Glacial geology, Teslin map-area. Unpublished MS map. Geological Survey of Canada. MAIN SUBJECT: Quaternary Geoscience OTHER SUBJECTS: Nil OTHER MAP SHEETS: Nil 04-0148 1168 6404 13926 BROOKER, E.W. & ASSOCIATES LTD. 1972 Ground temperature study of Dawson. Consultants report dated September 14, 1972. MAIN SUBJECT: Quaternary Geoscience OTHER SUBJECTS: Hydrology OTHER MAP SHEETS: Nil 04-0149 116N 6929 14100 ADAM, K.M. 1974 Impact from winter road use and misuse. In Environmental impact assessment of the portion of the Mackenzie gas pipeline from Alaska to Alberta, Vol. IV, Research reports, ch. 2. Environment Protection Board, Winnipeg, Man. MAIN SUBJECT: Quaternary Geoscience OTHER SUBJECTS: Transportation/Oil and Gas OTHER MAP SHEETS: 1160 116P 117A 117C 117D 04-0150 095D 6237 14100 EAGER, W.L., W.T. PRYOR 1945 Ice formation on the Alaska Highway. Public Roads 24:55-74, 82. MAIN SUBJECT: Quaternary Geoscience OTHER SUBJECTS: Meteorology 105A 105B 105C 105D 115A 115B 115F OTHER MAP SHEETS: 115G 115K

04-0151 116N 6929 14100 HALL, K.L., et al. 1972 Progress report: arctic oil pipeline research. National Research Council of Canada, Technical Memorandum 104, pp. 215-219. MAIN SUBJECT: Quaternary Geoscience OTHER SUBJECTS: 0il and Gas OTHER MAP SHEETS: 1160 116P 117A 117C 117D 04-0152 105A 6028 12907 HUNTER, C.F. 1962 Engineers build a bridge in the Yukon. Canadian Army Journal 16(2):120-130, 136. MAIN SUBJECT: Quaternary Geoscience OTHER SUBJECTS: Transportation OTHER MAP SHEETS: Nil 04-0153 117A 6938 13907 HUNTER, J.A., L. ROSNUK 1973 Shallow seismic surveys, Yukon coast. In Report of activities, Part A: April to October, 1972. MAIN SUBJECT: Quaternary Geoscience OTHER SUBJECTS: Nil OTHER MAP SHEETS: 117C 117D 04-0154 105D 6043 13503 BROOKER, E.W. & ASSOCIATES LTD. 1971 Soil and foundation conditions, Whitehorse escarpment. Prepared for Canada, Dept. of Transport, Toronto. 18 pp. MAIN SUBJECT: Quaternary Geoscience OTHER SUBJECTS: Nil OTHER MAP SHEETS: Nil 04-0155 105M 6735 13950 JUDGE, A.S. 1973 The thermal regime of the Mackenzie Valley: observations of the natural state. Environmental-Social Committee, Northern Pipelines, Task Force on Northern Oil Development Report no. 73-38, Ottawa. MAIN SUBJECT: Quaternary Geoscience OTHER SUBJECTS: Nil OTHER MAP SHEETS: 1160

04-0156 1150 6404 13925 LISSEY, A. 1970 Description of field work. Prepared for Inland Waters Branch, Canada Dept. of Energy, Mines and Resources, Ottawa. MAIN SUBJECT: Quaternary Geoscience OTHER SUBJECTS: Nil OTHER MAP SHEETS: 116B 04-0157 117A 6940 14100 MacKAY, J.R. 1972 Permafrost and ground ice. In Proceedings, Canadian Northern Pipeline Research Conference, 2-4 Feb., 1972. Assoc. Comm. Geotechnical Research, National Research Council of Canada, Technical Memorandum 104, pp. 235-248. MAIN SUBJECT: Quaternary Geoscience OTHER SUBJECTS: Nil OTHER MAP SHEETS: 117C 117D 04-0158 105J 6300 13000 WHEELER, J.O. n.d. Glacial geology - Sheldon Lake. Unpublished MS map. Geological Survey of Canada. MAIN SUBJECT: Quaternary Geoscience OTHER SUBJECTS: Nil OTHER MAP SHEETS: Nil 04-0159 117A 6938 13907 MacKAY, J.R. 1973 Problems in the origin of massive icy beds, Western Arctic, Canada. Pages 223-227, In North American contribution, permafrost. 2nd International Conference Permafrost, Yakutsk, Siberia. Printing and Publishing Office, National Academy of Science, Washington, D.C. MAIN SUBJECT: Quaternary Geoscience OTHER SUBJECTS: Nil OTHER MAP SHEETS: 117C 117D 04-0160 115G 6123 13813 PRICE, L.W. 1969 The collapse of solifluction lobes as a factor in vegetating blockfields. Arctic 22(4):395-402. Also In Icefield Ranges Research Project, Scientific results, Vol. 2. American Geographical Society, Arctic Institute of North America, pp. 103-107, 1970. MAIN SUBJECT: **Ouaternary** Geoscience OTHER SUBJECTS: Vegetation OTHER MAP SHEETS: Nil

04-0161 115G 6123 13813 PRICE, L.W. 1970 Morphology and ecology of solifluction lobe development - Ruby Range, Yukon Territory. Ph.D. thesis, University of Illinois, Urbana. MAIN SUBJECT: Quaternary Geoscience OTHER SUBJECTS: Vegetation OTHER MAP SHEETS: Nil 04-0162 1156 6123 13813 PRICE, L.W., C.S. ALEXANDER 1971 Methods of measuring mass wasting; review and critique. Proceedings, Association of American Geographers 3:135-139. MAIN SUBJECT: Quaternary Geoscience OTHER SUBJECTS: Nil OTHER MAP SHEETS: Nil 04-0163 116F 6123 13813 PRICE, L.W. 1972 Solifluction rates in the Ruby Range, Yukon Territory: a preliminary report. Pages 56-58 In Adams, W.P. and F.M. Helleiner (Eds.). International Geography 1972. 22nd International Geographical Congress, Toronto, University of Toronto Press. MAIN SUBJECT: Quaternary Geoscience OTHER SUBJECTS: Meteorology OTHER MAP SHEETS: 116G 04-0164 115G 6123 13813 PRICE, L.W. 1972 Upheaved blocks: a curious feature of instability in the tundra. Proceedings of the Association of American Geographers, Vol. 2, pp. 106-110. Also In Icefield Ranges Research Project, Scientific Results, Vol. 3. American Geographical Society, Arctic Institute of North America, pp. 177-181, 1972. MAIN SUBJECT: Quaternary Geoscience OTHER SUBJECTS: Nil OTHER MAP SHEETS: Nil 04-0165 115G 6123 13813 PRICE, L.W. 1972 The periglacial environment, permafrost and man. Association of American Geographers, Commission on College Geography, Resource Paper 14. 88 pp. MAIN SUBJECT: Quaternary Geoscience OTHER SUBJECTS: Nil OTHER MAP SHEETS: Nil

04-0166 115G 6123 13813 PRICE, L.W. 1973 Rates of mass wasting in the Ruby Range, Yukon Territory. Pages 235-245 In North American Contribution, Permafrost. 2nd International Conference on Permafrost, Yakutsk, Siberia. Printing and Publishing Office, National Academy of Science, Washington, D.C. MAIN SUBJECT: Quaternary Geoscience OTHER SUBJECTS: Meteorology/Vegetation OTHER MAP SHEETS: Nil 04-0167 116B 6704 13613 PUFAHL, D.E., et al. 1974 Observations on recent highway cuts in permafrost. Environmental-Social Committee, Northern Pipelines, Task Force on Northern Oil Development Report no. 74-32, Ottawa. MAIN SUBJECT: Quaternary Geoscience OTHER SUBJECTS: Nil OTHER MAP SHEETS: 116G 116H 116I 116P 04-0168 116B 6704 13613 QUONG, J.Y.C. 1971 Highway construction and permafrost with special reference to the active layer. Canada, Dept. of Public Works, Yukon District, Y.T. 25 pp. MAIN SUBJECT: Quaternary Geoscience OTHER SUBJECTS: Transportation OTHER MAP SHEETS: 116G 116H 116I 116P 04-0169 117A 6940 14100 RAMPTON, V.N. 1971 Ground ice conditions: Yukon Coastal Plain and adjacent areas. In Report of Activities, Part B: November 1970 to March 1971. Geological Survey of Canada, Paper 71-1 (Part B), pp. 128-130. MAIN SUBJECT: Quaternary Geoscience OTHER SUBJECTS: Nil OTHER MAP SHEETS: 117C 117D 04-0170 1150 6404 13925 TYRRELL, J.B. 1904 Crystosphenes or buried ice sheets of ice in tundra of North America. Journal of Geology 12(3):232-236. MAIN SUBJECT: Quaternary Geoscience OTHER SUBJECTS: Nil OTHER MAP SHEETS: 116B

```
04-0171 116B 6404 13923
TYRRELL, J.B.
J1910 Rock glacier or crystocrenes. Journal of Geology
      18:549-553.
      MAIN SUBJECT: Quaternary Geoscience
      OTHER SUBJECTS: Nil
      OTHER MAP SHEETS: Nil
04-0172 1150 6404 13925
TYRRELL, J.B.
1917 The frozen muck in the Klondike District, Yukon
      Territory. Transactions, Royal Society of Canada
      (Ser.3), 4(Sec. 4):39-46.
      MAIN SUBJECT: Quaternary Geoscience
      OTHER SUBJECTS: Nil
      OTHER MAP SHEETS: 116B
04-0173 117D 6918 13822
CARSON, J.M., et al.
1975 Marine seismic refraction profiling Kay Point,
      Yukon Territory. In Report of activities, Part
      B. Geological Survey of Canada, Paper 75-1B,
      pp. 9-12.
      MAIN SUBJECT: Quaternary Geoscience
      OTHER SUBJECTS: Nil
      OTHER MAP SHEETS: Nil
04-0174 117A 6934 13850
MacKAY, J.R.
1972 Offshore permafrost and ground ice, southern
      Beaufort Sea, Canada. Canadian Journal of
      Earth Sciences 9(11):1550-1561.
      MAIN SUBJECT: Quaternary Geoscience
      OTHER SUBJECTS: Nil
      OTHER MAP SHEETS: 117D
04-0175 117A 6857 13710
SHEARER, J.M.
1971 Preliminary interpretation of shallow seismic
      reflection profiles from the west side of Mac-
      kenzie Bay, Beaufort Sea. Geological Survey
      of Canada, Paper 71-1 (Pt.B), pp. 128-138.
      MAIN SUBJECT: Quaternary Geoscience
      OTHER SUBJECTS: Nil
      OTHER MAP SHEETS: 117D
```

04-0176 117A 6930 13627 SHEARER, J.M., S. BLASCO 1975 Further observations of the scouring phenonema in the Beaufort Sea. In Report of Activities, Part A: April to October, 1975. Geological Survey of Canada, Paper 75-1 (Pt.A), pp. 483-493. MAIN SUBJECT: Quaternary Geoscience OTHER SUBJECTS: Nil OTHER MAP SHEETS: 117D 04-0177 117C 7000 13800 VILKS, G. 1973 Ecology of recent planktonic Foraminifera in the surface waters of the Beaufort Sea. In Report of activities, Part A: April to October, 1972. Geological Survey of Canada, Paper 73-1 (Pt.A), pp. 122-123. MAIN SUBJECT: Quaternary Geoscience OTHER SUBJECTS: Nil OTHER MAP SHEETS: 117D 04-0178 117A 6940 14100 LEWIS, C.P., D.L. FORBES 1974 Sediments and sedimentary processes, Yukon Beaufort Sea Coast. Terrain Sciences Division, Geological Survey of Canada, Dept. of Energy, Mines and Resources. Environmental-Social Committee, Northern Pipelines, Task Force on Northern Oil Development Report no. 74-29, Ottawa. MAIN SUBJECT: Quaternary Geoscience OTHER SUBJECTS: Hydrology OTHER MAP SHEETS: 117C 117D 04-0179 095D 6237 14100 HUNTLEY, T.A., R.F. ROYALL 1945 Construction of the Alaska Highway. U.S. Public Roads Commission No. P-3471, Washington, D.C. 176 pp. MAIN SUBJECT: Quaternary Geoscience OTHER SUBJECTS: Transportation OTHER MAP SHEETS: 105A 105B 105C 105D 115A 115B 115F 115G 115K 04-0180 105D 6100 13400 WHEELER, J.O. 1961 Map of glacial features of Whitehorse map-area, Yukon Territory (Fig. 1 and Chapter II). In Wheeler, J.O. Whitehorse map-area. Geological Survey of Canada, Memoir 312. MAIN SUBJECT: Quaternary Geoscience OTHER SUBJECTS: Nil OTHER MAP SHEETS: Nil

```
04-0181 106D 6451 13403
GRAY, J.T.
1972 Postglacial rock wall recession in the Ogilvie
      and Wernecke Mountains, central Yukon Territory.
      In Adams, W.P. and F.M. Helleiner (Eds.). Interna-
      tional Geography 1972, Vol. 1, pp. 24-26. Paper
      Submitted to the 22nd International Geographical
      Congress, Montreal Canada. University of Toronto
      Press.
      MAIN SUBJECT: Quaternary Geoscience
      OTHER SUBJECTS: Nil
      OTHER MAP SHEETS: 116B
04-0182 1150 6341 13838
LAMBE, L.M.
1911 On Arctotherium from the Pleistocene of Yukon.
      Canadian Field Naturalist 25(2):21-26.
      MAIN SUBJECT: Quaternary Geoscience
      OTHER SUBJECTS: Nil
      OTHER MAP SHEETS: Nil
04-0183 115B 6044 13908
LOOMIS, S.R.
1969 Morphology and structure of an ice-cored medial
      moraine, Kaskawulsh Glacier, Yukon. M.A. thesis,
      University of Michigan. (See also: 1968, Proc.
      19th Alaskan Science Conference, p. 42; 1970, Proc.
      Assoc. Amer. Geog., Vol. 2, pp. 88-92; 1970, Icefield
      Ranges Research Project, Scientific results, Vol. 2,
      American Geographical Society, Arctic Institute of
      North America, pp. 27-31; 1970, Arctic Institute of
      North America, technical paper 57, pp. 1-65; 1971,
      Symp. Natural and Physiolog. Environment of the St.
      Elias Mountains, Alaska and Yukon, University of Mich.).
      MAIN SUBJECT: Quaternary Geoscience
      OTHER SUBJECTS: Nil
      OTHER MAP SHEETS: Nil
04-0184 1150 6404 13925
OSGOOD, W.H.
1905 Scaphoceros tyrrelli, an extinct ruminant from the
      Klondike gravels. Smithsonian Miscellaneous
      Collection (Quarterly Issue), pp. 173-185.
      MAIN SUBJECT: Quaternary Geoscience
      OTHER SUBJECTS: Nil
      OTHER MAP SHEETS: 116B
04-0185 095D 6043 13503
RAUP, H.M., C.S. DENNY
     Photo interpretation of vegetation along southern
n.d.
      part of Alaska Highway: its use as an indicator
      of the kind of ground. U.S. Geological Survey,
      Open File Report no. 50.
      MAIN SUBJECT: Quaternary Geoscience
      OTHER SUBJECTS: Vegetation
      OTHER MAP SHEETS: 105A 105B 105C 105D
```

04-0186 105K 6213 13322 RIPLEY, KLOHN AND LEONOFF LTD. 1967 Proposed Pelly River bridge. Part of the Anvil Mining Project report prepared by Ripley, Klohn and Leonoff, Ltd. MAIN SUBJECT: Quaternary Geoscience OTHER SUBJECTS: Nil OTHER MAP SHEETS: Nil 04-0187 105K 6214 13321 RIPLEY, KLOHN AND LEONOFF LTD. 1967 Foundation conditions proposed Anvil Mines Townsite (preliminary report). MAIN SUBJECT: Quaternary Geoscience OTHER SUBJECTS: Nil OTHER MAP SHEETS: Nil 04-0188 115G 6157 13953 RUST, B.R. 1972 Structure and process in a braided river. Sedimentology 18(3-4):221-245. MAIN SUBJECT: Quaternary Geoscience OTHER SUBJECTS: Hydrology OTHER MAP SHEETS: Nil 04-0189 115G 6118 13957 BERG, T. 1968 Push moraines of the Steele Glacier. Paper presented at Symposium on Surging Glaciers, Banff, June 6-8, 1968. MAIN SUBJECT: Quaternary Geoscience OTHER SUBJECTS: Nil OTHER MAP SHEETS: Nil 04-0190 115F 6119 13948 SHARP, R.P. 1949 Studies of supraglacial debris on valley glaciers. American Journal of Science 247(5):289-315. MAIN SUBJECT: Quaternary Geoscience OTHER SUBJECTS: Meteorology OTHER MAP SHEETS: 115G

04-0191 105D 6237 14100 STICHT, J.H. 1951 Geomorphology and glacial geology along the Alaska Highway in Yukon Territory and Alaska. Ph.D. thesis, Harvard University. 176 pp. MAIN SUBJECT: Quaternary Geoscience OTHER SUBJECTS: Nil OTHER MAP SHEETS: 115A 115B 115F 115G 115K 04-0192 105D 6237 14100 HAKE, B.F. "Glaciers" on Alcan Highway, Whitehorse, Y.T. to 1943 Fairbanks, Alaska. 241 pp. MAIN SUBJECT: Quaternary Geoscience OTHER SUBJECTS: Nil OTHER MAP SHEETS: 115A 115B 115F 115G 115K 04-0193 115F 6314 13955 HAYES, C.W., A.H. BROOKS 1905 Ice cliffs on White River, Yukon Territory. National Geographic Magazine 11(5):199-201. MAIN SUBJECT: Quaternary Geoscience OTHER SUBJECTS: Nil OTHER MAP SHEETS: 115J 115K 115N 1150 04-0194 117A 6945 13650 MacKAY, J.R. 1959 Glacier ice-thrust features of the Yukon Coast. Canada, Dept. of Mines and Technical Surveys, Geographical Bulletin no. 13, pp. 5-21. MAIN SUBJECT: Quaternary Geoscience OTHER SUBJECTS: Nil OTHER MAP SHEETS: 117D 04-0195 115A 6100 13600 MILLER, M.M., J.H. ANDERSON 1968 Rock glaciers of the Dezadeash District, St. Elias Mountains, Yukon Territory. In Science and the North. Proceedings of the 19th Alaska Science Conference, Whitehorse, pp. 45-46. Alaska Division of the American Association for the Advancement of Science. Abstract only. MAIN SUBJECT: Quaternary Geoscience OTHER SUBJECTS: Nil OTHER MAP SHEETS: Nil

04-0196 116B 6704 13613 QUONG, J.Y.C. 1971 Highway construction and permafrost with special reference to the active layer. National Research Council of Canada, Technical Memorandum 103, pp. 50-53. MAIN SUBJECT: Quaternary Geoscience OTHER SUBJECTS: Transportation OTHER MAP SHEETS: 116G 116H 116I 116P 04-0197 115F 6119 13948 SHARP, R.P. 1942 Ground-ice mounds in tundra. Geographical Review 32:417-423. MAIN SUBJECT: Quaternary Geoscience OTHER SUBJECTS: Hydrology OTHER MAP SHEETS: 115G 04-0198 116G 6700 13613 RICHARDSON, N.W., E.K. SAUER 1974 Terrain evaluation of the Dempster Highway across the Eagle Plain and along the Richardson Mountains. In New frontiers in geotechnical engineering. Paper presented to the 27th Canadian Geotechnical Conference, Edmonton, Alberta, Nov. 1974. MAIN SUBJECT: Quaternary Geoscience OTHER SUBJECTS: Nil OTHER MAP SHEETS: 116H 116I 04-0199 115B 6101 13831 NICKLING, W.G. 1974 Mechanics of loess transport, Slims River Valley, Yukon Territory. Ph.D. thesis, University of Ottawa, Dept. of Geography, Ottawa, Ont. MAIN SUBJECT: Quaternary Geoscience OTHER SUBJECTS: Nil OTHER MAP SHEETS: 115G 04-0200 105D 6700 14054 CAIRNES, D.D. 1912 Some suggested new physiographic terms (equiplanation, deplanation, and applanation). American Journal of Science (Ser.4) 34:75-87. MAIN SUBJECT: Quaternary Geoscience OTHER SUBJECTS: Nil OTHER MAP SHEETS: 116K

04-0201 1151 6323 13641 CARSON, P.J. 1955 Ice bridges. Royal Engineers Journal, June 1955, pp. 166-176. MAIN SUBJECT: Quaternary Geoscience OTHER SUBJECTS: Transportation OTHER MAP SHEETS: 115P 04-0202 1150 6355 13918 TYRRELL, J.B. 1903 A peculiar artesian well in the Klondike. Engineering and Mining Journal 75(5):188. MAIN SUBJECT: Quaternary Geoscience OTHER SUBJECTS: Hydrology/Bedrock Geology OTHER MAP SHEETS: Nil 04-0203 1150 6342 13838 GILMORE, C.W. 1908 Smithsonian exploration in Alaska in 1907 in search of Pleistocene fossil vertebrates. Smithsonian Miscellaneous Collection 51:1-38. MAIN SUBJECT: Quaternary Geoscience OTHER SUBJECTS: Nil OTHER MAP SHEETS: Nil 04-0204 1150 6343 13841 HAY, O.P. 1917 Description of a new species of extinct horse, Equus lambei from the Pleistocene of Yukon Territory. Proceedings, U.S. National Museum 53: 435-443. MAIN SUBJECT: Quaternary Geoscience OTHER SUBJECTS: Nil OTHER MAP SHEETS: Nil 04-0205 1150 6342 13838 OSGOOD, W.H. 1905 Mastodon remains in the Yukon valley. Proceedings, Biological Society of Washington 17:254-255. MAIN SUBJECT: Quaternary Geoscience OTHER SUBJECTS: Nil OTHER MAP SHEETS: Nil

```
04-0206 1150 6359 13917
QUACKENBUSH, L.S.
1909 Notes on Alaskan mammoth expeditions of 1907 and 1908.
      Bulletin of the American Museum of Natural History
      26:87-130.
      MAIN SUBJECT: Quaternary Geoscience
      OTHER SUBJECTS: Nil
      OTHER MAP SHEETS: Nil
04-0207 1150 6355 13918
BAIRD, A.
1955 Search for a submerged channel. Western Miner and
      Oil Review, July 1955, pp. 36-37.
      MAIN SUBJECT: Quaternary Geoscience
      OTHER SUBJECTS: Hydrology/Economic Minerals
      OTHER MAP SHEETS: Nil
04-0208 1150 6404 13925
MILNER, M.
      Some geologic and geomorphic features in the Klondike
n.d.
      Goldfields. Mining Section, Oil and Minerals Division,
      Northern Natural Resources and Environment Branch,
      Dept. of Indian Affairs and Northern Development.
      3 pp.
      MAIN SUBJECT: Quaternary Geoscience
      OTHER SUBJECTS: Bedrock Geology/Economic Minerals
      OTHER MAP SHEETS: 116B
04-0209 1150 6402 13915
WHITEAVES, J.F.
1903 Crania of extinct bisons from the Klondike Creek
      gravels. Ottawa Naturalist 16:240-241.
      MAIN SUBJECT: Quaternary Geoscience
      OTHER SUBJECTS: Nil
      OTHER MAP SHEETS: 116B
04-0210 1150 6402 13924
WILLIAMS, M.Y.
1937 Three skulls of Bison crassicornis Richardson from
      the Yukon. Transactions, Royal Society of Canada,
      3rd Series, Section IV, Vol. 31, pp. 105-110.
     MAIN SUBJECT: Quaternary Geoscience
      OTHER SUBJECTS: Nil
      OTHER MAP SHEETS: 116B
```

```
04-0211 116H 6638 13750
DIER, J.S.
1969 Techniques for setting drill rig piling and surface
      casing under permafrost conditions. In Brown, R.J.E.
      (Ed.). Proceedings of the third Canadian conference
      on permafrost, 14 and 15 January, 1969. National
      Research Council of Canada, Technical Memorandum No.
      96, pp. 163-173.
      MAIN SUBJECT: Quaternary Geoscience
      OTHER SUBJECTS: 011 and Gas
      OTHER MAP SHEETS: 116I 116J
04-0212 116C 6426 14044
DREWE, J.G.
1969 Design and construction problems at the Clinton Mine
      of Cassiar Asbestos Corporation Limited. In
      Brown, R.J.E. (Ed.). Proceedings of the third Canadi-
      an conference on permafrost, 14 and 14 January, 1969.
      National Research Council of Canada, Technical Memo-
      randum No. 96, pp. 71-78.
      MAIN SUBJECT: Quaternary Geoscience
      OTHER SUBJECTS: Nil
      OTHER MAP SHEETS: Nil
04-0213 ALL 6940 14100
PĖWÉ, T.L.
1973 Ice wedge casts and post permafrost in North America.
      Geoforum 15:15-26.
      MAIN SUBJECT: Quaternary Geoscience
      OTHER SUBJECTS: Nil
      OTHER MAP SHEETS: ALL
04-0214 116N 6929 14100
HARWOOD, T.A.
      Some possible problems with pipelines in permafrost
1969
      regions. In Brown, R.J.E. (Ed.). Proceedings of the
      third Canadian conference on permafrost, 14 and 15
      January, 1969. National Research Council of Canada,
      Technical Memorandum No. 96, pp. 79-84.
      MAIN SUBJECT: Quaternary Geoscience
      OTHER SUBJECTS: 011 and Gas
      OTHER MAP SHEETS: 1160 116P 117A 117C 117D
04-0215 106E 6800 13600
HUGHES, O.L., et al.
1973 Terrain evaluation with respect to pipeline construc-
      tion, Mackenzie transportation corridor, central part,
      Lat. 64<sup>0</sup> to 68<sup>0</sup> N. Environmental-Social Committee,
Northern Pipelines, Task Force on Northern Oil Develop-
      ment, Report No. 73-37, Ottawa.
      MAIN SUBJECT: Quaternary Geoscience
      OTHER SUBJECTS: Hydrology
      OTHER MAP SHEETS: 106F 106K 106L 116I 116N 1160 116P
```

04-0216 117A 6800 13600 RAMPTON, V.N. 1974 Terrain maps - Mackenzie Valley -- surficial and landform maps: Aklavik (107B/W3), Blow River (117A), Demarcation Point (117C) and Herschel Island (117D). Geological Survey of Canada, Open File 191. MAIN SUBJECT: Quaternary Geoscience OTHER SUBJECTS: Nil OTHER MAP SHEETS: 117C 117D 04-0217 117A 6800 13600 RAMPTON, V.N. 1970 Preliminary drafts of surficial geology maps covering parts of NTS 107B, 117A, 117C, and 117D. Geological Survey of Canada, Open File 21. MAIN SUBJECT: Quaternary Geoscience OTHER SUBJECTS: Nil OTHER MAP SHEETS: 117C 117D 04-0218 105F 6151 13218 MacLEOD, N.R., D.W. HAYLEY 1974 Ketza River bridge - foundation evaluation. Report prepared by EBA Engineering Consultants Ltd. for Yukon Territorial Government. 7 pp. + Appendices. MAIN SUBJECT: Quaternary Geoscience OTHER SUBJECTS: Nil OTHER MAP SHEETS: Nil 04-0219 105A 6056 12913 MacLEOD, N.R., L.A. BALANKO 1974 Tuchitua River bridge - foundation evaluation. Report prepared by EBA Engineering Consultants Ltd. for Yukon Territorial Government. 7 pp. + Appendices. MAIN SUBJECT: Quaternary Geoscience OTHER SUBJECTS: Nil OTHER MAP SHEETS: Nil 04-0220 105D 6108 13521 YUKON TERRITORIAL GOVERNMENT, HIGHWAYS DIVISION 1972 Whitehorse Keno road - Mile 0.7 to 24.8, foundation drill and auger tests. MS report and data. Whitehorse, Y.T. MAIN SUBJECT: Quaternary Geoscience OTHER SUBJECTS: Nil OTHER MAP SHEETS: 105E

```
04-0221 116G 6700 13613
RICHARDSON, N.W., E.K. SAUER
1975 Terrain evaluation of the Dempster Highway across
      the Eagle Plain and along the Richardson Mountains,
      Yukon Territory. Canadian Geotechnical Journal
      12(3):296-321.
      MAIN SUBJECT: Quaternary Geoscience
      OTHER SUBJECTS: Bedrock Geology/Industrial Sur-
                       ficial Deposits/Vegetation
      OTHER MAP SHEETS: 116H 116I
04-0222 1150 6813 14100
HARINGTON, C.R.
1970 Ice age mammal research in the Yukon Territory and
      Alaska. Pages 35-52 In Smith, R.A. and J.W. Smith
      (Eds.). Early man and environments in northwest
      North America. Proceedings of the Second annual
      Paleoenvironmental Workshop of the University of
      Calgary Archaeological Association. University
      of Calgary Student Press, Calgary, Alberta.
      MAIN SUBJECT: Quaternary Geoscience
      OTHER SUBJECTS: Archaeological Resources
      OTHER MAP SHEETS: 116B 116N 1160 117A 117B
04-0223 116C 6940 14100
DAWSON, G.M.
1894 Notes on the occurrence of mammoth remains in the
      Yukon District of Canada, and in Alaska. Quarterly
      of the Geological Society of London 10(Feb. 1894):
      1-9.
      MAIN SUBJECT: Quaternary Geoscience
      OTHER SUBJECTS: Nil
      OTHER MAP SHEETS: ALL
04-0224 1150 6343 13841
LAMBE, L.M.
1911 Paleontological Division. Geological Survey
      Branch, Summary report for 1910, pp. 269-280, Ottawa.
      MAIN SUBJECT: Quaternary Geoscience
OTHER SUBJECTS: Nil
      OTHER MAP SHEETS: Nil
04-0225 116B 6400 13905
LAMBE, L.M.
1912 Paleontological Division - Vertebrates. Geological
      Survey Branch, Summary report for 1911, pp. 346-
      349, Ottawa.
      MAIN SUBJECT: Quaternary Geoscience
      OTHER SUBJECTS: Nil
      OTHER MAP SHEETS: Nil
```

```
04-0226 1150 6724 13701
LAMBE, L.M.
1914 Report of the vertebrate palaeontologist. Geologi-
      cal Survey Branch, Summary Report for 1912, pp.
      397-403, Ottawa.
     MAIN SUBJECT: Quaternary Geoscience
     OTHER SUBJECTS: Nil
     OTHER MAP SHEETS: 116B 116P
04-0227 1151 6322 13640
REED, W.E., et al.
1975 Depositional environment interpretation from
      settling - velocity (Psi) determinations. Bulletin
     of the Geological Society of America 86(9):1321-
      1328.
      MAIN SUBJECT: Quaternary Geoscience
      OTHER SUBJECTS: Nil
      OTHER MAP SHEETS: 115P
04-0228 115G 6121 13847
LONG, A.
1965 Smithsonian Institution radiocarbon measurements
      II. Radiocarbon 7:245-256.
      MAIN SUBJECT: Quaternary Geoscience
      OTHER SUBJECTS: Nil
      OTHER MAP SHEETS: Nil
04-0229 1161 6642 13720
ANDERSON, G.W.
1971 Near-gauge holes through permafrost. Oil and Gas
      Journal 69(38):128.
      MAIN SUBJECT: Quaternary Geoscience
      OTHER SUBJECTS: 011 and Gas
      OTHER MAP SHEETS: Nil
04-0230 1161 6642 13720
ANDERSON, G.W.
1971 Stable foam circulation cuts surface hole costs.
      World Oil 173(4):39-42.
      MAIN SUBJECT: Quaternary Geoscience
      OTHER SUBJECTS: Oil and Gas
      OTHER MAP SHEETS: Nil
```

```
04-0231 117A 6811 14000
GIDLEY, J.W.
1913 Notice of the occurrence of a Pleistocene camel
      north of the Arctic Circle. Smithsonian Miscel-
      laneous Collection 60(26):2 pp.
      MAIN SUBJECT: Quaternary Geoscience
      OTHER SUBJECTS: Nil
      OTHER MAP SHEETS: 117B
04-0232 095D 6237 14100
THOMSON, S.
1966 Icings on the Alaska Highway. Proceedings, Perma-
      frost International Conference at Purdue Univer-
      sity. National Academy of Science, National
      Research Council, Publication no. 1287, pp. 526-
      529.
      MAIN SUBJECT: Quaternary Geoscience
      OTHER SUBJECTS: Transportation
      OTHER MAP SHEETS: 105A 105B 105C 105D 115A 115B 115F
                         115G 115K
04-0233 1150 6404 13925
CLARK, T.H.
1927 A fossil bison skull from Yukon Territory. Canadian
      Field Naturalist 41(3):45-47.
      MAIN SUBJECT: Quaternary Geoscience
      OTHER SUBJECTS: Nil
      OTHER MAP SHEETS: 116B
04-0234 1156 6124 13942
RUST, B.R.
1975 Fabric and structure in glacio-fluvial gravels.
      Society of Economic Paleontologists and Mineralo-
      gists, Special Publication no. 23, pp. 238-248.
      MAIN SUBJECT: Quaternary Geoscience
      OTHER SUBJECTS: Nil
      OTHER MAP SHEETS: Nil
04-0235 117D 6922 13931
MacKAY, J.R.
1958 A subsurface organic layer associated with perma-
      frost in the western Arctic. Canada, Dept. of
      Mines and Technical Surveys, Geographical Branch
      Paper no. 18. 12 pp.
      MAIN SUBJECT: Quaternary Geoscience
      OTHER SUBJECTS: Vegetation
      OTHER MAP SHEETS: Nil
```

```
04-0236 1150 6346 13853
GUTHRIE, R.D.
1966 The extinct wapiti of Alaska and Yukon Territory.
     Canadian Journal of Zoology 44(1):47-57.
     MAIN SUBJECT: Quaternary Geoscience
     OTHER SUBJECTS: Nil
     OTHER MAP SHEETS: Nil
04-0237 117B 6812 14000
HARINGTON, C.R.
1971 Ice age mammals in Canada. Arctic Circular 12(2):
     66-89.
     MAIN SUBJECT: Quaternary Geoscience
     OTHER SUBJECTS: Nil
     OTHER MAP SHEETS: Nil
04-0238 117B 6812 14000
HARINGTON, C.R.
1974 Animal life in the ice age. Canadian Geographical
     Journal 88(4):38-43.
     MAIN SUBJECT: Quaternary Geoscience
     OTHER SUBJECTS: Nil
     OTHER MAP SHEETS: Nil
04-0239 1156 6102 13832
JOHNSON, J.P.
1970 The Icefield Ranges Research Project - rock glaci-
     ers. Ice 33:7.
     MAIN SUBJECT: Quaternary Geoscience
     OTHER SUBJECTS: Hydrology
     OTHER MAP SHEETS: Nil
04-0240 115G 6102 13832
JOHNSON, P.G.
1972 Stop 7: rock glacier, 1 mile (1.6 km) north by
     foot trail from Mile 1061 (km 1697.6), Alaska
     Highway. Pages 17-18 In Hughes, O.L., et al.
      (Eds.). Quaternary geology and geomorphology,
     southern and central Yukon (Northern Canada).
     24th International Geological Congress Guidebook,
     Field Excursion 411, 59 pp.
     MAIN SUBJECT: Quaternary Geoscience
     OTHER SUBJECTS: Nil
     OTHER MAP SHEETS: Nil
```

```
04-0241 115B 6142 14034
JOHNSON, P.G.
1972 Variations in the degradation of Neoglacial ice-
      cored moraines, St. Elias Mountains, Yukon Ter-
      ritory. Pages 29-31 In Adams, W.P., and F.M.
      Helleiner (Eds.). International Geography 1972, Vol. 1.
      22nd International Geographical Congress, Montreal,
      Canada. Toronto, University of Toronto Press.
      MAIN SUBJECT: Quaternary Geoscience
      OTHER SUBJECTS: Meteorology/Vegetation
      OTHER MAP SHEETS: 115F 115G
04-0242 115G 6109 13931
LOUGEAY, R.
1972 Thermal contrasts between ice-cored detrital
      surfaces. Pages 159-161 In Adams, W.P., and F.M.
      Helleiner (Eds.). International Geography 1972, Vol. 1.
      22nd International Geographical Congress, Montreal,
      Canada. Toronto, University of Toronto Press.
      MAIN SUBJECT: Quaternary Geoscience
      OTHER SUBJECTS: Meteorology/Hydrology
      OTHER MAP SHEETS: Nil
04-0243 1160 6812 14000
MATTHEWS, J.V.
1975 Insects and plant macrofossils from two Quaternary
      exposures in the Old Crow - Porcupine Region, Yukon
      Territory, Canada. Arctic and Alpine Research 7(3):
      249-259.
      MAIN SUBJECT: Quaternary Geoscience
      OTHER SUBJECTS: Nil
      OTHER MAP SHEETS: 117B
04-0244 106E 6700 13250
CANADIAN AERO SERVICE LTD.
1961 Access route study, Taylor Area, Yukon Territory.
      Prepared for Great Plains Development Company of
      Canada, Ltd. 14 pp. + Photomaps.
MAIN SUBJECT: Quaternary Geoscience
      OTHER SUBJECTS: Transportation/Oil and Gas
      OTHER MAP SHEETS: 106F 106K
04-0245 115F 6123 13813
PRICE, L.W.
1971 Geomorphic effect of the arctic ground squirrel in
      an alpine environment. Geografiska Annaler Ser. A,
      53:100-106.
      MAIN SUBJECT: Quaternary Geoscience
      OTHER SUBJECTS: Furbearers and Large Carnivores
      OTHER MAP SHEETS: 115G
```

04-0246 106A 6451 13403 WILLIAMS, P.J. 1970 Processes of slope formation: recent quantitative studies in Canada. Annals Geomorph., Supp. No. 7: 67-70. MAIN SUBJECT: Quaternary Geoscience OTHER SUBJECTS: Nil OTHER MAP SHEETS: 106D 116B 04-0247 117A 7000 13600 LEWIS, C.F.M., et al. 1976 Ice scour on the Canadian Beaufort Sea Continental Shelf. In Program with Abstracts, Vol. 1, annual meetings. Geological Association of Canada and Mineralogical Association of Canada, pp. 83. MAIN SUBJECT: Quaternary Geoscience OTHER SUBJECTS: Nil OTHER MAP SHEETS: 117D 04-0248 1158 6200 13800 BAIRD, D.M. 1964 Geology and landforms as illustrated by selected Canadian topographic maps. Geological Survey of Canada, Paper 64-21. MAIN SUBJECT: Quaternary Geoscience OTHER SUBJECTS: Nil OTHER MAP SHEETS: 115C 115F 115G 04-0249 095E 6530 14100 BOSTOCK, H.S. 1952 Map of the Upper Yukon River basin in Yukon Territory, and adjacent parts of the Northwest Territories and northern British Columbia, showing distribution and thickness of Recent volcanic ash deposits (Figure 1 and Chapters II, III). Pages 5-14 In Bostock, H.S. Geology of Northwest Shakwak Valley, Yukon Territory. Geological Survey of Canada, Memoir 267. MAIN SUBJECT: Quaternary Geoscience OTHER SUBJECTS: Bedrock Geology/Economic Minerals OTHER MAP SHEETS: 105A 105B 105C 105D 105E 105F 105G 105H 105I 105J 105K 105L 105M 105N 1050 105P 106B 106C 106D 115A 115B 115C 115F 115G 115H 115I 115J 115K 115N 115O 115P 116B 116C 116F 116G 04-0250 105B 6400 13400 BOSTOCK, H.S., et al. 1964 Multiple glaciation of southern Yukon Territory. In Summary of activities: office and laboratory, 1963. Geological Survey of Canada, Paper 64-2, pp. 23-24. MAIN SUBJECT: Quaternary Geoscience OTHER SUBJECTS: Nil 105C 105D 105E 105F 105G 105J 105K OTHER MAP SHEETS: 105L 105M 106D 115A 115F 115G 115H 115I 115J 115K 1150 115P 116A 116B 116C

04-0251 105B 6500 13100 CANADA, DEPARTMENT OF THE INTERIOR Information respecting the Yukon District from the 1897 reports of Wm. Ogilvie (Dominion Land Surveyor) and from other sources. Dept. of the Interior, Government Printing Bureau, Ottawa. MAIN SUBJECT: Quaternary Geoscience OTHER SUBJECTS: Meteorology/Settlement Patterns/ Economic Minerals - Bedrock/Forestry/ Agriculture/Fisheries Resources/ Furbearers and Large Carnivores/ Birds OTHER MAP SHEETS: 105C 105D 105E 105F 105G 105J 105K 105L 105M 105N 1050 106B 106C 106D 115A 115B 115F 115G 115H 115I 115J 115K 115N 115O 115P 116A 116B 116C 04-0252 095C 6530 13200 CAPPS, S.R. 1915 An ancient volcanic eruption in the upper Yukon basin. U.S. Geological Survey, Professional Paper 95-D, pp. 59-64. MAIN SUBJECT: Quaternary Geoscience OTHER SUBJECTS: Nil OTHER MAP SHEETS: 095D 095E 105A 105B 105C 105D 105E 105F 105G 105H 105I 105J 105K 105L 105M 105N 1050 105P 106B 106C 106D 106E 106F 115A 115B 115C 115F 115G 115H 115I 115J 115K 115N 1150 115P 116A 116B 116C 116F 116G 116H 04-0253 095B 6300 12940 DAWSON, G.M. 1888 Recent observations on the glaciation of British Columbia and adjacent regions. Geol. Magazine (New Series, Decade III) 5:347-350. MAIN SUBJECT: Quaternary Geoscience OTHER SUBJECTS: Nil OTHER MAP SHEETS: 095C 095D 095E 105A 105B 105C 105D 105E 105F 105G 105H 105I 105J 105K 105L 115A 115B 115F 115G 115H 115I 115J 115K 04-0254 115B 6300 14100 DENTON, G.H. 1974 Quaternary glaciations of the White River Valley, Alaska, with a regional synthesis for the northern St. Elias Mountains, Alaska and Yukon Territory. Bulletin of the Geological Society of America 85(6):871-892. See also Stuiver, M., et al. 1969. Quaternary glacial chronology, White River Valley, Northern Wrangell and St. Elias Mountains, Alaska. Geological Society of America, Abstracts with Programs, Part 7:218. MAIN SUBJECT: Quaternary Geoscience OTHER SUBJECTS: Nil OTHER MAP SHEETS: 115C 115F 115G 115J 115K

04-0255 105D 6300 13200 GOLDER ASSOCIATES LTD. 1974 Geotechnical reconnaissance proposed Whitehorse -Faro rail extension. Consultants report dated October, 1974. MAIN SUBJECT: Quaternary Geoscience OTHER SUBJECTS: Settlement Patterns/Transportation/ Industrial Surficial Deposits OTHER MAP SHEETS: 105E 105K 105L 04-0256 115B 6200 13800 GOLDTHWAIT, R.P. 1966 Evidence from Alaskan glaciers of major climatic changes. In World climate from 8000 to 0 B.C., International Symposium, London. Proceedings, London, Royal Meteorological Society, pp. 40-53. MAIN SUBJECT: Quaternary Geoscience OTHER SUBJECTS: Meteorology/Hydrology OTHER MAP SHEETS: 115G 04-0257 095B 6500 13226 HANSON, L.W. 1965 Size distribution of the White River ash, Yukon Territory. M.Sc. thesis, University of Alberta, Edmonton, Alta. 59 pp. MAIN SUBJECT: Quaternary Geoscience OTHER SUBJECTS: Nil OTHER MAP SHEETS: 095C 095D 095E 105A 105B 105C 105D 105E 105F 105G 105H 105I 105J 105K 105L 105M 105N 1050 105P 106B 106C 106D 115A 115B 115F 115G 115H 115I 115J 115K 115N 1150 115P 116A 116B 1160 04-0258 106C 6500 13200 RICKER, K.E. Manuscript surficial geology maps of the Nadaleen n.d. River map-area (106C/1-16). Scale 1:50,000. Unpublished. Geological Survey of Canada, Terrain Sci. Div., Vancouver and Ottawa. MAIN SUBJECT: Quaternary Geoscience OTHER SUBJECTS: Nil OTHER MAP SHEETS: Nil 04-0259 1150 6735 13950 HARINGTON, C.R. 1971 Ice-age mammal research in the Yukon Territory and Alaska. University of British Columbia Law Review 6(1), Supp., pp. 59-73. MAIN SUBJECT: Quaternary Geoscience OTHER SUBJECTS: Nil OTHER MAP SHEETS: 116B 116N 1160

04-0260 105C 6300 13000 1 HAYES, C.W. 1892 An expedition through the Yukon district. National Geographic Magazine 4:117-162. MAIN SUBJECT: Quaternary Geoscience OTHER SUBJECTS: Bedrock Geology/Economic Minerals -Bedrock/Vegetation OTHER MAP SHEETS: 105D 105E 105F 105G 105J 105K 105L 115A 115B 115C 115F 115G 115H 115I 115J 115K 04-0261 106K 6700 13400 ··· HENOCH. W.E.S. 1960 Fluvio-morphological features of the Peel and lower Mackenzie Rivers. Geographical Bulletin 15:31-45. MAIN SUBJECT: Quaternary Geoscience OTHER SUBJECTS: Hydrology/Agriculture OTHER MAP SHEETS: 106L 04-0262 106B 6600 13232 HENOCH, W.E.S. 1960 Geographical Branch survey in the Mackenzie Delta and Peel River area, 1958. Arctic Circular, Aug. 1960, pp. 9-15. MAIN SUBJECT: Quaternary Geoscience OTHER SUBJECTS: Hydrology/Ungulates/Birds OTHER MAP SHEETS: 106C 106E 106F 106L 116A 116H 04-0263 115F 6400 13600 HUGHES, O.L. 1966 Surficial geology studies, Central and southwestern Yukon. In Report of activities, May to October, 1965. Geological Survey of Canada, Paper 66-1, pp. 46. MAIN SUBJECT: Quaternary Geoscience OTHER SUBJECTS: Nil OTHER MAP SHEETS: 115H 115K 1150 115P 04-0264 115H 6200 13600 HUGHES, O.L. 1967 Surficial geology studies, Aishihik Lake map-area. In Report of activities, Part A: May to October, 1966. Geological Survey of Canada, Paper 67-1 (Pt.A), pp. 48-49. MAIN SUBJECT: Quaternary Geoscience OTHER SUBJECTS: Nil OTHER MAP SHEETS: Nil 04-0265 115H 6200 13600 HUGHES, O.L. 1968 Surficial geology, Aishihik Lake, Yukon Territory (115H). In Report of activities, Part A: May to October, 1967. Geological Survey of Canada, Paper 68-1(Pt.A), pp. 168. MAIN SUBJECT: Quaternary Geoscience OTHER SUBJECTS: Nil OTHER MAP SHEETS: Nil

04-0266 116N 6900 13600 HUGHES, O.L. 1969 Pleistocene stratigraphy, Porcupine and Old Crow Rivers, Yukon Territory. In Report of Activities, Part A: April to October, 1968. Geological Survey of Canada, Paper 69-1 (Pt.A), pp. 209-212. MAIN SUBJECT: Quaternary Geoscience OTHER SUBJECTS: Nil OTHER MAP SHEETS: 1160 117A 117B 04-0267 105B 6500 13400 HUGHES, O.L., et al. 1969 Glacial limits and flow patterns, south of 65 degrees north. Geological Survey of Canada, Paper 68-34. (Includes G.S.C. map 6-1968). MAIN SUBJECT: Quaternary Geoscience OTHER SUBJECTS: Nil OTHER MAP SHEETS: 105C 105D 105E 105F 105G 105J 105K 105L 105M 106D 115A 115F 115G 115H 115I 115J 115K 1150 115P 116A 116B 116C 04-0268 106K 6700 13400 HUGHES, O.L., D.A. HODGSON 1972 Quaternary reconnaissance, Northwest District of Mackenzie (106I, J, K, M, N, O). In Report of activities, Part A: April to October, 1971. Geological Survey of Canada, Paper 72-1 (Pt.A), pp. 165-166. MAIN SUBJECT: Quaternary Geoscience OTHER SUBJECTS: Nil OTHER MAP SHEETS: Nil 04-0269 105D 6500 13800 HUGHES, O.L., et al. 1972 Quaternary geology and geomorphology, southern and central Yukon Territory. 24th International Geological Congress, Guidebook, Field Excursion A-11, 59 pp. See Also Geological Survey of Canada, Paper 73-4, pp. 34. MAIN SUBJECT: Quaternary Geoscience OTHER SUBJECTS: Bedrock Geology/Pedology/Industrial Surficial Deposits OTHER MAP SHEETS: 105E 105M 115A 115B 115F 115G 115I 115J 115K 1150 115P 116B 04-0270 106E 6940 14100 HUGHES, O.L. 1972 Surficial geology and land classification, Mackenzie Valley transportation corridor. Proceedings, Canadian Northern Pipeline Research Conference, 2-4 February, 1972. National Research Council of Canada, Assoc. Comm. Geotech. Res., Technical Memorandum no. 104, pp. 17-24. MAIN SUBJECT: Quaternary Geoscience OTHER SUBJECTS: Pedology/Transportation/Industrial Surficial Deposits/Vegetation OTHER MAP SHEETS: 106F 106K 106L 117A 117C 117D

```
04-0271 106E 6800 13600
HUGHES, O.L., et al.
1973 Surficial geology and land classification, Mackenzie
      Valley transportation corridor. In Report of activi-
ties, Part A: April to October, 1972. Geological
      Survey of Canada, Paper 73-1 (Pt.A), pp. 229-230.
      MAIN SUBJECT: Quaternary Geoscience
      OTHER SUBJECTS: Pedology/Industrial Surficial
                       Deposits/Vegetation
      OTHER MAP SHEETS: 106F 106L 116H 116I 116N 1160 116P
04-0272 106E 6900 13600
ISBISTER, A.K.
1845 Some account of Peel River, North America. Journal
      of the Royal Geographical Society 15:332-345.
      MAIN SUBJECT: Quaternary Geoscience
      OTHER SUBJECTS: Bedrock Geology/Vegetation/
                       Furbearers and Large Carnivores
      OTHER MAP SHEETS: 106F 106K 106L 116G 116H 116I 116J
                         1160 116P 117A
04-0273 117A 6940 14100
LEWIS, C.P., B.C. McDONALD
1974 Sediments and sedimentary processes of Western
      Canadian Beaufort Sea Coast. Page 489 In Reed, J.C.
      and J.E. Sater (Eds.). The coast and shelf of
      the Beaufort Sea. Proceedings of a Symposium on
      Beaufort Sea coast and shelf research. Arctic
      Institute of North America, Washington, D.C.
      MAIN SUBJECT: Quaternary Geoscience
      OTHER SUBJECTS: Nil
      OTHER MAP SHEETS: 117C 117D
04-0274 117A 6940 14100
MATTHEWS, J.V.
1975 Incongruence of macrofossil and pollen evidence:
      a case from the Late Pleistocene of the Northern
      Yukon coast. In Report of activities, Part B.
      Geological Survey of Canada, Paper 75-1B, pp. 139-146.
      MAIN SUBJECT: Quaternary Geoscience
      OTHER SUBJECTS: Nil
      OTHER MAP SHEETS: 117B 117C 117D
04-0275 0958 6745 13600
McCONNELL, R.G.
1890
     Glacial features of parts of the Yukon and Mackenzie
      basins. Bulletin of the Geological Society of
      America 1:540-544.
      MAIN SUBJECT: Quaternary Geoscience
      OTHER SUBJECTS: Bedrock Geology
      OTHER MAP SHEETS: 095D 105A 115I 115N 1150 116B 116C
                         116N 1160 116P
```

04-0276 105D 6442 14100 NORDENSKJOLD, N.O. Preliminary notes on the surface geology of the 1899 Yukon Territory. Amer. Geol. Vol. 23, May, pp. 288-298. MAIN SUBJECT: Quaternary Geoscience OTHER SUBJECTS: Nil OTHER MAP SHEETS: 105E 105L 115I 115J 1150 116B 116C 04-0277 105D 6744 13600 OGILVIE, W. 1889 Exploratory survey of part of the Lewes, Tatonduc, Porcupine, Bell, Trout, Peel and Mackenzie Rivers. Canada, Dept. of the Interior, Annual report for 1889 (Pt. 8). MAIN SUBJECT: Quaternary Geoscience OTHER SUBJECTS: General Scientific Observations 105E 105L 115I 115J 1150 115P 116B OTHER MAP SHEETS: 116C 116F 116G 116H 116I 116J 116K 116N 1160 116P 04-0278 1058 6558 14040 OGILVIE, W. 1898 The geography and resources of the Yukon Basin. Geographical Journal 12(1):21-41. MAIN SUBJECT: Quaternary Geoscience OTHER SUBJECTS: General Scientific Observations 105C 105D 105E 105F 105G 105I 105J OTHER MAP SHEETS: 105K 105L 105M 105N 1050 106B 106C 106D 115A 115G 115I 115J 115N 1150 115P 116A 116B 116C 116F 116I 116J 116K 116N 1160 116P 117A 117B 04-0279 115B 6940 14100 PORTER, S.C., G.H. DENTON 1967 Chronology of neoglaciation in the North American Cordillera. American Journal of Science 265(3): 177-210. MAIN SUBJECT: Quaternary Geoscience OTHER SUBJECTS: Nil **OTHER MAP SHEETS:** 115C 115F 115G 115J 115K 116P 117A 117B 117C 117D 04-0280 115A 6200 13800 RAGLE, R.H. 1973 The Icefield Ranges Research Project, 1972. Arctic 26(3):258-263. MAIN SUBJECT: Quaternary Geoscience OTHER SUBJECTS: Meteorology/Hydrology/Archaeological Resources/Vegetation/Furbearers and Large Carnivores OTHER MAP SHEETS: 115B 115C 115F 115G

04-0281 117A 6940 14100 RAMPTON, V.N. 1970 Quaternary geology, Mackenzie Delta and Arctic Coastal Plain, District of Mackenzie (Parts of 107B, 117A, C, D). In Report of activities, Part A: April to October, 1969. Geological Survey of Canada, Paper 70-1 (Pt.A), pp. 181-182. MAIN SUBJECT: Quaternary Geoscience OTHER SUBJECTS: Nil OTHER MAP SHEETS: 117C 117D 04-0282 117D 6938 13906 RAMPTON, V.N. 1972 Quaternary geology, Arctic Coastal plain, District of Mackenzie and Herschel Island, Yukon Territory. In Report of Activities, Part A: April to October, 1971. Geological Survey of Canada, Paper 72-1A, pp. 171-175. MAIN SUBJECT: Quaternary Geoscience OTHER SUBJECTS: Nil OTHER MAP SHEETS: Nil 04-0283 117A 6940 14100 RAMPTON, V.N. 1973 Surficial deposits of Yukon Coastal Plain and adjacent areas (Part of 107B, 117A, C and D). In Report of Activities, Part A: April to October, 1972. Geological Survey of Canada, Paper 73-1 (Pt.A), pp. 237-239. MAIN SUBJECT: Quaternary Geoscience OTHER SUBJECTS: Nil OTHER MAP SHEETS: 117C 117D 04-0284 117A 6940 14100 RAMPTON, V.N., J.B. DUGAL 1974 Quaternary stratigraphy and geomorphic processes on the Arctic Coastal Plain and adjacent areas, Demarcation Point, Yukon Territory to Malloch Hill, District of Mackenzie. In Report of Activities, Part A: April to October, 1973. Geological Survey of Canada, Paper 74-1 (Pt.A), pp. 283. MAIN SUBJECT: Quaternary Geoscience OTHER SUBJECTS: Nil OTHER MAP SHEETS: 117C 117D 04-0285 117A 6940 14100 RAMPTON, V.N. 1973 The influence of ground ice and thermokarst upon the geomorphology of the Mackenzie-Beaufort region. In Fahey, B.D. and R.D. Thomson (Eds.). Research in polar and alpine geomorphology. Third Guelph Symposium on Geomorphology, University of Guelph, Dept. of Geography, Geog. Bull. no. 3. MAIN SUBJECT: Quaternary Geoscience OTHER SUBJECTS: Nil OTHER MAP SHEETS: 117C 117D

04-0286 095D 6043 13504 RAUP, H.M., C.S. DENNY 1951 Photo interpretation of terrain along the southern part of the Alaska Highway. U.S. Geological Survey, Bulletin 963-D, pp. 95-133. MAIN SUBJECT: Quaternary Geoscience OTHER SUBJECTS: Meteorology/Vegetation OTHER MAP SHEETS: 105A 105B 105C 105D 04-0287 105C 6800 13627 RUSSELL, I.C. 1890 Notes on the surface geology of Alaska. Bulletin of the Geological Society of America 1:99-162. MAIN SUBJECT: Quaternary Geoscience OTHER SUBJECTS: Hydrology/Bedrock Geology/Transportation/Vegetation OTHER MAP SHEETS: 105D 105E 105L 115I 115J 115N 1150 116B 116C 116G 116I 116J 1160 116P 04-0288 105F 6200 13200 SCHENK, E.K. 1966 Zur Entstehung der Strangmoore und Aapamoore der Arktis und Subarktis. Zeitschrift fuer Geomorphologie 10(4):345-368.MAIN SUBJECT: Quaternary Geoscience OTHER SUBJECTS: Hydrology/Vegetation OTHER MAP SHEETS: Nil 04-0289 115A 6200 13800 NICKLING. W. 1972 Recent loess deposits, southwestern Yukon Territory: a systematic investigation of related source areas. M.A. thesis, Carleton University, Ottawa. MAIN SUBJECT: Quaternary Geoscience OTHER SUBJECTS: Nil OTHER MAP SHEETS: 115B 115F 115G 04-0290 106D 6600 13800 TERASMAE, J., O.L. HUGHES 1966 Late Wisconsinan chronology and history of vegetation in the Ogilvie Mountains, Yukon Territory, Canada. Proceedings, 22nd International Geological Congress, India, 1964. Also In Paleobotanist 15(1-2):235-242. MAIN SUBJECT: Quaternary Geoscience OTHER SUBJECTS: Meteorology/Vegetation OTHER MAP SHEETS: 116A 116B 116G

04-0291 106D 6938 13906 TERASMAE, J. 1967 Notes on Quaternary paleoecological problems in the Yukon Territory and adjacent areas. Geological Survey of Canada, Paper 67-46. MAIN SUBJECT: Quaternary Geoscience OTHER SUBJECTS: Meteorology/Archaeological Resources/ Vegetation OTHER MAP SHEETS: 106L 116B 116G 116J 1160 116P 117A 117D 04-0292 105D 6400 13800 TYRRELL, J.B. Glacial phenomena in the Canadian Yukon District. 1899 Bulletin of the Geological Society of America 10:193-198. MAIN SUBJECT: Quaternary Geoscience OTHER SUBJECTS: Nil OTHER MAP SHEETS: 115A 115H 115I 1150 04-0293 105A 6441 12900 TYRRELL, J.B. 1900 The basin of the Yukon River in Canada. Scottish Geographical Magazine no. 16:321-341. MAIN SUBJECT: Quaternary Geoscience OTHER SUBJECTS: Meteorology/Hydrology/Bedrock Geology/ Transportation/Economic Minerals -Bedrock/Forestry/Vegetation/Agriculture/Fisheries Resources/Ungulates/ Furbearers and Large Carnivores OTHER MAP SHEETS: 105B 105C 105D 105E 105F 105G 105H 1051 105J 105K 105L 105M 105N 1050 105P 106B 106C 106D 115A 115B 115C 115F 115G 115H 115I 115J 115K 115N 1150 115P 116A 116B 116C 04-0294 106D 6500 13400 VERNON, P., O.L. HUGHES 1964 Surficial geology, Dawson, Larsen Creek and Nash Creek map-areas, Yukon Territory. In Summary of Activities: Office and laboratory, 1963. Geological Survey of Canada, Paper 64-2, pp. 115. MAIN SUBJECT: Quaternary Geoscience OTHER SUBJECTS: Nil OTHER MAP SHEETS: 116A 116B 116C 04-0295 ALL 6940 14100 BIRD, J.B. 1967 The physiography of arctic Canada -- with special reference to the area south of Parry Channel. John Hopkins Press, Baltimore. MAIN SUBJECT: Quaternary Geoscience OTHER SUBJECTS: Meteorology/Hydrology/Bedrock Geology/Pedology/Vegetation OTHER MAP SHEETS: ALL

04-0296 ALL 6940 14100 BOSTOCK, H.S. 1948 Physiography of the Canadian Cordillera with special reference to the area north of the 55th parallel. Geological Survey of Canada, Memoir 247 (includes G.S.C. map 922A). MAIN SUBJECT: Quaternary Geoscience OTHER SUBJECTS: Meteorology/Bedrock Geology OTHER MAP SHEETS: ALL 04-0297 ALL 6940 14100 BOSTOCK, H.S. 1961 Physiography and resources of the Yukon. Canadian Geographical Journal 63(4):112-119. MAIN SUBJECT: Quaternary Geoscience OTHER SUBJECTS: Vegetation OTHER MAP SHEETS: ALL 04-0298 ALL 6940 14100 BOSTOCK, H.S. 1964 A provisional physiographic map of Canada. Geological Survey of Canada, Paper 64-35 (includes G.S.C. map 13-1964). MAIN SUBJECT: Quaternary Geoscience OTHER SUBJECTS: Nil OTHER MAP SHEETS: ALL 04-0299 ALL 6940 14100 BOSTOCK, H.S. 1969 Physiographic regions of Canada. Geological Survey of Canada, Map 1254A. MAIN SUBJECT: Quaternary Geoscience OTHER SUBJECTS: Nil OTHER MAP SHEETS: ALL 04-0300 ALL 6940 14100 BOSTOCK, H.S. 1970 Physiographic subdivisions of Canada. In Douglas, R.J.W. (Ed.). Geology and Economic Minerals of Canada. Geological Survey of Canada, Economic Geology Report no. 1, pp. 10-30. MAIN SUBJECT: Quaternary Geoscience OTHER SUBJECTS: Nil OTHER MAP SHEETS: ALL

04-0301 VOID

04-0302 ALL 6940 14100 CRAIG, B.G., J.G. FYLES 1965 Quaternary of Arctic Canada. In Anthropegen Period in Arctic and Subarctic. Trans. Sci. Res. Inst., Geology of the Arctic, State Geological Committee, Moscow, U.S.S.R., Vol. 143, pp. 5-33. (In Russion with English summary). MAIN SUBJECT: Quaternary Geoscience OTHER SUBJECTS: Bedrock Geology OTHER MAP SHEETS: ALL 04-0303 1160 6940 14100 HARINGTON, C.R. 1972 Pleistocene mammals of the Yukon Territory. Ph.D. thesis, University of Alberta, Edmonton, Alta. MAIN SUBJECT: Quaternary Geoscience OTHER SUBJECTS: Nil OTHER MAP SHEETS: ALL 04-0304 ALL 6940 14100 HEUSSER. C.J. 1967 Pleistocene and post glacial vegetation of Alaska and the Yukon Territory. Pages 131-151 In Hansen, H.P. (Ed.). Arctic biology. Oregon State University Press, Corvallis. 318 pp. MAIN SUBJECT: Quaternary Geoscience OTHER SUBJECTS: Vegetation OTHER MAP SHEETS: ALL 04-0305 ALL 6940 14100 HUGHES, O.L. 1970 Quaternary geology, Yukon Territory and Western District of Mackenzie. Pages 9-12 In Smith, R.A. and J.W. Smith (Eds.). Early man and environments in Northwest North America. Proceedings of the Second Annual Paleoenvironmental Workshop of the University of Calgary Archaeological Association. Calgary, University of Calgary Students Press. MAIN SUBJECT: Quaternary Geoscience OTHER SUBJECTS: Nil OTHER MAP SHEETS: ALL

04-0306 ALL 6940 14100 HUGHES, O.L. 1976 Quaternary geology of Yukon Territory, a brief review. In Geomorphology of the Canadian Cordillera and its bearing on mineral deposits. Cordilleran Section, Geological Association of Canada, Program and Abstracts, pp. 23. MAIN SUBJECT: Quaternary Geoscience OTHER SUBJECTS: Nil OTHER MAP SHEETS: ALL 04-0307 ALL 6940 14100 JOHNSTON, J.R. 1934 Geology of the Yukon Territory with special reference to Alaska. Master of Applied Science thesis, University of British Columbia, Vancouver, B.C. 159 pp. MAIN SUBJECT: Quaternary Geoscience OTHER SUBJECTS: Bedrock Geology OTHER MAP SHEETS: ALL 04-0308 ALL 6940 14100 KERR, F.A. 1936 The physiography of the Cordilleran region of northern British Columbia and adjacent areas. Transactions, Royal Society of Canada, Section 4:137-154. MAIN SUBJECT: Quaternary Geoscience OTHER SUBJECTS: Bedrock Geology OTHER MAP SHEETS: ALL 04-0309 ALL 6940 14100 OBALSKI, T. 1904 Les grands mammiferes fossiles dans le Yukon et l'Alaska. Bull. Mus. Nat. d'Histoire Naturelle Paris 10(5):214-217. MAIN SUBJECT: Quaternary Geoscience OTHER SUBJECTS: Nil OTHER MAP SHEETS: ALL 04-0310 ALL 6940 14100 OGILVIE, W. 1898 The Yukon District. Scottish Geographical Magazine 14:337-346. MAIN SUBJECT: Quaternary Geoscience OTHER SUBJECTS: Meteorology/Hydrology/Vegetation/ Ungulates/Furbearers and Large Carnivores/Birds OTHER MAP SHEETS: ALL

04-0311 ALL 6940 14100 OWEN, E.B. 1972 Engineering geology: land use regulations. In Report of activities, Part A: April to October, 1964. Geological Survey of Canada, Paper 72-1 (Pt.A), pp. 147. MAIN SUBJECT: Quaternary Geoscience OTHER SUBJECTS: Bedrock Geology/Land Status OTHER MAP SHEETS: ALL 04-0312 ALL 6940 14100 PREST, V.K., et al. 1968 Glacial map of Canada. Geological Survey of Canada, Map 1253A. MAIN SUBJECT: Quaternary Geoscience OTHER SUBJECTS: Nil OTHER MAP SHEETS: ALL 04-0313 ALL 6940 14100 PREST, V.K. 1969 Retreat of Wisconsin and Recent ice in North America. Geological Survey of Canada, Map 1257A. MAIN SUBJECT: Quaternary Geoscience OTHER SUBJECTS: Nil OTHER MAP SHEETS: ALL 04-0314 ALL 6940 14100 PREST, V.K. 1970 Quaternary geology of Canada. In Douglas, R.J.W. (Ed.). Geology and economic minerals of Canada. Geological Survey of Canada, Economic Geology Report no. 1, pp. 675-765. MAIN SUBJECT: Quaternary Geoscience OTHER SUBJECTS: Nil OTHER MAP SHEETS: ALL 04-0315 ALL 6940 14100 PURDUE UNIVERSITY STAFF 1962 Airphoto reconnaissance of northwestern Canada. Arctic Construction and Frost Effects Laboratory, U.S. Army, Technical report, Vol. 1 and 2. (Abstracts only available). MAIN SUBJECT: Quaternary Geoscience OTHER SUBJECTS: Nil OTHER MAP SHEETS: ALL

04-0316 105M 6400 13400 HUGHES, O.L. n.d. Surficial geology of the Mayo map-area, Yukon Territory. Geological Survey of Canada, Terrain Science Division, Calgary. Unpublished MS map. MAIN SUBJECT: Quaternary Geoscience OTHER SUBJECTS: Nil OTHER MAP SHEETS: Nil . 04-0317 ALL 6940 14100 SATER, J.E. (COORD.) 1969 The Arctic basin. Arctic Institute of North America, Washington, D.C. MAIN SUBJECT: Quaternary Geoscience OTHER SUBJECTS: Meteorology/Bedrock Geology/Hydrology/ Pedology/Settlement Patterns/ Vegetation/Ungulates OTHER MAP SHEETS: ALL 04-0318 ALL 6940 14100 SLAYMAKER, H.O., H.J. MCPHERSON 1972 Introduction. Pages 9-13 In Slaymaker, H.O. and H.J. McPherson (Eds.). Mountain geomorphology: geomorphological processes in the Canadian Cordillera. B.C. Geographical Series no. 14, Tantalus Research Ltd., Vancouver. 274 pp. MAIN SUBJECT: Quaternary Geoscience OTHER SUBJECTS: Hydrology OTHER MAP SHEETS: ALL 04-0319 ALL 6940 14100 WESTGATE, J.A., Quaternary tephrochronology of the Yukon Territory. n.d. Geological Survey of Canada, Paper 73-5, pp. 143. In Progress. MAIN SUBJECT: Quaternary Geoscience OTHER SUBJECTS: Nil OTHER MAP SHEETS: ALL 04-0320 ALL 6940 14100 WILLIAMS, J.R., R.O. VAN EVERDINGEN 1973 Groundwater investigations in permafrost regions of North America: a review. Pages 435-446 In North American Contribution, Permafrost. Second International Conference on Permafrost, 13-28 July 1973, Yakutsk, U.S.S.R. MAIN SUBJECT: Quaternary Geoscience OTHER SUBJECTS: Hydrology OTHER MAP SHEETS: ALL

04~0321 095B 6500 13000 BROWN, R.J.E. 1967 Permafrost investigations in British Columbia and Yukon Territory. National Research Council of Canada, Div. of Building Research, Technical Paper No. 253. 55 pp. MAIN SUBJECT: Quaternary Geoscience OTHER SUBJECTS: Meteorology/Vegetation 095C 095D 095E 105A 105B 105C 105D OTHER MAP SHEETS: 105E 105F 105G 105H 105I 105J 105K 105L 105M 105N 1050 105P 106B 106C 106D 115A 115B 115C 115F 115G 115H 115I 115J 115K 115N 1150 115P 116A 116B 116C 04-0322 115F 6347 13623 GORMAN, M.W. 1900 Ice cliffs on the White River, Yukon Territory. National Geographic Magazine 11(3):113-117. MAIN SUBJECT: Quaternary Geoscience OTHER SUBJECTS: Vegetation OTHER MAP SHEETS: 115I 115J 115K 04-0323 105L 6500 13600 HUGHES, O.L. 1969 Distribution of open system pingos in central Yukon Territory with respect to glacial limits. Geological Survey of Canada, Paper 69-34. MAIN SUBJECT: Quaternary Geoscience OTHER SUBJECTS: Bedrock Geology OTHER MAP SHEETS: 105M 106D 115A 115B 115C 115F 115G 115H 115I 115J 115K 115N 1150 115P 116A 116B 116C 04-0324 105D 6400 13400 JOHNSTON, W.A. 1930 Frozen ground in the glaciated parts of northern Canada. Transactions, Royal Society of Canada 24 (Section 4):31-40. MAIN SUBJECT: Quaternary Geoscience OTHER SUBJECTS: Nil OTHER MAP SHEETS: 105M 115F 115J 115K 1150 115P 04-0325 117A 6940 14100 RAMPTON, V.N. 1973 The history of thermokarst in the Mackenzie-Beaufort region, Northwest Territories, Canada. In 9th Congress, International Union for Quaternary Research (INQUA). Abstract only. MAIN SUBJECT: Quaternary Geoscience OTHER SUBJECTS: Nil OTHER MAP SHEETS: 117C 117D

04-0326 106L 6700 13400 WATMORE, T.G. 1969 Thermal erosion problems in pipelining. In Brown, R.J.E. (Ed.). Proceedings of the third Canadian conference on permafrost, 14 and 15 January, 1969. National Research Council of Canada, Technical Memorandum no. 96, pp. 142-162. MAIN SUBJECT: Quaternary Geoscience OTHER SUBJECTS: Nil OTHER MAP SHEETS: Nil 04-0327 ALL 6940 14100 BROOKER, E.W., D.W. HAYLEY 1970 A new look at the permafrost problem. 0ilweek 21(37):47-52. MAIN SUBJECT: Quaternary Geoscience OTHER SUBJECTS: Nil OTHER MAP SHEETS: ALL 04-0328 ALL 6940 14100 BROWN, R.J.E. 1960 The distribution of permafrost and its relation to air temperature in Canada and the U.S.S.R. Arctic 13(3):163-177. (See also National Research Council of Canada, Div. of Building Research, Res. Paper no. 112 -- NRC 5941). MAIN SUBJECT: Quaternary Geoscience OTHER SUBJECTS: Meteorology OTHER MAP SHEETS: ALL 115H 04-0329 1150 6407 13925 HOLLAND, W.J. 1915 On a Pleistocene bison skull from Dawson, Y.T. deposited in the Carnegie Museum. Pittsburgh, Carnegie Institute, Museum of Natural History, Annals 9:225. MAIN SUBJECT: Quaternary Geoscience OTHER SUBJECTS: Nil OTHER MAP SHEETS: 116B 04-0330 ALL 6940 14100 BROWN, R.J.E. 1961 Permafrost in Canada -- its effects on developments in a region of marginal human activity. Ph.D. thesis, Clark University. 450 pp. MAIN SUBJECT: Quaternary Geoscience OTHER SUBJECTS: Nil OTHER MAP SHEETS: ALL

```
04-0331 ALL 6940 14100
BROWN, R.J.E.
1965 Distribution of permafrost in the discontinuous
      zone of Western Canada. In Brown, R.J.E. (Ed.).
      Proceedings of the Canadian regional permafrost
      conference, 1 and 2 December, 1964. National
      Research Council of Canada, Technical Memorandum
     no. 86, pp. 1-10.
     MAIN SUBJECT: Quaternary Geoscience
      OTHER SUBJECTS: Nil
     OTHER MAP SHEETS: ALL
04-0332 ALL 6940 14100
BROWN, R.J.E.
1966 Relation between mean annual air and ground tempera-
      ture in the permafrost region of Canada. Reprinted
      from Proceedings, Permafrost International Conference,
     November 1963, pp. 241-246. National Research Council
     of Canada, Research Paper 296. 6 pp.
     MAIN SUBJECT: Quaternary Geoscience
     OTHER SUBJECTS: Meteorology
     OTHER MAP SHEETS: ALL 115H
04-0333 ALL 6940 14100
BROWN, R.J.E.
1967 Comparison of permafrost conditions in Canada and
      U.S.S.R. Polar Record 13(87):741-751. (See also
      National Research Council of Canada, Div. of Building
      Research, Technical Paper no. 255).
     MAIN SUBJECT: Quaternary Geoscience
      OTHER SUBJECTS: Nil
      OTHER MAP SHEETS: ALL
04-0334 ALL 6940 14100
BROWN, R.J.E.
1967 Permafrost in Canada. Geological Survey of Canada,
      Map 1246A.
      MAIN SUBJECT: Quaternary Geoscience
      OTHER SUBJECTS: Nil
      OTHER MAP SHEETS: ALL
04-0335 ALL 6940 14100
BROWN, R.J.E.
1969 Factors influencing discontinuous permafrost in
      Canada. Pages 11-54 In Péwé, T.L. (Ed.). The
      Periglacial environment. Arctic Institute of North
      America, McGill-Queen's University Press, Montreal.
      MAIN SUBJECT: Quaternary Geoscience
      OTHER SUBJECTS: Meteorology/Vegetation
      OTHER MAP SHEETS: ALL 115H
```

04-0336 ALL 6940 14100 BROWN, R.J.E. 1970 Occurrence of permafrost in Canadian peatlands. National Research Council of Canada, Div. of Building Research, Research Paper no. 432. MAIN SUBJECT: Quaternary Geoscience OTHER SUBJECTS: Nil OTHER MAP SHEETS: ALL 04-0337 ALL 6940 14100 BROWN, R.J.E. 1970 Permafrost in Canada -- its influence on northern development. Toronto, University of Toronto Press. 234 pp. MAIN SUBJECT: Quaternary Geoscience OTHER SUBJECTS: Transportation/Economic Minerals -Bedrock/Oil and Gas/Agriculture OTHER MAP SHEETS: ALL 095C 095D 105A 105D 105F 105K 105M 106F 115H 115I 115P 116B 116H 116I 116J 1160 04-0338 ALL 6940 14100 BROWN, R.J.E. 1973 Distribution of permafrost in North America and its relationship to the environment: a review, 1963-1973. National Research Council of Canada, Div. of Building Research, Technical Paper no. 411. (Reprinted from Permafrost, North American Contribution to the Second International Conference on Permafrost, held in Yakutsk, Siberia, July 1973, pp. 71-100). MAIN SUBJECT: Quaternary Geoscience OTHER SUBJECTS: Nil OTHER MAP SHEETS: ALL 04-0339 ALL 6940 14100 CRAWFORD, C.B., G.H. JOHNSTON 1971 Construction on permafrost. Canadian Geotechnical Journal 8(2):236-251. MAIN SUBJECT: Quaternary Geoscience OTHER SUBJECTS: Hydrology OTHER MAP SHEETS: ALL 04-0340 ALL 6940 14100 JUDGE, A. 1973 The prediction of permafrost thickness. Canadian Geotechnical Journal 10:1-11. MAIN SUBJECT: Quaternary Geoscience OTHER SUBJECTS: Meteorology OTHER MAP SHEETS: ALL 116I

04-0341 ALL 6940 14100 JUDGE, A.S. 1973 Deep temperature observations in the Canadian North. Pages 35-40 In North American Contribution, Permafrost. 2nd International conference on permafrost, held in Yakutsk, Siberia, July 1973. Printing and Publishing Office, Natl. Acad. Sci., Washington, D.C. See also Canada, Dept. of Energy, Mines and Resources, Earth Physics Branch, Publication 437, Ottawa. MAIN SUBJECT: Quaternary Geoscience OTHER SUBJECTS: Nil OTHER MAP SHEETS: ALL 04-0342 ALL 6940 14100 LEGGET, R.F., et al. 1961 Permafrost investigations in Canada. Pages 956-969 In Raasch, G.O. (Ed.). Geology of the Arctic, Vol. II. Proc. 1st Internat. Symp. Arctic Geology, Alberta Society of Petroleum Geologists. University of Toronto Press. MAIN SUBJECT: Quaternary Geoscience OTHER SUBJECTS: Nil OTHER MAP SHEETS: ALL 04-0343 ALL 6940 14100 MacKAY, J.R., R.F. BLACK 1973 Origin, composition and structure of perenially frozen ground and ground ice: a review. Pages 185-192 In North American Contribution, Permafrost. 2nd International Conference on Permafrost, held in Yakutsk, Siberia, July 1973. Printing and Publishing Office, Natl. Acad. Sci., Washington, D.C. MAIN SUBJECT: Quaternary Geoscience OTHER SUBJECTS: Meteorology/Hydrology/Pedology OTHER MAP SHEETS: ALL 04-0344 ALL 6940 14100 NIKIFOROFF. C. 1928 The perpetually frozen subsoil of Siberia. Soil Science 26:61-78. MAIN SUBJECT: Quaternary Geoscience i OTHER SUBJECTS: Nil OTHER MAP SHEETS: ALL 04-0345 ALL 6940 14100 VEISMAN, L.I. 1965 Poligonal 'nozhil'nyiled Aliaski i sopredel'nol territorii Kanady. Moskva Univ. Kafedra geog... Podzemnyi led no. 1:51-86. (In Russian). MAIN SUBJECT: Quaternary Geoscience ; OTHER SUBJECTS: Nil OTHER MAP SHEETS: ALL

04-0346 117A 7000 13600 CARSOLA, A.J. 1952 Marine geology of the Arctic Ocean and adjacent seas off Alaska and northwest Canada. Ph.D. thesis, University of California, Los Angeles, Calif. MAIN SUBJECT: Quaternary Geoscience OTHER SUBJECTS: Nil OTHER MAP SHEETS: 117C 117D 04-0347 117A 7000 13600 CARSOLA, A.J. 1954 Extent of glaciation on the Continental Shelf in the Beaufort Sea. American Journal of Science 252: 366-371. MAIN SUBJECT: Quaternary Geoscience OTHER SUBJECTS: Nil OTHER MAP SHEETS: 117C 117D 04-0348 117A 7000 13627 CARSOLA, A.J. 1954 Recent marine sediments from Alaskan and northwest Canadian Arctic. American Association of Petroleum Geologists Bulletin 38(7):1552-1586. MAIN SUBJECT: Quaternary Geoscience OTHER SUBJECTS: Nil OTHER MAP SHEETS: 117C 117D 04-0349 117C 7000 13600 GEOLOGICAL SURVEY OF CANADA 1971 Side scan sonar, echo sounding and shallow seismic data, Beaufort Sea. Geological Survey of Canada, Open File 58. MAIN SUBJECT: Quaternary Geoscience OTHER SUBJECTS: Nil OTHER MAP SHEETS: 117D 04-0350 117D 7000 13600 GEOLOGICAL SURVEY OF CANADA 1972 Side scan sonar and echo sounding data, Beaufort Sea. Geological Survey of Canada, Open File 91. MAIN SUBJECT: Quaternary Geoscience OTHER SUBJECTS: Nil OTHER MAP SHEETS: Nil

04-0351 117A 7000 13600 HUNTER, J.A., et al. 1974 The study of frozen seabed materials in the southern Beaufort Sea. Interim report of Beaufort Sea Project Study F1. Canada, Dept. of the Environment, Victoria, B.C. MAIN SUBJECT: Quaternary Geoscience OTHER SUBJECTS: Nil OTHER MAP SHEETS: 117C 117D 04-0352 117D 7000 13800 KNOWLES, R. 1975 Nitrogen fixation in Arctic marine sediments. Beaufort Sea Technical Report no. 9. Canada, Dept. of the Environment, Beaufort Sea Project, Victoria, B.C. MAIN SUBJECT: Quaternary Geoscience OTHER SUBJECTS: Nil OTHER MAP SHEETS: Nil 04-0353 117C 7000 13600 KOVACS, A., M. MELLOR 1974 Sea ice morphology and ice as a geologic agent in the southern Beaufort Sea. Pages 113-162 In Reed, J.C. and J.E. Sater (Eds.). The Coast and shelf of the Beaufort Sea. Proceedings of a symposium on Beaufort Sea coast and shelf research. Arctic Institute of North America, Washington, D.C. MAIN SUBJECT: Quaternary Geoscience OTHER SUBJECTS: Hydrology OTHER MAP SHEETS: 117D 04-0354 117A 6940 14100 MacKAY, J.R. 1972 The world of underground ice. Association of American Geographers Annals 62(1):1-22. MAIN SUBJECT: Quaternary Geoscience OTHER SUBJECTS: Nil OTHER MAP SHEETS: 117C 117D 04-0355 117C 7000 13600 PELLETIER, B.R., J.M. SHEARER 1972 Sea bottom scouring in the Beaufort Sea of the Arctic Ocean. 24th International Geological Congress, Section 8, Marine Geology and Geophysics, pp. 251-261. MAIN SUBJECT: Quaternary Geoscience OTHER SUBJECTS: Nil OTHER MAP SHEETS: 117D

04-0356 117A 7000 13600 PELLETIER, B.R. 1973 Bottom studies of the Beaufort Sea. In Report of activities, Part A: April to October, 1972. Geological Survey of Canada, Paper 73-1 (Pt.A), pp. 115-116. MAIN SUBJECT: Quaternary Geoscience OTHER SUBJECTS: Nil OTHER MAP SHEETS: 117C 117D 04-0357 117D 7000 13600 SHEARER, J.M. 1973 Thickness of Recent (Post-glacial?) mud in Beaufort Sea. Geological Survey of Canada, Open File 126. MAIN SUBJECT: Quaternary Geoscience OTHER SUBJECTS: Nil OTHER MAP SHEETS: Nil 04-0358 117D 7000 13600 SNOWDEN, L.R. n.d. The organic content of sediments from the Beaufort Sea. In Progress. Geological Survey of Canada, Paper 73-5, pp. 156. MAIN SUBJECT: Quaternary Geoscience OTHER SUBJECTS: Nil OTHER MAP SHEETS: Nil 04-0359 117C 7000 13600 VILKS, G. 1972 Planktonic Foraminifera in the water and sediments of Beaufort Sea, Canadian Arctic. 24th International Geological Congress, Sect. 8. Marine Geology and Geophysics, pp. 135-141. MAIN SUBJECT: Quaternary Geoscience OTHER SUBJECTS: Nil OTHER MAP SHEETS: 117D 04-0360 117A 7000 13600 WAGNER, F.J.E. 1972 Molluscan fauna as indicators of Late Pleistocene History, southern Beaufort Sea. 24th International Geological Congress, Section 8. Marine Geology and Geophysics, pp. 142-153. MAIN SUBJECT: Quaternary Geoscience OTHER SUBJECTS: Nil OTHER MAP SHEETS: 117C 117D

04-0361 117A 7000 13600 WAGNER, F.J.E. 1974 Benthonic Foraminiferida and Mollusca in the Beaufort Sea. In Report of Activities. Part B: November 1973 to March 1974. Geological Survey of Canada, Paper 74-1 (Pt.B), pp. 130. MAIN SUBJECT: Quaternary Geoscience OTHER SUBJECTS: Nil OTHER MAP SHEETS: 117C 117D 04-0362 115B 6044 13908 EYLES, N. 1976 Morphology and development of medial moraines: comments on the paper by R.J. Small and M.J. Clark. Journal of Glaciology 17(75):162-164.MAIN SUBJECT: Quaternary Geoscience OTHER SUBJECTS: Hydrology OTHER MAP SHEETS: Nil 04-0363 1158 6044 13908 SMALL, R.J., M.J. CLARK 1976 Morphology and development of medial moraine; reply to comments by N. Eyles. Journal of Glaciology 17(75):162-164. MAIN SUBJECT: Quaternary Geoscience OTHER SUBJECTS: Hydrology OTHER MAP SHEETS: Nil 04-0364 1158 6044 13908 SMALL, R.J., M.J. CLARK 1974 The medial moraines of the lower Tsidjiore Nouvre, Valais, Switzerland. Journal of Glaciology 13(68): 255-263. MAIN SUBJECT: Quaternary Geoscience OTHER SUBJECTS: Hydrology OTHER MAP SHEETS: Nil 04-0365 116N 6812 14100 GEIST, 0. 1953 Otto Geist brings back specimens from Yukon. Explorer's Journal 31(1-2):11. MAIN SUBJECT: Quaternary Geoscience OTHER SUBJECTS: Nil OTHER MAP SHEETS: 1160 117A 117B

```
04-0366 095B 6400 12200
RUTTER, N.W., et al.
1973 Terrain maps, Mackenzie Valley; preliminary of 11 sur-
      ficial geology and geomorphology maps: Kakisa River
      (85D), Mills Lake (85E), Trout Lake (95A), Fort Liard
      (95B), Sibbeston Lake (95G), Fort Simpson (95H), Bulmer
     Lake (95I), Camsell Bend (95J), Root River (95K),
     Dahadinni River (95N), Wrigley (950). Scale 1:125,000.
      Geological Survey of Canada, Open File 158.
     MAIN SUBJECT: Quaternary Geoscience
     OTHER SUBJECTS: Nil
      OTHER MAP SHEETS: 095C
04-0367 ALL 6940 14100
PEWE, T.L.
1975 Permafrost's challenge of the Arctic. Pages 92-105 In
      1976 Yearbook of Science and the Future. Encyclopaedia
      Britannica, Inc.
     MAIN SUBJECT: Quaternary Geoscience
      OTHER SUBJECTS: Nil
      OTHER MAP SHEETS: ALL
04-0368 ALL 6940 14100
PÉWÉ, T.L.
1974 Geomorphic processes in polar desers. Chapter 3, Pages
      33-52 In Smiley, T.L., and J.H. Zumberge (Eds.). Polar
      deserts and modern man. Univ. Arizona Press, Tucson.
      MAIN SUBJECT: Quaternary Geoscience
      OTHER SUBJECTS: Nil
      OTHER MAP SHEETS: Nil
04-0369 ALL 6940 14100
DAWSON, G.M.
1890 On the later physiographical geology of the Rocky
      Mountain Region in Canada, with special reference
      to changes in elevation and to the history of the
      glacial period. Transactions of the Royal Society
      of Canada 8(Sec. IV):3-74.
      MAIN SUBJECT: Quaternary Geoscience
      OTHER SUBJECTS: Nil
      OTHER MAP SHEETS: ALL
```

IND. SURFICIAL DEPOSITS

YUKON LAND AND RESOURCE INVENTORY

BIBLIOGRAPHIC INDEX BOOK

SUBJECT CATEGORY 22 INDUSTRIAL SURFICIAL DEPOSITS

GOVERNMENT OF THE YUKON TERRITORY

Canada Copyrights Reserved 1977

22-0001 105D 6051 13532 CAIRNES, D.D. 1917 Investigations and mapping in Yukon Territory -saline incrustations between Takhini and Canyon, Y.T. Geological Survey of Canada, Summary report for 1916, pp. 33-34. MAIN SUBJECT: Industrial Surficial Deposits OTHER SUBJECTS: Nil OTHER MAP SHEETS: 115A 22-0002 105C 6237 14100 CANADA, DEPARTMENT OF PUBLIC WORKS 1969 Inventory - Gravel and binder deposits, technical data: Mile 840-922; Mile 922-1104; Mile 1104-1220, Alaska Highway, Y.T. Canada, Dept. of Public Works, Pacific Region, Whitehorse. MAIN SUBJECT: Industrial Surficial Deposits OTHER SUBJECTS: Bedrock Geology/Quaternary Geoscience/Transportation OTHER MAP SHEETS: 105D 115A 115B 115F 115G 115K 22-0003 105F 6214 13450 CANADA, DEPARTMENT OF PUBLIC WORKS 1968 Robert Campbell Highway materials search. Unpublished data sheets. Canada, Dept. of Public Works, Whitehorse. MAIN SUBJECT: Industrial Surficial Deposits OTHER SUBJECTS: Transportation OTHER MAP SHEETS: 105K 105L 115I 22-0004 116N 6930 13908 ENVIRONMENTAL-SOCIAL COMMITTEE, NORTHERN PIPELINES 1975 Mackenzie Valley and Northern Yukon pipelines: regional analysis. Non renewable resources -Old Crow Region and Coastal region. Environmental-Social Committee, Northern Pipelines, Task Force on Northern Oil Development, ESP Open File No. 106. Ottawa. MAIN SUBJECT: Industrial Surficial Deposits OTHER SUBJECTS: Transportation/Economic Minerals/ Oil and Gas OTHER MAP SHEETS: 1160 116P 117A 117D 22-0005 1150 6392 13848 HOBSON, G.D. 1966 A shallow seismic experiment in permafrost, Klondike area, Yukon Territory. In Report of Activities, November 1965 to April 1966. Geological Survey of Canada, Paper 66-2, pp. 10-14. MAIN SUBJECT: Industrial Surficial Deposits OTHER SUBJECTS: Nil OTHER MAP SHEETS: Nil

22-0006 106E 6940 14100 LAWRENCE, D.E. 1973 Granular resource inventory - Mackenzie Valley. In Report of Activities, Part A: April to October, 1972. Geological Survey of Canada, Paper 73-1 (Pt. A):231-232. MAIN SUBJECT: Industrial Surficial Deposits OTHER SUBJECTS: Quaternary Geoscience/Transportation/ Oil and Gas OTHER MAP SHEETS: 106F 106K 106L 116H 116N 1160 116P 117A 117C 117D 22-0007 116B 6709 13600 MOLLARD, D.G. 1971 Office airphoto search for granular and binder materials: Mile 0 to 166; Mile 166 to 275, Dempster Highway, Yukon, N.W.T. Prepared for Canada, Dept. of Public Works. MAIN SUBJECT: Industrial Surficial Deposits OTHER SUBJECTS: Quaternary Geoscience/Transportation OTHER MAP SHEETS: 116G 116H 116I 22-0008 117A 6940 14100 MONROE, R.L. 1972 Terrain classification and sensitivity maps -- Demarcation Point (117C), Herschel Island (117D), Blow River (117A) and Aklavik west half (107B). Geological Survey of Canada, Open File 120. MAIN SUBJECT: Industrial Surficial Deposits OTHER SUBJECTS: Bedrock Geology/Quaternary Geoscience/ Oil and Gas OTHER MAP SHEETS: 117C 117D 22-0009 106L 6800 13600 MONROE, R.L. 1974 Terrain classification and sensitivity maps of part of the northern Yukon Territory -- Trail River (106L), Old Crow (116N & O/E_{2}), and Bell River (116P). Geological Survey of Canada, Open File 210. MAIN SUBJECT: Industrial Surficial Deposits OTHER SUBJECTS: Bedrock Geology/Quaternary Geoscience/ Transportation/0il and Gas OTHER MAP SHEETS: 116N 1160 116P 22-0010 095D 6237 14100 CANADA, DEPARTMENT OF PUBLIC WORKS 1972 Gravel pit reserves. Canada, Dept. of Public Works, Whitehorse. MAIN SUBJECT: Industrial Surficial Deposits OTHER SUBJECTS: Land Status/Transportation OTHER MAP SHEETS: 105A 105B 105C 105D 115A 115B 115F 115G 115K

22-0011 105F 6214 13450 LEE, N.W.E. n.d. Report of location and terrain, Ross River - Carmacks road project, Yukon Territory. Ross River - Carmacks road report appendix to original report: Proposed road Ross River - Carmacks five mile test section with plans from airphotos. Prepared by Hunting Survey Corp. for Highway Division, Development Engineering Branch, Canada, Dept. of Public Works. MAIN SUBJECT: Industrial Surficial Deposits OTHER SUBJECTS: Quaternary Geoscience/Transportation OTHER MAP SHEETS: 105K 105L 115I 22-0012 115A 6045 13730 CANADA, DEPT. OF PUBLIC WORKS 1967 Inventory - gravel and binder deposits: Mile 42 to Mile 159, Haines Road, Y.T. Canada, Dept. of Public Works, Pacific Region. MAIN SUBJECT: Industrial Surficial Deposits OTHER SUBJECTS: Quaternary Geoscience/Transportation OTHER MAP SHEETS: Nil 22-0013 105M 6406 13547 CAIRNES, D.D. 1917 Investigations and mapping in Yukon Territory -tungsten deposits of Dublin Gulch and vicinity; marl deposit near Mayo, Y.T. Geological Survey of Canada, Summary report for 1916, pp. 12-20. MAIN SUBJECT: Industrial Surficial Deposits OTHER SUBJECTS: Economic Minerals OTHER MAP SHEETS: 106D 22-0014 116B 6402 13910 SEABROOK, P.T. 1965 Concrete aggregate evaluation, Hunker Creek Bridge. Report prepared by Coast-Eldridge Engineer and Chemists Ltd. for Yukon Territorial Government. 7 pp. MAIN SUBJECT: Industrial Surficial Deposits OTHER SUBJECTS: Quaternary Geoscience OTHER MAP SHEETS: Nil 22-0015 106K 6700 13200 MONROE, R.L. 1972 Terrain classification and sensitivity maps -- Fort McPherson (106M), Arctic Red River (106N), Travaillant Lake (1060), Martin House (106K), Ontaratue River (106J) and Fort Good Hope (106I). Geological Survey of Canada, Open File 121. MAIN SUBJECT: Industrial Surficial Deposits OTHER SUBJECTS: Bedrock Geology/Quaternary Geoscience/ Transportation/Oil and Gas OTHER MAP SHEETS: Nil

22-0016 106K 6940 14100 MONROE, R.L. 1973 Terrain classification and sensitivity map series, Mackenzie Valley. In Report of activities, Part B: November 1972 to March 1973. Geological Survey of Canada, Paper 73-1 (Pt.B), pp. 169-170. MAIN SUBJECT: Industrial Surficial Deposits OTHER SUBJECTS: Bedrock Geology/Quaternary Geoscience/Transportation/Oil and Gas OTHER MAP SHEETS: 117A 117C 117D 22-0017 105A 6237 14100 CANADA, DEPARTMENT OF PUBLIC WORKS 1969 Inventory - gravel and binder deposits: Mile 628 to Mile 898, Vol. I; Mile 900-1270, Vol. II, Alaska Highway, Y.T. Section I, line diagram. Canada. Dept. of Public Works, Pacific Region. MAIN SUBJECT: Industrial Surficial Deposits OTHER SUBJECTS: Quaternary Geoscience/Transportation OTHER MAP SHEETS: 105B 105C 105D 115A 115B 115F 115G 115K 22-0018 095C 6300 12200 MONROE, R.L. 1973 Preliminary drafts of terrain classification and sensitivity maps: Mills Lake (85E), Trout Lake (95A), Fort Liard (95B), Fort Simpson (95H), and Camsell Bend (95J). Scale 1:250,000. Geological Survey of Canada, Open File 157. MAIN SUBJECT: Industrial Surficial Deposits OTHER SUBJECTS: Bedrock Geology/Quaternary Geoscience OTHER MAP SHEETS: Nil

YUKON LAND AND RESOURCE INVENTORY

BIBLIOGRAPHIC INDEX BOOK

SUBJECT CATEGORY 05 PEDOLOGY

GOVERNMENT OF THE YUKON TERRITORY

Canada Copyrights Reserved 1977

05-0001 115A 6045 13735 ASTON, D. 1973 Soil temperature data 1958-1972. Canada, Dept. of the Environment, Atmospheric Environment Service, CLI-2-73, Toronto. MAIN SUBJECT: Pedology OTHER SUBJECTS: Meteorology OTHER MAP SHEETS: Nil 05-0002 VOID 05-0003 105D 6123 13800 DAY, J.H. 1962 Reconnaissance soil survey of the Takhini and Dezadeash Valleys in the Yukon Territory. Canada, Dept. of Agriculture, Research Branch, Ottawa. MAIN SUBJECT: Pedology OTHER SUBJECTS: Meteorology/Quaternary Geoscience/ Agriculture OTHER MAP SHEETS: 115A 05-0004 115A 6046 13735 DOUGLAS, G.W., L.J. KNAPIK 1974 Montane zone soil characteristics in Kluane National Park. Canada, Dept. of the Environment, Canadian Wildlife Service. Prepared for Canada, Dept. of Indian Affairs and Northern Development, Parks Branch, Winnipeg. MAIN SUBJECT: Pedology OTHER SUBJECTS: Nil OTHER MAP SHEETS: 115B 115G 05-0005 1050 6315 13003 DOYLE, P., et al. 1973 Trace element content of soils and plants from the Selwyn Mountains, Yukon and Northwest Territories. Canadian Journal of Botany 51:421-427. MAIN SUBJECT: Pedology OTHER SUBJECTS: Bedrock Geology/Vegetation OTHER MAP SHEETS: 105P

05-0006 105A 6007 12848 LAVKULICH. L.M. 1972 Physical environmental studies near Watson Lake, Yukon Territory. ALUR 71-72-01. Canada, Dept. of Indian Affairs and Northern Development, Northern Economic Development Branch, Arctic Land Use Research Program, Ottawa. MAIN SUBJECT: Pedology OTHER SUBJECTS: Quaternary Geoscience/Vegetation OTHER MAP SHEETS: 105B 05-0007 105A 6040 12925 LAVKULICH. L.M. 1973 Physical environment studies, Watson Lake, Yukon Territory. ALUR 72-73-01. Canada, Dept. of Indian Affairs and Northern Development, Arctic Land Use Research Program, Ottawa. MAIN SUBJECT: Pedology OTHER SUBJECTS: Meteorology/Quaternary Geoscience/ Vegetation OTHER MAP SHEETS: Nil 05-0008 105A 6040 12925 LAVKULICH, L.M., M.E. WALMSLEY 1974 Physical environment studies, characterization of soil hydrologic parameters, Watson Lake, Yukon Territory. ALUR 73-74-01. Canada, Dept. of Indian Affairs and Northern Development, Arctic Land Use Research Program, Ottawa. MAIN SUBJECT: Pedology OTHER SUBJECTS: Hydrology/Quaternary Geoscience OTHER MAP SHEETS: Nil 05-0009 105A 6441 14100 LEAHEY, A. 1943 Preliminary report of an exploratory soil survey along the Alaska Military Highway and the Yukon River system. Canada, Dept. of Agriculture, Experimental Farms Service Mimeo, October 13. 16 pp. MAIN SUBJECT: Pedology OTHER SUBJECTS: Nil OTHER MAP SHEETS: 105B 105C 105D 105E 105L 105M 115A 115B 115G 115I 115J 1150 115P 116B 05-0010 115A 6047 13735 LEAHEY, A. 1954 Soil and agricultural problems in subarctic and arctic Canada. Arctic 7(4):249-254. MAIN SUBJECT: Pedology OTHER SUBJECTS: Agriculture OTHER MAP SHEETS: Nil

05-0011 105C 6035 13440 LIETZKE, D.A. 1969 Soils and soil vegetation relationships in the Atlin Valley, British Columbia, Canada. Unpublished MS. Michigan State University, Dept. of Soil Science. 21 pp. MAIN SUBJECT: Pedology OTHER SUBJECTS: Nil OTHER MAP SHEETS: 105D 05-0012 116B 6404 13925 MACOUN, J. 1904 Climate and soil in the Yukon. In Report of the Select Standing Committee on Agriculture and Colonization, Appendix No. 2, 3rd Session, Ninth Parliament, 1903. MAIN SUBJECT: Pedology OTHER SUBJECTS: Meteorology OTHER MAP SHEETS: Nil 05-0013 106L 6650 13523 PETTAPIECE, W.W. 1975 Soils of the subarctic in the Lower Mackenzie Basin. Arctic 28(1):35-53. MAIN SUBJECT: Pedology OTHER SUBJECTS: Nil OTHER MAP SHEETS: Nil 05-0014 105A 6019 12903 UNIVERSITY OF BRITISH COLUMBIA 1970 Arctic Land Use Research - LURE No. 1, final report. Prepared for Canada, Dept. of Indian Affairs and Northern Development, Ottawa. University of British Columbia, Dept. of Soil Science, Vancouver. MAIN SUBJECT: Pedology OTHER SUBJECTS: Quaternary Geoscience/Meteorology/ Vegetation OTHER MAP SHEETS: Nil



YUKON LAND AND RESOURCE INVENTORY

BIBLIOGRAPHIC INDEX BOOK

SUBJECT CATEGORY 32 FORESTRY

GOVERNMENT OF THE YUKON TERRITORY

Canada Copyrights Reserved 1977

32-0001 105A 6030 12900 ALEMDAG, I.S. 1971 Preliminary site-index curves for white spruce and lodgepole pine in Upper Liard River area, Yukon Territory. Canada, Dept. of the Environment, Forest Management Institute Report FMR-X-33, Ottawa. MAIN SUBJECT: Forestry OTHER SUBJECTS: Nil OTHER MAP SHEETS: 105B 32-0002 105A 6030 12900 ALEMDAG, I.S. 1973 Stand volume tables for white spruce and lodgepole pine in the Upper Liard River Area, Yukon Territory. Canada, Dept. of the Environment, Forest Management Institute Information Report no. FMR-X-54, Ottawa. MAIN SUBJECT: Forestrv OTHER SUBJECTS: Nil OTHER MAP SHEETS: 105B 32-0003 105A 6006 12850 DOYLE, J.E. 1974 Lodgepole pine provenance study, Watson Lake, Yukon. Unpublished report. Canada, Dept. of Indian Affairs and Northern Development, Yukon Lands and Forest Service, Whitehorse. MAIN SUBJECT: Forestry OTHER SUBJECTS: Nil OTHER MAP SHEETS: Nil 32-0004 105C 6045 13345 FEDERAL-TERRITORIAL TASK FORCE 1972 Multiple use of forest lands of the Tagish-Marsh Lake Area. Prepared for the Minister of Indian and Northern Affairs, and the Council of the Yukon Territory. Federal-Territorial Task Force Report on Integrated Land Management Policy, Ottawa. MAIN SUBJECT: Forestry OTHER SUBJECTS: Nil OTHER MAP SHEETS: 105D 32-0005 095C 6030 12600 HIRVONEN, R.P. 1968 Report on the forest conditions in the Lower Liard River Basin Yukon/Northwest Territories. Canada, Dept. of Forestry and Rural Development, Forest Management Institute Northern Surveys Report no. 3, Ottawa. MAIN SUBJECT: Forestry OTHER SUBJECTS: Nil OTHER MAP SHEETS: Nil

32-0006 105C 6120 13300 HIRVONEN, R.P. 1968 Report on the forest conditions in the Nisutlin River Area, Yukon Territory. Canada, Dept. of Forestry and Rural Development, Forest Management Institute Northern Surveys Report no. 5, Ottawa. MAIN SUBJECT: Forestry OTHER SUBJECTS: Nil OTHER MAP SHEETS: 105F 32-0007 105D 6047 13506 INTERNATIONAL FOREST FIRE SYSTEMS 1974 Fuel management planning, Whitehorse area. 3 volumes plus maps. Prepared for Canada, Dept. of Indian Affairs and Northern Development, Yukon Lands and Forest Service, Whitehorse. MAIN SUBJECT: Forestry OTHER SUBJECTS: Nil OTHER MAP SHEETS: Nil 32-0008 105A 6020 12900 PEAKER, J.P. 1968 Report on the forest conditions in the Upper Liard River area, Yukon Territory. Canada, Dept. of Forestry and Rural Development, Forest Management Institute Northern Surveys Report no. 6, Ottawa. MAIN SUBJECT: Forestry OTHER SUBJECTS: Nil OTHER MAP SHEETS: Nil 32-0009 095C 6012 12408 REID. COLLINS AND ASSOCIATES LIMITED 1972 Forest inventory report, Lower Liard River (Area C -1970) Northwest Territories. Prepared for Canada, Dept. of Indian Affairs and Northern Development, Ottawa, Jan. 1972. MAIN SUBJECT: Forestry OTHER SUBJECTS: Nil OTHER MAP SHEETS: Nil 32-0010 105C 6045 13345 SCHULTZ, THERIAULT, YUKON AND NORTHWEST TERRITORIES 1969 Forest survey of Teslin Forest Unit, Yukon Territory. 3 folios. Prepared for Canada, Dept. of Indian Affairs and Northern Development, Ottawa. MAIN SUBJECT: Forestry OTHER SUBJECTS: Nil OTHER MAP SHEETS: 105D

32-0011 095D 6100 12910 SCHULTZ, THERIAULT, YUKON AND NORTHWEST TERRITORIES 1972 Forest survey of Zone IV, Liard Forest Unit, Yukon Territory. 3 folios. Prepared for Canada, Dept. of Indian Affairs and Northern Development, Ottawa. MAIN SUBJECT: Forestry OTHER SUBJECTS: Nil OTHER MAP SHEETS: 105A 105B 32-0012 105L 6302 13435 SLANEY, F.F. & COMPANY LIMITED 1972 Forest inventory of a portion of the Pelly and Mac-Millan River watersheds, Yukon Territory. Prepared for Canada, Dept. of Indian Affairs and Northern Development, Ottawa. MAIN SUBJECT: Forestry OTHER SUBJECTS: Nil OTHER MAP SHEETS: 105M 115I 32-0013 105C 6045 13345 SPARTAN AERO LTD. 1970 Land capability for forestry, Marsh Lake Area, Yukon Territory. Canada, Dept. of Indian Affairs and Northern Development, Yukon Lands and Forest Service, Whitehorse. MAIN SUBJECT: Forestry OTHER SUBJECTS: Agriculture OTHER MAP SHEETS: 105D 32-0014 105A 6019 12934 VANDENBERGHE, O.A. 1975 Co-operative P.F.R.C. and Y.L.F.S. reforestation trials, Watson Lake, Yukon, Liard River site, Meister River site, scarification, planting and seeding. Canada, Dept. of Indian Affairs and Northern Development, Yukon Lands and Forest Service, Whitehorse. MAIN SUBJECT: Forestry OTHER SUBJECTS: Nil OTHER MAP SHEETS: Nil 32-0015 105D 6048 13503 VANDENBERGHE, O.A. 1975 Establishment report, lodgepole pine planting, Long Lake road. Unpublished report. Canada, Dept. of Indian Affairs and Northern Development, Yukon Lands and Forest Service, Whitehorse. MAIN SUBJECT: Forestry OTHER SUBJECTS: Nil OTHER MAP SHEETS: Nil

```
32-0016 105D 6016 13428
VANDENBERGHE, O.A.
1975 Establishment report, lodgepole pine planting, Tagish-
      Carcross Road. Unpublished report. Canada, Dept. of
      Indian Affairs and Northern Development, Yukon Lands
      and Forest Service, Whitehorse.
      MAIN SUBJECT: Forestry
      OTHER SUBJECTS: Nil
      OTHER MAP SHEETS: Nil
32-0017 115A 6050 13717
VANDENBERGHE, O.A.
1975 Establishment reports, white spruce and lodgepole
      pine plantings, Marshall Creek. 2 unpublished reports.
      Canada, Dept. of Indian Affairs and Northern Develop-
      ment, Yukon Lands and Forest Service, Whitehorse.
      MAIN SUBJECT: Forestry
      OTHER SUBJECTS: Nil
      OTHER MAP SHEETS: Nil
32-0018 116B 6412 14037
VANDENBERGHE, O.A.
1975 Experimental seeding project, lodgepole pine and white
      spruce, Clinton Creek burn, Fire DC-5-74. Unpublished
      report. Canada, Dept. of Indian Affairs and Northern
      Development, Yukon Lands and Forest Service, Whitehorse.
      MAIN SUBJECT: Forestry
      OTHER SUBJECTS: Nil
     OTHER MAP SHEETS: Nil
32-0019 095C 6010 12405
WALLACE, W.L., J.P. PEAKER
1969 Forest inventory, Lower Liard River Area, Yukon and
     Northwest Territories. Canada, Dept. of Fisheries
      and Forestry, Forest Management Institute Northern
      Surveys Report no. 8, Ottawa.
      MAIN SUBJECT: Forestry
      OTHER SUBJECTS: Nil
      OTHER MAP SHEETS: Nil
32-0020 095C 6415 13510
WALLACE, W.L.
1970 Compendium of forest surveys, Yukon and Northwest
      Territories, 1949-69. Canada, Dept. of Fisheries
      and Forestry, Forest Management Institute Northern
      Surveys Report no. 9, Ottawa.
      MAIN SUBJECT: Forestry
      OTHER SUBJECTS: Nil
      OTHER MAP SHEETS: 105A 105B 105C 105D 105E 105F 105L
                         105M 105N 106B 106C 106D 115A 115G
                         115I 115J 115P 116A
```

```
32-0021 105D 6051 13512
WILCOX, D.
1974 Permanent pictoral record, Takhini Tree Nursery.
      Unpublished report, file 11-23-4. Prepared for Canada,
      Dept. of Indian Affairs and Northern Development,
      Northern Natural Resources and Environment Branch,
      Supt. of Forestry, Whitehorse.
      MAIN SUBJECT: Forestry
      OTHER SUBJECTS: Nil
      OTHER MAP SHEETS: Nil
32-0022 105A 6018 12918
YUKON LANDS AND FOREST SERVICE
1968 Area Management Agreement, Watson Lake lumber. Internal
      files. Canada, Dept. of Indian Affairs and Northern
      Development, Yukon Lands and Forest Service, Whitehorse.
      MAIN SUBJECT: Forestry
      OTHER SUBJECTS: Nil
      OTHER MAP SHEETS: Nil
32-0023 105A 6030 12941
YUKON LANDS AND FOREST SERVICE
1969 Area Management Agreement, B.C. - Yukon Forest Products.
      Internal files. Canada, Dept. of Indian Affairs and
      Northern Development, Yukon Lands and Forest Service,
      Whitehorse.
      MAIN SUBJECT: Forestry
      OTHER SUBJECTS: Nil
      OTHER MAP SHEETS: Nil
32-0024 105D 6051 13512
SCHULER, D.E.
1974 Co-operative tree and shrub hardiness trials, Takhini
      Tree Nursery. Internal file 11-23-4. Canada, Dept.
      of Indian Affairs and Northern Development, Yukon
      Lands and Forest Service, Whitehorse.
      MAIN SUBJECT: Forestry
      OTHER SUBJECTS: Nil
      OTHER MAP SHEETS: Nil
32-0025 105A 6402 13833
YUKON LANDS AND FOREST SERVICE
1975 Active Yukon mills, 1975. Internal files. Canada,
      Dept. of Indian Affairs and Northern Development,
      Yukon Lands and Forest Service. Whitehorse.
      MAIN SUBJECT: Forestry
      OTHER SUBJECTS: Nil
      OTHER MAP SHEETS: 105C 105D 105F 105M 115A 115I 115J
                         115P 116B
```

32-0026 105C 6046 13255 YUKON LANDS AND FOREST SERVICE 1975 Area Management Agreement, MacKinnon Forest Products. Internal files. Canada, Dept. of Indian Affairs and Northern Development, Yukon Lands and Forest Service, Whitehorse. MAIN SUBJECT: Forestry OTHER SUBJECTS: Nil OTHER MAP SHEETS: Nil 32-0027 105A 6404 13919 YUKON LANDS AND FOREST SERVICE 1975 Location of forest fire observation towers. Internal files. Canada, Dept. of Indian Affairs and Northern Development, Yukon Lands and Forest Service, Whitehorse. MAIN SUBJECT: Forestry OTHER SUBJECTS: Nil OTHER MAP SHEETS: 105D 105H 105K 115A 115I 115J 115P 116B 32-0028 105A 6020 12935 YUKON LANDS AND FOREST SERVICE 1975 Maps showing logging areas, 1969-1975, and extent of mature timber along Liard River and tributaries. Internal files. Canada, Dept. of Indian Affairs and Northern Development, Yukon Lands and Forest Service, Whitehorse. MAIN SUBJECT: Forestry OTHER SUBJECTS: Nil OTHER MAP SHEETS: Nil 32-0029 ALL 6940 14100 YUKON LANDS AND FOREST SERVICE 1975 Resource management area boundaries. Internal files. Canada, Dept. of Indian Affairs and Northern Development, Yukon Lands and Forest Service, Whitehorse. MAIN SUBJECT: Forestry OTHER SUBJECTS: Nil OTHER MAP SHEETS: ALL 32-0030 105D 6043 13503 CANADA, CANADIAN FORESTRY SERVICE 1972 Portable helitanker retardant systems for the Yukon. Forestry Report, Vol. 2, No. 1. Canada, Dept. of the Environment, Canadian Forestry Service, Northern Forest Research Centre, Edmonton, Alta., July 1972. MAIN SUBJECT: Forestry OTHER SUBJECTS: Nil OTHER MAP SHEETS: Nil

```
32-0031 105D 6051 13512
SCHULER, D.E.
1974 Establishment report, lodgepole pine provenance
      trials, Takhini Nursery, Whitehorse, Yukon. Unpub-
      lished report. Canada, Dept. of Indian Affairs and
     Northern Development, Yukon Lands and Forest Service,
     Whitehorse.
     MAIN SUBJECT: Forestry
     OTHER SUBJECTS: Nil
     OTHER MAP SHEETS: Nil
32-0032 105D 6051 13512
SCHULER, D.E.
1975 Initial measurement of lodgepole pine provenance
      trials, Takhini Nursery, Whitehorse, Yukon. Unpub-
      lished report. Canada, Dept. of Indian Affairs and
     Northern Development, Yukon Lands and Forest
      Service, Whitehorse, Jan. 30, 1975.
     MAIN SUBJECT: Forestry
     OTHER SUBJECTS: Nil
     OTHER MAP SHEETS: Nil
32-0033 ALL 6940 14100
BOWEN, M.G., F.W.H. POLIS
1975 Timber harvest on federal lands, 1972-73. Canada,
      Dept. of the Environment, Forest Management Institute
      Information Report FMR-X-75, Ottawa.
     MAIN SUBJECT: Forestry
      OTHER SUBJECTS: Nil
      OTHER MAP SHEETS: ALL
32-0034 105D 6404 13925
MERRILL, D.F.
1961 Lumbering in the Yukon Territory. Unpublished interim
      report. Canada, Dept. of Northern Affairs and Natural
      Resources, Whitehorse, Y.T.
     MAIN SUBJECT: Forestry
     OTHER SUBJECTS: Nil
     OTHER MAP SHEETS: 105E 105L 115I 115J 1150 116B
32-0035 095C 6500 13226
STEINER, A.L.
1970 Solitary wasps from subarctic North America: 1.
      Pompilidae from the Northwest Territories and Yukon,
      Canada. Quaestiones Entomologicae 6(2):223-224.
     MAIN SUBJECT: Forestry
     OTHER SUBJECTS: Nil
     OTHER MAP SHEETS: Nil
```

32-0036 105K 6209 13322 SLANEY, F.F. & COMPANY LIMITED 1969 Proposed re-establishment of the green belt Faro townsite, Yukon Territory. Prepared for Canada, Dept. of Indian Affairs and Northern Development, Ottawa. MAIN SUBJECT: Forestry OTHER SUBJECTS: Nil OTHER MAP SHEETS: Nil 32-0037 ALL 6940 14100 CANADA, DEPARTMENT OF INDIAN AFFAIRS AND NORTHERN DEVELOPMENT 1974 Fire management in the Yukon Territory and Northwest Territories, Policy manual. Canada, Dept. of Indian Affairs and Northern Development, Ottawa. MAIN SUBJECT: Forestry OTHER SUBJECTS: Nil OTHER MAP SHEETS: ALL 32-0038 ALL 6940 14100 KIIL, A.D. 1971 A statistical summary of forest fires in the Yukon Territory. Canada, Dept. of the Environment, Northern Forest Research Centre, Information Report NOR-X-10, Edmonton, Alberta. MAIN SUBJECT: Forestry OTHER SUBJECTS: Nil OTHER MAP SHEETS: ALL 32-0039 ALL 6940 14100 GAIRNS, C.H. 1967 Forest resource study. Prepared for D. Wm. Carr and Associates Ltd. by Industrial Forestry Services Ltd., Prince George, B.C. MAIN SUBJECT: Forestry OTHER SUBJECTS: Nil OTHER MAP SHEETS: ALL 32-0040 ALL 6940 14100 CANADA, DEPARTMENT OF INDIAN AFFAIRS AND NORTHERN DEVELOPMENT 1973 Forest fire statistics Yukon and Northwest Territories 1965 to 1973. Canada, Dept. of Indian Affairs and Northern Development, Departmental Statistics Div., Ottawa. MAIN SUBJECT: Forestry OTHER SUBJECTS: Nil OTHER MAP SHEETS: ALL

32-0041 ALL 6940 14100 CANADA, FORESTRY BRANCH 1958 A forest classification for Canada. Canada, Dept. of Northern Affairs and Natural Resources, Forestry Branch, Ottawa. MAIN SUBJECT: Forestry OTHER SUBJECTS: Nil OTHER MAP SHEETS: ALL 32-0042 ALL 6940 14100 INDUSTRIAL FORESTRY SERVICES LTD. 1968 The Yukon economy, its potential for growth and continuity, Volume VIII. Reference study on forest resources. Prepared for D.W. Carr & Associates Ltd. by Industrial Forestry Services Ltd., Prince George, B.C. MAIN SUBJECT: Forestry OTHER SUBJECTS: Hydrology/Land Status OTHER MAP SHEETS: ALL 32-0043 ALL 6940 14100 LAIT, G.R., W.C. TAYLOR 1972 Backfiring and burnout techniques used in the Yukon. Canada, Dept. of the Environment, Northern Forest Research Centre, Edmonton, Alta. MAIN SUBJECT: Forestry OTHER SUBJECTS: Nil OTHER MAP SHEETS: ALL 32-0044 ALL 69 14100 MERRILL, D.F. n.d. Forestry in the Yukon Territory. Canada, Dept. of Indian Affairs and Northern Development, Yukon Lands and Forest Service, Whitehorse. MAIN SUBJECT: Forestry OTHER SUBJECTS: Nil OTHER MAP SHEETS: ALL 32-0045 ALL 6940 14100 RAHIM, M.A. 1974 Forest fire statistics, Yukon and Northwest Territories, 1973, annual summary. Canada, Dept. of Indian Affairs and Northern Development, Departmental Statistics Division, Ottawa. MAIN SUBJECT: Forestry OTHER SUBJECTS: Nil OTHER MAP SHEETS: ALL

32-0046 ALL 6940 14100 ROWE, J.S. 1972 Forest regions of Canada. Canada, Dept. of the Environment, Canadian Forestry Service, Publication no. 1300, Ottawa. MAIN SUBJECT: Forestry OTHER SUBJECTS: Nil OTHER MAP SHEETS: ALL 32-0047 ALL 6940 14100 YUKON LANDS AND FOREST SERVICE 1973 Tentative Management Units, map, scale 1:1,267,200 or 1 inch = 20 miles. Canada, Dept. of Indian Affairs and Northern Development, Yukon Lands and Forest Service, Whitehorse. MAIN SUBJECT: Forestry OTHER SUBJECTS: Nil OTHER MAP SHEETS: ALL 32-0048 ALL 6940 14100 YUKON LANDS AND FOREST SERVICE 1974 Priority zones for fire suppression in the Yukon Territory, series of maps at scales 1:250,000 and 1:500,000. Internal file. Canada, Dept. of Indian Affairs and Northern Development, Yukon Lands and Forest Service, Whitehorse. MAIN SUBJECT: Forestry OTHER SUBJECTS: Nil OTHER MAP SHEETS: ALL 32-0049 ALL 6940 14100 YUKON LANDS AND FOREST SERVICE 1975 All forest fire references from Yukon newspapers, 1905 to present. Internal file. Canada, Dept. of Indian Affairs and Northern Development, Yukon Lands and Forest Service, Whitehorse. MAIN SUBJECT: Forestry OTHER SUBJECTS: Nil OTHER MAP SHEETS: ALL 32-0050 ALL 6940 14100 YUKON LANDS AND FOREST SERVICE 1975 Records of forest fire occurrences. Internal files. Canada, Dept. of Indian Affairs and Northern Development, Yukon Lands and Forest Service, Chief Protection Officer, Whitehorse. MAIN SUBJECT: Forestry OTHER SUBJECTS: Nil OTHER MAP SHEETS: ALL

32-0051 105A 6011 12902

DIXON, G.H.

1972 Outplanting trials of the British Columbia Forest Service/Canadian Forestry Service plugs and the Research Council of Alberta sausage containers, 1971-1973. Canada, Dept. of the Environment, Canadian Forestry Service, Northern Forest Research Centre, Internal File Report NOR-Y-50 (Progress Report for Project NOR-111), Edmonton, Alberta. MAIN SUBJECT: Forestry OTHER SUBJECTS: Nil OTHER MAP SHEETS: Nil

32-0052 105A 6011 12902 WALKER, N.R.

1973 Outplanting trials of the British Columbia Forest Service, Canadian Forestry Service plugs, and the Research Council of Alberta sausage containers. Canada, Dept. of the Environment, Canadian Forestry Service, Northern Forest Research Centre, Internal Report A, NOR-111, Edmonton, Alberta. MAIN SUBJECT: Forestry OTHER SUBJECTS: Nil OTHER MAP SHEETS: Nil

[



YUKON LAND AND RESOURCE INVENTORY

BIBLIOGRAPHIC INDEX BOOK

SUBJECT CATEGORY 33 VEGETATION

GOVERNMENT OF THE YUKON TERRITORY

Canada Copyrights Reserved 1977

33-0001 105C 6020 13400 ANDERSON, J.H. 1970 A geobotanical study in the Atlin Region in Northwestern British Columbia and South Central Yukon Territory. PH.D. thesis, University of Alaska, College, Alaska. 405 pp. MAIN SUBJECT: Vegetation OTHER SUBJECTS: Meteorology/Quaternary Geoscience OTHER MAP SHEETS: 105D 33-0002 105D 6249 13638 ANNAS, R.M. 1974 Ecosystems of the steppes of the dry subzone of the boreal white spruce and black spruce of the Southern Yukon. In Ecology of the Pacific Northwest of Western Canadian Arctic and Subarctic. National Research Council of Canada, Grant no. A-92, 1974 progress report, Ottawa, pp. 40-43. MAIN SUBJECT: Vegetation OTHER SUBJECTS: Nil OTHER MAP SHEETS: 105F 105K 115H 115I 33-0003 1156 6121 13700 BAKEWELL, A. 1943 Botanical collections of the Wood Mountain Expeditions of 1939-1941. Rhodora 45:305-316. MAIN SUBJECT: Vegetation OTHER SUBJECTS: Nil OTHER MAP SHEETS: Nil 33-0004 106E 6709 13723 BIRD, C.D. 1974 Botanical studies in the Yukon and Northwest Territories carried out in 1972 in connection with Geological Survey of Canada field parties run by Drs. O. Hughes and N. Rutter. Geological Survey of Canada, Open File Report 227, Ottawa. MAIN SUBJECT: Vegetation OTHER SUBJECTS: Bedrock Geology/Quaternary Geoscience/ Pedology OTHER MAP SHEETS: 106L 116I 116P 33-0005 105D 6043 13503 BLACK, M.L. 1940 Yukon wild flowers. Price, Templeton Syndicate, Vancouver, B.C. 95 pp. MAIN SUBJECT: Vegetation OTHER SUBJECTS: Nil OTHER MAP SHEETS: Nil

33-0006 105D 6404 13925 BRITTAIN, W.H., W.F. GRANT 1968 Observations on Canadian Birch (Betula) collections at the Morgan Arboretum. VII. B. papyrifera and B. resinifera from Northwestern Canada. Canadian Field-Naturalist 82(3):185-202. MAIN SUBJECT: Vegetation OTHER SUBJECTS: Nil OTHER MAP SHEETS: 105E 115A 115B 115G 115H 115I 115J 1150 115P 116B 33-0007 117A 6856 13714 CANADA, DEPARTMENT OF INDIAN AFFAIRS AND NORTHERN DEVELOPMENT 1972 Botanical changes resulting from seismic and drilling operations, Mackenzie Delta area. ALUR 1971-72. Canada, Dept. of Indian Affairs and Northern Development, Arctic Land Use Research Program, Ottawa. MAIN SUBJECT: Vegetation OTHER SUBJECTS: Economic Minerals/Forestry OTHER MAP SHEETS: Nil 33-0008 106K 6700 13400 CANADA, FOREST MANAGEMENT INSTITUTE 1973 Maps showing vegetation types of the Mackenzie Valley 1973. Appendix 7 to Vegetation types of the Mackenzie Corridor. Environmental-Social Committee, Northern Pipelines, Task Force on Northern Oil Development, Ottawa. MAIN SUBJECT: Vegetation OTHER SUBJECTS: Nil OTHER MAP SHEETS: 106L 33-0009 1160 6940 14100 CANADA, FOREST MANAGEMENT INSTITUTE 1974 Maps showing vegetation type-aggregates of the lower Mackenzie and Yukon corridors. Appendix 1 to Vegetation types of the Lower Mackenzie and Yukon Corridors. Environmental-Social Committee, Northern Pipelines, Task Force on Northern Oil Development, Ottawa. MAIN SUBJECT: Vegetation OTHER SUBJECTS: Nil OTHER MAP SHEETS: 116P 117A 117C 117D 33-0010 1160 6940 14100 CANADA, FOREST MANAGEMENT INSTITUTE 1974 Maps showing vegetation types of the lower Mackenzie and Yukon corridors. Prepared by Canada, Dept. of the Environment, Canadian Forestry Service for the Environmental-Social Committee, Northern Pipelines, Task Force on Northern Oil Development, Ottawa. MAIN SUBJECT: Vegetation OTHER SUBJECTS: Nil OTHER MAP SHEETS: 116P 117A 117C 117D

33-0011 106K 6940 14100 CANADA, FOREST MANAGEMENT INSTITUTE 1974 Vegetation types of the Mackenzie corridor. Environmental-Social Committee, Northern Pipelines, Task Force on Northern Oil Development Report no. 73-46, Ottawa. MAIN SUBJECT: Vegetation OTHER SUBJECTS: Nil OTHER MAP SHEETS: 106L 33-0012 115A 6047 13738 DOUGLAS, G.W. 1974 Montane zone vegetation of the Alsek River Region, Southwestern Yukon. Canadian Journal of Botany 52:2505-2532. MAIN SUBJECT: Vegetation OTHER SUBJECTS: Nil OTHER MAP SHEETS: Nil 33-0013 115A 6231 14100 DOUGLAS, G.W., D.H. VITT 1974 The moss-lichen vegetation and flora of the St. Elias Kluane Ranges, Southwestern Yukon. Unpublished report. Canada, Dept. of Indian Affairs and Northern Development, Parks Canada, Winnipeg. MAIN SUBJECT: Vegetation OTHER SUBJECTS: Nil OTHER MAP SHEETS: 115B 115G 33-0014 115A 6231 14100 DOUGLAS, G.W. 1974 A reconnaissance survey of the vegetation of Kluane National Park. Unpublished report. Canada, Dept. of Indian Affairs and Northern Development, Parks Canada, Winnipeq. MAIN SUBJECT: Vegetation OTHER SUBJECTS: Nil OTHER MAP SHEETS: 115B 115G 33-0015 115A 6200 14035 DOUGLAS, G.W. 1975 Photos of Kluane vegetation. Unpublished report. Canada, Dept. of Indian Affairs and Northern Development, Parks Canada, Winnipeg. MAIN SUBJECT: Vegetation OTHER SUBJECTS: Nil OTHER MAP SHEETS: 115B 115G

33-0016 117B 6840 14100 DREW, J.V., R.E. SHANKS 1965 Landscape relationships of soils and vegetation in the forest tundra ecotone, Upper Firth River Valley, Alaska-Canada. Ecological Monographs 35(3):285-306. MAIN SUBJECT: Vegetation OTHER SUBJECTS: Meteorology/Bedrock Geology/Quaternary Geoscience/Pedology OTHER MAP SHEETS: Nil 33-0017 1050 6315 13004 FLETCHER, K., et al. 1973 Seleniferous vegetation and soils in the Eastern Yukon. Canadian Journal of Plant Science 53:701-703. MAIN SUBJECT: Vegetation OTHER SUBJECTS: Pedology/Bedrock Geology OTHER MAP SHEETS: 105P 33-0018 115A 6035 13715 GRIEVE, G.R. 1974 An ecological assessment of the Kathleen Lake Campground area, Kluane National Park. Canada, Dept. of Indian Affairs and Northern Development, Parks Canada, Winnipeq. MAIN SUBJECT: Vegetation OTHER SUBJECTS: Tourism and Recreation/Archeological Resources OTHER MAP SHEETS: Nil 33-0019 106K 6940 14100 HERNANDEZ, H. 1974 Possible effects on vegetation of the proposed gas pipeline from Prudhoe Bay, Alaska, and the Mackenzie Delta to Alberta. In Environmental impact assessment of the portion of the Mackenzie gas pipeline from Alaska to Alberta, Vol. IV, Research Reports, chap. 3. Environment Protection Board, Winnipeg, Man. MAIN SUBJECT: Vegetation OTHER SUBJECTS: Nil OTHER MAP SHEETS: 106L 1160 116P 117A 117C 117D 33-0020 1160 6940 14100 HETTINGER, L., et al. 1973 Vegetation of the northern Yukon Territory. Canadian Arctic Gas Study Limited, Biological Report Series, Vol. 1. 171 pp. MAIN SUBJECT: Vegetation OTHER SUBJECTS: Pedology/Ungulates/Furbearers and Large Carnivores OTHER MAP SHEETS: 116P 117A 117B 117C 117D

33-0021 ALL 6940 14100 ANDERSON, J.P. 1959 Flora of Alaska and adjacent parts of Canada. Iowa State University Press, Ames, Iowa. 543 pp. MAIN SUBJECT: Vegetation OTHER SUBJECTS: Nil OTHER MAP SHEETS: ALL 33-0022 115A 6102 13823 HOEFS, M., J.W. THOMSON 1972 Lichens from the Kluane Game Sanctuary, S.W. Yukon Territory. Canadian Field-Naturalist 86(3):249-252. MAIN SUBJECT: Vegetation OTHER SUBJECTS: Nil OTHER MAP SHEETS: 115B 115G 33-0023 116B 6437 13819 HULTEN. E. 1966 New species of Arenaria and Draba from Alaska and Yukon. Botaniska Notiser 119(2):313-316. MAIN SUBJECT: Vegetation OTHER SUBJECTS: Nil OTHER MAP SHEETS: Nil 33-0024 117A 6856 13714 KERFOOT, D.E. 1972 Tundra disturbance studies in the western Canadian Arctic. ALUR 71-72-11. Canada, Dept. of Indian Affairs and Northern Development, Northern Economic Development Branch, Arctic Land Use Research Program, Ottawa. MAIN SUBJECT: Vegetation OTHER SUBJECTS: Quaternary Geoscience OTHER MAP SHEETS: Nil 33-0025 1168 6437 13819 KOJIMA, S. 1973 Phytogeoceonoses in the North Klondike River Valley and adjacent areas, Yukon Territory. University of British Columbia, Dept. of Biology and Botany, Vancouver. MAIN SUBJECT: Vegetation OTHER SUBJECTS: Meteorology OTHER MAP SHEETS: Nil

```
33-0026 106L 6900 13628
KRAJINA, V.J.
1963 Biogeoclimatic zones and plant association in some
      parts of the Richardson Mountains and the Mackenzie
      River Delta. University of British Columbia, Dept.
      of Biology and Botany, Mimeo report, Vancouver.
      4 pp.
      MAIN SUBJECT: Vegetation
      OTHER SUBJECTS: Nil
      OTHER MAP SHEETS: 116I 116P 117A
33-0027 117A 6849 13844
LAMBERT, J.D.H.
1968 The ecology and successional trends of tundra plant
      communities in the low Arctic Subalpine zone of the
      Richardson and British Mountains of the Canadian
      Western Arctic. Ph.D. thesis, University of British
      Columbia, Vancouver, B.C.
      MAIN SUBJECT: Vegetation
      OTHER SUBJECTS: Nil
      OTHER MAP SHEETS: Nil
33-0028 095D 6050 13720
LaROI, G.H.
1967 Ecological studies in the boreal spruce-fir forests
      of the North American Taiga, analysis of vascular
      flora. Ecological Monographs 37(3):229-253.
      MAIN SUBJECT: Vegetation
OTHER SUBJECTS: Nil
      OTHER MAP SHEETS: 105B 115A
33-0029 115G 6130 13920
LOVE, D., N.J. FREEDMAN
1956 A plant collection from S.W. Yukon. Botaniska Notiser
      109(2), Lund.
                    Vegetation
      MAIN SUBJECT:
      OTHER SUBJECTS: Nil
      OTHER MAP SHEETS: Nil
33-0030 1150 6404 13900
MACOUN. J.
1899 List of plants collected by J.B. Tyrrell in the
      Klondike Region in 1899. Ottawa Naturalist 13:209-
      218.
      MAIN SUBJECT: Vegetation
      OTHER SUBJECTS: Nil
      OTHER MAP SHEETS: 116B
```

33-0031 ALL 6940 14100 ARGUS, G.W. 1969 New combinations in the Salix of Alaska and Yukon. Canadian Journal of Botany 47(5):795-801. MAIN SUBJECT: Vegetation OTHER SUBJECTS: Nil OTHER MAP SHEETS: ALL 33-0032 115B 6101 13824 MILLER, O.K. 1968 Interesting fungi of the St. Elias Mountains, Yukon Territory and adjacent Alaska. Mycologia 60:1190-1203. Also In Icefield Ranges Research Project, Scientific Results, Vol. 2. American Geographical Society, Arctic Institute of North America, pp. 121-126, 1970. MAIN SUBJECT: Vegetation OTHER SUBJECTS: Nil OTHER MAP SHEETS: 115G 33-0033 115B 6101 13824 MILLER, O.K. 1969 Notes on Gastromycetes of the Yukon Territory and adjacent Alaska. Canadian Journal of Botany 47: 247-250. Also In Icefield Ranges Research Project, Scientific Results, Vol. 2. American Geographical Society, Arctic Institute of North America, pp. 127-131, 1970. MAIN SUBJECT: Vegetation OTHER SUBJECTS: Nil OTHER MAP SHEETS: 115G 33-0034 1158 6101 13824 MILLER, O.K., R.L. GILBERTSON 1969 Notes on Homobasidiomycetes from Northern Canada and Alaska. Mycologia 61:840-844. Also In Icefield Ranges Research Project, Scientific Results, Vol. 2. American Geographical Society, Arctic Institute of North America, pp. 133-134, 1970. MAIN SUBJECT: Vegetation OTHER SUBJECTS: Nil OTHER MAP SHEETS: 115G 33-0035 115B 6101 13824 MILLER, O.K., et al. 1973 Arctic and alpine agarics from Alaska and Canada. Canadian Journal of Botany 51:43-49. Also In -Icefield Ranges Research Project, Scientific Results, Vol. 4. American Geographical Society, Arctic Institute of North America, pp. 365-369, 1974. MAIN SUBJECT: Vegetation OTHER SUBJECTS: Nil OTHER MAP SHEETS: 115G

33-0036 116G 6521 13815 MULLIGAN, G.A., A.E. PORSILD 1969 Chromosome numbers of some plants from the unglaciated central Yukon plateau, Canada. Canadian Journal of Botany 47(5):655-662. MAIN SUBJECT: Vegetation OTHER SUBJECTS: Nil OTHER MAP SHEETS: 116H 33-0037 115B 6001 13824 MURRAY, D.F. 1968 The nunatak flora, St. Elias Mountains, Yukon Territory. Science and the North, Proceedings of the Nineteenth Alaskan Science Conference, Whitehorse, August 1968, pp. 50-51. (Abstract only). MAIN SUBJECT: Vegetation OTHER SUBJECTS: Nil OTHER MAP SHEETS: 115G 33-0038 115B 6368 14537 MURRAY, D.F. 1971 Notes on the alpine flora of the St. Elias Mountains. Arctic 24(4):301-304. MAIN SUBJECT: Vegetation OTHER SUBJECTS: Nil OTHER MAP SHEETS: 115G 115J 33-0039 117A 6856 13714 MUSKEG RESEARCH INSTITUTE 1970 Tests to define levels of terrain damage by tracked vehicles operating on tundra. For Canada, Dept. of Indian Affairs and Northern Development, Ottawa. MAIN SUBJECT: Vegetation OTHER SUBJECTS: Quaternary Geoscience OTHER MAP SHEETS: Nil 33-0040 105C 6314 13002 NATIONAL MUSEUM OF CANADA 1944 Map of Canol Road, Yukon Territory and Northwest Territories. National Museum of Canada, Ottawa. MAIN SUBJECT: Vegetation OTHER SUBJECTS: Nil OTHER MAP SHEETS: 105D 105F 105G 105J 105K 1050 105P

```
33-0041 115A 6101 13824
NEILSON, J.A.
1968 New and important additions to the flora of the South-
      western Yukon Territory. Canadian Field Naturalist
      82:114-119. Also In Icefield Ranges Research Project,
      Scientific Results, Vol. 3. American Geographical
      Society, Arctic Institute of North America, pp. 241-
      243, 1972.
      MAIN SUBJECT: Vegetation
      OTHER SUBJECTS: Nil
      OTHER MAP SHEETS: 115B 115G
33-0042 115B 6102 13823
NEILSON, J.A.
1972 A checklist of vascular plants from the Icefield
      Ranges Research Project area. Icefield Ranges
      Research Project, Scientific Results, Vol. 3.
      American Geographical Society, Arctic Institute of
      North America, pp. 221-239.
      MAIN SUBJECT: Vegetation
      OTHER SUBJECTS: Nil
      OTHER MAP SHEETS: 115G
33-0043 115A 6102 13823
NEILY, W.
1974
     Vascular plants of Kluane National Park according to
      Hultén (1968). Unpublished report. Haines Junction,
      Y.T., February 1974. Canada, Dept. of Indian Affairs
      and Northern Development, Parks Canada, Winnipeg.
      MAIN SUBJECT: Vegetation
      OTHER SUBJECTS: Nil
      OTHER MAP SHEETS: 115B 115G
33-0044 115H 6200 13800
PEARSE BOWDEN ECONOMIC CONSULTANTS LTD.
1972 Aishihik River power development, Yukon Territory --
      a report on botanical and biological surveys. Vancouver,
      B.C., October 1972.
      MAIN SUBJECT: Vegetation
      OTHER SUBJECTS: Ungulates/Furbearers and Large
                       Carnivores/Birds
      OTHER MAP SHEETS: Nil
33-0045 105C 6314 13002
PORSILD, A.E.
1951 Botany of southeastern Yukon adjacent to the Canol
      Road. Canada, Dept. of Resources and Development,
      National Museum of Canada Bulletin no. 121, Ottawa.
      MAIN SUBJECT: Vegetation
OTHER SUBJECTS: Pedology
      OTHER MAP SHEETS: 105D 105F 105G 105J 105K 1050 105P
```

33-0046 116P 6830 13627 PORSILD, A.E. 1965 Some new or critical vascular plants of Alaska and Yukon. Canadian Field Naturalist 79(2):79-90. MAIN SUBJECT: Vegetation OTHER SUBJECTS: Nil OTHER MAP SHEETS: 117A 33-0047 115A 6048 13628 PORSILD, A.E. 1966 Contributions to the flora of Southwestern Yukon Territory. Contributions to Botany IV. National Museum of Canada Bulletin 216, Ottawa. MAIN SUBJECT: Vegetation OTHER SUBJECTS: Nil OTHER MAP SHEETS: 115B 115G 115J 33-0048 115G 6123 13813 PRICE, L.W. 1971 Vegetation, microtopography and depth of active layer in different exposures in subarctic alpine tundra. Ecology 52:638-647. Also In Icefield Ranges Research Project, Scientific Results, Vol. 3. American Geographical Society, Arctic Institute of North America, pp. 211-220, 1972. MAIN SUBJECT: Vegetation OTHER SUBJECTS: Quaternary Geoscience OTHER MAP SHEETS: Nil 33-0049 117A 6856 13714 RADFORTH, J.R. 1972 Analysis of disturbance effects of operations of off-road vehicles on tundra. ALUR 71-72-13. Canada, Dept. of Indian Affairs and Northern Development, Northern Economic Development Branch, Arctic Land Use Research Program, Ottawa. MAIN SUBJECT: Vegetation OTHER SUBJECTS: Quaternary Geoscience OTHER MAP SHEETS: Nil 33-0050 105B 6856 13714 RADFORTH, J.R. 1973 Long term effects of summer traffic by tracked vehicles on tundra. Muskeg Research Institute, University of New Brunswick. Environmental-Social Committee, Northern Pipelines, Task Force on Northern Oil Development Report no. 73-22, Ottawa. MAIN SUBJECT: Vegetation OTHER SUBJECTS: Quaternary Geoscience OTHER MAP SHEETS: Nil

33-0051 105A 6043 13504 RAUP, H.M. 1945 Forests and gardens along the Alaska Highway. Geographical Review 35:22-48. MAIN SUBJECT: Vegetation OTHER SUBJECTS: Agriculture OTHER MAP SHEETS: 105B 105C 105D 115A 115B 115G 115J 33-0052 1160 6735 13950 STRANG, R.M. 1973 Studies of vegetation, landform and permafrost in the Mackenzie Valley: some case histories of disturbance. Canada, Dept. of the Environment, Canadian Forestry Service. Environmental-Social Committee, Northern Pipelines, Task Force on Northern Oil Development Report no. 73-14, Ottawa. MAIN SUBJECT: Vegetation OTHER SUBJECTS: Quaternary Geoscience/Pedology OTHER MAP SHEETS: Nil 33-0053 106E 6940 14100 WALLACE, W.L. 1972 Vegetation mapping of Mackenzie Valley and Northern Yukon. Canada, Dept. of the Environment, Forest Management Institute, Ottawa. MAIN SUBJECT: Vegetation OTHER SUBJECTS: Nil OTHER MAP SHEETS: 106F 106K 106L 116I 1160 116P 33-0054 115B 6101 13824 WATLING, R., O.K. MILLER Notes on eight species of Coprinus of the Yukon Ter-1971 ritory and adjacent Alaska. Canadian Journal of Botany 49:1687-1690. Also In Icefield Ranges Research Project, Scientific Results, Vol. 4. American Geographical Society, Arctic Institute of North America, pp. 361-363, 1974. MAIN SUBJECT: Vegetation OTHER SUBJECTS: Nil OTHER MAP SHEETS: 115G 33-0055 106F 6800 13625 ZOLTAI, S.C. 1973 The range of tamarack (Larix laricina) (Du Roi) (K. Koch) in Northern Yukon Territory. Canadian Journal of Forest Research 3(3):461-464. MAIN SUBJECT: Vegetation OTHER SUBJECTS: Forestry OTHER MAP SHEETS: Nil

```
33-0056 106E 6940 14100
ZOLTAI, S.C., W.W. PETTAPIECE
1973 Studies of vegetation, landform and permafrost in the
     Mackenzie Valley: terrain, vegetation and permafrost
     relationships in the northern part of Mackenzie Valley
     and Northern Yukon. Canada, Dept. of the Environment,
     Canadian Forestry Service. Environmental-Social Com-
     mittee, Northern Pipelines, Task Force on Northern
     Oil Development Report no. 73-4, Ottawa.
     MAIN SUBJECT: Vegetation
      OTHER SUBJECTS: Quaternary Geoscience
     OTHER MAP SHEETS: 106F 106K 106L 116H 116I 1160 116P
33-0057 106E 6800 13800
ZOLTAI, S.C., W.W. PETTAPIECE
1974 Tree distribution on perenially frozen earth hummocks.
     Arctic and Alpine Research 6(4):403-411.
     MAIN SUBJECT: Vegetation
     OTHER SUBJECTS: Forestry
     OTHER MAP SHEETS: 106F 106K 106L 116H 116I 1160 116P
33-0058 115A 6102 13823
HOEFS, M.
1974 Previous botanical work in the Kluane Area. Unpublished
      report. Prepared for Canada, Dept. of Indian Affairs
      and Northern Development, Parks Branch, Winnipeg.
     MAIN SUBJECT: Vegetation
     OTHER SUBJECTS: Nil
     OTHER MAP SHEETS: 115B 115G
33-0059 115A 6102 13823
HOEFS, M.
n.d. Vascular plants from Kluane National Park and adjacent
      areas. Unpublished typescript. Canada, Dept. of
      Indian Affairs and Northern Development. 11 pp.
     MAIN SUBJECT: Vegetation
     OTHER SUBJECTS: Nil
      OTHER MAP SHEETS: 115B 115G
33-0060 116B 6437 13819
KRAJINA, V.J.
1975 Some observations on three subalpine biogeoclimatic
      zones in British Columbia, Yukon and Mackenzie District.
      Phytocoenologia 1(3-4):396-400.
     MAIN SUBJECT: Vegetation
      OTHER SUBJECTS: Nil
      OTHER MAP SHEETS: Nil
```


33-0061 115A 6102 14100 LEESON, B.F. 1973 Observations and comments regarding potential environmental impact of mining in Kluane National Park, Y.T. Unpublished report. Planning Division, Western Region, Parks Canada. 38 pp. MAIN SUBJECT: Vegetation OTHER SUBJECTS: Nil OTHER MAP SHEETS: 115B 115G 33-0062 1156 6113 14005 MURRAY, D.F. 1971 Comments on the flora of the Steele Glacier Region, Yukon Territory. In Fisher, M. (editor). Expedition Yukon. Thomas Neilson & Sons (Canada) Ltd., pp. 178-181. MAIN SUBJECT: Vegetation OTHER SUBJECTS: Nil OTHER MAP SHEETS: Nil 33-0063 ALL 6940 14100 BRITTON, N.L., P.A. RYDBERG 1901 Contributions to the botany of the Yukon Territory. 4. An enumeration of the flowering plants collected by R.S. Williams and J.B. Tarleton. Bull. N.Y. Bot. Gard. 2:149-187. MAIN SUBJECT: Vegetation OTHER SUBJECTS: Nil OTHER MAP SHEETS: ALL 33-0064 ALL 6940 14100 BROWN, R.G. 1949 Notes on grasses collected in Alaska and adjacent Canada. Proc. Iowa Acad. Sci. 56:107-112. MAIN SUBJECT: Vegetation OTHER SUBJECTS: Nil OTHER MAP SHEETS: ALL 33-0065 116P 6900 14100 RITCHIE, J.C., F.K. HARE 1971 Late Quaternary vegetation and climate near the Arctic tree line of northwestern North America. Quaternary Research 1:331-342. MAIN SUBJECT: Vegetation OTHER SUBJECTS: Meteorology OTHER MAP SHEETS: 117A 117B

```
33-0066 116B 6703 13613
SCHULTZ INTERNATIONAL, LTD.
1972 Environmental impact study of the Dempster Highway.
      Vancouver, B.C. 68 pp.
      MAIN SUBJECT: Vegetation
      OTHER SUBJECTS: Nil
      OTHER MAP SHEETS: 116G 116H 116I 116P
33-0067 115A 6102 13823
SCOTTER, G.W.
1968 Vascular plants of Kluane National Park and adjacent
      areas. Canadian Wildlife Service, Edmonton, Alberta.
      MAIN SUBJECT: Vegetation
      OTHER SUBJECTS: Nil
      OTHER MAP SHEETS: 115B 115G
33-0068 116B 6700 13605
THEBERGE, J.B.
1973 Yukon's Dempster Highway and environmental impact.
      Nature Canada 2(2):35-36.
      MAIN SUBJECT: Vegetation
      OTHER SUBJECTS: Nil
      OTHER MAP SHEETS: 116G 116H 116I 116P
33-0069 1160 6743 13946
WEIN, R.W., et al.
1974 Vascular plant range extensions in the Northern Yukon
      Territory and Northwestern Mackenzie District, Canada.
      Canadian Field-Naturalist 88(1):57-66.
      MAIN SUBJECT: Vegetation
      OTHER SUBJECTS: Nil
      OTHER MAP SHEETS: 116P
33-0070 1160 6915 13800
WELSH, S.L., J.K. RIGBY
1971 Botanical and physiographic reconnaissance of Northern
      Yukon. Brigham Young University Science Bulletin
      (Biological Series) 14(2):64 pp.
      MAIN SUBJECT: Vegetation
      OTHER SUBJECTS: Bedrock Geology/Quaternary
                       Geoscience
      OTHER MAP SHEETS: 117A 117B 117C 117D
```

33-0071 ALL 6940 14100 SIGAFOOS, R.S. 1958 Vegetation of northwestern North America, as an aid in interpretation of geologic data. U.S. Geological Survey, Bulletin 1061-E, pp. 165-185. MAIN SUBJECT: Vegetation OTHER SUBJECTS: Hydrology/Quaternary Geoscience OTHER MAP SHEETS: ALL 33-0072 ALL 6940 14100 GREENE, E.L. 1911 Accessions to Canadian botany, I. Ottawa Naturalist 25:145-147. MAIN SUBJECT: Vegetation OTHER SUBJECTS: Nil OTHER MAP SHEETS: ALL 33-0073 ALL 6940 14100 HAGLUND, G.E. 1948 Further contributions to the knowledge of the Taraxacum flora of Alaska and Yukon. Svensk Botanisk Tidskrift 42:297-336. MAIN SUBJECT: Vegetation OTHER SUBJECTS: Nil OTHER MAP SHEETS: ALL 33-0074 ALL 6940 14100 HOLM, T. 1922 Contributions to the morphology, synonymy, and geographical distribution of Arctic plants. Rep. Canadian Arctic Expedition 1913-18. Botany 5:48-139B. MAIN SUBJECT: Vegetation OTHER SUBJECTS: Nil OTHER MAP SHEETS: ALL 33-0075 ALL 6940 14100 HULTEN. E. 1940 History of botanical exploration in Alaska and Yukon territories from the time of their discovery to 1940. Bot. Notiser 93:289-346. MAIN SUBJECT: Vegetation OTHER SUBJECTS: Nil OTHER MAP SHEETS: ALL

33-0076 ALL 6102 13823 HULTEN, O.E.G. n.d. Flora of Alaska and Yukon: Parts 1-9, Lund. 1941-1949, 1481 pp.; Part 10, Dictotyledoneae, Campanulatae 2 (Compositae), Lund. 1950, Universitet, Arskrift, Nyfoljd, Avd. 2, Bd. 46, nr 1, pp. 1096-1280. MAIN SUBJECT: Vegetation OTHER SUBJECTS: Nil OTHER MAP SHEETS: ALL 33-0077 ALL 6102 13823 HULTEN, O.E.G. 1968 Comments on the flora of Alaska and Yukon. Arkiv for Botanik (Sweden) 7(1):1-147. MAIN SUBJECT: Vegetation OTHER SUBJECTS: Nil OTHER MAP SHEETS: ALL 33-0078 ALL 6940 14100 HULTEN, E. 1968 Flora of Alaska and neighboring territories: a manual of the vascular plants. Stanford University Press, Stanford, Calif. 1008 pp. MAIN SUBJECT: Vegetation OTHER SUBJECTS: Nil OTHER MAP SHEETS: ALL 33-0079 ALL 6940 14100 MACOUN, J.M. 1914 Report on plants collected by D.D. Cairnes on the 141st Meridian in 1912. Geological Survey of Canada, Sess. Paper 26, summary report 1912, pp. 438-440. MAIN SUBJECT: Vegetation OTHER SUBJECTS: Nil OTHER MAP SHEETS: ALL 33-0080 ALL 6940 14100 MACOUN, J.M., T. HOLM 1922 Contributions to the morphology, synonymy, and geographical distribution of arctic plants. Rep. Canadian Arctic Expedition 1913 (18 vols.). Botany 5:4B-139B. MAIN SUBJECT: Vegetation OTHER SUBJECTS: Nil OTHER MAP SHEETS: ALL

33-0081 ALL 6940 14100 SACHEPANEK, M.J. 1973 Reference herbarium for the plants collected by Mrs. J. Sias in British Columbia, Yukon and Alaska, 1971-72. Ottawa, National Museum of Natural Science. 28 pp. MAIN SUBJECT: Vegetation OTHER SUBJECTS: Nil OTHER MAP SHEETS: ALL 33-0082 ALL 6940 14100 SCOTTER, G.W., et al. 1971 Preservation of terrestrial communities in the taiga of the Yukon and Northwest Territories. Canadian Field-Naturalist 85(1):77-80. MAIN SUBJECT: Vegetation OTHER SUBJECT: Nil OTHER MAP SHEETS: ALL 33-0083 ALL 6940 14100 TARLETON, J.B. 1901 A botanist's trip on the Upper Yukon. Bull. N.Y. Bot. Gard. 2:148-149. MAIN SUBJECT: Vegetation OTHER SUBJECTS: Nil OTHER MAP SHEETS: ALL 33-0084 ALL 6940 14100 UNDERWOOD, L.M. 1901 An enumeration of the pteridophytes collected by R.S. Williams and J.B. Tarleton (contribution to the botany of the Yukon Territory 3). Bull. N.Y. Botanical Garden 2:148-149. MAIN SUBJECT: Vegetation OTHER SUBJECTS: Nil OTHER MAP SHEETS: ALL 33-0085 ALL 6940 14100 WHITE, H.A. (EDITOR) 1974 The Alaskan-Yukon wild flowers guide. Alaska Northwest Publishing Company, Anchorage, Alaska. 218 pp. MAIN SUBJECT: Vegetation OTHER SUBJECTS: Nil OTHER MAP SHEETS: ALL



YUKON LAND AND RESOURCE INVENTORY

BIBLIOGRAPHIC INDEX BOOK

SUBJECT CATEGORY 34 AGRICULTURE

GOVERNMENT OF THE YUKON TERRITORY

Canada Copyrights Reserved 1977

34-0001 105M 6404 13925 ABBOTT, J.W. 1945 Report on an agricultural survey of the Dawson City -Mayo district of the Yukon Territory, 1945. For Canada, Dept. of Agriculture and Canada, Dept. of Mines and Resources, Ottawa. MAIN SUBJECT: Agriculture OTHER SUBJECTS: Nil OTHER MAP SHEETS: 115I 1150 115P 116B 34-0002 115A 6046 13735 ABBOTT, J.W., et al. 1963 Experimental farm, Mile 1019, Alaska Highway, Yukon Territory. Progress Report 1953-1959. Canada, Dept. of Agriculture, Experimental Farms Service, Ottawa. MAIN SUBJECT: Agriculture OTHER SUBJECTS: Nil OTHER MAP SHEETS: Nil 34-0003 115A 6046 13735 CANADA, DEPARTMENT OF AGRICULTURE 1954 Progress report, 1945-1952, Experimental Substation, Whitehorse, Yukon Territory. Canada, Dept. of Agriculture, Experimental Farms Service, Ottawa. MAIN SUBJECT: Agriculture OTHER SUBJECTS: Nil OTHER MAP SHEETS: Nil 34-0004 115A 6046 13735 CANADA, DEPARTMENT OF AGRICULTURE 1964 Research report 1960-1964, Experimental farm, Mile 1019, Alaska Highway, Yukon Territory. Canada, Dept. of Agriculture, Experimental Farms Service, Ottawa. MAIN SUBJECT: Agriculture OTHER SUBJECTS: Nil OTHER MAP SHEETS: Nil 34-0005 ALL 6940 14100 CARDER, A.C. 1965 Northwestern Canada's climate: its effect on crop growth and development. Agricultural Institute Review 20(3):20-22. MAIN SUBJECT: Agriculture OTHER SUBJECTS: Nil OTHER MAP SHEETS: ALL

```
34-0006 ALL 6940 14100
DAWSON, C.A.
1947 The new North-west. University of Toronto Press,
      Toronto.
      MAIN SUBJECT: Agriculture
      OTHER SUBJECTS: Nil
      OTHER MAP SHEETS: ALL
34-0007 1151 6404 13925
FERGUSON, W.
1945 Summary of reports from vegetable growers or co-
      operators in the northwest who have received vege-
      table seeds from the Division of Horticulture for
      trial. Canada, Dept. of Agriculture, Central
      Experimental Farm, Ottawa.
      MAIN SUBJECT: Agriculture
      OTHER SUBJECTS: Nil
      OTHER MAP SHEETS: 116B
34-0008 ALL 6940 14100
GUBBELS. G.H.
1963 Gardening in the Yukon. Canada, Dept. of Agriculture,
      Publication 1192, Ottawa.
      MAIN SUBJECT: Agriculture
      OTHER SUBJECTS: Nil
      OTHER MAP SHEETS: ALL
34-0009 115A 6046 13735
GUBBELS, G.H.
1971 Response of cabbage grown north of latitude 60°N.
      to plastic mulch, ridging, and row orientation.
      Canadian Journal of Plant Science 51(1):17-20.
      MAIN SUBJECT: Agriculture
      OTHER SUBJECTS: Nil
      OTHER MAP SHEETS: Nil
34-0010 115A 6046 13735
GUBBELS, G.H.
1972 Effects of plastic mulch and row spacing on carrot growth north of 60^{\circ}N. Canadian Journal of Plant
      Science 52(4):660-661.
      MAIN SUBJECT: Agriculture
      OTHER SUBJECTS: Nil
      OTHER MAP SHEETS: Nil
```

34-0011 ALL 6940 14100 GUITARD, A.A., et al. 1965 Growth of spring cereals in Northwestern Canada and Alaska. Canada, Dept. of Agriculture, Publication 1220, Ottawa. MAIN SUBJECT: Agriculture OTHER SUBJECTS: Nil OTHER MAP SHEETS: ALL 34-0012 ALL 6940 14100 HARRIS, R.E. 1970 Gardening on permafrost. Canada, Dept. of Agriculture, Publication 1408, Ottawa. MAIN SUBJECT: Agriculture OTHER SUBJECTS: Nil OTHER MAP SHEETS: ALL 34-0013 ALL 6940 14100 HARRIS, R.E., et al. 1973 Farming potential of the Canadian Northwest. Canada, Dept. of Agriculture, Publication 1466, Ottawa. 26 pp. MAIN SUBJECT: Agriculture OTHER SUBJECTS: Nil OTHER MAP SHEETS: ALL 34-0014 115A 6046 13735 HOUGH, W.H. 1956 Research highlights 1955-1956, Whitehorse Experimental Farm, Mile 1019, Alaska Highway, Yukon Territory. Canada, Dept. of Agriculture, Experimental Farms Service, Ottawa. MAIN SUBJECT: Agriculture OTHER SUBJECTS: Nil OTHER MAP SHEETS: Nil 34-0015 115A 6046 13735 HOUGH, W.H., et al. 1958 Research highlights, 1957-58, Whitehorse Experimental Farm, Mile 1019, Alaska Highway, Yukon Territory. Canada, Dept. of Agriculture, Ottawa. MAIN SUBJECT: Agriculture OTHER SUBJECTS: Nil OTHER MAP SHEETS: Nil

34-0016 115A 6046 13735 LEAHEY, A. 1944 Report on selection of a site for an agricultural experimental sub-station in the Yukon Territory. Canada, Dept. of Agriculture, Experimental Farms Service, Ottawa. MAIN SUBJECT: Agriculture OTHER SUBJECTS: Nil OTHER MAP SHEETS: Nil 34-0017 ALL 6940 14100 LEAHEY, A. 1949 Factors affecting the extent of arable lands and the nature of the soils in the Yukon Territory. Proceedings, 7th Pacific Sci. Congress 6:16-20. MAIN SUBJECT: Agriculture OTHER SUBJECTS: Pedology OTHER MAP SHEETS: ALL 34-0018 ALL 6940 14100 NOWOSAD, F.S. 1959 Agriculture in the North. Transactions of the Twelfth British Columbia Natural Resources Conference, Nov. 18, 19, 20, 1959, held at Harrison Hot Springs, B.C., pp. 27-35. B.C. Natural Resources Conference, Victoria, B.C. MAIN SUBJECT: Agriculture OTHER SUBJECTS: Nil OTHER MAP SHEETS: ALL 34-0019 ALL 6940 14100 NOWOSAD, F.S. 1970 Handbook for northern gardeners. Revised edition. Canada, Dept. of Agriculture, Publication 1081, Ottawa. MAIN SUBJECT: Agriculture OTHER SUBJECTS: Nil OTHER MAP SHEETS: ALL 34-0020 ALL 6940 14100 PEAKE, R.W., P.H. WALKER 1975 Yukon agriculture: a policy proposal, for the Government of the Yukon Territory. R.W. Peake and Associates Ltd., Lethbridge, Alberta. MAIN SUBJECT: Agriculture OTHER SUBJECTS: Nil OTHER MAP SHEETS: ALL

34-0021 095D 6404 13925 ROBINSON, L. 1945 Agriculture and forests of Yukon Territory. Canadian Geographic Journal, August, pp. 53-72. MAIN SUBJECT: Agriculture OTHER SUBJECTS: Meteorology/Forestry OTHER MAP SHEETS: 105A 105B 105C 105D 115A 115B 115G 34-0022 1151 6426 14033 SAUNDERS, Wm. 1898 Possibilities of agriculture in the Yukon District. Canada, Dept. of Agriculture, Central Experimental Farm, Ottawa. MAIN SUBJECT: Agriculture OTHER SUBJECTS: Nil OTHER MAP SHEETS: 116B 34-0023 ALL 6940 14100 NOWOSAD, F.S. (CHAIRMAN) 1962 Report of the Committee on the possibilities and development of agriculture in the Yukon Territory. Canada, Dept. of Agriculture, and Dept. of Northern Affairs and Natural Resources, Ottawa. MAIN SUBJECT: Agriculture OTHER SUBJECTS: Nil OTHER MAP SHEETS: ALL 105D 115A 34-0024 ALL 6940 14100 GUITARD, A.A. 1968 Recommendations concerning an agricultural policy for the Yukon Territory. Mimeo. Canada, Dept. of Agriculture, Research Branch, Beaverlodge, Alberta. 4 pp. MAIN SUBJECT: Agriculture OTHER SUBJECTS: Nil OTHER MAP SHEETS: ALL 34-0025 ALL 6940 14100 CARR, D.W. 1968 The agricultural potential of the Yukon Territory. In Carr, D. Wm. & Associates Ltd. The Yukon economy, its potential for growth and continuity, Vol. IV. Reference studies on social services and resource industries. Prepared for Dept. of Indian Affairs and Northern Development and the Government of the Yukon Territory, Ottawa. MAIN SUBJECT: Agriculture OTHER SUBJECTS: Nil OTHER MAP SHEETS: ALL



YUKON LAND AND RESOURCE INVENTORY

BIBLIOGRAPHIC INDEX BOOK

SUBJECT CATEGORY 11 LAND STATUS

GOVERNMENT OF THE YUKON TERRITORY

Canada Copyrights Reserved 1977

11-0001 105D 6043 13504 CITY OF WHITEHORSE 1974 Whitehorse City zoning map. City of Whitehorse, Yukon Territory. MAIN SUBJECT: Land Status OTHER SUBJECTS: Nil OTHER MAP SHEETS: Nil 11-0002 105E 6400 13700 CANADA, DEPT. OF ENERGY, MINES AND RESOURCES 1974 Yukon Territory electoral district of Klondike. Map, scale 1¼ in. = 10 mi. Surveys and Mapping Branch, Ottawa. MAIN SUBJECT: Land Status OTHER SUBJECTS: Nil OTHER MAP SHEETS: 105L 115H 115I 1150 115P 116A 116B 11-0003 105C 6012 13253 LOMBARD NORTH GROUP LTD., ASSOCIATED ENGINEERING SERVICES LTD. 1975 Recreational cottage subdivision, Teslin, Yukon Territory. Prepared for Canada, Dept. of Indian Affairs and Northern Development, Whitehorse, Y.T. 27 pp. MAIN SUBJECT: Land Status OTHER SUBJECTS: Tourism and Recreation Services OTHER MAP SHEETS: Nil 11-0004 105E 6111 13512 LOMBARD NORTH GROUP LTD., ASSOCIATED ENGINEERING SERVICES LTD. 1975 Recreation cottage subdivision, Laberge, Yukon Territory. Prepared for Canada, Dept. of Indian Affairs and Northern Development, Whitehorse, Y.T. 32 pp. MAIN SUBJECT: Land Status OTHER SUBJECTS: Tourism and Recreation Services OTHER MAP SHEETS: Nil 11-0005 105D 6043 13503 YUKON TERRITORY, DEPT. OF BUILDING AND MUNICIPAL AFFAIRS 1967 City of Whitehorse proposed boundary extension. Whitehorse, Y.T. 25 pp. MAIN SUBJECT: Land Status OTHER SUBJECTS: Nil OTHER MAP SHEETS: Nil

11-1

11-0006 ALL 6940 14100 BECKEL, D.K.B. (EDITOR) 1975 IBP ecological sites in subarctic Canada. Areas recommended as ecological sites in Region 10, Yukon and Northwest Territories, boreal forest to treeline. A contribution of the Canadian Committee of the International Biological Programme, Conservation of Terrestrial Biological Communities Subcommittee, Region 10 Panel. University of Lethbridge Production Services, Lethbridge, Alberta. MAIN SUBJECT: Land Status OTHER SUBJECTS: Nil OTHER MAP SHEETS: ALL 11-0007 ALL 6940 14100 CANADA, DEPT. OF INDIAN AFFAIRS AND NORTHERN DEVELOPMENT 1971 Territorial land use regulations. 1 Volume. Ottawa. MAIN SUBJECT: Land Status OTHER SUBJECTS: Nil OTHER MAP SHEETS: ALL 11-0008 ALL 6940 14100 CANADA, DEPT. OF INDIAN AFFAIRS AND NORTHERN DEVELOPMENT 1974 Crown lands designated by Canada, Dept. of Indian Affairs and Northern Development for use of Indians in Yukon Territory. Ottawa. MAIN SUBJECT: Land Status OTHER SUBJECTS: Nil OTHER MAP SHEETS: ALL 11-0009 ALL 6940 14100 CANADA GAZETTE 1971 Territorial lands act: Territorial land use regulations. Canada Gazette 105(22):20 pp. MAIN SUBJECT: Land Status OTHER SUBJECTS: Nil OTHER MAP SHEETS: ALL 11-0010 ALL 6940 14100 CANADA, NORTHERN NATURAL RESOURCES AND ENVIRONMENT BRANCH 1975 Claim ownership reference map. Canada, Dept. of Indian Affairs and Northern Development, Northern Natural Resources and Environment Branch. MAIN SUBJECT: Land Status OTHER SUBJECTS: Nil OTHER MAP SHEETS: ALL

11-0011 ALL 6940 14100

CANADIAN COMMITTEE FOR THE INTERNATIONAL BIOLOGICAL PROGRAMME n.d. Arctic ecological reserves. Summary document. Con-

servation of terrestrial ecosystems in the Yukon and Northwest Territories under the auspices of the Canadian Committee for the International Biological Programme. ca. 1973. MAIN SUBJECT: Land Status OTHER SUBJECTS: Tourism and Recreation Services OTHER MAP SHEETS: ALL

11-0012 ALL 6940 14100

CANADIAN COMMITTEE FOR THE INTERNATIONAL BIOLOGICAL PROGRAMME

n.d. Potential ecological reserves showing classification of sites examined by Panel 10. Canadian Committee for the International Biological Programme, Region 10. University of Alberta, Edmonton. MAIN SUBJECT: Land Status OTHER SUBJECTS: Nil OTHER MAP SHEETS: ALL

11-0013 ALL 6940 14100

CANADIAN COMMITTEE FOR THE INTERNATIONAL BIOLOGICAL PROGRAMME

1973 Descriptions of proposed IBP reserve sites. Canadian Committee for the International Biological Programme, Region 10. University of Alberta, Edmonton. 13 pp. MAIN SUBJECT: Land Status OTHER SUBJECTS: Nil OTHER MAP SHEETS: ALL

11-0014 ALL 6940 14100

CANADIAN COMMITTEE FOR THE INTERNATIONAL BIOLOGICAL PROGRAMME 1973 General boundaries of proposed IBP tundra panel ecological reserves. Canadian Committee for the International Biological Programme, Region 9. University of Alberta,

Edmonton. 13 pp. MAIN SUBJECT: Land Status

OTHER SUBJECTS: Nil

OTHER MAP SHEETS: ALL

11-0015 ALL 6940 14100

CANADIAN COMMITTEE FOR THE INTERNATIONAL BIOLOGICAL PROGRAMME 1975 Proposed ecological sites. Canadian Committee for the International Biological Programme. University of Alberta, Edmonton. MAIN SUBJECT: Land Status OTHER SUBJECTS: Nil OTHER MAP SHEETS: ALL

11-0016 ALL 6940 14100 FULLER, W.A., et al. 1973 Arctic ecological reserves. Canadian Committee for the International Biological Programme, Conservation of Terrestrial Ecosystems. 24 pp. MAIN SUBJECT: Land Status OTHER SUBJECTS: Nil OTHER MAP SHEETS: ALL 11-0017 ALL 6940 14100 LaROI, G.H., T.A. BABB (EDITORS) 1974 Canadian national directory of IBP areas 1968-1974. A contribution of the Canadian Committee for the International Biological Programme, Conservation of Terrestrial Biological Communities Subcommittee. University of Alberta, Edmonton. 39 pp. MAIN SUBJECT: Land Status OTHER SUBJECTS: Nil OTHER MAP SHEETS: ALL 11-0018 ALL 6940 14100 PETRIE, I. 1972 Territorial land use regulations. North 19(3):1-5. MAIN SUBJECT: Land Status OTHER SUBJECTS: Nil OTHER MAP SHEETS: ALL 11-0019 ALL 6940 14100 PRIVETT, G. 1974 Land status information. Prepared for K. Steele, Yukon Territory, Dept. of Local Government, Whitehorse. MAIN SUBJECT: Land Status OTHER SUBJECTS: Nil OTHER MAP SHEETS: ALL 11-0020 ALL 6940 14100 YANISIW, J. Brief on adverse land use regulations. Unpublished n.d. typescript, Whitehorse, Y.T. MAIN SUBJECT: Land Status OTHER SUBJECTS: 011 and Gas OTHER MAP SHEETS: ALL 11-0021 ALL 6940 14100 YUKON CONSERVATION SOCIETY n.d. A brief on land use regulations. Whitehorse, Y.T. MAIN SUBJECT: Land Status OTHER SUBJECTS: Nil OTHER MAP SHEETS: ALL

11-0022 ALL 6940 14100 YUKON TERRITORY, DEPT. OF LOCAL GOVERNMENT n.d. Land registry maps by group sheet. Whitehorse, Y.T. ca. 1974. MAIN SUBJECT: Land Status OTHER SUBJECTS: Nil OTHER MAP SHEETS: ALL 11-0023 105E 6438 13200 CANADA, DEPT. OF ENERGY, MINES AND RESOURCES 1974 Yukon Territory electoral district of Pelly River. Map, scale $1\frac{1}{4}$ in. = 10 mi. Surveys and Mapping Branch, Ottawa. MAIN SUBJECT: Land Status OTHER SUBJECTS: Nil OTHER MAP SHEETS: 105F 105G 105H 105I 105J 105K 105L 1050 106B 11-0024 106K 6937 14000 CANADA, DEPT. OF ENERGY, MINES AND RESOURCES 1974 Yukon Territory electoral district of Ogilvie. Map, scale 10/16 in. = 10 mi. Surveys and Mapping Branch, Ottawa. MAIN SUBJECT: Land Status OTHER SUBJECTS: Nil OTHER MAP SHEETS: 106L 116A 116B 116G 116H 116I 116J 116N 116P 117A 117B 117C 117D 11-0025 105L 6600 13232 CANADA, DEPT. OF ENERGY, MINES AND RESOURCES 1974 Yukon Territory electoral district of Mayo. Map. scale $1\frac{1}{4}$ in. = 10 mi. Surveys and Mapping Branch, Ottawa. MAIN SUBJECT: Land Status OTHER SUBJECTS: Nil OTHER MAP SHEETS: 105M 105N 106C 106D 106E 106F 115H 115I 1150 115P 116A 116H 11-0026 105B 6145 13100 CANADA, DEPT. OF ENERGY, MINES AND RESOURCES 1974 Yukon Territory electoral district of Hootalingua. Map, scale $1\frac{1}{4}$ in. = 10 mi. Surveys and Mapping Branch, Ottawa. MAIN SUBJECT: Land Status

- OTHER SUBJECTS: Nil
- OTHER MAP SHEETS: 105C 105D 105E 105F 105G

11-0027 105D 6145 13500 CANADA, DEPT. OF ENERGY, MINES AND RESOURCES 1974 Yukon Territory electoral district of Kluane. Map, scale $1\frac{1}{4}$ in. = 10 mi. Surveys and Mapping Branch, Ottawa. MAIN SUBJECT: Land Status OTHER SUBJECTS: Nil OTHER MAP SHEETS: 105E 115A 115B 115G 115H 115J 11-0028 095C 6207 12835 CANADA, DEPT. OF ENERGY, MINES AND RESOURCES 1974 Yukon Territory electoral district of Watson Lake. Map, scale $1\frac{1}{4}$ in. = 10 mi. Surveys and Mapping Branch, Ottawa. MAIN SUBJECT: Land Status OTHER SUBJECTS: Nil OTHER MAP SHEETS: 095D 095E 105A 105B 105G 105H 105I 11-0029 105D 6043 13456 CANADA, DEPT. OF ENERGY, MINES AND RESOURCES 1974 Yukon Territory electoral district of Whitehorse Riverdale. Map, scale $2\frac{1}{2}$ in. = 1 mi. Surveys and Mapping Branch, Ottawa. MAIN SUBJECT: Land Status OTHER SUBJECTS: Nil OTHER MAP SHEETS: Nil 11-0030 105D 6051 13512 CANADA, DEPT. OF ENERGY, MINES AND RESOURCES 1974 Yukon Territory electoral district of Whitehorse Porter Creek. Map, scale 2½ in. = 1 mi. Surveys and Mapping Branch, Ottawa. MAIN SUBJECT: Land Status OTHER SUBJECTS: Nil OTHER MAP SHEETS: Nil 11-0031 105D 6052 13507 CANADA, DEPT. OF ENERGY, MINES AND RESOURCES 1974 Yukon Territory electoral district of Whitehorse south centre. Map, scale 2½ in. = 1 mi. Surveys and Mapping Branch, Ottawa. MAIN SUBJECT: Land Status OTHER SUBJECTS: Nil OTHER MAP SHEETS: Nil

11-0032 105D 6045 13504 CANADA, DEPT. OF ENERGY, MINES AND RESOURCES 1974 Yukon Territory electoral district of Whitehorse north centre. Map, scale 5 in. = 1 mi. Surveys and Mapping Branch, Ottawa. MAIN SUBJECT: Land Status OTHER SUBJECTS: Nil OTHER MAP SHEETS: Nil 11-0033 ALL 6940 14100 CANADA, DEPT. OF ENERGY, MINES AND RESOURCES 1974 Yukon Territory electoral districs assented to June 27,

1974. Map, scale 10/16 in. = 10 mi. Surveys and Mapping Branch, Ottawa. MAIN SUBJECT: Land Status OTHER SUBJECTS: Nil

OTHER MAP SHEETS: ALL



YUKON LAND AND RESOURCE INVENTORY

•

BIBLIOGRAPHIC INDEX BOOK

SUBJECT CATEGORY 12 SETTLEMENT PATTERNS

GOVERNMENT OF THE YUKON TERRITORY

Canada Copyrights Reserved 1977

12-0001 ALL 6940 14100 ABBOT, A.P., J.P. KEHOE 1972 Mental health practice in the Yukon. Canada's Mental Health 20(1):4-9. MAIN SUBJECT: Settlement Patterns OTHER SUBJECTS: Nil OTHER MAP SHEETS: ALL 12-0002 105D 6010 13442 ANGLICAN DIOCESE OF THE YUKON 1973 The Carcross community education centre. Whitehorse, Yukon Territory. MAIN SUBJECT: Settlement Patterns OTHER SUBJECTS: Nil OTHER MAP SHEETS: Nil 12-0003 ALL 6940 14100 BUTLER, G.C. 1973 Delivery of health care in northern Canada. Canadian Journal of Opthamology 8(2):188-195. MAIN SUBJECT: Settlement Patterns OTHER SUBJECTS: Nil OTHER MAP SHEETS: ALL 12-0004 ALL 6940 14100 **B.C. BUSINESS JOURNAL** 1969 Yukon report. B.C. Business Journal 1(June):51-79. MAIN SUBJECT: Settlement Patterns OTHER SUBJECTS: Economic Minerals/Transportation OTHER MAP SHEETS: ALL 12-0005 ALL 6940 14100 BROWNLEE, W.T. 1972 The influence of certain factors on the occupational and educational aspirations and expectations of high school students in the Yukon. M.Ed. thesis, Univ. of Manitoba, Dept. of Educational Administration. 194 pp. MAIN SUBJECT: Settlement Patterns OTHER SUBJECTS: Nil OTHER MAP SHEETS: ALL 12-0006 105D 6043 13503 BOYLE, H. Whitehorse. Habitat 10(3-6):162-165. 1967 MAIN SUBJECT: Settlement Patterns OTHER SUBJECTS: Nil OTHER MAP SHEETS: Nil

```
12-0007 105K 6211 13322
ANVIL MINING CORPORATION
1967
     Townsite location and development study. Anvil town-
      site. 58 pp.
      MAIN SUBJECT: Settlement Patterns
      OTHER SUBJECTS: Nil
      OTHER MAP SHEETS: Nil
12-0008 105K 6211 13322
ANVIL MINING CORPORATION
     Anvil townsite: report no. 2. (Revised).
n.d.
      MAIN SUBJECT: Settlement Patterns
      OTHER SUBJECTS: Nil
      OTHER MAP SHEETS: Nil
12-0009 ALL 6940 14100
ARCTIC CIRCULAR
1966 The 1961 census in the north. Arctic Circular 16(4):
      47-60.
      MAIN SUBJECT: Settlement Patterns
      OTHER SUBJECTS: Nil
      OTHER MAP SHEETS: ALL
12-0010 095C 6000 12400
BRITISH COLUMBIA-YUKON-NORTHWEST TERRITORIES BOUNDARY COMMISSION
1966
     Report of the Commission appointed to delimit the
      boundary between the province of British Columbia and
      the Yukon and Northwest Territories. Queen's Printer,
      Ottawa. 114 pp.
      MAIN SUBJECT: Settlement Patterns
      OTHER SUBJECTS: Land Status
      OTHER MAP SHEETS: 095D 105A 105B 105C 105D 115A 115B
12-0011 105K 6211 13322
ASSOCIATED ENGINEERING SERVICES LTD.
1967
     Townsite development, Anvil Mining Corporation, Yukon
      Territory. Unpublished. 13 pp.
      MAIN SUBJECT: Settlement Patterns
      OTHER SUBJECTS: Nil
      OTHER MAP SHEETS: Nil
12-0012 105D 6043 13504
ASSOCIATED ENGINEERING SERVICES LTD.
1973
     City of Whitehorse, Yukon Territory, utilities and
      roadways engineering analysis and capital works budget,
      1974-1980. 55 pp. + Appendix.
      MAIN SUBJECT: Settlement Patterns
      OTHER SUBJECTS: Nil
      OTHER MAP SHEETS: Nil
```

12-0013 116B 6735 13950 BALDWIN, W.W., G.W. HEINKE 1973 Evaluation of municipal services at Dawson and Old Crow, Y.T. University of Toronto, Dept. of Civil Engineering. Prepared for Canada, Dept. of Indian Affairs and Northern Development, North Science Research Group. 216 pp. MAIN SUBJECT: Settlement Patterns OTHER SUBJECTS: Nil OTHER MAP SHEETS: 1160 12-0014 105D 6043 13503 BRANDON, L. 1973 Summary of the application for a municipal water use licence for the City of Whitehorse. Yukon Territory Water Board, Whitehorse. MAIN SUBJECT: Settlement Patterns OTHER SUBJECTS: Nil OTHER MAP SHEETS: Nil 12-0015 ALL 6940 14100 BILAWICH, W.A. 1974 Capital assistance program. Yukon Territorial Government, Whitehorse. MAIN SUBJECT: Settlement Patterns OTHER SUBJECTS: Nil OTHER MAP SHEETS: ALL 12-0016 ALL 6940 14100 CANADA, DEPARTMENT OF INDIAN AFFAIRS AND NORTHERN DEVELOPMENT Yukon today, a reference paper. Queen's Printer, 1968 Ottawa. 76 pp. MAIN SUBJECT: Settlement Patterns OTHER SUBJECTS: Transportation/Economic Minerals OTHER MAP SHEETS: ALL 12-0017 ALL 6940 14100 CANADA, DEPARTMENT OF INDIAN AFFAIRS AND NORTHERN DEVELOPMENT North of 60 prospectus. Canada, Dept. of Indian Affairs n.d. and Northern Development, Northern Economic Development Branch, Ottawa. MAIN SUBJECT: Settlement Patterns OTHER SUBJECTS: Economic Minerals/Oil and Gas OTHER MAP SHEETS: ALL

12-0018 ALL 6940 14100 CANADA, DEPARTMENT OF INDIAN AFFAIRS AND NORTHERN DEVELOPMENT 1972 Yukon Territory manpower survey, statistical tabulations. Canada, Dept. of Indian Affairs and Northern Development, Economic Staff Group, Ottawa. MAIN SUBJECT: Settlement Patterns OTHER SUBJECTS: Nil OTHER MAP SHEETS: ALL 12-0019 ALL 6940 14100 CANADA, DEPARTMENT OF NATIONAL HEALTH AND WELFARE 1967 Health services plan, Yukon Territory, 1967-1972. Ottawa. 37 pp. MAIN SUBJECT: Settlement Patterns OTHER SUBJECTS: Nil OTHER MAP SHEETS: ALL 12-0020 ALL 6940 14100 CANADA, DEPARTMENT OF NORTHERN AFFAIRS AND NATURAL RESOURCES 1964 Guide to northern non-renewable resources for trip by Vancouver Board of Trade to Yukon and Northwest Territories. Ottawa. 19 pp. MAIN SUBJECT: Settlement Patterns OTHER SUBJECTS: Nil OTHER MAP SHEETS: ALL 12-0021 106E 6940 14100 CANADA, NORTHERN ECONOMIC DEVELOPMENT BRANCH, MPS ASSOCIATES LTD. 1973 Impact of a pipeline on territorial transportation facilities, resource output and industrial development. Regional impact of a northern pipeline, Vol. 3. Canada, Dept. of Indian Affairs and Northern Development, Environmental-Social Committee, Northern Pipelines, Task Force on Northern Oil Development, Report No. 73-30. Ottawa. MAIN SUBJECT: Settlement Patterns OTHER SUBJECTS: Oil and Gas OTHER MAP SHEETS: 106F 106K 106L 116I 116J 1160 116P 117A 117B 117C 117D

12-0022 106E 6940 14100 CANADA, NORTHERN ECONOMIC DEVELOPMENT BRANCH, MPS ASSOCIATES LTD. 1973 Impact of pipelines on selected territorial communities. Regional impact of a northern gas pipeline, Vol. 4. Canada, Dept. of Indian Affairs and Northern Development, Environmental-Social Committee, Northern Pipelines, Task Force on Northern Oil Development, Report No. 73-31. MAIN SUBJECT: Settlement Patterns OTHER SUBJECTS: 0il and Gas OTHER MAP SHEETS: 106F 106K 106L 116I 116J 1160 116P 117A 117B 117C 117D 12-0023 106E 6940 14100 CANADA, NORTHERN ECONOMIC DEVELOPMENT BRANCH, MPS ASSOCIATES LTD. 1973 Impact of pipelines on traditional acitivites of huntertrappers in the territories. Regional impact of a northern gas pipeline, Vol. 5. Canada, Dept. of Indian Affairs and Northern Development, Environmental-Social Committee, Northern Pipelines, Task Force on Northern Oil Development, Report No. 73-32. Ottawa. MAIN SUBJECT: Settlement Patterns OTHER SUBJECTS: 0il and Gas OTHER MAP SHEETS: 106F 106K 106L 116I 116J 1160 116P 117A 117B 117C 117D 12-0024 106E 6940 14100 CANADA, NORTHERN ECONOMIC DEVELOPMENT BRANCH, MPS ASSOCIATES LTD. 1974 Impact of pipelines on territorial population, labour force, employment and income (wages). Regional impact of a northern gas pipeline, Vol. 6. Canada, Dept. of Indian Affairs and Northern Development, Environmental-Social Committee, Northern Pipelines, Task Force on Northern Oil Development, Report No. 73-33. Ottawa. MAIN SUBJECT: Settlement Patterns OTHER SUBJECTS: 011 and Gas OTHER MAP SHEETS: 106F 106K 106L 116I 116J 1160 116P 117A 117B 117C 117D 12-0025 106E 6940 14100 CANADA, NORTHERN ECONOMIC DEVELOPMENT BRANCH 1974 Mackenzie Valley and northern Yukon pipelines, socioeconomic and environmental aspects. Canada, Dept. of Indian Affairs and Northern Development, Environmental-Social Committee, Northern Pipelines, Task Force on Northern Oil Development, Report No. 74-17. Ottawa. MAIN SUBJECT: Settlement Patterns OTHER SUBJECTS: Meteorology/Hydrology/Bedrock Geology/ Quaternary Geoscience/Tourism and Recreation Services/Archaeological Resources/ Transportation/Industrial Surficial Deposits/Oil and Gas/Vegetation/Agriculture/Fisheries Resources/Ungulates/ Furbearers and Large Carnivores OTHER MAP SHEETS: 106F 106K 106L 116I 116J 1160 116P 117A 117B 117C 117D

12-0026 ALL 6940 14100 STATISTICS CANADA 1971 Manufacturing industries of Canada. British Columbia, Yukon Territory and Northwest Territories. 1971 Census. 36 pp. MAIN SUBJECT: Settlement Patterns OTHER SUBJECTS: Nil OTHER MAP SHEETS: ALL 12-0027 ALL 6940 14100 CANADA, PARLIAMENT 1953 The Yukon Act: an act to provide for the government of the Yukon Territory, assented to 14th May, 1953. 19 pp. MAIN SUBJECT: Settlement Patterns OTHER SUBJECTS: Nil OTHER MAP SHEETS: ALL 12-0028 ALL 6940 14100 CANADA, WATER POLLUTION CONTROL DIRECTORATE 1974 Interim guidelines for wastewater disposal in northern Canadian communities. Canada, Dept. of the Environment, Water Pollution Control Directorate. 10 pp. MAIN SUBJECT: Settlement Patterns OTHER SUBJECTS: Nil OTHER MAP SHEETS: ALL 12-0029 106E 6940 14100 CANADIAN ARCTIC GAS PIPELINE LTD. Regional socio-economic impact statement, section 14c. n.d. Canadian Arctic Gas Pipeline Ltd. ca. 1972. MAIN SUBJECT: Settlement Patterns OTHER SUBJECTS: Archaeological Resources OTHER MAP SHEETS: 106F 106K 106L 116I 116J 1160 116P 117A 117B 117C 117D 12-0030 106E 6940 14100 CANADIAN ARCTIC GAS PIPELINE LTD. 1974 Northerner training program, section 14f. Canadian Arctic Gas Pipeline Ltd. MAIN SUBJECT: Settlement Patterns OTHER SUBJECTS: Nil OTHER MAP SHEETS: 106F 106K 106L 116I 116J 1160 116P 117A 117B 117C 117D 12-0031 105A 6734 13950 CANADIAN ARMED FORCES, NORTHERN REGION DETACHMENT 1971 Community survey, Yukon Territory. Revised Edition. Whitehorse. 14 pp. MAIN SUBJECT: Settlement Patterns OTHER SUBJECTS: Nil OTHER MAP SHEETS: 105B 105C 105D 105E 105F 105K 105M 115A 115G 115H 115I 115J 115P 116B 1160

12-0032 105D 6010 13442

CARCROSS COMMUNITY EDUCATION CENTRE

1974 The Carcross Community Education Centre. Willow Printers, Whitehorse. MAIN SUBJECT: Settlement Patterns OTHER SUBJECTS: Nil OTHER SUBJECTS: Nil

12-0033 ALL 6940 14100

CARR, D.W. AND ASSOCIATES LTD.

1968 Final report: The Yukon economy: its potential for growth and continuity, Vol. 1. Prepared for the Dept. of Indian Affairs and Northern Development and the Government of the Yukon Territory, Ottawa. MAIN SUBJECT: Settlement Patterns OTHER SUBJECTS: Nil OTHER MAP SHEETS: ALL

12-0034 ALL 6940 14100

CARR, D.W. AND ASSOCIATES LTD.

1968 Analysis of statistics and statistical needs of the Yukon Territory. The Yukon economy: its potential for growth and continuity, Vol. 2. Prepared for the Dept. of Indian Affairs and Northern Development and the Government of the Yukon Territory, Ottawa. 173 pp. MAIN SUBJECT: Settlement Patterns OTHER SUBJECTS: Nil OTHER MAP SHEETS: ALL

12-0035 ALL 6940 14100

CARR, D.W. AND ASSOCIATES LTD.

1968 A model simulation of the Yukon economy. The Yukon economy: its potential for growth and continuity, Vol. 3. Prepared for the Dept. of Indian Affairs and Northern Development and the Government of the Yukon Territory, Ottawa. 77 pp. MAIN SUBJECT: Settlement Patterns OTHER SUBJECTS: Nil OTHER MAP SHEETS: ALL

12-0036 ALL 6940 14100

CARR, D.W. AND ASSOCIATES LTD.

1968 Reference studies on social services and resource industries. The Yukon economy: its potential for growth and continuity, Vol. 4. Prepared for the Dept. of Indian Affairs and Northern Development and the Government of the Yukon Territory, Ottawa. 202 pp. MAIN SUBJECT: Settlement Patterns OTHER SUBJECTS: Nil OTHER MAP SHEETS: ALL

12-0037 ALL 6940 14100 CARR, D.W. AND ASSOCIATES LTD. 1968 The Yukon economy: its potential for growth and continuity. A report prepared for Canada, Dept. of Indian Affairs and Northern Development and the Yukon Territorial Government. Ottawa. 8 volumes. MAIN SUBJECT: Settlement Patterns OTHER SUBJECTS: Meteorology/Bedrock Geology/Quaternary Geoscience/Tourism and Recreation Services/Transportation/Economic Minerals/ Industrial Surficial Deposits/Oil and Gas/Hydroelectric/Forestry/Agriculture/ Fisheries Resources/Furbearers and Large Carnivores OTHER MAP SHEETS: ALL

12-0038 ALL 6940 14100

- CARR, D.W. AND ASSOCIATES LTD.
- 1968 The physical environment of the Yukon and its economic effects. Science and the North. Proceedings of the 19th Alaskan Science Conference, Whitehorse, August 1968. Alaska Division of the American Society for the Advancement of Science, pp. 18. (Abstract only). MAIN SUBJECT: Settlement Patterns OTHER SUBJECTS: Nil OTHER MAP SHEETS: Nil

12-0039 ALL 6940 14100

- CARR, D.W. AND ASSOCIATES LTD.
- 1971 Updated statistics, Carr report. Unpublished. MAIN SUBJECT: Settlement Patterns OTHER SUBJECTS: Tourism and Recreation Services/ Transportation OTHER MAP SHEETS: ALL

12-0040 115A 6046 13735

CENTRAL INTERIOR PLANNING CONSULTANTS

1974 Community plan, Haines Junction, Yukon Territory. MAIN SUBJECT: Settlement Patterns OTHER SUBJECTS: Land Status OTHER MAP SHEETS: Nil

12-0041 115A 6045 13730 CENTRAL MORTGAGE AND HOUSING CORPORATION 1963 Haines Junction. A report prepared for Canada, Dept. of Northern Affairs and Natural Resources, Ottawa. 13 pp. MAIN SUBJECT: Settlement Patterns OTHER SUBJECTS: Nil OTHER MAP SHEETS: Nil 12-0042 105A 6007 12848 CENTRAL MORTGAGE AND HOUSING CORPORATION 1963 Watson Lake. A report prepared for Canada, Dept. of Northern Affairs and Natural Resources, Ottawa. 12 pp. MAIN SUBJECT: Settlement Patterns OTHER SUBJECTS: Nil OTHER MAP SHEETS: Nil 12-0043 105D 6043 13503 CENTRAL MORTGAGE AND HOUSING CORPORATION 1963 Whitehorse. A report prepared for the City of Whitehorse, the Government of the Yukon Territory and Canada, Dept. of Northern Affairs and Natural Resources, Ottawa. 76 pp. MAIN SUBJECT: Settlement Patterns OTHER SUBJECTS: Nil OTHER MAP SHEETS: Nil 12-0044 105D 6043 13504 CENTRE FOR SETTLEMENT STUDIES 1971 Preliminary summary of the 1971 Whitehorse interview study. University of Manitoba, Centre for Settlement Studies, Winnipeg. 14 pp. MAIN SUBJECT: Settlement Patterns OTHER SUBJECTS: Nil OTHER MAP SHEETS: Nil 12-0045 105D 6043 13503 CITY OF WHITEHORSE n.d. Whitehorse data book. Unpublished. Whitehorse, Y.T. MAIN SUBJECT: Settlement Patterns OTHER SUBJECTS: Nil OTHER MAP SHEETS: Nil 12-0046 117A 6940 14100 CURRIE, R.D. 1964 The Yukon Territory littoral, an economic development program. Canada, Dept. of Northern Affairs and Natural Resources. 32 pp. MAIN SUBJECT: Settlement Patterns OTHER SUBJECTS: Nil OTHER MAP SHEETS: 117C 117D 12-0047 ALL 6940 14100 DEANS, B., G.W. HEINKE 1972 Household and community waste disposal systems for northern communities. Univ. of Toronto, Dept. of Civil Engineering. Prepared for Dept. of Indian Affairs and Northern Development. 71 pp. MAIN SUBJECT: Settlement Patterns OTHER SUBJECTS: Nil OTHER MAP SHEETS: ALL

12-0048 105D 6043 13503 CUNNINGHAM, A.M. 1971 Relocation, Whitehorse Indian Village. Canada, Dept. of Indian Affairs and Northern Development. Aug. 1971. MAIN SUBJECT: Settlement Patterns OTHER SUBJECTS: Native Peoples OTHER MAP SHEETS: Nil 12-0049 105D 6500 13400 DUERDEN, F. 1971 The evolution and nature of the contemporary settlement pattern in a selected area of the Yukon Territory. University of Manitoba, Centre for Settlement Studies, Series 2, Report 3. 245 pp. MAIN SUBJECT: Settlement Patterns OTHER SUBJECTS: Nil OTHER MAP SHEETS: 105E 105L 105M 115A 115B 115G 115H 115I 115J 1150 115P 116B 12-0050 105D 6043 13504 EDRIDGE, P. 1972 Whitehorse, Y.T. A plan for the escarpment. Prepared for Canada, Dept. of Indian Affairs and Northern Development, Physical Planning Division, Technical Services Branch. 6 pp. + Appendix. MAIN SUBJECT: Settlement Patterns OTHER SUBJECTS: Nil OTHER MAP SHEETS: Nil 12-0051 105D 6043 13503 RELOCATION STEERING COMMITTEE Proposed relocation, Whitehorse Indian Village. Dept. 1971 of Indian Affairs and Northern Development, August. MAIN SUBJECT: Settlement Patterns OTHER SUBJECTS: Native Peoples OTHER MAP SHEETS: Nil 12-0052 105D 6043 13503 EPEC CONSULTING LTD. 1972 Whitehorse Indian Village relocation study. Part I, progress report. Prepared for Canada, Dept. of Indian Affairs and Northern Development. 49 pp. MAIN SUBJECT: Settlement Patterns OTHER SUBJECTS: Native Peoples OTHER MAP SHEETS: Nil

12-0053 105D 6043 13503 EPEC CONSULTING LTD. 1973 Whitehorse Indian village relocation study. Prepared for Canada, Dept. of Indian Affairs and Northern Development. 112 pp. MAIN SUBJECT: Settlement Patterns OTHER SUBJECTS: Native Peoples OTHER MAP SHEETS: Nil 12-0054 105D 6043 13503 FRIEDMAN, R. 1973 The growth of a metropolis: Whitehorse, Yukon. Unpublished paper submitted for Political Science 322, University of Alberta. MAIN SUBJECT: Settlement Patterns OTHER SUBJECTS: Nil OTHER MAP SHEETS: Nil 12-0055 106E 6940 14100 GEMINI NORTH LTD. 1974 Social and economic impact of proposed arctic gas pipeline in northern Canada, Book 1, Vol. 1-2. Prepared for Canadian Arctic Gas Pipeline Limited. MAIN SUBJECT: Settlement Patterns OTHER SUBJECTS: Nil OTHER MAP SHEETS: 106F 106K 106L 116I 116J 1160 116P 117A 117B 117C 117D 12-0056 106E 6734 13950 GEMINI NORTH LTD. 1974 Social and economic impact of proposed arctic gas pipeline in northern Canada, Book 2, Vol. 2-4. Prepared for Canadian Arctic Gas Pipeline Limited. MAIN SUBJECT: Settlement Patterns OTHER SUBJECTS: Transportation/Economic Minerals/ Industrial Surficial Deposits/Forestry/ Agriculture/Fisheries Resources/Ungulates/Furbearers and Large Carnivores OTHER MAP SHEETS: 106F 106K 106L 116I 116J 1160 116P 117A 117B 117C 117D 12-0057 106E 6940 14100 GEMINI NORTH LTD. 1974 Social and economic impact of proposed arctic gas pipeline in northern Canada, Book 3, Vol. 5-6. Prepared for Canadian Arctic Gas Pipeline Limited. MAIN SUBJECT: Settlement Patterns OTHER SUBJECTS: Nil OTHER MAP SHEETS: 106F 106K 106L 116I 116J 1160 116P 117A 117B 117C 117D

12-0058 106E 6940 14100 GEMINI NORTH LTD. 1974 Social and economic impact of proposed arctic gas pipeline in northern Canada, Book 4, Vol. 7. Prepared for Canadian Arctic Gas Pipeline Limited. MAIN SUBJECT: Settlement Patterns OTHER SUBJECTS: Nil OTHER MAP SHEETS: 106F 106K 106L 116I 116J 1160 116P 117A 117B 117C 117D 12-0059 ALL 6940 14100 GLOVER, M. (EDITOR) 1974 Building in northern communities - a report on a conference workshop held in Inuvik, N.W.T., February 10-15, 1974. Arctic Institute of North America, Technical paper. 162 pp. MAIN SUBJECT: Settlement Patterns OTHER SUBJECTS: Nil OTHER MAP SHEETS: ALL 12-0060 ALL 6940 14100 HUBBS, G.L. 1962 Water supply and waste disposal in northern Canada and Alaska. World Health Organization Conference on Medicine. 19 pp. MAIN SUBJECT: Settlement Patterns OTHER SUBJECTS: Nil OTHER MAP SHEETS: ALL 12-0061 105D 6043 13503 ERIC HARDY CONSULTING LTD. 1972 Financial and related consequences for the City of Whitehorse, of city enlargement and the new municipal aid ordinance. Toronto. 70 pp. MAIN SUBJECT: Settlement Patterns OTHER SUBJECTS: Nil OTHER MAP SHEETS: Nil 12-0062 ALL 6940 14100 ROYAL CANADIAN MOUNTED POLICE 1961 Royal Canadian Mounted Police in Canada's north. Ottawa, "G" Division. 118 pp. MAIN SUBJECT: Settlement Patterns OTHER SUBJECTS: Historic Resources OTHER MAP SHEETS: ALL 12-0063 105D 6043 13503 IMPERIAL OIL REVIEW 1948 Whitehorse - a town with a future. Imperial Oil Review, April-May, pp. 8-15. MAIN SUBJECT: Settlement Patterns OTHER SUBJECTS: Nil OTHER MAP SHEETS: Nil

12-0064 105D 6043 13503 INNES-TAYLOR, A. 1968 The time is now, a report on old Whitehorse dump site. Unpublished typescript. 2 pp. MAIN SUBJECT: Settlement Patterns OTHER SUBJECTS: Nil OTHER MAP SHEETS: Nil 12-0065 ALL 6940 14100 INNES-TAYLOR, A. n.d. Chronology of northern settlements - Yukon settlements, 1965-1970. 4 pp. of Tables. Prepared for National Atlas of Canada. Published by Canada, Dept. of Energy, Mines and Resources. MAIN SUBJECT: Settlement Patterns OTHER SUBJECTS: Historic Resources OTHER MAP SHEETS: ALL 12-0066 105D 6043 13503 KOROSCIL. P.M. 1972 The changing landscape of Whitehorse, Yukon Territory: a historical perspective. Pages 183-211 In Minghi, J.V. (Ed.). People of the living land. B.C. Geographical Series, No. 15. MAIN SUBJECT: Settlement Patterns OTHER SUBJECTS: Nil OTHER MAP SHEETS: Nil 12-0067 ALL 6940 14100 KUO, C.Y., D.C.E. MATHURIN 1975 Incomes of northerners in the Yukon Territory and the Northwest Territories, 1970. Prepared for Canada, Dept. of Indian Affairs and Northern Development, Northern Policy and Program Planning Branch. 62 pp. MAIN SUBJECT: Settlement Patterns OTHER SUBJECTS: Nil OTHER MAP SHEETS: ALL 12-0068 105K 6428 14044 LAATSCH, W.G. 1972 Yukon mining settlement, an examination of three communities. Unpublished. Ph.D. thesis in Geography, University of Alberta, Edmonton. MAIN SUBJECT: Settlement Patterns OTHER SUBJECTS: Nil OTHER MAP SHEETS: 105M 116B

```
12-0069 105D 6043 13503
LEGGET, R.F., G.H. JOHNSTON
1959 The Whitehorse escarpment. Canada, National Research
      Council, Division of Building Research, Report No.
      136. 68 pp.
      MAIN SUBJECT: Settlement Patterns
      OTHER SUBJECTS: Nil
      OTHER MAP SHEETS: Nil
12-0070 116B 6404 13925
LOTZ, J.R.
1965 The Dawson area, a regional monograph. Canada, North-
      ern Co-ordination and Research Centre, Yukon Research
      Project Series No. 2. 209 pp.
      MAIN SUBJECT: Settlement Patterns
      OTHER SUBJECTS: Nil
      OTHER MAP SHEETS: Nil
12-0071 ALL 6940 14100
MacDONALD, R.C.
1968 Risk analysis and engineering report for the Govern-
      ment of the Yukon Territory. Unpublished. 2 Vols.
      MAIN SUBJECT: Settlement Patterns
      OTHER SUBJECTS: Nil
      OTHER MAP SHEETS: ALL
12-0072 105D 6043 13503
MacBRIDE, W.D.
1948 Whitehorse, Y.T. Caribou and Northwest Digest, fall
      issue, pp. 63-66.
      MAIN SUBJECT: Settlement Patterns
      OTHER SUBJECTS: Nil
      OTHER MAP SHEETS: Nil
12-0073 105D 6043 13503
MacBRIDE, W.D.
1956 Whitehorse. The Northwest Digest, Sept.-Oct., pp. 9,
      30-35.
      MAIN SUBJECT: Settlement Patterns
      OTHER SUBJECTS: Nil
      OTHER MAP SHEETS: Nil
12-0074 ALL 6940 14100
MORRISON, D. (COMPILER)
1975 Statistical review, 1970-1974. Prepared for Yukon
      Territorial Government.
     MAIN SUBJECT: Settlement Patterns
      OTHER SUBJECTS: Nil
     OTHER MAP SHEETS: ALL
```

12-0075 ALL 6940 14100 CANADA, DEPT. OF INDIAN AFFAIRS AND NORTHERN DEVELOPMENT 1976 1975-1976 government activities in the North. 1975-76 report and 1976-77 plans. Advisory Committee on Northern Development, Ottawa. MAIN SUBJECT: Settlement Patterns OTHER SUBJECTS: Nil OTHER MAP SHEETS: ALL 12-0076 116B 6404 13925 REED, I.M. 1943 How Dawson keeps its water mains from freezing. Pacific Builder and Engineer, Aug., pp. 54. MAIN SUBJECT: Settlement Patterns OTHER SUBJECTS: Nil OTHER MAP SHEETS: Nil 12-0077 105D 6043 13504 **PEOPLE'S LAND COMMITTEE** 1975 Working report of the first Whitehorse workshop, July 13, 1975. 21 pp. MAIN SUBJECT: Settlement Patterns OTHER SUBJECTS: Nil OTHER MAP SHEETS: Nil 12-0078 ALL 6940 14100 PIPELINE APPLICATION ASSESSMENT GROUP 1974 Mackenzie Valley pipeline assessment - environmental and socio-economic effects of the proposed Canadian Arctic Gas pipeline on the Northwest Territories and Yukon. Issued under the authority of the Minister, Canada, Dept. of Indian Affairs and Northern Development, Ottawa. MAIN SUBJECT: Settlement Patterns OTHER SUBJECTS: Hydrology/Bedrock Geology/Tourism and Recreation Services/Archaeological Resources/Transportation/Industrial Surficial Deposits/Oil and Gas/Agriculture/Fisheries Resources/Ungulates/ Furbearers and Large Carnivores/Birds OTHER MAP SHEETS: ALL 12-0079 106E 6940 14100 REEVE, A.J. 1972 Some sociological implications of pipeline construction. National Research Council of Canada, Technical Memorandum 104, pp. 57-64. MAIN SUBJECT: Settlement Patterns OTHER SUBJECTS: Oil and Gas OTHER MAP SHEETS: 106F 106K 106L 116I 116J 1160 116P 117A 117B 117C 117D

12-0080 105D 6043 13504 REID, CROWTHER AND PARTNERS LTD. 1970 General development plan, Whitehorse metropolitan area. Whitehorse. 53 pp. MAIN SUBJECT: Settlement Patterns OTHER SUBJECTS: Nil OTHER MAP SHEETS: Nil 12-0081 105C 6249 13634 SHARP, R. 1973 Yukon community government. M.A. Thesis, University of British Columbia, School of Community and Regional Planning, Vancouver. 276 pp. MAIN SUBJECT: Settlement Patterns OTHER SUBJECTS: Nil OTHER MAP SHEETS: 105D 105F 115A 115I 12-0082 1160 6734 13950 STAGER, J.K. 1974 Old Crow, Y.T. and the proposed northern gas pipeline. Canada, Dept. of Indian Affairs and Northern Development, Northern Economic Development Branch, Environmental-Social Committee, Northern Pipelines, Task Force on Northern Oil Development, Report No. 74-21. Ottawa. MAIN SUBJECT: Settlement Patterns OTHER SUBJECTS: Oil and Gas OTHER MAP SHEETS: Nil 12-0083 VOID 12-0084 105A 6735 13950 STANLEY ASSOCIATES ENGINEERING LTD. 1974 Final report on community services improvement program, Yukon Territory. Prepared for Yukon Territory, Dept. of Local Government, Whitehorse. 214 pp. MAIN SUBJECT: Settlement Patterns OTHER SUBJECTS: Nil OTHER MAP SHEETS: 105B 105C 105D 105F 105K 105M 115A 115G 115I 115J 115P 116B 1160

12-0085 105M 6400 13460 YUKON TERRITORIAL GOVERNMENT Report on the planning survey for the Mayo-Elsa, 1967 Keno area. 36 pp. MAIN SUBJECT: Settlement Patterns OTHER SUBJECTS: Nil OTHER MAP SHEETS: Nil 12-0086 115A 6102 13823 SYNERGY WEST LTD. 1974 Kluane region study. Prepared for Yukon Territory, Dept. of Local Government; Canada, Dept. of Indian Affairs and Northern Development, National and Historic Parks Branch and Indian and Eskimo Affairs Program; and, British Columbia, Lands Branch. Whitehorse. 102 pp. MAIN SUBJECT: Settlement Patterns OTHER SUBJECTS: Tourism and Recreation Services/Archaeological Resources/Historic Resources OTHER MAP SHEETS: 115B 115G 115H 115J 12-0087 105M 6336 13554 SYNERGY WEST LTD. 1974 A community development plan for Mayo. Prepared for Yukon Territory, Dept. of Local Government, and the community of Mayo. MAIN SUBJECT: Settlement Patterns OTHER SUBJECTS: Nil OTHER MAP SHEETS: Nil 12-0088 105A 6007 12849 SYNERGY WEST LTD. 1974 A community development plan for Watson Lake, Y.T. Prepared for Yukon Territory, Dept. of Local Government, and the Community of Watson Lake. Whitehorse. 69 pp. MAIN SUBJECT: Settlement Patterns OTHER SUBJECTS: Nil OTHER MAP SHEETS: Nil 12-0089 105F 6159 13226 SYNERGY WEST LTD. 1975 A community development plan for Ross River, Y.T. Prepared for Yukon Territory, Dept. of Local Government, and the community of Ross River. Whitehorse. 62 pp. MAIN SUBJECT: Settlement Patterns OTHER SUBJECTS: Nil OTHER MAP SHEETS: Nil

12-0090 116B 6404 13925 SYNERGY WEST LTD. 1975 A report on Dawson City services. Prepared for Yukon Territory, Dept. of Local Government, and the City of Dawson. 47 pp. MAIN SUBJECTS: Settlement Patterns OTHER SUBJECTS: Nil OTHER MAP SHEETS: Nil 12-0091 ALL 6940 14100 SYNERGY WEST LTD. 1975 A study of demand for wilderness living in the Yukon Territory. Prepared for Canada, Dept. of Indian Affairs and Northern Development, Water, Forests and Environment Branch, Whitehorse, Y.T. 25 pp. MAIN SUBJECT: Settlement Patterns OTHER SUBJECTS: Land Status OTHER MAP SHEETS: ALL 12-0092 106E 6940 14100 THIBAULT, E. 1975 Regional socio-economic overview study, Yukon Territory. Prepared for Yukon Territory, Pipeline Committee; and Canada, Dept. of Indian Affairs and Northern Development, Northern Economic Development Branch. Environmental-Social Committee, Northern Pipelines, Task Force on Northern Oil Development, Report No. 74-46. Ottawa. MAIN SUBJECT: Settlement Patterns OTHER SUBJECTS: Archaeological Resources OTHER MAP SHEETS: 106F 106K 106L 116I 116J 1160 116P 117A 117B 117C 117D 12-0093 105D 6043 13503 THOMPSON, J.I. 1963 An integrated survey of Whitehorse. Canada, Dept. of Mines and Technical Surveys, Surveys and Mapping Branch. 5 pp. MAIN SUBJECT: Settlement Patterns OTHER SUBJECTS: Nil OTHER MAP SHEETS: Nil 12-0094 ALL 6940 14100 TOUCHE, ROSS, BAILY AND SMART 1968 Yukon taxation study. Canada, Dept. of Indian Affairs and Northern Development. 109 pp. MAIN SUBJECT: Settlement Patterns OTHER SUBJECT: Nil OTHER MAP SHEETS: ALL

12-0095 105D 6043 13503 UNDERWOOD, MCLELLAN AND ASSOCIATES LTD. 1971 Government of the Yukon Territory report on residential heating oil equalization plan. Vancouver. MAIN SUBJECT: Settlement Patterns OTHER SUBJECTS: Nil OTHER MAP SHEETS: Nil 12-0096 105D 6012 13441 UNDERWOOD, MCLELLAN AND ASSOCIATES LTD. 1974 General development plan, Carcross, Yukon Territory. Edmonton. 44 pp. MAIN SUBJECT: Settlement Patterns OTHER SUBJECTS: Nil OTHER MAP SHEETS: Nil 12-0097 105C 6010 13245 UNDERWOOD, MCLELLAN AND ASSOCIATES LTD. 1974 General development plan, Teslin, Yukon Territory. Edmonton. 41 pp. MAIN SUBJECT: Settlement Patterns OTHER SUBJECTS: Nil OTHER MAP SHEETS: Nil 12-0098 1151 6206 13618 UNDERWOOD, MCLELLAN AND ASSOCIATES LTD. 1974 General development plan, Carmacks, Yukon Territory. Edmonton. 48 pp. MAIN SUBJECT: Settlement Patterns OTHER SUBJECTS: Nil OTHER MAP SHEETS: Nil 12-0099 1160 6735 13950 VAN GINKEL ASSOCIATES LTD. 1974 Communities of the Mackenzie. Prepared for Canadian Arctic Gas Study Limited; and Gulf Oil Canada Limited, Imperial Oil Limited, and Shell Canada Limited. MAIN SUBJECT: Settlement Patterns OTHER SUBJECTS: Nil OTHER MAP SHEETS: Nil 12-0100 VOID 12-0101 105D 6043 13504 WHITEHORSE CITY COUNCIL 1974 Inventory of current cultural activities. Whitehorse Committee, Whitehorse. 38 pp. MAIN SUBJECT: Settlement Patterns OTHER SUBJECTS: Nil OTHER MAP SHEETS: Nil

```
12-0102 105D 6043 13504
WYBREW, B., F.W. HENNE
1973 Joint brief of the city councils of Whitehorse and
      Yellowknife submitted to Hon. J. Chretien, Minister
      of Dept. of Indian Affairs and Northern Development,
      Ottawa. 14 pp.
      MAIN SUBJECT: Settlement Patterns
      OTHER SUBJECTS: Nil
      OTHER MAP SHEETS: Nil
12-0103 116B 6428 14044
WINDISH, J.P., et al.
1975 Airborne concentrations of asbestos fibres in the
      mine, mill and townsite of Cassiar Asbestos Corporation
      Limited at Clinton Creek, Y.T. Canada, Dept. of Health
      and Welfare. 10 pp. + Appendix.
      MAIN SUBJECT: Settlement Patterns
      OTHER SUBJECTS: Nil
      OTHER MAP SHEETS: Nil
12-0104
VOID
12-0105 105D 6425 14037
WONDERS, W.C.
1972 Field guide, Canadian Northwest 22nd International Geo-
      graphical Congress, Canada. University of Alberta,
      Dept. of Geography, Edmonton. 59 pp.
      MAIN SUBJECT: Settlement Patterns
      OTHER SUBJECTS: Nil
      OTHER MAP SHEETS: 105K 105M 116B 1160
12-0106 ALL 6940 14100
YUKON CHAMBER OF MINES
1972 Directory of supplies, services and information use-
      ful to exploration, development and mining companies
      working in the Yukon Territory. Whitehorse.
      MAIN SUBJECT: Settlement Patterns
      OTHER SUBJECTS: Nil
      OTHER MAP SHEETS: ALL
12-0107 ALL 6940 14100
ULRICH, V.G.
1964 B.C. and Yukon domestic water system and sewage for
      all Indian villages. Dept. of Indian Affairs and
      Northern Development.
      MAIN SUBJECT: Settlement Patterns
      OTHER SUBJECTS: Native Peoples
      OTHER MAP SHEETS: ALL
```

12-0108 105A 6404 13926 YUKON HOUSING CORPORATION 1974 Housing projects. Yukon Housing Corporation. 8 pp. MAIN SUBJECT: Settlement Patterns OTHER SUBJECTS: Nil OTHER MAP SHEETS: 105C 105D 105F 105K 105M 115A 115I 116B 12-0109 105D 6043 13503 YUKON RESOURCES COUNCIL 1973 A brief concerning the City of Whitehorse's water licence application under the provisions of the Northern Inland Waters Act. MAIN SUBJECT: Settlement Patterns OTHER SUBJECTS: Hydroelectric OTHER MAP SHEETS: Nil 12-0110 105D 6043 13503 YUKON SOCIAL SERVICE SOCIETY Directory of community services, Whitehorse, Yukon. 1972 Whitehorse. 49 pp. MAIN SUBJECT: Settlement Patterns OTHER SUBJECTS: Nil OTHER MAP SHEETS: Nil 12-0111 105F 6159 13227 YUKON TERRITORIAL GOVERNMENT 1972 Ross River - community information, and housing survey. Whitehorse. MAIN SUBJECT: Settlement Patterns OTHER SUBJECTS: Nil OTHER MAP SHEETS: Nil 12-0112 115I 6249 13634 YUKON TERRITORIAL GOVERNMENT 1972 Pelly Crossing - community information, and housing survey. MAIN SUBJECT: Settlement Patterns OTHER SUBJECTS: Nil OTHER MAP SHEETS: Nil 12-0113 105M 6337 13552 YUKON TERRITORIAL GOVERNMENT 1972 Mayo - community information, and housing survey. MAIN SUBJECT: Settlement Patterns OTHER SUBJECTS: Nil

OTHER MAP SHEETS: Nil

```
12-0114 105K 6214 13321
YUKON TERRITORIAL GOVERNMENT
1972 Faro - community information, and housing survey.
     MAIN SUBJECT: Settlement Patterns
     OTHER SUBJECTS: Nil
     OTHER MAP SHEETS: Nil
12-0115 115A 6046 13735
YUKON TERRITORIAL GOVERNMENT
1972 Haines Junction - community information, and housing
      survey.
     MAIN SUBJECT: Settlement Patterns
     OTHER SUBJECTS: Nil
     OTHER MAP SHEETS: Nil
12-0116 115G 6115 13847
YUKON TERRITORIAL GOVERNMENT
1972 Destruction Bay - community information, and housing
      survey.
     MAIN SUBJECT: Settlement Patterns
      OTHER SUBJECTS: Nil
     OTHER MAP SHEETS: Nil
12-0117 1156 6122 13903
YUKON TERRITORIAL GOVERNMENT
1972 Burwash Landing - community information, and housing
      survey.
     MAIN SUBJECT: Settlement Patterns
      OTHER SUBJECTS: Nil
      OTHER MAP SHEETS: Nil
12-0118 105A 6007 12849
YUKON TERRITORIAL GOVERNMENT
1972 Watson Lake - community information, and housing
      survey.
      MAIN SUBJECT: Settlement Patterns
      OTHER SUBJECTS: Nil
      OTHER MAP SHEETS: Nil
12-0119 1151 6206 13618
YUKON TERRITORIAL GOVERNMENT
1972 Carmacks - community information, and housing survey.
      MAIN SUBJECT: Settlement Patterns
      OTHER SUBJECTS: Nil
      OTHER MAP SHEETS: Nil
```

12-0120 116B 6404 13926 YUKON TERRITORIAL GOVERNMENT 1972 Dawson City - community information, and housing survey. MAIN SUBJECT: Settlement Patterns OTHER SUBJECTS: Nil OTHER MAP SHEETS: Nil 12-0121 105A 6003 12854 YUKON TERRITORIAL GOVERNMENT 1972 Upper Liard - community information, and housing survey. MAIN SUBJECT: Settlement Patterns OTHER SUBJECTS: Nil OTHER MAP SHEETS: Nil 12-0122 105D 6012 13441 YUKON TERRITORIAL GOVERNMENT 1972 Carcross - community information, and housing survey. MAIN SUBJECT: Settlement Patterns OTHER SUBJECTS: Nil OTHER MAP SHEETS: Nil 12-0123 115P 6323 13040 YUKON TERRITORIAL GOVERNMENT 1972 Stewart Crossing - community information, and housing survey. MAIN SUBJECT: Settlement Patterns OTHER SUBJECTS: Nil OTHER MAP SHEETS: Nil 12-0124 115J 6223 14053 YUKON TERRITORIAL GOVERNMENT 1972 Beaver Creek - community information, and housing survey. MAIN SUBJECT: Settlement Patterns OTHER SUBJECTS: Nil OTHER MAP SHEETS: Nil 12-0125 105C 6010 13245 YUKON TERRITORIAL GOVERNMENT Teslin - community information, and housing survey. 1972 MAIN SUBJECT: Settlement Patterns OTHER SUBJECTS: Nil OTHER MAP SHEETS: Nil

12-0126 105A 6750 14000 YUKON TERRITORIAL GOVERNMENT n.d. Annual report of the fire marshal. Issued annually. MAIN SUBJECT: Settlement Patterns OTHER SUBJECTS: Nil OTHER MAP SHEETS: 105C 105D 105F 105K 105M 115A 115G 115I 115J 116B 1160 12-0127 105D 6043 13503 YUKON TERRITORY, RECREATION BRANCH 1972 Yukon recreation 1. Report of First Yukon Recreation Conference, Y.W.C.A., Whitehorse, April 14-16, 1972. MAIN SUBJECT: Settlement Patterns OTHER SUBJECTS: Tourism and Recreation Services OTHER MAP SHEETS: Nil 12-0128 ALL 6735 13950 YUKON TERRITORY, DEPT. OF EDUCATION 1974 Annual report, 1973-1974. MAIN SUBJECT: Settlement Patterns OTHER SUBJECTS: Nil OTHER MAP SHEETS: ALL 12-0129 ALL 6940 14100 YUKON TERRITORY, DEPT. OF EDUCATION 1975 Teaching in Yukon. Yukon Territory, Dept. of Education. 21 pp. MAIN SUBJECT: Settlement Patterns OTHER SUBJECTS: Nil OTHER MAP SHEETS: ALL 12-0130 ALL 6043 13503 YUKON TERRITORY, DEPT. OF HEALTH, WELFARE AND REHABILITATION n.d. Annual report. Whitehorse. Issued annually. MAIN SUBJECT: Settlement Patterns OTHER SUBJECTS: Nil OTHER MAP SHEETS: ALL 12-0131 105A 6735 13950 YUKON TERRITORY, DEPT. OF LOCAL GOVERNMENT 1974 Yukon Territory, community information. Issued annually. MAIN SUBJECT: Settlement Patterns OTHER SUBJECTS: Nil OTHER MAP SHEETS: 105C 105D 105F 105K 105M 115A 115G 115I 115J 115P 116B 1160

12-0132 ALL 6940 14100 YUKON TERRITORY, DEPT. OF TERRITORIAL SECRETARY AND REGISTRAR GENERAL 1975 Yukon industrial directory of employers, 1974-1975. 115 pp. circa 1975. MAIN SUBJECT: Settlement Patterns OTHER SUBJECTS: Nil OTHER MAP SHEETS: ALL 12-0133 ALL 6043 13503 YUKON FAMILY COUNSELLING SERVICE 1970 Respecting poverty in the Yukon Territory, 1970. A brief presented to the Special Senate Committee on Poverty at Whitehorse, July 22. 16 pp. MAIN SUBJECT: Settlement Patterns OTHER SUBJECTS: Nil OTHER MAP SHEETS: ALL 12-0134 ALL 6336 13554 YUKON SOCIAL SERVICE SOCIETY 1970 Summary of a brief on poverty presented to the Senate Committee on Poverty. A brief presented to the Senate Committee on Poverty, June 16, 1970. Mayo Branch. 11 pp. MAIN SUBJECT: Settlement Patterns OTHER SUBJECTS: Nil OTHER MAP SHEETS: ALL 12-0135 ALL 6940 14100 YUKON TERRITORY, OFFICE OF THE COMMISSIONER Annual report. Whitehorse. n.d. MAIN SUBJECT: Settlement Patterns OTHER SUBJECTS: Nil

OTHER MAP SHEETS: ALL

```
12-0136 ALL 6940 14100
MOFFATT, H.A.
1969 Potential for secondary industries in the Canadian
      northwest. The Developing North, Transactions of the
      Third Northern Resource Conference, April 1969,
      Whitehorse. 7 pp.
MAIN SUBJECT: Settlement Patterns
      OTHER SUBJECTS: Nil
      OTHER MAP SHEETS: ALL
12-0137 ALL 6940 14100
STATISTICS CANADA
      Unincorporated places, Listing No. 3, Yukon. Popula-
n.d.
      tion statistics 1971 and 1966.
      MAIN SUBJECT: Settlement Patterns
      OTHER SUBJECTS: Nil
      OTHER MAP SHEETS: ALL
12-0138 105D 6043 13503
DENIS, P.Y.
1955 Les facteurs géographiques de la situation et du sité
      de Whitehorse. Rev. Can. de Geog., Oct.-Dec., pp.
      161-178.
      MAIN SUBJECT: Settlement Patterns
      OTHER SUBJECTS: Nil
      OTHER MAP SHEETS: Nil
12-0139 105D 6043 13503
LaFORET. M.
1973 Whitehorse: the capital city of the Yukon. Trade
      and Commerce 68(5):32+.
      MAIN SUBJECT: Settlement Patterns
      OTHER SUBJECTS: Nil
      OTHER MAP SHEETS: Nil
12-0140 ALL 6043 13503
LOTZ, J.R. (EDITOR)
1971 The people outside: studies of squatters, shack town
      and shanty residents and others dwelling on the fringe
      in Canada. Canadian Research Centre for Anthropology,
      St. Paul University, Ottawa. 182 pp.
      MAIN SUBJECT: Settlement Patterns
      OTHER SUBJECTS: Native Peoples
      OTHER MAP SHEETS: ALL
```

12-0141 105D 6043 13503 LOTZ, J.R. 1965 The squatters of Whitehorse: a study of the problems of new northern settlements. Arctic 18(3):172-188. MAIN SUBJECT: Settlement Patterns OTHER SUBJECTS: Native Peoples OTHER MAP SHEETS: Nil 12-0142 105D 6043 13503 LOTZ, J.R. 1961 The squatters of Whitehorse, Yukon Territory. Canada, Dept. of Northern Affairs and Natural Resources, Indistrial Division. 82 pp. MAIN SUBJECT: Settlement Patterns OTHER SUBJECTS: Native Peoples OTHER MAP SHEETS: Nil 12-0143 105D 6043 13503 LOTZ, J.R. 1961 Whitehorse, Yukon Territory: a general introduction. Canada, Dept. of Northern Affairs and Natural Resources, Industrial Division, Area and Community Planning Section. 29 pp. MAIN SUBJECT: Settlement Patterns OTHER SUBJECTS: Nil OTHER MAP SHEETS: Nil 12-0144 105D 6043 13503 OUEEN'S UNIVERSITY 1960 The City of Whitehorse. A report prepared for Canada, Dept. of Northern Affairs and Natural Resources. Queen's University, Institute of Local Government, Kingston, Ont. 65 pp. MAIN SUBJECT: Settlement Patterns OTHER SUBJECTS: Nil OTHER MAP SHEETS: Nil 12-0145 105D 6043 13503 SMITH, M.F.R. 1969 A report to the building committee of the Whitehorse Y.W.C.A. with respect to an indoor swimming pool. Unpublished report. Whitehorse, Y.T. MAIN SUBJECT: Settlement Patterns OTHER SUBJECTS: Tourism and Recreation Services OTHER MAP SHEETS: Nil

```
12-0146 105D 6043 13503
TYRE, R.
1972 Physical changes startling in Yukon's modern capital.
      Trade and Commerce 67(5):36.
     MAIN SUBJECT: Settlement Patterns
     OTHER SUBJECTS: Nil
     OTHER MAP SHEETS: Nil
12-0147 105D 6043 13503
BUCKSAR, R.G.
1970 The squatter on the resource frontier. Arctic 23(3):
     202-204.
     MAIN SUBJECT: Settlement Patterns
     OTHER SUBJECTS: Native Peoples
     OTHER MAP SHEETS: Nil
12-0148 105D 6043 13503
BUCKSAR, R.G.
1970 The problem of squatters in the Northland. Habitat
      13(1):24-27.
     MAIN SUBJECT: Settlement Patterns
     OTHER SUBJECTS: Native Peoples
     OTHER MAP SHEETS: Nil
12-0149 105D 6043 13503
WILHELM, G., T. WILHELM
1971 Squatter relocation: Whitehorse, Yukon Territory.
     Pages 130-157 In Lotz, J.R. (Ed.). The people out-
     side: studies of squatters, shack town and shanty
     residents and others dwelling on the fringe in Canada.
     Canadian Research Centre for Anthropology, St. Paul
     University, Ottawa.
     MAIN SUBJECT: Settlement Patterns
     OTHER SUBJECTS: Native Peoples
     OTHER MAP SHEETS: Nil
12-0150 105D 6043 13503
WHITEHORSE ROTARY CLUB
1969 Proposal to develop North Whiskey Flats into a public
     park. Prepared for Whitehorse Parks and Recreation
     Board, Whitehorse.
     MAIN SUBJECT: Settlement Patterns
     OTHER SUBJECTS: Tourism and Recreation Services
     OTHER MAP SHEETS: Nil
```

12-0151 105D 6043 13503 CONSUMER'S ASSOCIATION OF CANADA 1970 Brief on poverty. Brief presented to the Senate Commission on Poverty, Whitehorse, July 23, 1970. Whitehorse Branch. 6 pp. MAIN SUBJECT: Settlement Patterns OTHER SUBJECTS: Nil OTHER MAP SHEETS: Nil 12-0152 105D 6043 13503 CHILD CARE CENTRE SOCIETY 1970 Day care needs of the poor. Unpublished brief presented to the Senate Committee on Poverty, July 22, 1970. Whitehorse. MAIN SUBJECT: Settlement Patterns OTHER SUBJECTS: Nil OTHER MAP SHEETS: Nil 12-0153 105D 6043 13503 YUKON CHILD CARE ASSOCIATION Policy paper on day care. Unpublished paper. Pren.d. pared by the Yukon Child Care Association, Whitehorse, Y.T. MAIN SUBJECT: Settlement Patterns OTHER SUBJECTS: Nil OTHER MAP SHEETS: Nil 12-0154 ALL 6940 14100 COLYER, E. 1964 Regional library development in the far north. Alberta Library Association Bulletin 13(1):5-8. MAIN SUBJECT: Settlement Patterns OTHER SUBJECTS: Nil OTHER MAP SHEETS: ALL 12-0155 ALL 6940 14100 CANADIAN IMPERIAL BANK OF COMMERCE 1966 The Yukon and Northwest Territories. Canadian Imperial Bank of Commerce Commercial Letter, Jan. - Feb. 8 pp. MAIN SUBJECT: Settlement Patterns OTHER SUBJECTS: Nil OTHER MAP SHEETS: ALL

```
12-0156 ALL 6940 14100
TRADE AND COMMERCE
1965 Statistics on the Yukon. Trade and Commerce 59(4):
      40.
      MAIN SUBJECT: Settlement Patterns
      OTHER SUBJECTS: Nil
      OTHER MAP SHEETS: ALL
12-0157 ALL 6940 14100
TRADE AND COMMERCE
1972 Statistics on the Yukon. Trade and Commerce 67(5):
      34-35.
      MAIN SUBJECT: Settlement Patterns
      OTHER SUBJECTS: Nil
      OTHER MAP SHEETS: ALL
12-0158 ALL 6940 14100
TRADE AND COMMERCE
1975
      The Yukon market survey 1975. Trade and Commerce
      70(5):17-35.
      MAIN SUBJECT: Settlement Patterns
      OTHER SUBJECTS: Nil
      OTHER MAP SHEETS: ALL
12-0159 ALL 6043 13503
NEVILLE, F.J.
1965 Yukon and Northwest Territories. Canadian Journal
      of Corrections 17(3):355-361.
      MAIN SUBJECT: Settlement Patterns
      OTHER SUBJECTS: Nil
      OTHER MAP SHEETS: ALL
12-0160 105D 6043 13503
TRENT, F.H.E.
1971 Cultural differences in spatial perception of the
      environment among children 10-17 years old in the
      Whitehorse area. M.A. Thesis, University of British
      Columbia, Dept. of Geography. 130 pp.
      MAIN SUBJECT: Settlement Patterns
OTHER SUBJECTS: Native Peoples
      OTHER MAP SHEETS: Nil
```

12-0161 1160 6735 13950 CANADIAN BUILDER 1960 Old Crow builds a school. Canadian Builder 10(10): 41. MAIN SUBJECT: Settlement Patterns OTHER SUBJECTS: Nil OTHER MAP SHEETS: Nil 12-0162 ALL 6940 14100 HILLSON, J.D. 1973 Constitutional development of the Yukon Territory 1960-1970. M.A. thesis, University of Saskatchewan, Dept. of Economics and Political Science. 179 pp. MAIN SUBJECT: Settlement Patterns OTHER SUBJECTS: Historic Resources OTHER MAP SHEETS: ALL 12-0163 115B 6940 14100 BROWN, R.C. 1964 The Alaska boundary. Pages 281-322 In Canada's National Policy 1883-1900: a study of Canadian American relations. Princeton University Press. MAIN SUBJECT: Settlement Patterns OTHER SUBJECTS: Historic Resources/Land Status OTHER MAP SHEETS: 115G 115J 1150 116B 116G 116J 1160 117B 117C 12-0164 115B 6940 14100 INTERNATIONAL BOUNDARY COMMISSION Joint report upon the maintenance of the boundary 1964 between Canada and the United States under the provisions of article four of the treaty signed at Washington, February 24, 1925. Special Report No. 4, Revised data of the 141st meridian Alaska-Yukon boundary to the 1927 North American datum and maintenance of this section from 1925 to 1964-1966. 149 pp. MAIN SUBJECT: Settlement Patterns OTHER SUBJECTS: Historic Resources/Land Status OTHER MAP SHEETS: 115G 115J 1150 116B 116G 116J 1160 117B 117C 12-0165 115B 6940 14100 MUNRO, J.A. (EDITOR) 1970 The Alaska boundary dispute. Copp Clark Publishing Co., Toronto. 169 pp. MAIN SUBJECT: Settlement Patterns OTHER SUBJECTS: Historic Resources/Land Status OTHER MAP SHEETS: 115G 115J 1150 116B 116G 116J 1160 117B 117C

12-0166 115B 6940 14100 PENLINGTON, N. 1972 The Alaska boundary dispute: a critical re-appraisal. McGraw-Hill Ryerson Ltd., Toronto. 141 pp. MAIN SUBJECT: Settlement Patterns OTHER SUBJECTS: Historic Resources/Land Status OTHER MAP SHEETS: 115G 115J 1150 116B 116G 116J 1160 117B 117C 12-0167 ALL 6940 14100 NICKELS, J.B., J.P. KEHOE 1972 Mental health delivery north of 60. Northern communities: mental health and social adaptation. University of Manitoba, Centre for Settlement Studies, Series 5, Occasional Paper 4, pp. 5-11. Winnipeg, Man. MAIN SUBJECT: Settlement Patterns OTHER SUBJECTS: Nil OTHER MAP SHEETS: ALL 12-0168 ALL 6940 14100 CANADIAN PERMANENT COMMITTEE ON GEOGRAPHICAL NAMES 1971 Gazetteer of Canada: Yukon provisional edition. Canada, Dept. of Energy, Mines and Resources, Surveys and Mapping Branch, Ottawa. 22 pp. MAIN SUBJECT: Settlement Patterns OTHER SUBJECTS: Nil OTHER MAP SHEETS: ALL 12-0169 ALL 6940 14100 PHILLIPS, J.W. 1973 Alaska-Yukon place names. University of Washington Press, Seattle, Washington. 149 pp. MAIN SUBJECT: Settlement Patterns OTHER SUBJECTS: Nil OTHER MAP SHEETS: ALL 12-0170 ALL 6940 14100 POLK, R.L. AND COMPANY n.d. Alaska-Yukon gazetteer and business directory. Issued Annually. Seattle, Washington. MAIN SUBJECT: Settlement Patterns OTHER SUBJECTS: Nil OTHER MAP SHEETS: ALL

```
12-0171 ALL 6940 14100
STATISTICS CANADA
n.d.
      Population of provinces and territories, 1901-1971,
      and for census subdivision, 1921-1971. Historical.
      Statistics Canada Catalogue No. 92-702.
      MAIN SUBJECT: Settlement Patterns
      OTHER SUBJECTS: Nil
      OTHER MAP SHEETS: ALL
12-0172 105A 6404 13925
STATISTICS CANADA
1976 Population, preliminary census. Census divisions and
      subdivisions, 1976 Census of Canada.
      MAIN SUBJECT: Settlement Patterns
      OTHER SUBJECTS: Nil
      OTHER MAP SHEETS: 105D 105K 105M 115A 116B
12-0173 105D 6043 13503
ACRES CONSULTING SERVICES LTD.
n.d.
      Relocation, Whitehorse Indian Village. Consulting
      report prepared for Dept. of Indian Affairs and
      Northern Development.
      MAIN SUBJECT: Settlement Patterns
      OTHER SUBJECTS: Native Peoples
      OTHER MAP SHEETS: Nil
12-0174 1160 6734 13950
ARCOM SERVICES LTD.
1972 Preliminary proposal utility services at Old Crow,
      Yukon Territory. Consulting report prepared for
      Dept. of Indian Affairs and Northern Development.
     MAIN SUBJECT: Settlement Patterns
      OTHER SUBJECTS: Nil
     OTHER MAP SHEETS: Nil
12-0175 105A 6735 13950
BEAK CONSULTANTS LIMITED
1976
     Mosquito control program. Consulting report.
     MAIN SUBJECT: Settlement Patterns
      OTHER SUBJECTS: Nil
     OTHER MAP SHEETS: 105C 105D 105F 105K 105M 115A 115G
                        115I 115J 116B 1160
```

```
12-0176 105D 6043 13503
GUTTERIDGE, G.H.
1968 Domestic water system (interim), Whitehorse Indian
     Village. Dept. of Indian Affairs and Northern Develop-
     ment, March.
     MAIN SUBJECT: Settlement Patterns
     OTHER SUBJECTS: Nil
     OTHER MAP SHEETS: Nil
12-0177 105D 6043 13503
GUTTERIDGE, G.H.
1968 Domestic water supply, Whitehorse Indian Village.
     Dept. of Indian Affairs and Northern Development,
     Feb.
     MAIN SUBJECT: Settlement Patterns
     OTHER SUBJECTS: Nil
     OTHER MAP SHEETS: Nil
12-0178 115G 6121 13900
KIRKNESS, R.J.
1970 Appraisal of lot 2, south of lot 6, group 852, Burwash
     Landing. Dept. of Indian Affairs and Northern Develop-
     ment, Dec. 14, 1970.
     MAIN SUBJECT: Settlement Patterns
     OTHER SUBJECTS: Nil
     OTHER MAP SHEETS: Nil
12-0179 ALL 6940 14100
STANLEY ASSOCIATES ENGINEERING LTD., MCKINNON, ALLER & AS-
SOCIATES LTD.
1972 Proposal for relocation and human resources develop-
     ment. Consulting report prepared for Dept. of Indian
     Affairs and Northern Development. Edmonton, Alta.
     MAIN SUBJECT: Settlement Patterns
     OTHER SUBJECTS: Nil
     OTHER MAP SHEETS: ALL
12-0180 105D 6043 13503
STANLEY ASSOCIATES ENGINEERING LTD.
1974 Sewage treatment and disposal, City of Whitehorse.
     Consulting report prepared for Dept. of Indian Af-
     fairs and Northern Development. Edmonton, Alta.
     MAIN SUBJECT: Settlement Patterns
     OTHER SUBJECTS: Nil
     OTHER MAP SHEETS: Nil
```

12-0181 105D 6043 13503 STANLEY ASSOCIATES ENGINEERING LTD. 1976 City of Whitehorse general plan. Consulting report. Edmonton, Alta. MAIN SUBJECT: Settlement Patterns OTHER SUBJECTS: Nil OTHER MAP SHEETS: Nil

TOURISM & RECREATION

YUKON LAND AND RESOURCE INVENTORY

BIBLIOGRAPHIC INDEX BOOK

SUBJECT CATEGORY 13 TOURISM AND RECREATION SERVICES

GOVERNMENT OF THE YUKON TERRITORY

Canada Copyrights Reserved 1977

13-0001 115A 6102 13823 ALPINE CLUB OF CANADA 1970 A national park in the Yukon. A brief submitted by the Conservation Committee to the Board of Management of the Alpine Club of Canada. Submitted June 19, 1970 and amended October 1, 1970. 6 pp. MAIN SUBJECT: Tourism and Recreation Services OTHER SUBJECTS: Nil OTHER MAP SHEETS: 115B 115G 13-0002 115A 6102 13823 CANADA NORTH OF 60 1972 Three national parks to show magnificent northern heritage. Canada North of 60 2(3):8. MAIN SUBJECT: Tourism and Recreation Services OTHER SUBJECTS: Nil OTHER MAP SHEETS: 115B 115G 13-0003 115A 6102 13823 BAKER, W.M. 1963 Prospects for national parks development in parts of the Yukon and Northwest Territories. Canada, Dept. of Northern Affairs and Natural Resources, National Parks Branch. 126 pp. MAIN SUBJECT: Tourism and Recreation Services OTHER SUBJECTS: Nil OTHER MAP SHEETS: 115B 115G 13-0004 115A 6102 13823 BRITISH COLUMBIA AND YUKON CHAMBER OF MINES Brief to the House of Commons, Standing Committee on 1973 Indian Affairs and Northern Development, Whitehorse. 10 pp. MAIN SUBJECT: Tourism and Recreation Services OTHER SUBJECTS: Nil OTHER MAP SHEETS: 115B 115G 13-0005 115A 6102 13823 BROOKS, L., H. EIDSVIK 1963 National parks potentials, Northwest Territories and Yukon. Report of field operation and recommendations. Canada, Dept. of Northern Affairs and Natural Resources, National Parks Branch, Planning Section, Special Report 63-3. 18 pp. MAIN SUBJECT: Tourism and Recreation Services OTHER SUBJECTS: Nil OTHER MAP SHEETS: 115B 115G

13-0006 115A 6102 13823 CABLE, J. 1973 Kluane - still an issue. Yukon Conservation Society, no. 4, pp. 9. Whitehorse. MAIN SUBJECT: Tourism and Recreation Services OTHER SUBJECTS: Nil OTHER MAP SHEETS: 115B 115G 13-0007 115A 6102 13823 CANADA, DEPT. OF INDIAN AFFAIRS AND NORTHERN DEVELOPMENT 1972 Parc national Kluane National Park. Park News 8(3): 34-35, 37-38. MAIN SUBJECT: Tourism and Recreation Services OTHER SUBJECTS: Nil OTHER MAP SHEETS: 115B 115G 13-0008 115A 6102 13823 CANADA, DEPT. OF INDIAN AFFAIRS AND NORTHERN DEVELOPMENT 1972 Three northern national park areas announced. Ottawa, Communique 1-7179. MAIN SUBJECT: Tourism and Recreation Services OTHER SUBJECTS: Nil OTHER MAP SHEETS: 115B 115G 13-0009 115A 6102 13823 CLINE, D.E. 1968 Yukon national park core area. Canada, Dept. of Indian Affairs and Northern Development, National Park Service Planning Division. 20 pp. MAIN SUBJECT: Tourism and Recreation Services OTHER SUBJECTS: Nil OTHER MAP SHEETS: 115B 115G 13-0010 115A 6102 13823 CANADA, NATIONAL AND HISTORIC PARKS BRANCH 1971 National parks system planning manual. Canada, Dept. of Indian Affairs and Northern Development, National and Historic Parks Branch, Ottawa. MAIN SUBJECT: Tourism and Recreation Services OTHER SUBJECTS: Nil OTHER MAP SHEETS: 115B 115G 13-0011 115A 6102 13823 CANADA, NATIONAL AND HISTORIC PARKS BRANCH 1972 Special places, Canada's national parks/Lieux privilegies, parcs nationeux du Canada. Canada, Dept. of Indian Affairs and Northern Devleopment, National and Historic Parks Branch, Montreal. 71 pp. MAIN SUBJECT: Tourism and Recreation Services OTHER SUBJECTS: Nil OTHER MAP SHEETS: 115B 115G

13-0012 115A 6102 13823 CANADA, NATIONAL AND HISTORIC PARKS BRANCH 1973 Welcome Kluane National Park/bienvenue parc national Kluane. Canada, Dept. of Indian Affairs and Northern Development, National and Historic Parks Branch, Catalogue No. R62-7673, Ottawa. MAIN SUBJECT: Tourism and Recreation Services OTHER SUBJECTS: Nil OTHER MAP SHEETS: 115B 115G 13-0013 115A 6102 13823 CANADA, NATIONAL AND HISTORIC PARKS BRANCH 1973 Parc national Kluane National Park. Canada, Dept. of Indian Affairs and Northern Development, National and Historic Parks Branch, Catalogue no. R63-8373. MAIN SUBJECT: Tourism and Recreation Services OTHER SUBJECTS: Nil OTHER MAP SHEETS: 115B 115G 13-0014 115A 6102 13823 CANADA. NATIONAL AND HISTORIC PARKS BRANCH 1973 Kluane National Park, planning guidelines. Canada Dept. of Indian Affairs and Northern Development, National and Historic Parks Branch, Planning Division. 27 pp. MAIN SUBJECT: Tourism and Recreation Services OTHER SUBJECTS: Nil OTHER MAP SHEETS: 115B 115G 13-0015 115A 6102 13823 CLINE, D.E. 1969 Yukon national park proposal. Background data report. Canada, Dept. of Indian Affairs and Northern Development, National and Historic Parks Branch, Planning Division, Planning Report No. 72. 64 pp. MAIN SUBJECT: Tourism and Recreation Services OTHER SUBJECTS: Nil OTHER MAP SHEETS: 115B 115G 13-0016 115A 6102 13823 DISHOW, H.E. 1967 Evaluation of potential national park sites in the Kluane Lake - Kathleen Lakes area of the Yukon Territory. Canada, Dept. of Indian Affairs and Northern Development, National and Historic Parks Branch, Ottawa. 76 pp. MAIN SUBJECT: Tourism and Recreation Services OTHER SUBJECTS: Nil OTHER MAP SHEETS: 115B 115G

13-0017 VOID 13-0018 115A 6102 13823 FULLER, W.A. 1958 Yukon national park survey, July-August 1958. Unpublished report. Canada, Dept. of the Environment, Canadian Wildlife Service, Edmonton. 19 pp. MAIN SUBJECT: Tourism and Recreation Services OTHER SUBJECTS: Nil OTHER MAP SHEETS: 115B 115G 13-0019 115A 6102 13823 GODFREY, T.J.R. 1969 Multiple use of parklands. In The Developing North. Transactions of the Third Northern Resource Conference, Whitehorse, April, 1969. 10 pp. MAIN SUBJECT: Tourism and Recreation Services OTHER SUBJECTS: Nil OTHER MAP SHEETS: 115B 115G 13-0020 115A 6102 13823 GORDON, J.H. 1972 View from the parks. Pages 60-62 In At the Crossroads, Proceedings of the Fourth Northern Resources Conference. Whitehorse, 1972. British Columbia and Yukon Chamber of Mines, and Whitehorse Chamber of Commerce. MAIN SUBJECT: Tourism and Recreation Services OTHER SUBJECTS: Nil OTHER MAP SHEETS: 115B 115G 13-0021 115A 6102 13823 GORDON, J.H. 1969 National parks and the Yukon. In The Developing North, Transactions of the Third Northern Resources Conference, Whitehorse, April, 1969. MAIN SUBJECT: Tourism and Recreation Services OTHER SUBJECTS: Nil OTHER MAP SHEETS: 115B 115G

13-0022 115A 6102 13823 GRAHAM, D. 1972 Kluane National Park, Yukon Territory. Biological Conservation 4(5):395-397. MAIN SUBJECT: Tourism and Recreation Services OTHER SUBJECTS: Nil OTHER MAP SHEETS: 115B 115G 13-0023 115A 6102 13823 GRESCOE, P. 1972 The northern treasure we almost lost. The Canadian Magazine, March 15, 1972. MAIN SUBJECT: Tourism and Recreation Services OTHER SUBJECTS: Settlement Patterns OTHER MAP SHEETS: 115B 115G 13-0024 VOID 13-0025 115A 6102 13823 HARRINGTON, R. Kluane: park of peaks and glaciers. North 19(6):1-7. 1972 MAIN SUBJECT: Tourism and Recreation Patterns OTHER SUBJECTS: Nil OTHER MAP SHEETS: 115B 115G 13-0026 115A 6102 13823 HOEFS, M., W.G. BENJEY 1971 The park in perpetual planning: the Kluane park reserve, Yukon. Canadian Field-Naturalist 85:261-265. MAIN SUBJECT: Tourism and Recreation Services OTHER SUBJECTS: Vegetation/Ungulates/Furbearers and Large Carnivores/Birds OTHER MAP SHEETS: 115B 115G 13-0027 115A 6102 13823 THEBERGE, J.B. National park or national disaster - you choose. 1971 B.C. Outdoors 27(5):32-37. MAIN SUBJECT: Tourism and Recreation Services OTHER SUBJECTS: Nil OTHER MAP SHEETS: 115B 115G 13 - 0028VOID

13-0029 115A 6102 13823 THEBERGE, J.B. 1972 Considerations for fire management in Kluane National Park. Canada, Dept. of Indian Affairs and Northern Development, National and Historic Parks Branch, Ottawa. 23 pp. MAIN SUBJECT: Tourism and Recreation Services OTHER SUBJECTS: Nil OTHER MAP SHEETS: 115B 115G 13-0030 115A 6102 13823 THEBERGE, J.B. 1972 Kluane National Park, a perspective from the National and Provincial Parks Association of Canada. Toronto, National and Provincial Parks Association of Canada. 70 pp. MAIN SUBJECT: Tourism and Recreation Services OTHER SUBJECTS: Nil OTHER MAP SHEETS: 115B 115G 13-0031 115A 6102 13823 THEBERGE, J.B. 1972 Escape to Kluane. Outdoors Canada 1(1):5-10,42-43. MAIN SUBJECT: Tourism and Recreation Services OTHER SUBJECTS: Nil OTHER MAP SHEETS: 115B 115G 13-0032 115A 6102 13823 THEBERGE, J.B. 1972 Kluane. Park News 8(1):31-37. MAIN SUBJECT: Tourism and Recreation Services OTHER SUBJECTS: Nil OTHER MAP SHEETS: 115B 115G 13-0033 115A 6102 13823 THEBERGE, J.B. 1972 Roads, trails, and other evidence of man's activities in Kluane National Park, together with implications for park planning and nature interpretation. Canada, Dept. of Indian Affairs and Northern Development, National and Historic Parks Branch, Ottawa. 40 pp. MAIN SUBJECT: Tourism and Recreation Services OTHER SUBJECTS: Nil OTHER MAP SHEETS: 115B 115G

13-0034 115A 6102 13823 THEBERGE, J.B. 1973 Kluane National Park - victory and defeat among our highest peaks. Ontario Naturalist 13(2):3-12. MAIN SUBJECT: Tourism and Recreation Services OTHER SUBJECTS: Nil OTHER MAP SHEETS: 115B 115G 13-0035 115A 6102 13823 THEBERGE, J.B. 1975 The mighty wilderness of Kluane. International Wildlife 5(2):40-47. MAIN SUBJECT: Tourism and Recreation Services OTHER SUBJECTS: Nil OTHER MAP SHEETS: 115B 115G 13-0036 115A 6102 13823 THEBERGE, J.B. 1975 Kluane, a national park two-thirds under ice. Canadian Geographical Journal 91(3):32-37. MAIN SUBJECT: Tourism and Recreation Services OTHER SUBJECTS: Nil OTHER MAP SHEETS: 115B 115G 13-0037 115A 6102 13823 THURBER AND ASSOCIATES LTD. 1967 Evaluation of potential national park sites in the Kluane Lakes - Kathleen Lakes area, Yukon. Report prepared for Canada, Dept. of Indian Affairs and Northern Development, National and Historic Parks Branch, Ottawa. MAIN SUBJECT: Tourism and Recreation Services OTHER SUBJECTS: Nil OTHER MAP SHEETS: 115B 115G 13-0038 115A 6102 13823 TREMBLAY, L.L. 1974 Existing and potential hazards; comments and recommendations on search and rescue. Kluane National Park. Unpublished report. 23 pp. MAIN SUBJECT: Tourism and Recreation Services OTHER SUBJECTS: Nil OTHER MAP SHEETS: 115B 115G 13-0039 115A 6102 13823 WARD, L.C. 1958 Report on national park survey, Yukon Territory. Canada, Dept. of Northern Affairs and Natural Resources, Engineering Planning Section, Ottawa. MAIN SUBJECT: Tourism and Recreation Services OTHER SUBJECTS: Historic Resources OTHER MAP SHEETS: 115B 115G

13-0040 115A 6102 13823 WATSON, H.P. 1973 Brief regarding Kluane National Park. Presented to the Standing Committee on Indian Affairs and Northern Development, Dec. 12, 1973. MAIN SUBJECT: Tourism and Recreation Services OTHER SUBJECTS: Nil OTHER MAP SHEETS: 115B 115G 13-0041 115A 6102 13823 YUKON ASSOCIATION OF NON-STATUS INDIANS 1973 Brief on the Kluane National Park. Presented to the Standing Committee on Indian Affairs and Northern Development, Dec. 11, 1973. MAIN SUBJECT: Tourism and Recreation Services OTHER SUBJECTS: Nil OTHER MAP SHEETS: 115B 115G 13-0042 115A 6102 13823 YUKON CHAMBER OF MINES 1973 Brief on proposed boundary of Kluane National Park, submitted to Senate Banking Commitee, June 13, 1973. MAIN SUBJECT: Tourism and Recreation Services OTHER SUBJECTS: Nil OTHER MAP SHEETS: 115B 115G 13-0043 VOID 13-0044 115A 6102 13823 YUKON DIGEST 1972 Kluane National Park - Yukon. Yukon Digest 7(7):27-30. MAIN SUBJECT: Tourism and Recreation Services OTHER SUBJECTS: Furbearers and Large Carnivores/ Birds OTHER MAP SHEETS: 115B 115G 13-0045 115A 6102 13823 YUKON RESOURCES COUNCIL 1973 A brief concerning the Kluane National Park boundaries, prepared for the House of Commons Standing Commitee on Indian Affairs and Northern Development, Whitehorse. 16 pp. MAIN SUBJECT: Tourism and Recreation Services OTHER SUBJECTS: Nil OTHER MAP SHEETS: 115B 115G

13-0046 115A 6102 13823 YUKON SCENIC AND WILDERNESS RESOURCE STUDY GROUP 1972 Kluane National Park - a scenic and wilderness resource study. Opportunities for Youth study. 30 pp. + Appendix. MAIN SUBJECT: Tourism and Recreation Services OTHER SUBJECTS: Nil OTHER MAP SHEETS: 115B 115G 13-0047 115A 6102 13823 KLUANE NATIONAL PARK, STAFF 1972 Accommodation and visitor facilities in the Kluane National Park area. 4 pp. MAIN SUBJECT: Tourism and Recreation Services OTHER SUBJECTS: Nil OTHER MAP SHEETS: 115B 115G 13-0048 115A 6102 13823 KLUANE NATIONAL PARK, STAFF 1973 Kluane National Park, Yukon Territory. 9 pp. MAIN SUBJECT: Tourism and Recreation Services OTHER SUBJECTS: Nil OTHER MAP SHEETS: 115B 115G 13-0049 115A 6102 13823 LAMMERS, J. 1971 Re: the park in perpetual planning. Canadian Field-Naturalist 85(4):336-337. MAIN SUBJECT: Tourism and Recreation Services OTHER SUBJECTS: Nil OTHER MAP SHEETS: 115B 115G 13-0050 115A 6102 13823 MARCHAND, L.S. 1973 Speech notes for the second reading of Bill S-4; An Act to Amend the National Parks Act. Presented in the House of Commons. Ottawa. MAIN SUBJECT: Tourism and Recreation Services OTHER SUBJECTS: Nil OTHER MAP SHEETS: 115B 115G 13-0051 115A 6102 13823 PFISTERER, W. 1972 Mountaineering in Kluane National Park. Unpublished report. Canada, Dept. of Indian Affairs and Northern Development, National and Historic Parks Branch, Ottawa. MAIN SUBJECT: Tourism and Recreation Services OTHER SUBJECTS: Nil OTHER MAP SHEETS: 115B 115G

13-0052 115A 6102 13823 PETERSON, L.A. 1972 Annotated bibliography of Kluane National Park, Yukon Territory. Canada, Dept. of the Environment, Canadian Wildlife Service, Edmonton. 41 pp. MAIN SUBJECT: Tourism and Recreation Services OTHER SUBJECTS: Quaternary Geoscience/Vegetation/ Fisheries Resources/Ungulates/Furbearers and Large Carnivores/Birds OTHER MAP SHEETS: 115B 115G 13-0053 115A 6102 13823 PFISTERER, W. 1974 Kluane National Park orientation and mountain rescue school. Unpublished report. Canada, Dept. of Indian Affairs and Northern Development, Parks Branch, Ottawa. MAIN SUBJECT: Tourism and Recreation Services OTHER SUBJECTS: Nil OTHER MAP SHEETS: 115B 115G 13-0054 115A 6102 13823 SMART, J. 1943 Report on field investigations of the proposed national park in the Kluane Lake and St. Elias Mountain reservation, Yukon Territory, and scenic and recreational interests along the Alaska Highway. National Parks Bureau, Ottawa. 22 pp. MAIN SUBJECT: Tourism and Recreation Services OTHER SUBJECTS: Nil OTHER MAP SHEETS: 115B 115G 13-0055 115A 6102 13823 NEILY, W., A. NIJSSEN 1974 Interpretive themes and subjects Kluane National Park: a preliminary analysis. Unpublished. Canada, Dept. of Indian Affairs and Northern Development, Parks Branch. 10 pp. MAIN SUBJECT: Tourism and Recreation Services OTHER SUBJECTS: Nil OTHER MAP SHEETS: 115B 115G 13-0056 115A 6102 13823 COTTRELL, T.J. 1972 Addendum to roads, trails and other evidence of man's activities in Kluane National Park, together with implications for park planning and nature interpretation, by J. Theberge. Canada, Dept. of Indian Affairs and Northern Development. 4 pp. MAIN SUBJECT: Tourism and Recreation Services OTHER SUBJECTS: Nil OTHER MAP SHEETS: 115B 115G

13-0057 115A 6102 13823 NEILY, W. 1974 Kluane Park bibliography. Unpublished. MAIN SUBJECT: Tourism and Recreation Services OTHER SUBJECTS: Nil OTHER MAP SHEETS: 115B 115G 13-0058 115A 6033 13928 ALFORD, M.E. 1966 Yukon's mountain wealth. Canadian Geographical Journal 72(1):16-21. MAIN SUBJECT: Tourism and Recreation Services OTHER SUBJECTS: Nil OTHER MAP SHEETS: 115B 115G 13-0059 115A 6033 13928 ALPINE CLUB OF CANADA 1968 Yukon alpine centennial expedition. Report and financial statements. Scarborough, Ontario. 10 pp. MAIN SUBJECT: Tourism and Recreation Services OTHER SUBJECTS: Nil OTHER MAP SHEETS: 115B 115G 13-0060 115A 6033 13928 ALPINE CLUB OF CANADA 1968 The Yukon alpine centennial expedition. Canadian Alpine Journal 51:1-136. MAIN SUBJECT: Tourism and Recreation Services OTHER SUBJECTS: Nil OTHER MAP SHEETS: 115B 115G 13-0061 115A 6033 13928 ARCTIC INSTITUTE OF NORTH AMERICA 1973 Arctic Institute - wilderness field course, introduction to the St. Elias Mountains, Yukon Territory. Information North, Spring, pp. 3. MAIN SUBJECT: Tourism and Recreation Services OTHER SUBJECTS: Nil OTHER MAP SHEETS: 115B 115G 13-0062

VOID

13-0063 115A 6033 13928 CANADIAN ALPINE JOURNAL 1975 St. Elias Mountains and the Yukon climbing report. Canadian Alpine Journal 58:71-74. MAIN SUBJECT: Tourism and Recreation Services OTHER SUBJECTS: Nil OTHER MAP SHEETS: 115B 115G 13-0064 115A 6033 13928 ERLAM, R. 1968 Yukon centennial climb. Alaska Sportsman 34:8-11, 41 - 44. MAIN SUBJECT: Tourism and Recreation Services OTHER SUBJECTS: Nil OTHER MAP SHEETS: 115B 115G 13-0065 115A 6033 13928 FISHER, M. (EDITOR) 1971 Expedition Yukon. Thomas, Nelson and Son Ltd., Don Mills, Ont. 200 pp. MAIN SUBJECT: Tourism and Recreation Services OTHER SUBJECTS: Nil OTHER MAP SHEETS: 115B 115G 13-0066 115A 6033 13928 HUNT, J. et al. The Yukon alpine centennial expedition. Alpine Journal 1967 73(316):18-24. MAIN SUBJECT: Tourism and Recreation Services OTHER SUBJECTS: Nil OTHER MAP SHEETS: 115B 115G 13-0067 115A 6033 13928 JACKMAN, A.H. 1971 The history of travel and scientific research in the St. Elias Mountains. Paper presented at Symposium on the Natural and Physiological Environment of the St. Elias Mountains, Alaska and Yukon. Ann Arbor, Mich. MAIN SUBJECT: Tourism and Recreation Services OTHER SUBJECTS: Nil OTHER MAP SHEETS: 115B 115G 13-0068 115A 6033 13928 JOSENDAL, V., et al. 1962 St. Elias outing. Mountaineer 55(4):9-16. MAIN SUBJECT: Tourism and Recreation Services OTHER SUBJECTS: Nil OTHER MAP SHEETS: 115B 115G

13-0069 115A 6033 13928 KOOTENAY KARABINER Journal of the Kootenay Section, Alpine Club of 1967 Canada, vol. 7. MAIN SUBJECT: Tourism and Recreation Services OTHER SUBJECTS: Nil OTHER MAP SHEETS: 115B 115G 13-0070 115A 6033 13928 LILLEY, B. 1958 Climbs and expeditions, St. Elias Range, Yukon Territory. American Alpine Journal 11(1):95-96. MAIN SUBJECT: Tourism and Recreation Services OTHER SUBJECTS: Nil OTHER MAP SHEETS: 115B 115G 13-0071 115A 6033 13928 ROOTS, E.F. 1967 Yukon centennial projects - a variety of survey problems. Canadian Surveyor 21(3):250-259. MAIN SUBJECT: Tourism and Recreation Services OTHER SUBJECTS: Nil OTHER MAP SHEETS: 115B 115G 13-0072 115A 6033 13928 THORSELL, J.W. 1969 St. Elias Mountains (Yukon alpine centennial expedition). North 26(2):25-29. MAIN SUBJECT: Tourism and Recreation Services OTHER SUBJECTS: Nil OTHER MAP SHEETS: 115B 115G 13-0073 115A 6033 13928 WOOD, W.A. 1967 A history of mountaineering in the St. Elias Mountains. Printed by the Yukon Alpine Centennial Expedition. 45 pp. MAIN SUBJECT: Tourism and Recreation Services OTHER SUBJECTS: Nil OTHER MAP SHEETS: 115B 115G 13-0074 115A 6033 13928 WOOD, W.A. 1971 A short history of mountaineering in the St. Elias Mountains. Pages 155-173 In Fisher, M. (Ed.). Expedition Yukon. Don Mills, Ontario MAIN SUBJECT: Tourism and Recreation Services OTHER SUBJECTS: Nil OTHER MAP SHEETS: 115B 115G

```
13-0075 115B 6106 14023
CANADIAN ALPINE JOURNAL
1972 Climbing reports: Yukon and Northwest Territories.
     Canadian Alpine Journal 55:96-98.
     MAIN SUBJECT: Tourism and Recreation Services
     OTHER SUBJECTS: Nil
     OTHER MAP SHEETS: Nil
13-0076 115B 6155 13255
McGOWAN, R.F.
1954 Mt. Logan-Cook expeditions, 1953. American Alpine
      Journal 9(1):32-38.
     MAIN SUBJECT: Tourism and Recreation Services
     OTHER SUBJECTS: Nil
      OTHER MAP SHEETS: Nil
13-0077 115B 6030 14025
ALFORD, M.E.
1974 The highest in the land. North 21(3):3.
     MAIN SUBJECT: Tourism and Recreation Services
      OTHER SUBJECTS: Nil
      OTHER MAP SHEETS: Nil
13-0078 115B 6034 14024
BLOMBERG, G.
1965 Mount Logan's "Independence Ridge". American Alpine
      Journal 14(2):309-314.
      MAIN SUBJECT: Tourism and Recreation Services
      OTHER SUBJECTS: Nil
      OTHER MAP SHEETS: Nil
13-0079 115B 6034 14024
BOHN, D.V.
1959 The high Yukon. Mazama 41(14):4-9.
      MAIN SUBJECT: Tourism and Recreation Services
      OTHER SUBJECTS: Nil
      OTHER MAP SHEETS: Nil
13-0080 115B 6034 14024
BOLYARD, D.W.
1953 The Yale Logan Expedition. Canadian Alpine Journal
      36:40-53.
      MAIN SUBJECT: Tourism and Recreation Services
      OTHER SUBJECTS: Nil
      OTHER MAP SHEETS: Nil
```

13-0081 115B 6034 14024 CANADIAN ALPINE JOURNAL 1925 The Mount Logan expedition. Canadian Alpine Journal, pp. 1-126. MAIN SUBJECT: Tourism and Recreation Services OTHER SUBJECTS: Nil OTHER MAP SHEETS: Nil 13-0082 115B 6034 14024 COLLINS, D.A., G.J. ROBERTS 1958 Mount Logan east peak. American Alpine Journal 11:31-38. MAIN SUBJECT: Tourism and Recreation Services OTHER SUBJECTS: Nil OTHER MAP SHEETS: Nil 13-0083 115B 6034 14024 DOWLING, P. 1972 Mount Logan via the Schoening Ridge. Canadian Alpine Journal 55:22-25. MAIN SUBJECT: Tourism and Recreation Services OTHER SUBJECTS: Nil OTHER MAP SHEETS: Nil 13-0084 115B 6034 14024 EVERETT, B.N. 1967 The west ridge to Logan. American Alpine Journal 15 (2):258-264.MAIN SUBJECT: Tourism and Recreation Services OTHER SUBJECTS: Nil OTHER MAP SHEETS: Nil 13-0085 1158 6034 14024 GRAY, G.W. 1972 Cumulative experience on high altitude operation from the Mount Logan expedition. Paper prepared for the 10th Commonwealth Defence Conference on Operational Clothing and Combat Equipment. MAIN SUBJECT: Tourism and Recreation Services OTHER SUBJECTS: Nil OTHER MAP SHEETS: Nil 13-0086 115B 6034 14024 HARRISON, W.D. 1968 A Logan traverse. American Alpine Journal 16(1):46-50. MAIN SUBJECT: Tourism and Recreation Services OTHER SUBJECTS: Nil OTHER MAP SHEETS: Nil

```
13-0087 115B 6034 14024
HARTLIN, E.M.
1970 Mount Logan Expedition, 1970. Canadian Forces Insti-
      tute of Environmental Medicine Report. 24 pp.
     MAIN SUBJECT: Tourism and Recreation Services
      OTHER SUBJECTS: Nil
      OTHER MAP SHEETS: Nil
13-0088 115B 6034 14024
LaBELLE, J.C.
1969 Ten weeks on Mt. Logan. Canadian Alpine Journal 52:
      12-19.
     MAIN SUBJECT: Tourism and Recreation Services
      OTHER SUBJECTS: Nil
     OTHER MAP SHEETS: Nil
13-0089 115B 6034 14024
LAMBERT, H.F.J.
1926 The conquest of Mt. Logan. Geographical Journal 68:
      1-26.
     MAIN SUBJECT: Tourism and Recreation Services
     OTHER SUBJECTS: Nil
      OTHER MAP SHEETS: Nil
13-0090 115B 6034 14024
MONK, D.
1958 The east ridge of Mt. Logan. Canadian Alpine Journal
      41:17-23.
     MAIN SUBJECT: Tourism and Recreation Services
      OTHER SUBJECTS: Nil
      OTHER MAP SHEETS: Nil
13-0091 115B 6034 14024
PFISTERER, W.
1973 High altitude camp, Mt. Logan, 1972. Unpublished.
      Canada, Dept. of Indian Affairs and Northern Development,
      Parks Branch, Ottawa.
                   Tourism and Recreation Services
     MAIN SUBJECT:
      OTHER SUBJECTS: Nil
      OTHER MAP SHEETS: Nil
13-0092 115B 6034 14024
ROBERTS, G.
1958 Mount Logan from the east. Pages 42-47 In The Mountain
      World 1958/1959. New York.
      MAIN SUBJECT: Tourism and Recreation Services
      OTHER SUBJECTS: Nil
      OTHER MAP SHEETS: Nil
```

13-0093 115B 6034 14024 ROSS, K.F. 1958 Mount Logan, east ridge. Sierra Club Bulletin 43(9): 68-70. MAIN SUBJECT: Tourism and Recreation Services OTHER SUBJECTS Nil OTHER MAP SHEETS: Nil 13-0094 115B 6034 14024 ROSS, K.F. 1959 Mount Logan, east peak. Alpine Journal 64(198):54-59. MAIN SUBJECT: Tourism and Recreation Services OTHER SUBJECTS: Nil OTHER MAP SHEETS: Nil 13-0095 115B 6034 14024 SCHMECHEL, D., J. GIVEN 1968 The Catenary Ridge of Logan. American Alpine Journal 16(1):51-55.MAIN SUBJECT: Tourism and Recreation Services OTHER SUBJECTS: Nil OTHER MAP SHEETS: Nil 13-0096 115B 6034 14024 SHIMIZU, K. 1973 Skiing down Mt. Logan, highest peak in Canada. Gakujin, pp. 82-86. MAIN SUBJECT: Tourism and Recreation Services OTHER SUBJECTS: Nil OTHER MAP SHEETS: Nil 13-0097 115B 6034 14024 STENGLE, T.R. 1970 Arctic Institute of North America Project. Canadian Alpine Journal 53:27-28. MAIN SUBJECT: Tourism and Recreation Services OTHER SUBJECTS: Nil OTHER MAP SHEETS: Nil 13-0098 1158 6034 14024 WEBER, S. 1971 Mount Logan on skis. Canadian Alpine Journal 54:92-93. MAIN SUBJECT: Tourism and Recreation Services OTHER SUBJECTS: Nil OTHER MAP SHEETS: Nil

```
13-0099 115B 6020 13941
BRUCE-ROBERTSON, A.
1959 The first ascent of Mt. Vancouver. Canadian Alpine
      Journal 42:1-18.
     MAIN SUBJECT: Tourism and Recreation Services
     OTHER SUBJECTS: Nil
     OTHER MAP SHEETS: Nil
13-0100 115B 6020 13941
McCARTER, R.S.
1949 Attempt on Mt. Vancouver. Harvard Mountaineering
      pp. 78-85.
     MAIN SUBJECT: Tourism and Recreation Services
     OTHER SUBJECTS: Nil
     OTHER MAP SHEETS: Nil
13-0101 115A 6033 13928
ODELL, N.E.
1951 The St. Elias Mountains and the first ascent of Mount
     Vancouver. Canadian Geographical Journal, July, pp. 36-48.
     MAIN SUBJECT: Tourism and Recreation Services
     OTHER SUBJECTS: Nil
     OTHER MAP SHEETS: 115B 115G
13-0102 115B 6017 14056
BERNBAUM, E.
1967 Mount St. Elias - the northwest ridge. Harvard Mount-
     aineering 19:36-44.
     MAIN SUBJECT: Tourism and Recreation Services
     OTHER SUBJECTS: Nil
     OTHER MAP SHEETS: Nil
13-0103 115B 6017 14056
CULBERT, A.
1972 Mount St. Elias. Canadian Alpine Journal 55:4-6.
     MAIN SUBJECT: Tourism and Recreation Services
      OTHER SUBJECTS: Nil
     OTHER MAP SHEETS: Nil
13-0104 115B 6017 14056
EVERETT, B.N.
1965 An earthquake on Mount St. Elias. Harvard Mountaineer-
      ing 17:37-42.
                   Tourism and Recreation Services
     MAIN SUBJECT:
      OTHER SUBJECTS: Nil
      OTHER MAP SHEETS: Nil
```

13-0105 115B 6017 14056 EVERETT, B.N. 1966 The summit of Mount St. Elias. Appalachia 36(1):1-15. MAIN SUBJECT: Tourism and Recreation Services OTHER SUBJECTS: Nil OTHER MAP SHEETS: Nil 13-0106 115B 6017 14056 MILLER, M.M. 1948 First American ascent of Mount St. Elias. National Geographical Magazine 93:229-248. MAIN SUBJECT: Tourism and Recreation Services OTHER SUBJECTS: Nil OTHER MAP SHEETS: Nil 13-0107 115B 6017 14056 RUSSELL, I.C. 1891 An expedition to Mount St. Elias, Alaska. National Geographical Magazine 3:53-203. MAIN SUBJECT: Tourism and Recreation Services OTHER SUBJECTS: Nil OTHER MAP SHEETS: Nil 13-0108 115B 6017 14056 RUSSELL, I.C. 1892 Second expedition to Mount St. Elias. U.S. Secretary of the Interior, Annual Report, 1891-1892, 4(2):7-91. ì MAIN SUBJECT: Tourism and Recreation Services OTHER SUBJECTS: Nil OTHER MAP SHEETS: Nil 13-0109 1158 6017 13907 ALFORD, M.E. 1972 Mount Ulu climb. Pages 63-66 In Hewston, L. (Ed.). 1972 Arctic Winter Games. Yukon Publicity Ltd., Whitehorse. MAIN SUBJECT: Tourism and Recreation Services OTHER SUBJECTS: Nil OTHER MAP SHEETS: Nil 13-0110 115B 6017 13902 ALFORD, M.E. 1972 Winter climb. North 19(4):20-24. MAIN SUBJECT: Tourism and Recreation Services OTHER SUBJECTS: Nil OTHER MAP SHEETS: Nil

```
13-0111 115B 6020 13858
BATES, R.H.
1936 The Yukon expedition. American Alpine Journal 2:427-438.
     MAIN SUBJECT: Tourism and Recreation Services
     OTHER SUBJECTS: Nil
     OTHER MAP SHEETS: Nil
13-0112 115B 6020 13858
CRAIG, J.
1966 Mount Kennedy trip, S.W. Yukon, 1965. Canadian Alpine
      Journal 49:56-62.
     MAIN SUBJECT: Tourism and Recreation Services
     OTHER SUBJECTS: Nil
     OTHER MAP SHEETS: Nil
13-0113 115B 6020 13858
HENRY, J.L.
1965 Mount Kennedy. American Alpine Journal 14(2):434.
     MAIN SUBJECT: Tourism and Recreation Services
     OTHER SUBJECTS: Nil
     OTHER MAP SHEETS: Nil
13-0114 115B 6020 13858
SWAN, B.F.
1965 The first ascent of Mount Kennedy. Appalachia 35(3):
      545-556.
     MAIN SUBJECT: Tourism and Recreation Services
     OTHER SUBJECTS: Nil
     OTHER MAP SHEETS: Nil
13-0115 115B 6020 13858
WASHBURN, H.B., et al.
1965 Canada's Mount Kennedy. National Geographic Magazine
      128:1-33.
     MAIN SUBJECT: Tourism and Recreation Services
      OTHER SUBJECTS: Nil
     OTHER MAP SHEETS: Nil
13-0116 115B 6020 13858
WASHBURN, B.
1966 First ascent of Mount Kennedy and second ascent of Mount
      Hubbard. American Alpine Journal 15(1):93-97.
      MAIN SUBJECT: Tourism and Recreation Services
      OTHER SUBJECTS: Nil
      OTHER MAP SHEETS: Nil
```

13-0117 115B 6020 13904 BATES, R.H. 1952 Mount Hubbard and Mount Alverstone. American Alpine Journal 8:227-236. MAIN SUBJECT: Tourism and Recreation Services OTHER SUBJECTS: Nil OTHER MAP SHEETS: Nil 13-0118 115B 6020 13904 CLIFFORD, N.R. 1952 First ascents of Mount Hubbard and Mount Alverstone. Canadian Alpine Journal 35:5-11. MAIN SUBJECT: Tourism and Recreation Services OTHER SUBJECTS: Nil OTHER MAP SHEETS: Nil 13-0119 115B 6037 14011 MILLER, T. 1954 A summer in the St. Elias Range. Canadian Alpine Journal 37:34-39. MAIN SUBJECT: Tourism and Recreation Services OTHER SUBJECTS: Nil OTHER MAP SHEETS: Nil 13-0120 115B 6037 14011 MONK, D., G. WALLERSTEIN 1962 The first ascent of Mount McArthur. American Alpine Journal 13(1):43-48. MAIN SUBJECT: Tourism and Recreation Services OTHER SUBJECTS: Nil OTHER MAP SHEETS: Nil 13-0121 115B 6035 14039 REYNOLDS, G. 1953 The King peak - Yukon expedition, 1952. Canadian Alpine Journal 36:20-39. MAIN SUBJECT: Tourism and Recreation Services OTHER SUBJECTS: Nil OTHER MAP SHEETS: Nil 13-0122 115B 6035 14039 SCHOENING, P.K. 1953 King peak - Yukon expeditions, 1952. American Alpine Journal 8:416-423. MAIN SUBJECT: Tourism and Recreation Services OTHER SUBJECTS: Nil OTHER MAP SHEETS: Nil

13-0123 115B 6035 14039 YEASTING, B., B. NIENDORFF 1952 King peak - Yukon expedition, 1952. The Mountaineer, December 15, pp. 41-46. MAIN SUBJECT: Tourism and Recreation Services OTHER SUBJECTS: Nil OTHER MAP SHEETS: Nil 13-0124 115G 6116 14053 DAVIS, W.E. 1958 Climbs in the northern St. Elias range. Canadian Alpine Journal 41:24-29. MAIN SUBJECT: Tourism and Recreation Services OTHER SUBJECTS: Nil OTHER MAP SHEETS: Nil 13-0125 115G 6115 14053 ORTENBURGER, L. 1957 Climbs and expeditions, northern St. Elias range. American Alpine Journal 10(2):151-152. MAIN SUBJECT: Tourism and Recreation Services OTHER SUBJECTS: Nil OTHER MAP SHEETS: Nil 13-0126 115G 6116 14053 SUTHERLAND, J. 1958 St. Elias range. Sierra Club Bulletin 43(9):70-71. MAIN SUBJECT: Tourism and Recreation Services OTHER SUBJECTS: Nil OTHER MAP SHEETS: Nil 13-0127 115G 6114 14030 WOOD, W.A. 1936 The Wood Yukon expedition of 1935; an experiment in photographic mapping. Geographical Review 26:228-246. MAIN SUBJECT: Tourism and Recreation Services OTHER SUBJECTS: Nil OTHER MAP SHEETS: Nil 13-0128 115G 6114 14030 WOOD, W.A. 1940 An attempt on Mount Wood, St. Elias range. American Alpine Journal 4(1):1-8. MAIN SUBJECT: Tourism and Recreation Services OTHER SUBJECTS: Nil OTHER MAP SHEETS: Nil

13-0129 115G 6114 14030 WOOD, W.A. 1942 Parachutes in the St. Elias range. American Alpine Journal 4(3):341-347. MAIN SUBJECT: Tourism and Recreation Services OTHER SUBJECTS: Nil OTHER MAP SHEETS: Nil 13-0130 115G 6114 14030 WOOD, W.A. 1942 The parachuting of expedition supplies; an experiment by the Wood Yukon expedition of 1941. Geographical Review 32(1):36-55. MAIN SUBJECT: Tourism and Recreation Services OTHER SUBJECTS: Nil OTHER MAP SHEETS: Nil 13-0131 115G 6101 14028 WASHBURN, H.B. 1938 Conquest of Mount Lucania. Canadian Geographical Journal, Oct., pp. 164-179. MAIN SUBJECT: Tourism and Recreation Services OTHER SUBJECTS: Nil OTHER MAP SHEETS: Nil 13-0132 115G 6101 14028 WASHBURN, H.B. 1938 The ascent of Mount Lucania. American Alpine Journal, pp. 119-126. MAIN SUBJECT: Tourism and Recreation Services OTHER SUBJECTS: Nil OTHER MAP SHEETS: Nil 13-0133 115G 6106 14023 WOOD, W.A. 1936 The ascent of Mount Steele. Alpine Journal, pp. 81-85. MAIN SUBJECT: Tourism and Recreation Services OTHER SUBJECTS: Nil OTHER MAP SHEETS: Nil 13-0134 105H 6145 12838 BANKS, M.E.B. 1964 Go north, old man. Geographical Magazine 36(12):710-717. MAIN SUBJECT: Tourism and Recreation Services OTHER SUBJECTS: Nil OTHER MAP SHEETS: Nil

```
13-0135 105H 6145 12838
BANKS, M.E.B.
1966 Two North American expeditions. Alpine Journal 71(312):
     19-25.
     MAIN SUBJECT: Tourism and Recreation Services
     OTHER SUBJECTS: Nil
     OTHER MAP SHEETS: Nil
13-0136 105H 6145 12838
BUCKINGHAM, W.J.
1961 The Logan Mountains. American Alpine Journal, pp. 306-
      318.
     MAIN SUBJECT: Tourism and Recreation Services
      OTHER SUBJECTS: Nil
      OTHER MAP SHEETS: Nil
                                    1
13-0137 105H 6145 12838
FORD, P.
1972 The southern Logans. Canadian Alpine Journal 55:37-
      38.
     MAIN SUBJECT: Tourism and Recreation Services
     OTHER SUBJECTS: Nil
     OTHER MAP SHEETS: Nil
13-0138 095D 6232 14100
BELL, J.H. (EDITOR)
1972 The Northwest travelguide. 27th Edition. Published
     by Travelina Ltd., Vancouver, B.C.
     MAIN SUBJECT: Tourism and Recreation Services
      OTHER SUBJECTS: Nil
     OTHER MAP SHEETS: 105A 105B 105C 105D 115A 115B 115G
                         115J
13-0139 095D 6405 14100
HENNING, R.
     The Milepost, All-the-North Travel Guide. Issued an-
n.d.
      nually. Juneau, Alaska.
     MAIN SUBJECT: Tourism and Recreation Services
      OTHER SUBJECTS: Transportation
                        105B 105C 105D 105E 105F 105G 105H
      OTHER MAP SHEETS:
                         105K 105L 115A 115B 115G 115H 115I
                         115J 1150 115P 116B
```

```
13-0140 095D 6232 14100
SABINA, A.P.
1973 Rocks and minerals for the collector: the Alaska
     Highway, Dawson Creek, B.C. to Yukon/Alaska border.
      Geological Survey of Canada, Paper 72-32.
     MAIN SUBJECT: Tourism and Recreation Services
     OTHER SUBJECTS: Bedrock Geology/Quaternary Geoscience
     OTHER MAP SHEETS: 105A 105B 105C 105D 115A 115B 115G
                        115J
13-0141
VOID
13-0142
VOID
13-0143 105D 6043 13504
EPEC CONSULTING LTD.
1972 A report on parks and recreation in the City of White-
      horse, fulfilling a present and future role in the
     metropolitan area. Edmonton, Alta. 82 pp.
     MAIN SUBJECT: Tourism and Recreation Services
      OTHER SUBJECTS: Settlement Patterns
      OTHER MAP SHEETS: Nil
13-0144 105D 6043 13504
YUKON TERRITORY, TOURISM AND INFORMATION BRANCH
1974 Hotel and motel accommodation for Whitehorse. Yukon
      Territory, Dept. of Tourism, Conservation and Informa-
     tion Services, Tourism and Information Branch.
     MAIN SUBJET: Tourism and Recreation Services
     OTHER SUBJECTS: Nil
     OTHER MAP SHEETS: Nil
13-0145
VOID
13-0146 116B 6404 13925
LOTZ, J.R.
1962 Dawson City, Yukon Territory, a study of the planning
      and community needs involved in the 1962 Dawson City
      festival. Canada, Dept. of Northern Affairs and Natural
      Resources, Industrial Division, Ottawa. 56 pp.
     MAIN SUBJECT: Tourism and Recreation Services
      OTHER SUBJECTS: Nil
      OTHER MAP SHEETS: Nil
13-0147 ALL 6940 14100
SCACE & ASSOCIATES LTD.
1975 The Kluane National Park area an initial bibliography.
      Prepared for Dept. of Indian and Northern Affairs,
      Parks Canada. Calgary, Alberta.
     MAIN SUBJECT: Tourism and Recreation Services
      OTHER SUBJECTS: Nil
      OTHER MAP SHEETS: ALL
```

13-0148 VOID 13-0149 105C 6031 13420 BAKER, M.W. 1971 Preliminary evaluation of the direction for tourist and recreation development planning in the Tagish, Bennett, Atlin and Marsh Lake area of the Yukon. MAIN SUBJECT: Tourism and Recreation Services OTHER SUBJECTS: Settlement Patterns OTHER MAP SHEETS: 105D 13-0150 117D 6933 13854 SYNERGY WEST LTD. 1974 Herschel Island: evaluation study. Yukon Territorial Government, Herschel Island Study Committee. Whitehorse. MAIN SUBJECT: Tourism and Recreation Services OTHER SUBJECTS: Nil OTHER MAP SHEETS: Nil 13-0151 115G 6120 13920 THEBERGE, J.B., S. OOSENBURG 1975 Yukon's Burwash uplands. The need for inclusion in Kluane National Park. National and Provincial Parks Association of Canada; Canadian Nature Federation; and, the Federation of Ontario Naturalists. 16 pp. MAIN SUBJECT: Tourism and Recreation Services OTHER SUBJECTS: Nil OTHER MAP SHEETS: Nil 13-0152 115B 6100 13800 FICKEISEN, F. 1962 Women in the St. Elias. Canadian Alpine Journal 45: 68-74. MAIN SUBJECT: Tourism and Recreation Services OTHER SUBJECTS: Nil OTHER MAP SHEETS: Nil 13-0153 115B 6043 13852 WHEELER, J.O. 1955 Kaskawulsh group, Yukon Territory. American Alpine Journal 9(2):165-166. MAIN SUBJECT: Tourism and Recreation Services OTHER SUBJECTS: Nil OTHER MAP SHEETS: 115G

13-0154 VOID 13-0155 105K 6252 13554 BENNETT, J. Five hundred miles on Canadian wilderness waters. n.d. Unpublished typescript. Whitehorse, Y.T. MAIN SUBJECT: Tourism and Recreation Services OTHER SUBJECTS: Nil OTHER MAP SHEETS: 105L 105M 105N 13-0156 106E 6700 13500 GREGG, J.L., L. HUMMERT 1969 Log of a journey down Blackstone and Peel River to Fort MacPherson. Unpublished typescript. Whitehorse, Y.T. MAIN SUBJECT: Tourism and Recreation Services OTHER SUBJECTS: Nil OTHER MAP SHEETS: 106K 106L 116B 116G 116H 13-0157 1160 6743 13627 INNES-TAYLOR, A. n.d. Yukon Territory canoe trip Fort MacPherson to Fort Yukon. Unpublished typescript. Whitehorse, Y.T. MAIN SUBJECT: Tourism and Recreation Services OTHER SUBJECTS: Nil OTHER MAP SHEETS: 116P 13-0158 1160 6940 14100 ISAAK, R.C. 1974 Impact on the options for outdoor recreation in the Mackenzie Valley and northern Yukon. Chap. 9 In Research Reports. Environmental impact assessment of the portion of the Mackenzie gas pipeline from Alaska to Alberta, Vol. IV. Environment Protection Board, Winnipeg, Manitoba. MAIN SUBJECT: Tourism and Recreation Services OTHER SUBJECTS: Nil OTHER MAP SHEETS: 116P 117A 117C 117D 13-0159 1160 6742 13620 MORSE, E.W. The Rat-Bell-McDougall Pass canoe trip. Arctic 1968 Circular 17(3-5):36-43. MAIN SUBJECT: Tourism and Recreation Services OTHER SUBJECTS: Nil OTHER MAP SHEETS: 116P

.....

13-0160 105D 6440 14100 ALASKA MAGAZINE (EDITORS) 1975 A boater's guide to the Upper Yukon River. Carcross, Yukon to Fort Yukon, Alaska. Alaska Northwest Publishing Company, Anchorage, Alaska. 66 pp. MAIN SUBJECT: Tourism and Recreation Services OTHER SUBJECTS: Nil OTHER MAP SHEETS: 105E 105L 115I 115J 1150 116B 13-0161 105D 6404 13925 BATCHELOR, B.T. 1975 Yukon channel charts. Sternwheeler-style strip maps of the historic Yukon River. Yukon Territory, Dept. of Tourism, Conservation and Information Services, Tourism and Information Branch, Whitehorse. 55 pp. MAIN SUBJECT: Tourism and Recreation Services OTHER SUBJECTS: Nil OTHER MAP SHEETS: 105E 105L 115I 115J 1150 116B 13-0162 105D 6440 14100 CANTIN, E. 1973 Yukon summer. San Francisco, Chronicle Books. MAIN SUBJECT: Tourism and Recreation Services 198 pp. OTHER SUBJECTS: Nil OTHER MAP SHEETS: 105E 105L 115I 115J 1150 116B 13-0163 105D 6440 14100 DeHART, D., A. DeHART 1971 A guide of the Yukon River. Cheyenne Lithographers Inc., Cheyenne, Wyoming. 47 pp. MAIN SUBJECT: Tourism and Recreation Services OTHER SUBJECTS: Nil OTHER MAP SHEETS: 105E 105L 115I 115J 1150 116B 13-0164 105D 6404 13925 FERRELL, E. 1964 Down the river trail of '98 in a modern canoe. Beaver, Outfit 295:48-54. MAIN SUBJECT: Tourism and Recreation Services OTHER SUBJECTS: Nil OTHER MAP SHEETS: 105E 105L 115I 115J 1150 116B 13-0165 105D 6404 13925 FERRELL, E. 1962 Down the gold-rush river. Alaska Sportsman 28(7):22-25. MAIN SUBJECT: Tourism and Recreation Services OTHER SUBJECTS: Nil OTHER MAP SHEETS: 105E 105L 115I 115J 1150 116B

-13-0166 105D 6404 14100 GIBB, W.K. 1934 Eight hundred miles on the Yukon. Canadian Geographical Journal, March, pp. 122-134. MAIN SUBJECT: Tourism and Recreation Services OTHER SUBJECTS: Historic Resources OTHER MAP SHEETS: 105E 105L 115I 115J 1150 116B 13-0167 105D 6404 13925 KNOX, R., W. KNOX 1972 Klondike International Park - now a reality? B.C. Outdoors 28(1):32-37. MAIN SUBJECT: Tourism and Recreation Services OTHER SUBJECTS: Historic Resources OTHER MAP SHEETS: 105E 105L 115I 115J 1150 116B 13-0168 105D 6440 14100 STEWART, E. 1913 Down the Mackenzie and up the Yukon in 1906. New York, John Lane. 270 pp. MAIN SUBJECT: Tourism and Recreation Services 1: OTHER SUBJECTS: Historic Resources - OTHER MAP SHEETS: 105E 105L 115I 115J 1150 116B 13-0169 105D 6440 14100 STUCK, H. 1917 Voyages on the Yukon and its tributaries. New York, Charles Scribner's Sons. 397 pp. MAIN SUBJECT: Tourism and Recreation Services OTHER SUBJECTS: Historic Resources OTHER MAP SHEETS: 105E 105L 115I 115J 1150 116B 13-0170 105D 6440 14100 WOOD, G.H. 1951 Squaws along the Yukon. National Geographic Magazine 112(8):245-265. MAIN SUBJECT: Tourism and Recreation Services OTHER SUBJECTS: Nil OTHER MAP SHEETS: 105E 105L 115I 115J 1150 116B 13-0171 105D 6347 13945 ROUDENBUSH, M. ١ 1964 Down the Yukon by canoe. Alaska Sportsman 30(8):40-43. MAIN SUBJECT: Tourism and Recreation Services OTHER SUBJECTS: Nil OTHER MAP SHEETS: 105E 105L 115I 115J 1150 116B

13-0172 105C 6014 13234 DONALDSON. I. 1971 A report on the Nisutlin River, Yukon Territory. Wild Rivers Survey - 1971. Unpublished report. Canada, Dept. of Indian Affairs and Northern Development, National Parks Service - Planning, National and Historic Parks Branch. Ottawa. MAIN SUBJECT: Tourism and Recreation Services OTHER SUBJECTS: Nil OTHER MAP SHEETS: 105F 13-0173 105F 6247 13720 DONALDSON, I. 1971 A report on the Pelly River, Yukon Territory. Wild Rivers Survey - 1971. Unpublished report. Canada, Dept. of Indian Affairs and Northern Development, National Parks Service - Planning, National and Historic Parks Branch, Ottawa. MAIN SUBJECT: Tourism and Recreation Services OTHER SUBJECTS: Nil OTHER MAP SHEETS: 105K 105L 115I 13-0174 105J 6159 13226 DONALDSON, I. 1971 Ross River report. Wild Rivers Survey - 1971. Unpublished report. Canada, Dept. of Indian Affairs and Northern Development, National Parks Service - Planning, National and Historic Parks Branch, Ottawa. MAIN SUBJECT: Tourism and Recreation Services OTHER SUBJECTS: Nil OTHER MAP SHEETS: 105K 13-0175 105J 6252 13554 DONALDSON, I. 1971 A report on the Macmillan River, Yukon Territory. Wild Rivers Survey - 1971. Canada, Department of Indian Affairs and Northern Development, National Parks Service -Planning, National and Historic Parks Branch, Ottawa. MAIN SUBJECT: Tourism and Recreation Services OTHER SUBJECTS: Nil OTHER MAP SHEETS: 105L 105M 105N 13-0176 106E 6552 13715 DONALDSON, I. 1971 A report on the Ogilvie and Peel Rivers. Wild Rivers Survey - 1971. Unpublished report. Canada, Dept. of Indian Affairs and Northern Development, National Parks Service - Planning, National and Historic Parks Branch, Ottawa. MAIN SUBJECT: Tourism and Recreation Services OTHER SUBJECTS: Nil OTHER MAP SHEETS: 106K 106L 116G 116H

13-0177 105C 6030 13319 DONALDSON, I. 1971 A report on the Teslin River, Yukon Territory. Wild Rivers Survey - 1971. Unpublished report. Canada, Department of Indian Affairs and Northern Development, National Parks Service - Planning, National and Historic Parks Branch, Ottawa. MAIN SUBJECT: Tourism and Recreation Services OTHER SUBJECTS: Nil OTHER MAP SHEETS: 105D 105E 13-0178 105C 6031 13420 DONALDSON, I. 1971 A report on the Chilkoot Trail, Bennett Lakes, Nares Lake, Tagish Lake, Atlin Lake, and Marsh Lakes, Yukon Territory. Wild Rivers Survey - 1971. Unpublished report. Canada, Dept. of Indian Affairs and Northern Development, National Parks Service - Planning, National and Historic Parks Branch, Ottawa. MAIN SUBJECT: Tourism and Recreation Services OTHER SUBJECTS: Nil OTHER MAP SHEETS: 105D 13-0179 1160 6718 13748 DONALDSON, I. 1971 A report on the Bell and Porcupine Rivers, Yukon Territory. Wild Rivers Survey - 1971. Unpublished report. Canada, Dept. of Indian Affairs and Northern Development, National Parks Service - Planning, National and Historic Parks Branch, Ottawa. MAIN SUBJECT: Tourism and Recreation Services OTHER SUBJECTS: Nil OTHER MAP SHEETS: 116P 13-0180 105M 6319 13926 DONALDSON, I. 1971 A report on the Stewart River, Yukon Territory. Wild Rivers Survey - 1971. Unpublished report. Canada, Dept. of Indian Affairs and Northern Development, National Parks Service - Planning, National and Historic Parks Branch, Ottawa. MAIN SUBJECT: Tourism and Recreation Services OTHER SUBJECTS: Nil OTHER MAP SHEETS: 105N 1150 115P

13-0181 115G 6311 13936 DONALDSON, I. 1971 White River report, Yukon Territory. Wild Rivers Survey - 1971. Canada, Dept. of Indian Affairs and Northern Development, National Parks Service - Planning, National and Historic Parks Branch, Ottawa. MAIN SUBJECT: Tourism and Recreation Services OTHER SUBJECTS: Nil OTHER MAP SHEETS: 115J 1150 13-0182 105E 6153 13455 DONALDSON, I. 1971 A report on the Big Salmon River, Yukon Territory. Wild Rivers Survey - 1971. Unpublished report. Canada, Dept. of Indian Affairs and Northern Development, National Parks Service - Planning, National and Historic Parks Branch, Ottawa. MAIN SUBJECT: Tourism and Recreation Services OTHER SUBJECTS: Nil OTHER MAP SHEETS: 105F 13-0183 1150 6403 13926 DONALDSON, I. 1971 A report on the Klondike and North Klondike Rivers, Yukon Territory. Wild Rivers Survey - 1971. Unpublished report. Canada, Dept. of Indian Affairs and Northern Development, National Parks Service - Planning, National and Historic Parks Branch, Ottawa. MAIN SUBJECT: Tourism and Recreation Services OTHER SUBJECTS: Nil OTHER MAP SHEETS: 116B 13-0184 105D 6440 14100 DONALDSON, I. 1971 A report on the Yukon River, Yukon Territory. Wild Rivers Survey - 1971. Unpublished report. Canada, Dept. of Indian Affairs and Northern Development, National Parks Service - Planning, National and Historic Parks Branch, Ottawa. MAIN SUBJECT: Tourism and Recreation Services OTHER SUBJECTS: Nil OTHER MAP SHEETS: 105E 105L 115I 115J 1150 116B

```
13-0185 1150 6402 14031
DONALDSON, I.
1971 Sixty Mile River report. Wild Rivers Survey - 1971.
      Unpublished report. Canada, Dept. of Indian Affairs
      and Northern Development, National Parks Service -
      Planning, National and Historic Parks Branch, Ottawa.
      MAIN SUBJECT: Tourism and Recreation Services
      OTHER SUBJECTS: Nil
      OTHER MAP SHEETS: 116B
13-0186 117B 6937 13930
DONALDSON, I.
1972 The Firth River - a descriptive report. Unpublished
      report. Canada, Dept. of Indian Affairs and Northern
      Development, National Parks Service - Planning, National
      and Historic Parks Branch, Ottawa.
      MAIN SUBJECT: Tourism and Recreation Services
      OTHER SUBJECTS: Nil
      OTHER MAP SHEETS: 117C 117D
13-0187
VOID
13-0188 ALL 6940 14100
ALASKA INDUSTRY
1972 Visitors to the Yukon apparently enjoy camping out.
      Alaska Industry 4(2):30.
      MAIN SUBJECT: Tourism and Recreation Services
      OTHER SUBJECTS: Nil
      OTHER MAP SHEETS: ALL
13-0189 ALL 6940 14100
ALASKA VISITORS ASSOCIATION
n.d. Alaska-Yukon travel manual. Issued annually. North-
      west Publishing Company, Anchorage, Alaska.
      MAIN SUBJECT: Tourism and Recreation Services
      OTHER SUBJECTS: Nil
      OTHER MAP SHEETS: ALL
```

13-0190 ALL 6940 14100 BROOKS, L. 1963 National Parks - their implications to Canada and the Yukon. Paper presented at the 1st Northern Resources Conference, March 20-22, 1963, Whitehorse. 7 pp. MAIN SUBJECT: Tourism and Recreation Services OTHER SUBJECTS: Nil OTHER MAP SHEETS: ALL 13-0191 VOID 13-0192 ALL 6940 14100 CANADA, NATIONAL AND HISTORIC PARKS BRANCH n.d. National Parks policy. Canada, Dept. of Indian Affairs and Northern Development, National and Historic Parks Branch, Ottawa. 21 pp. MAIN SUBJECT: Tourism and Recreation Services OTHER SUBJECTS: Nil OTHER MAP SHEETS: ALL 13-0193 ALL 6940 14100 ECROYD. L.G. 1972 Tourism and the Yukon. Pages 26-28 In At the Crossroads. Proceedings, Fourth Northern Resources Conference, Whitehorse. Yukon Chamber of Mines and Whitehorse Chamber of Commerce, Whitehorse. MAIN SUBJECT: Tourism and Recreation Services OTHER SUBJECTS: Nil OTHER MAP SHEETS: ALL 13-0194 ALL 6940 14100 FLETCHER, T.R.G. 1975 Socio-economic impact of tourism. Pages 93-96 In Proceedings of the Fifth Northern Resources Conference, October 22-24, 1975, Whitehorse. Printed by the Yukon Press, Whitehorse. MAIN SUBJECT: Tourism and Recreation Services OTHER SUBJECTS: Nil OTHER MAP SHEETS: ALL

13-0195 ALL 6940 14100 FRISKE, K.F. 1963 Tourism - the Yukon and Alaska. Paper presented at the First Northern Resources Conference, March 22-24, 1963, Whitehorse. 4 pp. MAIN SUBJECT: Tourism and Recreation Services OTHER SUBJECTS: Nil OTHER MAP SHEETS: ALL 13-0196 ALL 6940 14100 FULLER, W.A. 1958 The management of recreational resources in Yukon Territory. Canada, Dept. of the Environment, Canadian Wildlife Service, CWSC705. MAIN SUBJECT: Tourism and Recreation Services OTHER SUBJECTS: Nil OTHER MAP SHEETS: ALL 13-0197 ALL 6940 14100 GRAHAM, R.D. 1972 Yukon tourism, 1972, annual report: a review of the Yukon travel industry, 1962-1972. Yukon Territory, Dept. of Tourism, Conservation and Information Services, Tourism and Information Branch. 19 pp. MAIN SUBJECT: Tourism and Recreation Services OTHER SUBJECTS: Nil OTHER MAP SHEETS: ALL 13-0198 ALL 6940 14100 GRAHAM, G. 1972 Wilderness view. Pages 63-66 In At the Crossroads. Proceedings of the Fourth Northern Resources Conference, Whitehorse, 1972. Yukon Chamber of Mines and Whitehorse Chamber of Commerce, Whitehorse. MAIN SUBJECT: Tourism and Recreation Services OTHER SUBJECTS: Nil OTHER MAP SHEETS: ALL 13-0199 ALL 6940 14100 HUTTON, D.A. 1975 Territorial parks. Pages 97-99 In Proceedings of the Fifth Northern Resources Conference, October 22-24, 1975, Whitehorse. Printed by Yukon Press, Whitehorse. MAIN SUBJECT: Tourism and Recreation Services OTHER SUBJECTS: Nil OTHER MAP SHEETS: ALL

13-0200 ALL 6940 14100 JACOBIN, L. Guide to Alaska and the Yukon. Issued annually. n.d. Guide to Alaska Inc., Anchorage, Alaska. 280 pp. MAIN SUBJECT: Tourism and Recreation Services OTHER SUBJECTS: Nil OTHER MAP SHEETS: ALL 13-0201 ALL 6940 14100 LAKA, M. 1971 A preliminary study of development and promotion of package tours in the Yukon Territory. Yukon House, Vancouver. MAIN SUBJECT: Tourism and Recreation Services OTHER SUBJECTS: Nil OTHER MAP SHEETS: ALL 13-0202 ALL 6940 14100 MINTER, R. 1969 The development of the Yukon's tourist industry. In The Developing North. Transactions of the Third Northern Resources Conference, April 1969, Whitehorse. 24 pp. MAIN SUBJECT: Tourism and Recreation Services OTHER SUBJECTS: Nil OTHER MAP SHEETS: ALL 13-0203 ALL 6940 14100 MITTON, R.L. 1974 A proposal for the establishment of a Yukon Territorial parks system. Yukon Territory, Dept. of Tourism, Conservation and Information, Tourism and Information Branch, Whitehorse. MAIN SUBJECT: Tourism and Recreation Services OTHER SUBJECTS: Nil OTHER MAP SHEETS: ALL 13-0204 ALL 6940 14100 PARSONS, G.F. 1965 Yukon travel survey, 1963. Canada, Dept. of Northern Affairs and Natural Resources, Northern Co-ordination and Research Centre. Yukon Research Project Series No. 3. 70 pp. MAIN SUBJECT: Tourism and Recreation Services OTHER SUBJECTS: Nil OTHER MAP SHEETS: ALL

13-0205 ALL 6940 14100 SYNERGY WEST LTD. 1974 An overview of tourism in the Yukon Territory. Yukon Territory, Dept. of Tourism, Conservation and Information Services, Tourism and Information Branch, Whitehorse. 19 pp. MAIN SUBJECT: Tourism and Recreation Services OTHER SUBJECTS: Historic Resources OTHER MAP SHEETS: ALL 13-0206 ALL 6940 14100 SYNERGY WEST LTD. 1974 A study of the highway lodge system, Yukon Territory. Yukon Territory, Dept. of Tourism, Conservation and Information Services, Tourism and Information Branch, Whitehorse. 34 pp. MAIN SUBJECT: Tourism and Recreation Services OTHER SUBJECTS: Nil OTHER MAP SHEETS: ALL 13-0207 ALL 6940 14100 YUKON TERRITORY, TOURISM AND INFORMATION BRANCH 1974 Yukon tourism, 1974. Industry highlights. Yukon Territory, Dept. of Tourism, Conservation and Information Services, Tourism and Information Branch, Whitehorse. 6 pp. MAIN SUBJECT: Tourism and Recreation Services OTHER SUBJECTS: Nil OTHER MAP SHEETS: ALL 13-0208 ALL 6940 14100 YUKON TERRITORY, TOURISM AND INFORMATION BRANCH 1974 Report of the Tourism and Information Branch. Yukon Territory, Dept. of Tourism, Conservation and Information Services, Tourism and Information Branch, Whitehorse. 57 pp. MAIN SUBJECT: Tourism and Recreation Services OTHER SUBJECTS: Nil OTHER MAP SHEETS: ALL 13-0209 ALL 6940 14100 YUKON TERRITORY, TOURISM AND INFORMATION BRANCH Tourism industry planning workshop. Precis of the 1975 Proceedings, Cortino Lodge, Yukon, Sept. 24-27, 1975. Sponsored by Yukon Territory, Dept. of Tourism, Conservation and Information Services, Tourism and Information Branch, Whitehorse. 14 pp. MAIN SUBJECT: Tourism and Recreation Services OTHER SUBJECTS: Nil OTHER MAP SHEETS: ALL

13-0210 ALL 6940 14100 YUKON TERRITORY, TOURISM AND INFORMATION BRANCH n.d. Yukon canoe travel. Yukon Territory, Dept. of Tourism, Conservation and Information Services, Tourism and Information Branch, Whitehorse. MAIN SUBJECT: Tourism and Recreation Services OTHER SUBJECTS: Nil OTHER MAP SHEETS: ALL 13-0211 ALL 6940 14100 YUKON TERRITORY, DEPT. OF TRAVEL AND PUBLICITY 1962 A survey of the tourist industry of the Yukon Territory. Yukon Territory, Dept. of Travel and Publicity, Whitehorse. 14 pp. MAIN SUBJECT: Tourism and Recreation Services OTHER SUBJECTS: Nil OTHER MAP SHEETS: ALL 13-0212 ALL 6940 14100 YUKON TERRITORY, DEPT. OF TRAVEL AND PUBLICITY 1968 External and internal influences on travel patterns and travel volumes in the Yukon. Yukon Territory, Dept. of Travel and Publicity, Whitehorse. 8 pp. MAIN SUBJECT: Tourism and Recreation Services OTHER SUBJECTS: Nil OTHER MAP SHEETS: ALL 13-0213 ALL 6940 14100 YUKON TERRITORY, DEPT. OF TRAVEL AND PUBLICITY 1965 The tourist industry in the Yukon Territory. Paper prepared for the Tourist Committee of the Senate of Canada, July, 1965. 14 pp. MAIN SUBJECT: Tourism and Recreation Services OTHER SUBJECTS: Nil OTHER MAP SHEETS: ALL 13-0214 ALL 6940 14100 CANADA, NATIONAL AND HISTORIC PARKS BRANCH 1972 Wild Rivers Survey, 1971. Quantitative comparison of river landscapes. Canada, Dept. of Indian Affairs and Northern Development, Planning Division, National and Historic Parks Branch. 29 pp. MAIN SUBJECT: Tourism and Recreation Services OTHER SUBJECTS: Nil OTHER MAP SHEETS: ALL

13-0215 115B 6034 14024 GRAY, G.W. 1971 Body fluid investigations - Mount Logan. Paper presented at Symposium on the Natural and Physiological Environment of the St. Elias Mountains, Alaska and Yukon. Ann Arbor, Michigan. MAIN SUBJECT: Tourism and Recreation Services OTHER SUBJECTS: Nil OTHER MAP SHEETS: Nil 13-0216 115B 6034 14024 HANCOCK, L. 1975 Medical research at 17,400 feet. Canadian Geographical Journal 90(3):4-11. MAIN SUBJECT: Tourism and Recreation Services OTHER SUBJECTS: Nil OTHER MAP SHEETS: Nil 13-0217 115B 6034 14024 ARCTIC INSTITUTE OF NORTH AMERICA 1970 Studies of human physiology at 17,500 feet in mountain environment. Arctic Institute of North America, Montreal. 20 pp. MAIN SUBJECT: Tourism and Recreation Services OTHER SUBJECTS: Nil OTHER MAP SHEETS: Nil

TRANSPORTATION

YUKON LAND AND RESOURCE INVENTORY

BIBLIOGRAPHIC INDEX BOOK

SUBJECT CATEGORY 16 TRANSPORTATION

GOVERNMENT OF THE YUKON TERRITORY

Canada Copyrights Reserved 1977

16-0001 105D 6043 13503 CAMPBELL, C. 1902 The White Pass and Yukon route to the golden north. Press of the Trade Register. 80 pp. MAIN SUBJECT: Transportation OTHER SUBJECTS: Historic Resources OTHER MAP SHEETS: Nil 16-0002 105D 6043 13503 CORY, T. n.d. The White Pass and Yukon route, the scenic railway of the world. 144 pp. ca. 1901. MAIN SUBJECT: Transportation **OTHER SUBJECTS:** Historic Resources OTHER MAP SHEETS: Nil 16-0003 105D 6043 13503 CROFFUT, W.A. 1900 A railroad to the Yukon. Leslie's Monthly 49:645-657. MAIN SUBJECT: Transportation OTHER SUBJECTS: Historic Resources OTHER MAP SHEETS: Nil 16-0004 105D 6043 13503 DIESEL POWER 1957 Winterized locomotive is match for Yukon weather. Diesel Power, March, pp. 37. MAIN SUBJECT: Transportation OTHER SUBJECTS: Nil OTHER MAP SHEETS: Nil 16-0005 105D 6043 13503 FRIGGENS, P. 1973 Happy days for the Gold Rush Railway. Readers' Digest 102(69):112-117. MAIN SUBJECT: Transportation OTHER SUBJECTS: Historic Resources OTHER MAP SHEETS: Nil 16-0006 105D 6043 13503 HAUCK, C.W., R.W. RICHARDSON (EDITORS) 1966 An all-steam roster: locomotives of the White Pass and Yukon route. Colorado Annual, 1966, pp. 12-16. MAIN SUBJECT: Transportation OTHER SUBJECTS: Historic Resources OTHER MAP SHEETS: Nil

```
16-0007 105D 6043 13503
KNOX, R.G.
1969 The little railroad that could make a profit. Alaska
      Industry 1(1):16-19, 51-56.
      MAIN SUBJECT: Transportation
      OTHER SUBJECTS: Settlement Patterns
      OTHER MAP SHEETS: Nil
16-0008 105D 6043 13503
MacBRIDE, W.D.
1954 The White Pass route. Beaver, Autumn, pp. 18-23.
      MAIN SUBJECT: Transportation
      OTHER SUBJECTS: Nil
      OTHER MAP SHEETS: Nil
16-0009 105D 6214 1332
MCELHANNEY SURVEYING AND ENGINEERING LTD.
1973 White Pass and Yukon route: report on preliminary
      study of northern extension, Whitehorse to Pelly
      River. Vancouver, B.C.
      MAIN SUBJECT: Transportation
      OTHER SUBJECTS: Nil
      OTHER MAP SHEETS: 105E 105K 105L
16-0010 105D 6043 13503
MINTER, R.
1962 The steel went north. North 9(3):14-21.
      MAIN SUBJECT: Transportation
      OTHER SUBJECTS: Nil
      OTHER MAP SHEETS: Nil
16-0011 105D 6043 13503
RIMES, L.
1971 White Pass. North 18(2):1-11.
      MAIN SUBJECT: Transportation
      OTHER SUBJECTS: Nil
      OTHER MAP SHEETS: Nil
16-0012 105D 6043 13503
GRAVES, S.H.
1970 On the "White Pass" pay-roll by the president of
      the White Pass and Yukon Route. Paladin Press,
      New York. 258 pp.
      MAIN SUBJECT: Transportation
      OTHER SUBJECTS: Historic Resources
      OTHER MAP SHEETS: Nil
```

16-0013 095D 6404 13925 ALASKA SPORTSMAN Alaska Highway map supplement. Alaska Sportsman 29 1963 (7-9).MAIN SUBJECT: Transportation OTHER SUBJECTS: Tourism and Recreation Services OTHER MAP SHEETS: 105A 105B 105C 105D 115A 115B 115G 115J 16-0014 095D 6232 14100 U.S. ARMY SERVICES FORCES Alaska Highway completion report. U.S. Army Services 1945 Forces, Headquarters, Northwest Services. MAIN SUBJECT: Transportation OTHER SUBJECTS: Nil OTHER MAP SHEETS: 105A 105B 105C 105D 115A 115B 115G 115J 16-0015 095D 6232 14100 BUCKLEY, A.E. The Alaska Highway. M.Sc. Thesis, University of Ala-1956 bama. 156 pp. MAIN SUBJECT: Transportation OTHER SUBJECTS: Settlement Patterns OTHER MAP SHEETS: 105A 105B 105C 105D 115A 115B 115G 115J 16-0016 095D 6232 14100 BUCKSAR, R.G. 1968 The Alaska Highway: background to decision. Arctic 21:215-222. MAIN SUBJECT: Transportation OTHER SUBJECTS: Nil OTHER MAP SHEETS: 105A 105B 105C 105D 115A 115B 115G 115J 16-0017 VOID 16-0018 095D 6232 14100 BUCKSAR, R.G. The Alaska Highway development. Arctic 27(1):74-80. 1974 MAIN SUBJECT: Transportation OTHER SUBJECTS: Nil OTHER MAP SHEETS: 105A 105B 105C 105D 115A 115B 115G 115J 16-0019 095D 6232 14100 BURPEE, L.J. 1940 A road to Alaska. Canadian Geographical Journal, Nov., pp. 257-267. MAIN SUBJECT: Transportation OTHER SUBJECTS: Nil OTHER MAP SHEETS: 105A 105B 105C 105D 115A 115B 115G 115J

16-0020 095D 6232 14100 CANADA, BRITISH COLUMBIA, YUKON-ALASKA HIGHWAY COMMISSION 1941 Report on proposed highway through British Columbia and the Yukon Territory to Alaska. 2 Vols. Ottawa. MAIN SUBJECT: Transportation OTHER SUBJECTS: Nil OTHER MAP SHEETS: 105A 105B 105C 105D 115A 115B 115G 115J 16-0021 095D 6232 14100 CANADA, DEVELOPMENT ENGINEERING BRANCH 1966 Engineering study, Alaska Highway, Canadian section. Canada, Dept. of Public Works, Development Engineering Branch, Ottawa. 113 pp. + Appendix. MAIN SUBJECT: Transportation OTHER SUBJECTS: Nil 105A 105B 105C 105D 115A 115B 115G OTHER MAP SHEETS: 115J 16-0022 095D 6232 14100 CANADA, CIVIL ENGINEERING DIVISION Alaska Highway traffic study. Canada, Dept. of Public 1971 Works, Civil Engineering Division, Design Branch. MAIN SUBJECT: Transportation OTHER SUBJECTS: Nil OTHER MAP SHEETS: 105A 105B 105C 105D 115A 115B 115G 115J 16-0023 095D 6232 14100 CANADA, TRAVEL BUREAU 1969 Road to Yukon adventure: the Alaska Highway. Canada, Dept. of Industry, Trade and Commerce, Travel Bureau, Ottawa. 36 pp. MAIN SUBJECT: Transportation OTHER SUBJECTS: Tourism and Recreation Services OTHER MAP SHEETS: 105A 105B 105C 105D 115A 115B 115G 115J 16-0024 095D 6232 14100 CANADA, TRAVEL BUREAU 1955 Alaska Highway: Canadian section. Canada, Dept. of Northern Affairs and Natural Resources, Travel Bureau, Ottawa. 16 pp. MAIN SUBJECT: Transportation OTHER SUBJECTS: Tourism and Recreation Services OTHER MAP SHEETS: 105A 105B 105C 105D 115A 115B 115G 115J

16-0025 095D 6232 14100 CANADA, TRAVEL BUREAU 1958 Alaska Highway, Canadian section. Canada, Dept. of Northern Affairs and Natural Resources, Travel Bureau, Ottawa. 19 pp. MAIN SUBJECT: Transportation OTHER SUBJECTS: Tourism and Recreation Services OTHER MAP SHEETS: 105A 105B 105C 105D 115A 115B 115G 115J 16-0026 095D 6232 14100 CANADA, TRAVEL BUREAU 1960 Alaska Highway: road to Yukon adventure. Canada, Dept. of Northern Affairs and Natural Resources, Travel Bureau, Ottawa. 40 pp. MAIN SUBJECT: Transportation OTHER SUBJECTS: Tourism and Recreation Services OTHER MAP SHEETS: 105A 105B 105C 105D 115A 115B 115G 115J 16-0027 095D 6232 14100 CANADA, OFFICE OF THE SPECIAL COMMISSIONER FOR DEFENCE **PROJECTS IN NORTHWEST CANADA** 1945 Road log. Alaska military highway. Edmonton, Alta. 5 pp. MAIN SUBJECT: Transportation OTHER SUBJECTS: Nil OTHER MAP SHEETS: 105A 105B 105C 105D 115A 115B 115G 115J 16-0028 095D 6232 14100 CANADIAN ARMY JOURNAL 1952 Alaska Highway bridge. Canadian Army Journal, May, pp. 69-73. MAIN SUBJECT: Transportation OTHER SUBJECTS: Nil OTHER MAP SHEETS: 105A 105B 105C 105D 115A 115B 115G 115J 16-0029 095D 6232 14100 CANADIAN ARMY JOURNAL 1954 Transportation problems in the northwest highways system. Canadian Army Journal, October, pp. 128-132. MAIN SUBJECT: Transportation OTHER SUBJECTS: Nil OTHER MAP SHEETS: 105A 105B 105C 105D 115A 115B 115G 115J

16-0030 095D 6232 14100 CANADIAN PACIFIC STAFF BULLETIN 1950 Blueprint for route of Alaska Highway found in Skyway. Canadian Pacific Staff Bulletin, June, pp. 4-5. MAIN SUBJECT: Transportation OTHER SUBJECTS: Nil OTHER MAP SHEETS: 105A 105B 105C 105D 115A 115B 115G 115J 16-0031 095D 6232 14100 CANADIAN WEEKLY BULLETIN 1947 Alaska Highway troubles. Canadian Weekly Bulletin, June 27, pp. 4. MAIN SUBJECT: Transportation OTHER SUBJECTS: Nil OTHER MAP SHEETS: 105A 105B 105C 105D 115A 115B 115G 115J 16-0032 095D 6232 14100 CANADIAN WEEKLY BULLETIN 1952 Alaska Highway traffic booming. Canadian Weekly Bulletin, June 27, pp. 4. MAIN SUBJECT: Transportation OTHER SUBJECTS: Nil OTHER MAP SHEETS: 105A 105B 105C 105D 115A 115B 115G 115J 16-0033 VOID 16-0034 095D 6232 14100 COE, D. 1943 Road to Alaska: the story of the Alaska Highway. J. Messner, Inc., New York. 175 pp. MAIN SUBJECT: Transportation OTHER SUBJECTS: Nil OTHER MAP SHEETS: 105A 105B 105C 105D 115A 115B 115G 115J 16-0035 095D 6232 14100 CONNELLY, D. Winter road north. Alaska Sportsman 29(12):14-18. 1963 MAIN SUBJECT: Transportation OTHER SUBJECTS: Tourism and Recreation Services OTHER MAP SHEETS: 105A 105B 105C 105D 115A 115B 115G 115J

16-0036 095D 6232 14100 DIXON, A. 1940 The Alaska Highway. Engineering Journal, June, pp. 263-264. MAIN SUBJECT: Transportation OTHER SUBJECTS: Nil OTHER MAP SHEETS: 105A 105B 105C 105D 115A 115B 115G 115J 16-0037 095D 6232 14100 ELLS, S.C. 1944 Alaska Highway. Canadian Geographical Journal, March, pp. 104-119. MAIN SUBJECT: Transportation OTHER SUBJECTS: Nil OTHER MAP SHEETS: 105A 105B 105C 105D 115A 115B 115G 115J 16-0038 095D 6232 14100 FLINT, H.R. 1944 Winter road maintenance on the Alaska Highway. Engineering and Contract Record, August 9, pp. 30-34. MAIN SUBJECT: Transportation OTHER SUBJECTS: Nil OTHER MAP SHEETS: 105A 105B 105C 105D 115A 115B 115G 115J 16-0039 095D 6232 14100 FLINT, H.R. 1944 The second winter's experience on the Alaska Highway; organization for combatting snow and ice. Roads and Bridges, July, pp. 41-44. MAIN SUBJECT: Transportation OTHER SUBJECTS: Nil OTHER MAP SHEETS: 105A 105B 105C 105D 115A 115B 115G 115J 16-0040 095D 6232 14100 GRENNAN, W.C. 1948 The highway of Alaska. Royal Canadian Mounted Police Quarterly, April, pp. 320-335. MAIN SUBJECT: Transportation OTHER SUBJECTS: Nil OTHER MAP SHEETS: 105A 105B 105C 105D 115A 115B 115G 115J 16-0041 095D 6232 14100 GRIMBLE, L.G. 1963 Factors to be considered. Paper presented at the International Conference on Paving the Alaska Highway, Sept. 11-12, Whitehorse, Yukon. MAIN SUBJECT: Transportation OTHER SUBJECTS: Nil OTHER MAP SHEETS: 105A 105B 105C 105D 115A 115B 115G 115J

16-0042 095D 6232 14100 GUILLET, E.C. 1966 Opening the last frontiers. The story of Canadian roads. University of Toronto Press, Toronto, pp. 179-191. MAIN SUBJECT: Transportation OTHER SUBJECTS: Nil OTHER MAP SHEETS: 105A 105B 105C 105D 115A 115B 115G 115J 16-0043 095D 6232 14100 HARRINGTON, L. 1951 The Alaska Highway. Canadian Geographical Journal, June, pp. 278-281. MAIN SUBJECT: Transportation OTHER SUBJECTS: Nil OTHER MAP SHEETS: 105A 105B 105C 105D 115A 115B 115G 115J 16-0044 095D 6232 14100 HARRIS, M.E. n.d. You can Alcan. General Publishing Company, Toronto. 96 pp. MAIN SUBJECT: Transportation OTHER SUBJECTS: Tourism and Recreation Services OTHER MAP SHEETS: 105A 105B 105C 105D 115A 115B 115G 115J 16-0045 095D 6232 14100 HIMES, W.J. 1954 The Alcan Highway. Tulsa Geological Society Digest, pp. 162-165. MAIN SUBJECT: Transportation OTHER SUBJECTS: Nil OTHER MAP SHEETS: 105A 105B 105C 105D 115A 115B 115G 115J 16-0046 095D 6232 14100 HOLMES, J. 1947 The Alaska Highway keeps rolling them north. Forest and Outdoors, January, pp. 8. MAIN SUBJECT: Transportation OTHER SUBJECTS: Nil OTHER MAP SHEETS: 105A 105B 105C 105D 115A 115B 115G 115J 16-0047 095D 6232 14100 HOWEY, O.T. 1966 1942 and the Alaska Highway. DOT (Dept. of Transport staff magazine) 17(1):5-6. MAIN SUBJECT: Transportation OTHER SUBJECTS: Nil OTHER MAP SHEETS: 105A 105B 105C 105D 115A 115B 115G 115J

16-0048 095D 6232 14100 JAILLETTE, W.M. 1944 Flight strips along the Alaska Highway. Military Engineer, November, pp. 376-377. MAIN SUBJECT: Transportation OTHER SUBJECTS: Nil OTHER MAP SHEETS: 105A 105B 105C 105D 115A 115B 115G 115J 16-0049 095D 6232 14100 LANDIS. C.S. 1945 Blasting deep rock cuts along the Alaska Highway. Explosives Engineering 23:55-57, 76. MAIN SUBJECT: Transportation OTHER SUBJECTS: Nil OTHER MAP SHEETS: 105A 105B 105C 105D 115A 115B 115G 115J 16-0050 095D 6232 14100 LEITCH, A. 1949 Royal road to the Yukon. Beaver, June, pp. 19-21. MAIN SUBJECT: Transportation OTHER SUBJECTS: Nil 105A 105B 105C 105D 115A 115B 115G OTHER MAP SHEETS: 115J 16-0051 095D 6232 14100 LOVE, B.H.W. 1954 The northwest highway system. Engineering Journal, June, pp. 671-677. MAIN SUBJECT: Transportation OTHER SUBJECTS: Nil OTHER MAP SHEETS: 105A 105B 105C 105D 115A 115B 115G 115J 16-0052 095D 6232 14100 LOVITT, C.R., et al. 1945 Alaska Highway completion report. Army Service Forces, Headquarters Northwest Service Command and Office of the Division Engineer Northwest Division, Whitehorse, Y.T. MAIN SUBJECT: Transportation OTHER SUBJECTS: Nil OTHER MAP SHEETS: 105A 105B 105C 105D 115A 115B 115G 115J

```
16-0053 095D 6232 14100
McMILLAN, S.A.
1942 The strategic route to Alaska. Military Engineer,
      pp. 546-553.
      MAIN SUBJECT: Transportation
      OTHER SUBJECTS: Nil
      OTHER MAP SHEETS:
                        105A 105B 105C 105D 115A 115B 115G
                         115J
16-0054 095D 6232 14100
MENZIES, D. (EDITOR)
1943 The Alaska Highway.
                           Revised Edition. Published by
      Stuart Douglas, Edmonton, Alta.
      MAIN SUBJECT: Transportation
      OTHER SUBJECTS: Nil
      OTHER MAP SHEETS: 105A 105B 105C 105D 115A 115B 115G
                         115J
16-0055 095D 6232 14100
NOYES, J.R.
1955 The Alaska Highway today. Military Engineer, Sept. -
      Oct., pp. 376-379.
      MAIN SUBJECT: Transportation
      OTHER SUBJECTS: Nil
      OTHER MAP SHEETS: 105A 105B 105C 105D 115A 115B 115G
                         115J
16-0056 095D 6232 14100
NOYES, J.R.
1955 Touring the Alaska Highway. Military Engineer, Nov. -
      Dec., pp. 474.
      MAIN SUBJECT: Transportation
      OTHER SUBJECTS: Nil
      OTHER MAP SHEETS: 105A 105B 105C 105D 115A 115B 115G
                         115J
16-0057
VOID
16-0058 095D 6232 14100
PANTENBURG, V.
1954 Alaska Highway, die strasse durch den nordwesten
      von Kanada. Kosmos 50(10):465-469.
      MAIN SUBJECT: Transportation
      OTHER SUBJECTS: Nil
      OTHER MAP SHEETS: 105A 105B 105C 105D 115A 115B 115G
                         115J
```

16-0059 095D 6232 14100 PANTENBURG, V. 1954 Alaska Highway. Lebensader des Kanadischen nordwestens. Geographische Rundschau 6(7):241-248. MAIN SUBJECT: Transportation OTHER SUBJECTS: Nil OTHER MAP SHEETS: 105A 105B 105C 105D 115A 115B 115G 115J 16-0060 095D 6232 14100 PRYOR, W.T. 1947 Aerial surveying on the Alaska Highway. Public Roads, Jan. - Mar., pp. 275-290. MAIN SUBJECT: Transportation OTHER SUBJECTS: Nil OTHER MAP SHEETS: 105A 105B 105C 105D 115A 115B 115G 115J 16-0061 095D 6232 14100 QUONG, J.Y.C. 1954 Alaska Highway: 1221 mile maintenance problem. Public Works in Canada 2(7). MAIN SUBJECT: Transportation OTHER SUBJECTS: Nil OTHER MAP SHEETS: 105A 105B 105C 105D 115A 115B 115G 115J 16-0062 095D 6232 14100 RAINEY, F. 1943 Alaska Highway: an engineering epic. National Geographic Magazine 83(2):143-168. MAIN SUBJECT: Transportation OTHER SUBJECTS: Nil OTHER MAP SHEETS: 105A 105B 105C 105D 115A 115B 115G 115J 16-0063 095D 6232 14100 RCA VICTOR COMPANY LTD. n.d. Review of Grande Prairie - Alaska microwave project for Canadian National Telecommunications. Montreal. 83 pp. ca. 1961. MAIN SUBJECT: Transportation OTHER SUBJECTS: Nil OTHER MAP SHEETS: 105A 105B 105C 105D 115A 115B 115G 115J 16-0064 095D 6232 14100 REMELEY, D.A. 1974 Crooked road, oral history of the Alaska Highway. Alaska Journal 4(2):112-121. MAIN SUBJECT: Transportation OTHER SUBJECTS: Nil OTHER MAP SHEETS: 105A 105B 105C 105D 115A 115B 115G 115J

16-0065 095D 6232 14100 RICHARDSON, H.W. 1942 Alcan Highway diary. Engineering News Record 129: 690-691. MAIN SUBJECT: Transportation OTHER SUBJECTS: Nil OTHER MAP SHEETS: 105A 105B 105C 105D 115A 115B 115G 115J 16-0066 095D 6232 14100 RICHARDSON, H.W. 1942 Alcan - America's glory road. Part I - strategy and location. Engineering News Record, Dec. 17, pp. 81-95. MAIN SUBJECT: Transportation OTHER SUBJECTS: Nil OTHER MAP SHEETS: 105A 105B 105C 105D 115A 115B 115G 115J 16-0067 095D 6232 14100 RICHARDSON, H.W. 1942 Alcan - America's glory road. Part II - supply, equipment and camps. Engineering News Record, Dec. 31, pp. 35-42. MAIN SUBJECT: Transportation OTHER SUBJECTS: Nil OTHER MAP SHEETS: 105A 105B 105C 105D 115A 115B 115G 115J 16-0068 095D 6232 14100 RICHARDSON, H.W. 1943 Alcan - America's glory road. Part III - construction tactics. Engineering News Record, Jan. 14, pp. 131-138. MAIN SUBJECT: Transportation OTHER SUBJECTS: Nil OTHER MAP SHEETS: 105A 105B 105C 105D 115A 115B 115G 115J 16-0069 095D 6232 14100 RICHARDSON, H.W. 1943 Building the Alcan - America's glory road. Compressed Air Magazine, June, pp. 7047-7054. MAIN SUBJECT: Transportation OTHER SUBJECTS: Nil OTHER MAP SHEETS: 105A 105B 105C 105D 115A 115B 115G 115J

16-0070 095D 6232 14100 RICHARDSON, H.W. 1944 Finishing the Alaska Highway. Engineering News Record 132(4):94-103.MAIN SUBJECT: Transportation OTHER SUBJECTS: Nil OTHER MAP SHEETS: 105A 105B 105C 105D 115A 115B 115G 115J 16-0071 095D 6232 14100 ROADS AND ENGINEERING CONSTRUCTION 1953 Maintenance of the Alaska Highway requires constant vigilance. Roads and Engineering Construction, July, pp. 83-86, 108. MAIN SUBJECT: Transportation OTHER SUBJECTS: Nil OTHER MAP SHEETS: 105A 105B 105C 105D 115A 115B 115G 115J 16-0072 095D 6232 14100 ROADS AND STREETS 1943 Battling ice, snow, thaw, flood. Roads and Streets 86(10):50-52. MAIN SUBJECT: Transportation OTHER SUBJECTS: Nil OTHER MAP SHEETS: 105A 105B 105C 105D 115A 115B 115G 115J 16-0073 095D 6232 14100 ROADS AND STREETS Maintaining the Alaska Highway. Roads and Streets, 1952 Dec., pp. 106-118. MAIN SUBJECT: Transportation OTHER SUBJECTS: Nil OTHER MAP SHEETS: 105A 105B 105C 105D 115A 115B 115G 115J 16-0074 095D 6232 14100 ROYAL CANADIAN ENGINEERS Maintenance and construction on the Alaska Highway. n.d. MAIN SUBJECT: Transportation OTHER SUBJECTS: Nil OTHER MAP SHEETS: 105A 105B 105C 105D 115A 115B 115G 115J 16-0075 095D 6232 14100 ROYAL CANADIAN ORDINANCE CORPS Northwest Highway system: history of fourteenth 1964 Company, Royal Canadian Ordinance Corps, 1946-1964. Typescript. 72 pp. MAIN SUBJECT: Transportation OTHER SUBJECTS: Nil OTHER MAP SHEETS: 105A 105B 105C 105D 115A 115B 115G 115J

16-0076 095D 6232 14100 SCOTTISH GEOGRAPHICAL MAGAZINE 1944 Construction of Alaska Highway. Scottish Geographical Magazine, Jan., pp. 97-98. MAIN SUBJECT: Transportation OTHER SUBJECTS: Nil OTHER MAP SHEETS: 105A 105B 105C 105D 115A 115B 115G 115J 16-0077 095D 6232 14100 SHELDON, J.F. 1967 This is the silver anniversary year for the Alaska Highway. Alaska Sportsman 33(9):20-24. MAIN SUBJECT: Transportation OTHER SUBJECTS: Historic Resources OTHER MAP SHEETS: 105A 105B 105C 105D 115A 115B 115G 115J 16-0078 095D 6232 14100 SPINDLER, W.H. (EDITOR) Second year of building the Alaska military Highway; 1943 Drainage problems on the Alaska highway; Convoy to Alaska. Highway Magazine, Nov.-Dec., pp. 124-140. MAIN SUBJECT: Transportation OTHER SUBJECTS: Nil OTHER MAP SHEETS: 105A 105B 105C 105D 115A 115B 115G 115J 16-0079 095D 6232 14100 SPINDLER, W.H. 1944 Drainage on the Alaska Highway. Roads and Bridges 82(1):33-35, 80. MAIN SUBJECT: Transportation OTHER SUBJECTS: Nil OTHER MAP SHEETS: 105A 105B 105C 105D 115A 115B 115G 115J 16-0080 095D 6232 14100 SPINDLER, W.H. (EDITOR) 1959 How's the Alaska Highway? Highway Magazine, Nov.-Dec., pp. 182-200. MAIN SUBJECT: Transportation OTHER SUBJECTS: Nil OTHER MAP SHEETS: 105A 105B 105C 105D 115A 115B 115G 115J 16-0081 095D 6232 14100 SPINDLER, W.H. Bridges and culverts on the Alaska Highway. Pacific 1960 Builder and Engineer, June, pp. 48, 50. MAIN SUBJECT: Transportation OTHER SUBJECTS: Nil OTHER MAP SHEETS: 105A 105B 105C 105D 115A 115B 115G 115J

16-0082 095D 6232 14100 SPINDLER, W.H. 1960 Drainage structures on the Alaska Highway. Public Works, April, pp. 106-107. MAIN SUBJECT: Transportation OTHER SUBJECTS: Nil OTHER MAP SHEETS: 105A 105B 105C 105D 115A 115B 115G 115J 16-0083 095D 6232 14100 STANFORD RESEARCH INSTITUTE 1966 Improvement program for the Alaska Highway: an analysis of economic benefits. Prepared for Canada, Dept. of Northern Affairs and Natural Resources by Stanford Research Institute, Foster Associates Ltd., Travacon Research Ltd. Queen's Printer, Ottawa. MAIN SUBJECT: Transportation OTHER SUBJECTS: Nil OTHER MAP SHEETS: 105A 105B 105C 105D 115A 115B 115G 115J 16-0084 095D 6232 14100 STURDEVANT, C.L. The Alaska Military Highway. Engineering Journal 1943 26:117-121. MAIN SUBJECT: Transportation OTHER SUBJECTS: Nil OTHER MAP SHEETS: 105A 105B 105C 105D 115A 115B 115G 115J 16-0085 095D 6232 14100 STURDEVANT, C.L. 1943 The Alcan Military Highway history, organization and progress. Civil Engineering, March, pp. 131-135. MAIN SUBJECT: Transportation OTHER SUBJECTS: Nil OTHER MAP SHEETS: 105A 105B 105C 105D 115A 115B 115G 115J 16-0086 095D 6232 14100 STURDEVANT, C.L. U.S. Army's first official story of the Alaska Highway. 1943 Roads and Bridges, March, pp. 27-32, 62, 66, 68. MAIN SUBJECT: Transportation OTHER SUBJECTS: Nil OTHER MAP SHEETS: 105A 105B 105C 105D 115A 115B 115G 115J

```
16-0087 095D 6232 14100
SUTHERLAND-BROWN, M.C.
1956 Northwest highway system. Canadian Army Journal
      10(3):118-129.
     MAIN SUBJECT: Transportation
     OTHER SUBJECTS: Nil
      OTHER MAP SHEETS: 105A 105B 105C 105D 115A 115B 115G
                         115J
16-0088 095D 6232 14100
THOMAS, L.O.
1944 Alcan Highway - a potential aid to prospecting.
      Engineering and Mining Journal 145(8):88-91.
     MAIN SUBJECT: Transportation
      OTHER SUBJECTS: Nil
      OTHER MAP SHEETS:
                        105A 105B 105C 105D 115A 115B 115G
                         115J
16-0089 095D 6232 14100
THOMPSON, D.W.
1967 The Alaska Highway: the Canadian role. North 14(5):
      36-38.
     MAIN SUBJECT: Transportation
      OTHER SUBJECTS: Tourism and Recreation Services
     OTHER MAP SHEETS:
                        105A 105B 105C 105D 115A 115B 115G
                         115J
16-0090 095D 6232 14100
THOMSON, S.
1957 Experience on northwest highway system shows muskeg
      increases road costs two to three times. Roads and
      Engineering Construction, April, pp. 101-104, 148-150.
      MAIN SUBJECT:
                    Transportation
      OTHER SUBJECTS: Nil
      OTHER MAP SHEETS: 105A 105B 105C 105D 115A 115B 115G
                         115J
16-0091
VOID
```

16-0092 095D 6232 14100 U.S. ALASKA INTERNATIONAL HIGHWAY COMMISSION 1940 Message from the President of the United States transmitting the report of the Alaskan International Highway Commission. Report of the Alaskan International Highway Commission to the President. Washington, D.C. 33 pp. MAIN SUBJECT: Transportation OTHER SUBJECTS: Nil OTHER MAP SHEETS: 105A 105B 105C 105D 115A 115B 115G 115J 16-0093 095D 6232 14100 U.S. COMMISSION TO STUDY THE PROPOSED HIGHWAY TO ALASKA 1933 Report of the commission to study the proposed highway to Alaska. Washington, D.C. 16 pp. MAIN SUBJECT: Transportation OTHER SUBJECTS: Nil OTHER MAP SHEETS: 105A 105B 105C 105D 115A 115B 115G 115J 16-0094 095D 6232 14100 U.S. CONGRESS, HOUSE COMMITTEE ON ROADS 1946 The Alaska Highway. An interim report from the Committee on Roads, House of Representatives, persuant to House of Representatives 255, authorizing the committee on roads to investigate the federal road system. U.S. Government Printing Office, Washington. 323 pp. MAIN SUBJECT: Transportation OTHER SUBJECTS: Nil OTHER MAP SHEETS: 105A 105B 105C 105D 115A 115B 115G 115J 16-0095 095D 6232 14100 U.S. CONGRESS, HOUSE COMMITTEE ON ROADS 1942 Proposed highway to Alaska. Hearings before the Committee on Roads, House of Representatives 3095, a bill authorizing the construction of a highway to Alaska, Feb. 4-6. U.S. Government Printing Office, Washington. 131 pp. MAIN SUBJECT: Transportation OTHER SUBJECTS: Nil OTHER MAP SHEETS: 105A 105B 105C 105D 115A 115B 115G 115J 16-0096 095D 6232 14100 WARDLE, J.M. 1942 The Alaska Highway. The Engineering Journal, March, pp. 136-140. MAIN SUBJECT: Transportation OTHER SUBJECTS: Nil OTHER MAP SHEETS: 105A 105B 105C 105D 115A 115B 115G 115J

16-0097 095D 6232 14100 WEST, C.B. 1966 Paving of Alaska Highway: key to Yukon tourist potential. Pages 121-125 In Yukon's resources, today and tomorrow. Proceedings of the Second Northern Resources Conference, March, Whitehorse. MAIN SUBJECT: Transportation OTHER SUBJECTS: Tourism and Recreation Services OTHER MAP SHEETS: 105A 105B 105C 105D 115A 115B 115G 115J 16-0098 095D 6232 14100 WILLIAMS, G.A. 1943 Winter maintenance problems on the Alaska Highway. Roads and Bridges, Nov., pp. 27-30, 58, 63. MAIN SUBJECT: Transportation OTHER SUBJECTS: Nil OTHER MAP SHEETS: 105A 105B 105C 105D 115A 115B 115G 115J 16-0099 095D 6232 14100 WINCH, D.M. 1963 Whose responsibility. Paper presented at the International Conference on Paving the Alaska Highway, Sept. 11-12, Whitehorse. MAIN SUBJECT: Transportation OTHER SUBJECTS: Nil OTHER MAP SHEETS: 105A 105B 105C 105D 115A 115B 115G 115J 16-0100 095D 6232 14100 YATES, A.B. 1954 Maintaining the Alaska Highway. Royal Engineering Journal, March, pp. 79-88. MAIN SUBJECT: Transportation OTHER SUBJECTS: Nil OTHER MAP SHEETS: 105A 105B 105C 105D 115A 115B 115G 115J 16-0101 095D 6232 14100 YUKON TERRITORY, DEPT. OF HIGHWAYS AND PUBLIC WORKS 1971 Alaska Highway traffic study, summer 1971. Whitehorse. MAIN SUBJECT: Transportation OTHER SUBJECTS: Nil OTHER MAP SHEETS: 105A 105B 105C 105D 115A 115B 115G 115J

16-0102 1160 6735 13950 CANADA, NORTHERN ECONOMIC DEVELOPMENT BRANCH 1972 Old Crow resupply study. Canada, Dept. of Indian Affairs and Northern Development, Northern Economic Development Branch, Economic Staff Group. 54 pp. MAIN SUBJECT: Transportation OTHER SUBJECTS: Settlement Patterns OTHER MAP SHEETS: Nil 16-0103 117D 6935 13905 CANADA, DEPT. OF PUBLIC WORKS n.d. Herschel Island: feasibility of a marine terminal. Canada, Dept. of Public Works, Ottawa. ca. 1974. MAIN SUBJECT: Transportation OTHER SUBJECTS: Nil OTHER MAP SHEETS: Nil 16-0104 117A 6940 14100 CANALOG LOGISTICS LTD., CANADIAN PACIFIC CONSULTING SERVICES LTD. 1974 Petroleum products; processing and handling. In Arctic oil and gas by rail, Vol. IV. Prepared for Transportation Development Agency, Ministry of Transport, Ottawa. MAIN SUBJECT: Transportation OTHER SUBJECTS: 0il and Gas OTHER MAP SHEETS: 117C 117D 16-0105 117A 6940 14100 CANALOG LOGISTICS LTD., CANADIAN PACIFIC CONSULTING SERVICES LTD. 1974 Introduction and summary. In Arctic oil and gas by rail, Vol. I. Prepared for Ministry of Transport, Transportation Development Agency, Ottawa. MAIN SUBJECT: Transportation OTHER SUBJECTS: Nil OTHER MAP SHEETS: 117C 117D 16-0106 117A 6940 14100 CANALOG LOGISTICS LTD., CANADIAN PACIFIC CONSULTING SERVICES LTD. 1974 Railway operations and maintenance. In Arctic oil and gas by rail, Vol. III. Prepared for Ministry of Transport, Transportation Development Agency, Ottawa. MAIN SUBJECT: Transportation OTHER SUBJECTS: Nil OTHER MAP SHEETS: 117C 117D 16-0107 VOID

16-0108 117A 6940 14100 CANALOG LOGISTICS LTD., CANADIAN PACIFIC CONSULTING SERVICES LTD. 1974 Cost data and analysis. In Arctic oil and gas by rail, Vol. VI. Prepared for Ministry of Transport, Transportation Development Agency, Ottawa. MAIN SUBJECT: Transportation OTHER SUBJECTS: Nil OTHER MAP SHEETS: 117C 117D 16-0109 117A 6940 14100 SLANEY, F.F. & COMPANY LIMITED 1973 Arctic railway study, environmental overview. Prepared for Canadian National Railways, Edmonton and Montreal. Vancouver, B.C. 68 pp. MAIN SUBJECT: Transportation OTHER SUBJECTS: Nil OTHER MAP SHEETS: 117C 117D 16-0110 105D 6404 13925 HARBOTTLE, J. 1974 White Pass aviation and its rivals. Alaska Journal 4(4):232-241. MAIN SUBJECT: Transportation OTHER SUBJECTS: Historic Resources OTHER MAP SHEETS: 105M 116B 16-0111 105C 6150 13900 LOPIANOWSKI, N.M. AND ASSOCIATES LTD. 1974 Study report on possible augumentation of television coverage to communities in the Yukon Territory. Consultant report to Yukon Territorial Government, Vancouver, B.C. MAIN SUBJECT: Transportation OTHER SUBJECTS: Nil OTHER MAP SHEETS: 105D 115A 115G 115I 16-0112 105D 6043 13503 LOWE, E. 1974 Proposal: Yukon women's mini-bus system for the City of Whitehorse. Whitehorse, Y.T. MAIN SUBJECT: Transportation OTHER SUBJECTS: Nil OTHER MAP SHEETS: Nil 16-0113 117A 6915 13830 MacKAY, J.R. 1961 Notes on small boat harbors of the Yukon coast. Geographical Bulletin No. 15, pp. 19-30. MAIN SUBJECT: Transportation OTHER SUBJECTS: Nil OTHER MAP SHEETS: 117D 16-0114 VOID

```
16-0115 105D 6322 13741
POLAR RECORD
1941 Radio stations of the Hudson's Bay Company. Polar
      Record, July, pp. 415-418.
     MAIN SUBJECT: Transportation
      OTHER SUBJECTS: Nil
      OTHER MAP SHEETS: 105H 115I 1150
16-0116 105C 6029 13318
U.S. ARMY ENGINEERS
1943 Proposed bridge over Teslin River (Johnson's Crossing),
      Yukon Territory. U.S. Army Engineers, Northwest
      Division (Plan).
      MAIN SUBJECT: Transportation
     OTHER SUBJECTS: Nil
      OTHER MAP SHEETS: Nil
16-0117 105M 6705 13615
ROADS AND ENGINEERING CONSTRUCTION
1960
      385 mile road above Arctic circle built in ninety days.
      Roads and Engineering Construction, May, pp. 78-81.
      MAIN SUBJECT: Transportation
      OTHER SUBJECTS: 0il and Gas
      OTHER MAP SHEETS: 106D 106E 116H 116I 116P
16-0118 105M 6705 13615
WESTERN MINER AND OIL REVIEW
1960 Modern transportation system serves Yukon. Western
      Miner and Oil Review 33(10):31.
      MAIN SUBJECT: Transportation
      OTHER SUBJECTS: 0il and Gas
      OTHER MAP SHEETS: 106D 106E 116H 116I 116P
16-0119 105M 6705 13615
WESTERN MINER AND OIL REVIEW
1960 Freighting in the arctic. Western Miner and Oil Review
      33(4):110.
      MAIN SUBJECT: Transportation
      OTHER SUBJECTS: 011 and Gas
      OTHER MAP SHEETS: 106D 106E 116H 116I 116P
16-0120 116B 6401 14044
ROADS AND ENGINEERING CONSTRUCTION
1960 New bridges in the Yukon are first of their type in
      Canada. Roads and Engineering Construction, Jan.,
      pp. 48-51.
      MAIN SUBJECT: Transportation
      OTHER SUBJECTS: Nil
      OTHER MAP SHEETS: Nil
```

16-0121 ALL 6043 13503 SIFTON, C. 1898 Speech on the Canada-Yukon railway. House of Commons, Feb. 15-16, Ottawa. 36 pp. MAIN SUBJECT: Transportation **OTHER SUBJECTS:** Historic Resources OTHER MAP SHEETS: ALL 16-0122 105D 6010 13442 SLANEY, F.F. AND COMPANY LIMITED, GOLDER, BRAWNER AND ASSOCIATES LTD. 1974 Environmental considerations Carcross to Skagway Highway, mile 65.6 to 85.2. Prepared for Canada, Dept. of Public Works, Whitehorse. Vancouver, B.C. 75 pp. MAIN SUBJECT: Transportation OTHER SUBJECTS: Bedrock Geology/Quaternary Geoscience/ Pedology/Tourism and Recreation Services/Archaeological Resources/Forestry/ Fisheries Resources/Ungulates/Furbearers and Large Carnivores/Birds OTHER MAP SHEETS: Nil 16-0123 105D 6210 13325 SLANEY, F.F. AND COMPANY LIMITED 1974 Environmental considerations - proposed northern railway extension, Whitehorse to Pelly River. Prepared for White Pass and Yukon Corporation Limited. Vancouver, B.C. 129 pp. MAIN SUBJECT: Transportation OTHER SUBJECTS: Bedrock Geology/Quaternary Geoscience/ Pedology/Tourism and Recreation Services/Archaeological Resources/Forestry/ Fisheries Resources/Ungulates/Furbearers and Large Carnivores/Birds OTHER MAP SHEETS: 105E 105K 105L 16-0124 105D 6043 13503 SPRATT, C.A., D.L. MacDONALD 1962 Whitehorse metropolitan area transportation study. Whitehorse, Y.T. 32 pp. MAIN SUBJECT: Transportation OTHER SUBJECTS: Nil OTHER MAP SHEETS: Nil 16-0125 105D 6043 13504 STANLEY AND ASSOCIATES LTD. City of Whitehorse transit and traffic study. Prepared n.d. for Yukon Territory, Dept. of Local Government. MAIN SUBJECT: Transportation OTHER SUBJECTS: Settlement Patterns OTHER MAP SHEETS: Nil

```
16-0126 105D 6043 13503
TOEWS, S.E.
1975 Proposal to the City of Whitehorse from the Yukon
      women's mini-bus society for a transit system for the
      City of Whitehorse, Yukon.
      MAIN SUBJECT: Transportation
      OTHER SUBJECTS: Nil
      OTHER MAP SHEETS: Nil
16-0127
VOID
16-0128 105D 6043 13503
YUKON TERRITORY, RECORDS
1933 Aviation - Whitehorse airport, 1933-1941. Vol. 57,
      File No. 33909.
      MAIN SUBJECT: Transportation
      OTHER SUBJECTS: Nil
      OTHER MAP SHEETS: Nil
16-0129 105D 6404 13925
YUKON TERRITORY, RECORDS
1933 Aviation - airports, 1933-1949. Vol. 57, File No.
      33909.
      MAIN SUBJECT: Transportation
      OTHER SUBJECTS: Nil
      OTHER MAP SHEETS: 105M 116B
16-0130 105K 6211 13322
WESTERN MINER AND OIL REVIEW
     Anvil Mining Corporation: largest mining venture in
1967
      Yukon history. Western Miner and Oil Review 40(9):
      76, 78.
      MAIN SUBJECT: Transportation
      OTHER SUBJECTS: Economic Minerals
      OTHER MAP SHEETS: Nil
16-0131 095D 6325 13005
U.S. ARMY NORTHWEST SERVICE COMMAND
      Unpublished records of activities related to Alaska
n.d.
      Highway and Canol pipeline, 1944-1949.
      MAIN SUBJECT: Transportation
      OTHER SUBJECTS: Historic Resources/Oil and Gas
      OTHER MAP SHEETS: 105A 105B 105C 105D 105F 105J 105K
                        1050 115A 115B 115G 115J
```

16-0132 095D 6705 13615 JACKMAN, A.H. 1973 The impact of new highways upon wilderness areas. Arctic 26(1):68-73. MAIN SUBJECT: Transportation OTHER SUBJECTS: Nil OTHER MAP SHEETS: 105A 105B 105C 105D 115A 115B 115G 115J 116B 116G 116H 116I 116P 16-0133 095D 6232 14100 CANADA, DEPT. OF PUBLIC WORKS 1975 Northwest highway system traffic count, 1974. Canada, Dept. of Public Works, Design and Construction - Yukon, Pacific Region. 4 pp. + Appendix. MAIN SUBJECT: Transportation OTHER SUBJECTS: Nil OTHER MAP SHEETS: 105A 105B 105C 105D 115A 115B 115G 115J 16-0134 116B 6705 13615 HILL, R.M. 1972 Dempster Highway. Proceedings, Fourth Northern Resources Conference, Whitehorse, 1972. Yukon Chamber of Mines and Whitehorse Chamber of Commerce, Whitehorse, pp. 133-138. MAIN SUBJECT: Transportation OTHER SUBJECTS: Nil OTHER MAP SHEETS: 116G 116H 116I 116P 16-0135 115A 6045 13730 NEUBERGER, R.L. 1943 Haines Highway. Alaska Life, Dec., pp. 7-10. MAIN SUBJECT: Transportation OTHER SUBJECTS: Nil OTHER MAP SHEETS: Nil 16-0136 105A 6159 13226 WRIGHT, A. 1966 Yukon trail of '66. Dispatch, No. 1, pp. 13-15. MAIN SUBJECT: Transportation OTHER SUBJECTS: Historic Resources/Tourism and **Recreation Services** OTHER MAP SHEETS: 105F 105G 105H 105K 105L 115I 16-0137 105D 6940 14100 GILLIS, J.D. 1975 Future plans of White Pass and Yukon route. Proceedings of the Fifth Northern Resources Conference, October 22-24, 1975. Printed by the Yukon Press, Whitehorse, pp. 48-50. MAIN SUBJECT: Transportation OTHER SUBJECTS: Nil OTHER MAP SHEETS: Nil

16-0138 105D 6043 13503 BYKOFSKY, J., H. LARSON 1957 The transportation corps: operations overseas of U.S. Army in World War II. U.S. Government Printing Office, Washington. MAIN SUBJECT: Transportation OTHER SUBJECTS: Nil OTHER MAP SHEETS: Nil 16-0139 095D 6232 14100 HAROLD PRESS 1943 The long trail: 341st Engineers on the Alaska Military Highway. Harold Press, Charlotte, N.C. MAIN SUBJECT: Transportation OTHER SUBJECTS: Nil OTHER MAP SHEETS: 105A 105B 105C 105D 115A 115B 115G 115J 16-0140 VOID 16-0141 095D 6232 14100 JOHNSTON, R.N. 1942 Speeding up Alaska Highway by aerial survey methods. Roads and Bridges 80:17-23, 54. MAIN SUBJECT: Transportation OTHER SUBJECTS: Nil OTHER MAP SHEETS: 105A 105B 105C 105D 115A 115B 115G 115J 16-0142 095D 6232 14100 LANE, A.L. 1942 The Alcan Highway. Military Engineer 34:492-500. MAIN SUBJECT: Transportation OTHER SUBJECTS: Nil OTHER MAP SHEETS: 105A 105B 105C 105D 115A 115B 115G 1153 16-0143 095D 6232 14100 LANKS, H.C. 1944 Highway to Alaska. D. Appleton-Century, New York. MAIN SUBJECT: Transportation OTHER SUBJECTS: Nil OTHER MAP SHEETS: 105A 105B 105C 105D 115A 115B 115G 115J 16-0144 VOID

```
16-0145 095D 6232 14100
ROYAL CANADIAN AIR FORCE
1945 The northwest staging route. Royal Canadian Air Force,
      Northwest Air Command, Public Relations Office, Edmon-
      ton.
     MAIN SUBJECT: Transportation
      OTHER SUBJECTS: Nil
      OTHER MAP SHEETS: 105A 105B 105C 105D 115A 115B 115G
                         115J
16-0146
VOID
16-0147 095D 6232 14100
TYRE, R.
1973 Renowned Alaska Highway destined to play key role in
      northern development. Trade and Commerce 68(1):8+.
      MAIN SUBJECT: Transportation
      OTHER SUBJECTS: Nil
      OTHER MAP SHEETS: 105A 105B 105C 105D 115A 115B 115G
                         115J
16-0148 ALL 6940 14100
ALASKA-YUKON-BRITISH COLUMBIA CONFERENCE
1961 Minutes of the Alaska-Yukon-British Columbia Second
      Conference, Juneau, Alaska. 22 pp.
      MAIN SUBJECT: Transportation
      OTHER SUBJECTS: Nil
      OTHER MAP SHEETS: ALL
16-0149 ALL 6940 14100
ANDERSON, F.W.
1961 Transportation for Canada's northland. Pages 10-11
      In Science and the North. Proceedings of the Nine-
      teenth Alaskan Science Conference, Whitehorse. (Abstract only).
      MAIN SUBJECT: Transportation
      OTHER SUBJECTS: Settlement Patterns
      OTHER MAP SHEETS: ALL
16-0150 ALL 6940 14100
ARCTIC CIRCULAR
1949 The Northwest Territories and Yukon radio telegraph
      system. Arctic Circular, Feb., pp. 21-22.
      MAIN SUBJECT: Transportation
      OTHER SUBJECTS: Nil
      OTHER MAP SHEETS: ALL
```

16-0151 ALL 6940 14100 ARCTIC CIRCULAR 1961 The road programme in the Yukon and the Northwest Territories. Arctic Circular 13(3):35-38. MAIN SUBJECT: Transportation OTHER SUBJECTS: Nil OTHER MAP SHEETS: ALL 16-0152 ALL 6940 14100 BAKER, K.J. 1970 Yukon roads. Arctic Transportation Conference, Proceedings, Yellowknife. Government of Canada, Ottawa, pp. 4A-17-4A-25. MAIN SUBJECT: Transportation OTHER SUBJECTS: Nil OTHER MAP SHEETS: ALL 16-0153 ALL 6940 14100 BAKER, R.D. 1972 Northern transportation. Pages 30-34 In At the Crossroads. Proceedings of the Fourth Northern Resources Conference, Whitehorse, 1972. Yukon Chamber of Mines and Whitehorse Chamber of Commerce, Whitehorse. MAIN SUBJECT: Transportation OTHER SUBJECTS: Historic Resources OTHER MAP SHEETS: ALL 16-0154 ALL 6940 14100 BAKER, R.D. 1972 Work, worry and whiskey. Alberta Business Journal 6 (7):25-28.MAIN SUBJECT: Transportation OTHER SUBJECTS: Nil OTHER MAP SHEETS: ALL 16-0155 ALL 6940 14100 BALLANTYNE, J.E. 1961 Canada-Alaska microwave system. Royal Canadian Mounted Police Quarterly, October, pp. 81. MAIN SUBJECT: Transportation OTHER SUBJECTS: Nil OTHER MAP SHEETS: ALL 16-0156 ALL 6940 14100 BATTELLE MEMORIAL INSTITUTE Transport requirements for the growth of northwest 1961 North America. Research for Alaska International Rail and Highway Commission. House Document 176, 3 volumes. U.S. Congress, 87th Congress. U.S. Government Printing Office, Washington. MAIN SUBJECT: Transportation OTHER SUBJECTS: Nil OTHER MAP SHEETS: ALL

16-0157 ALL 6940 14100 BOSTOCK, H. 1950 A sketch of road development in the Yukon Territory. Arctic Circular, Dec., pp. 63-70. MAIN SUBJECT: Transportation OTHER SUBJECTS: Nil OTHER MAP SHEETS: ALL 16-0158 ALL 6940 14100 BYRAM, R.K. 1975 Northern roads. Pages 51-53 In Yukon on the move. Proceedings of the Fifth Northern Resources Conference, October 22-24, 1975, Whitehorse. Printed by the Yukon Press, Whitehorse. MAIN SUBJECT: Transportation OTHER SUBJECTS: Nil OTHER MAP SHEETS: ALL 16-0159 ALL 6940 14100 BYRAM, R.K. 1972 Highways. Pages 130-132 In At the Crossroads. Proceedings of the Fourth Northern Resources Conference, Whitehorse, 1972. Yukon Chamber of Mines and Whitehorse Chamber of Commerce, Whitehorse. MAIN SUBJECT: Transportation OTHER SUBJECTS: Nil OTHER MAP SHEETS: ALL 16-0160 ALL 6940 14100 CANADA, DEPT. OF COMMUNICATIONS 1974 Yukon Territorial communications project - a VHF mobile coverage and trunking system to serve the Yukon Territorial and Federal Governments. Final Report. 45 pp. + Appendix. MAIN SUBJECT: Transportation OTHER SUBJECTS: Nil OTHER MAP SHEETS: ALL 16-0161 ALL 6520 14100 CANADA, DEPT. OF ENERGY, MINES AND RESOURCES n.d. World aeronautical chart, scale 1:1,000,000. WAC D-12, WAC C-9. MAIN SUBJECT: Transportation OTHER SUBJECTS: Nil OTHER MAP SHEETS: ALL 16-0162 ALL 6940 14100 CANADA, DEPT. OF INDIAN AFFAIRS AND NORTHERN DEVELOPMENT 1968 A program of roads development for the Yukon and Northwest Territories. Ottawa. 10 pp. MAIN SUBJECT: Transportation OTHER SUBJECTS: Nil OTHER MAP SHEETS: ALL

16-0163 ALL 6940 14100 CANADA, DEPT. OF NATIONAL DEFENCE 1950 Royal Canadian Air Force. Directory of hinterland aerodromes. 4 Volumes. Ottawa. MAIN SUBJECT: Transportation OTHER SUBJECTS: Nil OTHER MAP SHEETS: ALL 16-0164 ALL 6940 14100 CANADA, DEPT. OF NORTHERN AFFAIRS AND NATURAL RESOURCES 1963 Tote trail progress report. Whitehorse. 36 pp. MAIN SUBJECT: Transportation OTHER SUBJECTS: Nil OTHER MAP SHEETS: ALL 16-0165 ALL 6940 14100 CANADA, DEPT. OF NORTHERN AFFAIRS AND NATURAL RESOURCES n.d. A policy governing the development of resource airports in the Yukon and Northwest Territories. 7 pp. MAIN SUBJECT: Transportation OTHER SUBJECTS: Nil OTHER MAP SHEETS: ALL 16-0166 ALL 6940 14100 CANADA, DEPT. OF ENERGY, MINES AND RESOURCES Northern supplement, Canada North of 60⁰N., aerodromes, n.d. radio aids and associated chart data, Y.T., N.W.T. and Northern Quebec. Surveys and Mapping Branch, Ottawa. (Published every 56 days). MAIN SUBJECT: Transportation OTHER SUBJECTS: Nil OTHER MAP SHEETS: ALL 16-0167 ALL 6940 14100 CANADA, MINISTRY OF TRANSPORT, DEPT. OF INDIAN AFFAIRS AND NORTHERN DEVELOPMENT 1971 Proceedings of the Arctic Transportation Conference, Yellowknife, 1970. 3 Volumes. Ottawa. 1100 pp. MAIN SUBJECT: Transportation OTHER SUBJECTS: Nil OTHER MAP SHEETS: ALL 16-0168 ALL 6940 14100 CANADIAN AVIATION 1948 Bush flying still vital activity; changes character in northwest. Canadian Aviation, Nov., pp. 36-37, 88. MAIN SUBJECT: Transportation OTHER SUBJECTS: Nil OTHER MAP SHEETS: ALL

```
16-0169 ALL 6940 14100
CANADIAN BROADCASTING CORPORATION
1963 Northern services. 7 pp.
      MAIN SUBJECT: Transportation
      OTHER SUBJECTS: Nil
      OTHER MAP SHEETS: ALL
16-0170
VOID
16-0171 ALL 6940 14100
CANADIAN NATIONAL RAILWAYS
1969 Yukon railway feasibility, reconnaissance report.
      Montreal.
     MAIN SUBJECT: Transportation
      OTHER SUBJECTS: Nil
      OTHER MAP SHEETS: ALL
16-0172
VOID
16-0173 ALL 6940 14100
CANADIAN NATIONAL TELECOMMUNICATIONS
1974 Radiotelephone service. Coverage map and operating
      instructions.
      MAIN SUBJECT: Transportation
      OTHER SUBJECTS: Nil
      OTHER MAP SHEETS: ALL
16-0174 ALL 6940 14100
CANADIAN TRANSPORT COMMISSION
1970 Northern air transport study. Vol. 1 - traffic survey.
      Canadian Transport Commission, Research Branch, Ottawa.
      120 pp.
      MAIN SUBJECT: Transportation
      OTHER SUBJECTS: Nil
      OTHER MAP SHEETS: ALL
16-0175 ALL 6940 14100
CANADIAN TRANSPORT COMMISSION
1971 Northern air transport study. Vol. 2 - system analy-
      sis. Canadian Transport Commission, Research Branch,
      Ottawa. 90 pp.
     MAIN SUBJECT: Transportation
      OTHER SUBJECTS: Nil
      OTHER MAP SHEETS: ALL
```

16-0176 ALL 6940 14100 CARR, D.W. AND ASSOCIATES LTD. 1968 The Yukon economy: its potential for growth and continuity. Volume VII - Reference study on transportation. Report prepared for the Dept. of Indian Affairs and Northern Development and the Government of the Yukon Territory, Ottawa. MAIN SUBJECT: Transportation OTHER SUBJECTS: Settlement Patterns OTHER MAP SHEETS: ALL 16-0177 ALL 6940 14100 COLLINS, F.H. 1956 Roads projected for development of the Yukon Territory. Roads and Engineering Construction 94(5):46-47. MAIN SUBJECT: Transportation OTHER SUBJECTS: Nil OTHER MAP SHEETS: ALL 16-0178 ALL 6940 14100 COLLINS, F.H. 1956 Radio in the Yukon Territory. A brief presented to the Royal Commission on Broadcasting, April, 1956. Ottawa. 9 pp. MAIN SUBJECT: Transportation OTHER SUBJECTS: Nil OTHER MAP SHEETS: ALL 16-0179 ALL 6940 14100 COLLINS, A. 1951 High flying helicopters aid mapping in Yukon. Canadian Aviation, Jan., pp. 16-18, 42, 44. MAIN SUBJECT: Transportation OTHER SUBJECTS: Nil OTHER MAP SHEETS: ALL 16-0180 ALL 6940 14100 COURTNEY, J. 1971 Air transport in northern Canada. Polar Record 15(97): 495-498. MAIN SUBJECT: Transportation OTHER SUBJECTS: Settlement Patterns OTHER MAP SHEETS: ALL

16-0181 ALL 6940 14100 DUBNIE, A. 1961 Transportation of minerals in northern Canada. Canada, Dept. of Mines and Technical Surveys, Mineral Resources Division, Mineral Information Bulletin MR 50. 20 pp. MAIN SUBJECT: Transportation OTHER SUBJECTS: Economic Minerals OTHER MAP SHEETS: ALL 16-0182 ALL 6940 14100 ELIOT-HURST, M.E., A.L.P. HORSMAN 1967 The role of transport in the developing Canadian north. Pages 31-37 In Tomkin, G.S. (Ed.). Geographical Perspectives: some northwest viewpoints. Tantalus Research Ltd., Vancouver, B.C. MAIN SUBJECT: Transportation OTHER SUBJECTS: Settlement Patterns OTHER MAP SHEETS: ALL 16-0183 ALL 6940 14100 GARDNER, G. 1957 Quelques aspects de la mise en valeur du Grand-Nord, I; le dévelopement des transports au Yukon. Act. ec., Jan.-March, pp. 581-603. MAIN SUBJECT: Transportation OTHER SUBJECTS: Nil OTHER MAP SHEETS: ALL 16-0184 ALL 6940 14100 GRAY, D. 1967 Transportation: roadblock to northern development. Western Business and Industry 7:21-24. MAIN SUBJECT: Transportation OTHER SUBJECTS: Settlement Patterns OTHER MAP SHEETS: ALL 16-0185 ALL 6940 14100 HAGGLUND, M.G. 1975 Transportation and northern development (Second Paper). Proceedings of the Fifth Northern Resources Conference, October 22-24, 1975. Printed by the Yukon Press, Whitehorse, pp. 63-66. MAIN SUBJECT: Transportation OTHER SUBJECTS: Settlement Patterns OTHER MAP SHEETS: ALL

16-0186 ALL 6940 14100 HAMILTON, W.G. 1963 Transportation in the Yukon. Paper presented at the 1st Northern Resources Conference, Whitehorse, March 20-22, 1963. 5 pp. MAIN SUBJECT: Transportation OTHER SUBJECTS: Nil OTHER MAP SHEETS: ALL 16-0187 ALL 6940 14100 CARE, E.R. 1947 Great Falls to Nome: the inland air route to Alaska, 1940-1945. Unpublished Ph.D. dissertation, University of Minnesota. MAIN SUBJECT: Transportation OTHER SUBJECTS: Nil OTHER MAP SHEETS: ALL 16-0188 VOID 16-0189 115B 6940 14100 HARRINGTON, R. 1975 The fantasy of Tarr Inlet as a new Yukon port. Canadian Geographical Journal 91(5):12-17. MAIN SUBJECT: Transportation OTHER SUBJECTS: Nil OTHER MAP SHEETS: Nil 16-0190 ALL 6940 14100 HEDLIN MENZIES AND ASSOCIATES LTD. 1970 The Canadian northwest transportation study. Final report. Vol. III - a consideration of transportation factors (confidential, 1969); Vol. IV - benefit-cost and general conclusions (confidential, 1969); Vol. IV supplement (confidential, 1970). Winnipeg. MAIN SUBJECT: Transportation OTHER SUBJECTS: Nil OTHER MAP SHEETS: ALL 16-0191 ALL 6940 14100 JENNESS, J.L. 1962 1913-1918 and after. North 9(6):2-11. MAIN SUBJECT: Transportation OTHER SUBJECTS: Settlement Patterns OTHER MAP SHEETS: ALL

16-0192 ALL 6940 14100 LOFTUS, D. 1970 Communications in the north. North 17(4):14-19. MAIN SUBJECT: Transportation OTHER SUBJECTS: Nil OTHER MAP SHEETS: ALL 16-0193 ALL 6940 14100 MCINTYRE, A.G. 1972 Railways. Pages 128-129 In At the Crossroads. Proceedings of the Fourth Northern Resources Conference, Whitehorse, 1972. Yukon Chamber of Mines and Whitehorse Chamber of Commerce, Whitehorse. MAIN SUBJECT: Transportation OTHER SUBJECTS: Nil OTHER MAP SHEETS: ALL 16-0194 ALL 6940 14100 MPS ASSOCIATES LTD. 1973 Transportation in the Yukon. A review of developments 1967 to 1985. Prepared for Yukon Research and Development Institute, Whitehorse. 137 pp. MAIN SUBJECT: Transportation OTHER SUBJECTS: Settlement Patterns OTHER MAP SHEETS: ALL 16-0195 ALL 6940 14100 OIL IN CANADA 1962 Northern air transportation, a market profile. Oil in Canada 14(26):28-36. MAIN SUBJECT: Transportation OTHER SUBJECTS: Nil OTHER MAP SHEETS: ALL 16-0196 ALL 6940 14100 PHILLIPS, R.B. 1975 Prospects for future air transportation in the north. Proceedings of Fifth Northern Resources Conference, Oct. 22-24, 1975. Printed by the Yukon Press, Whitehorse, pp. 54-61. MAIN SUBJECT: Transportation OTHER SUBJECTS: Nil OTHER MAP SHEETS: ALL 16-0197 ALL 6940 14100 POLAR RECORD 1967 Canadian northern road network programme. Polar Record 13(85):482. MAIN SUBJECT: Transportation OTHER SUBJECTS: Nil OTHER MAP SHEETS: ALL

16-0198 ALL 6940 14100 POWERS, A. 1965 Sled dogs on bitter trails in action and adventure. Pages 47-68 In Animals of the Arctic. David Mackay Company, New York. MAIN SUBJECT: Transportation **OTHER SUBJECTS:** Historic Resources OTHER MAP SHEETS: ALL 16-0199 ALL 6940 14100 RINGEREIDE, T. 1968 Communications facilities and user problems in the Canadian Arctic. Polar Record 14(90):305-314. MAIN SUBJECT: Transportation OTHER SUBJECTS: Nil OTHER MAP SHEETS: ALL 16-0200 ALL 6940 14100 ROBERTSON, R.G. 1959 New roads will provide access to Yukon mineral deposits. Western Miner and Oil Review, April, pp. 136-138. MAIN SUBJECT: Transportation OTHER SUBJECTS: Economic Minerals OTHER MAP SHEETS: ALL 16-0201 ALL 6940 14100 ROBINSON, J.L. 1945 Water transportation in the Canadian northwest. Canadian Geographical Journal, Nov., pp. 236-256. MAIN SUBJECT: Transportation OTHER SUBJECTS: Nil OTHER MAP SHEETS: ALL 16-0202 ALL 6940 14100 ROHR, R.J.J. 1975 Transportation and northern development (first paper). Proceedings of the Fifth Northern Resources Conference, Oct. 22-24, 1975, Whitehorse. Printed by the Yukon Press, Whitehorse, pp. 62-63. MAIN SUBJECT: Transportation OTHER SUBJECTS: Nil OTHER MAP SHEETS: ALL 16-0203 ALL 6940 14100 ROMOFF, H.M. 1975 Railways and the Yukon. Proceedings of the Fifth Northern Resources Conference, Oct. 22-24, 1975, Whitehorse. Printed by the Yukon Press, Whitehorse, pp. 44-47. MAIN SUBJECT: Transportation OTHER SUBJECTS: Nil OTHER MAP SHEETS: ALL

16-0204 ALL 6940 14100 SCOTT, J.M. 1965 Transportation requirements for the growth of northwest North America: a critique and analysis from the point of view of the Yukon Territory. Unpublished Bachelor of Commerce Essay, University of British Columbia, Vancouver, B.C. 91 pp. MAIN SUBJECT: Transportation OTHER SUBJECTS: Settlement Patterns OTHER MAP SHEETS: ALL 16-0205 ALL 6940 14100 TRANS CANADA TELEPHONE SYSTEM 1962 A study of communications in northern Canada. 86 pp. MAIN SUBJECT: Transportation OTHER SUBJECTS: Nil OTHER MAP SHEETS: ALL 16-0206 ALL 6940 14100 TRAVACON RESEARCH LIMITED 1967 Economic implications of developing selected alternative highway routes to tidewater from the Yukon Territory. Confidential Report. Prepared for Canada, Dept. of Indian Affairs and Northern Development, Ottawa. MAIN SUBJECT: Transportation OTHER SUBJECTS: Settlement Patterns OTHER MAP SHEETS: ALL 16-0207 ALL 6940 14100 TRAVACON RESEARCH LIMITED 1968 Yukon transportation study. Summary report. Prepared for Canada, Dept. of Indian Affairs and Northern Development, Ottawa. 137 pp. MAIN SUBJECT: Transportation OTHER SUBJECTS: Nil OTHER MAP SHEETS: ALL 16-0208 ALL 6940 14100 U.S. ALASKA INTERNATIONAL RAIL AND HIGHWAY COMMISSION 1961 Transport requirements for the growth of northwest North America. Letter from the chairman, transmitting the final report of the Commission, pursuant to Public Law 884, 84th Congress; referred to the Committee on Interior and Insular Affairs. 3 volumes. U.S. Government Printing House, Washington. MAIN SUBJECT: Transportation OTHER SUBJECTS: Settlement Patterns OTHER MAP SHEETS: ALL

16-0209 ALL 6940 14100 **U.S. HYDROGRAPHIC OFFICE** 1946 Sailing directions for Canada. Washington, D.C. MAIN SUBJECT: Transportation OTHER SUBJECTS: Nil OTHER MAP SHEETS: ALL 16-0210 ALL 6940 14100 WARNOCK HERSEY INTERNATIONAL LIMITED n.d. Arctic transportation study. Report prepared for Canada, Dept. of Indian Affairs and Northern Development, Northern Economic Development Branch, Ottawa. 161 pp. ca. 1969. MAIN SUBJECT: Transportation OTHER SUBJECTS: Nil OTHER MAP SHEETS: ALL 16-0211 ALL 6940 14100 WEICK, E.R. Yukon transportation - past, present, future. North 1967 14(5):24-27.MAIN SUBJECT: Transportation OTHER SUBJECTS: Nil OTHER MAP SHEETS: ALL 16-0212 ALL 6940 14100 WEICK, E.R. 1965 Road transport in the pioneer north. Canada, Dept. of Northern Affairs and Natural Resources, Resources Development Branch, Research Division. Paper presented at the Canadian Transportation Research Forum, Quebec City, Quebec. MAIN SUBJECT: Transportation OTHER SUBJECTS: Nil OTHER MAP SHEETS: ALL 16-0213 ALL 6940 14100 WILSON, J.A. 1950 The expansion of aviation into arctic and subarctic Canada. Canadian Geographical Journal 41(3):130-141. MAIN SUBJECT: Transportation OTHER SUBJECTS: Nil OTHER MAP SHEETS: ALL 16-0214 VOID

16-0215 ALL 6940 14100 WOODS, K.B., R.F. LEGGET 1960 Transportation and economic potential in the Arctic. National Research Council of Canada, Division of Building Research, Technical Paper No. 113, pp. 435-458. Ottawa. MAIN SUBJECT: Transportation OTHER SUBJECTS: Settlement Patterns OTHER MAP SHEETS: ALL 16-0216 ALL 6940 14100 YUKON TERRITORY, DEPT. OF TOURISM, CONSERVATION AND INFORMATION SERVICES n.d. Fly Yukon. Yukon Territory road and air facilities map, 1"=40 miles. MAIN SUBJECT: Transportation OTHER SUBJECTS: Nil OTHER MAP SHEETS: ALL 16-0217 ALL 6940 14100 YUKON TERRITORY, DEPT. OF LOCAL GOVERNMENT 1973 Abandoned motor vehicles. Unpublished. 138 pp. MAIN SUBJECT: Transportation OTHER SUBJECTS: Settlement Patterns OTHER MAP SHEETS: ALL 16-0218 ALL 6940 14100 YUKON TERRITORY, DEPT. OF HIGHWAYS AND PUBLIC WORKS Highway counts. Unpublished. Annual report. n.d. MAIN SUBJECT: Transportation OTHER SUBJECTS: Settlement Patterns OTHER MAP SHEETS: ALL 16-0219 ALL 6940 14100 YUKON TERRITORY, RECORDS 1944 Territorial highways, 1944-1950. Vol. 63, File No. 35538. MAIN SUBJECT: Transportation OTHER SUBJECTS: Nil OTHER MAP SHEETS: ALL 16-0220 115B 6940 14100 WHYARD, F. 1965 Tarr Inlet. North 12(2):10-14. MAIN SUBJECT: Transportation OTHER SUBJECTS: Nil OTHER MAP SHEETS: Nil

16-0221 106E 6940 14100 CANADA, DEPT. OF ENERGY, MINES AND RESOURCES, CANADA, DEPT. OF INDIAN AFFAIRS AND NORTHERN DEVELOPMENT 1972 Expanded guidelines for northern pipelines as tabled in the House of Commons June 28, 1972 by the Honourable Jean Chretien. Environmental-Social Committee, Northern Pipelines, Task Force on Northern Oil Development, Report No. 72-3. Ottawa. MAIN SUBJECT: Transportation OTHER SUBJECTS: 0il and Gas OTHER MAP SHEETS: 106F 106K 106L 116I 116J 1160 116P 117A 117B 117C 117D 16-0222 VOID 16-0223 106E 6940 14100 CANADIAN ARCTIC GAS PIPELINE LTD. 1972 Location, design and capacity of facilities, section 8, and connecting pipeline facilities, section 9. MAIN SUBJECT: Transportation OTHER SUBJECTS: 0il and Gas OTHER MAP SHEETS: 106F 106K 106L 116I 116J 1160 116P 117A 117B 117C 117D 16-0224 106E 6940 14100 CANADIAN ARCTIC GAS PIPELINE LTD. Application to Canada, Dept. of Indian Affairs and 1972 Northern Development. MAIN SUBJECT: Transportation OTHER SUBJECTS: 0il and Gas OTHER MAP SHEETS: 106F 106K 106L 116I 116J 1160 116P 117A 117B 117C 117D 16-0225 106E 6940 14100 CANADIAN ARCTIC GAS PIPELINE LTD. n.d. Environmental statement (Canada - north of the 60th parallel). Section 14.d N. ca. 1972. MAIN SUBJECT: Transportation OTHER SUBJECTS: Meteorology/Hydrology/Quaternary Geoscience/Archaeological Resources/Oil and Gas/Vegetation/Fisheries Resources/ Ungulates/Furbearers and Large Carnivores/Birds OTHER MAP SHEETS: 106F 106K 106L 116I 116J 1160 116P 117A 117B 117C 117D


16-0226 106E 6940 14100 CANADIAN ARCTIC GAS PIPELINE LTD. n.d. Alternative corridors and systems of transportation, section 14c. MAIN SUBJECT: Transportation OTHER SUBJECTS: Oil and Gas OTHER MAP SHEETS: 106F 106K 106L 116I 116J 1160 116P 117A 117B 117C 117D 16-0227 106E 6940 14100 CANADIAN ARCTIC GAS PIPELINE LTD. Application to the National Energy Board. ca. 1972. n.d. MAIN SUBJECT: Transportation OTHER SUBJECTS: 011 and Gas OTHER MAP SHEETS: 106F 106K 106L 116I 116J 1160 116P 117A 117B 117C 117D 16-0228 106E 6940 14100 CANADIAN ARCTIC GAS PIPELINE LTD. 1974 Exhibits in support of an amendment to applications to relocate the main line near Fort Simpson and to dual certain river crossings. Location of facilities, section 8a; design and capacity of facilities, section 8b; construction plan, section 13a; environmental statement, section 14d. MAIN SUBJECT: Transportation OTHER SUBJECTS: Oil and Gas OTHER MAP SHEETS: 106F 106K 106L 116I 116J 1160 116P 117A 117B 117C 117D 16-0229 106E 6940 14100 CANADIAN ARCTIC GAS PIPELINE LTD. 1974 Supplement to applications and exhibits relative to alternative 42" supply lateral line size. Location of facilities, section 8a; design and capacity of facilities, section 8b; cost of facilities, section 10; pro-forma financial statements, section 11; construction plan, section 13a; operations and maintenance plans, section 13b; environmental statement, section 14d. MAIN SUBJECT: Transportation OTHER SUBJECTS: Oil and Gas OTHER MAP SHEETS: 106F 106K 106L 116I 116J 1160 116P 117A 117B 117C 117D 16-0230 106E 6940 14100 CANADIAN ARCTIC GAS PIPELINE LTD. 1974 First amendment to application to Canada, Dept. of Indian Affairs and Northern Development. MAIN SUBJECT: Transportation OTHER SUBJECTS: Oil and Gas OTHER MAP SHEETS: 106F 106K 106L 116I 116J 1160 116P 117A 117B 117C 117D

16-0231 106E 6940 14100 CANADIAN ARCTIC GAS PIPELINE LTD. 1974 Responses to Pipeline Application Assessment Group requests for supplementary information. MAIN SUBJECT: Transportation OTHER SUBJECTS: Hydrology/Bedrock Geology/Quaternary Geoscience/Settlement Patterns/Oil and Gas/Vegetation/Fisheries Resources/ Ungulates/Furbearers and Large Carnivores/Birds OTHER MAP SHEETS: 106F 106K 106L 116I 116J 1160 116P 117A 117B 117C 117D 16-0232 106E 6940 14100 COULTER, D.M., et al. Gas transmission from northern sites. Proceedings, 1969 Third Northern Resources Conference, Whitehorse. 19 pp. MAIN SUBJECT: Transportation OTHER SUBJECTS: 011 and Gas OTHER MAP SHEETS: 106F 106K 106L 116I 116J 1160 116P 117A 117B 117C 117D 16-0233 106E 6940 14100 ENVIRONMENT PROTECTION BOARD The Board's opinion. Environmental impact assessment 1974 of the portion of the Mackenzie gas pipeline from Alaska to Alberta, Vol. 1. Prepared for Canada, Dept. of the Environment, Environment Protection Board, Winnipeg. 77 pp. MAIN SUBJECT: Transportation OTHER SUBJECTS: Oil and Gas OTHER MAP SHEETS: 106F 106K 106L 116I 116J 1160 116P 117A 117B 117C 117D 16-0234 106E 6940 14100 ENVIRONMENT PROTECTION BOARD 1974 Research reports. Environmental impact assessment of the portion of the Mackenzie gas pipeline from Alaska to Alberta, Vol. 4. Prepared for Canada, Dept. of the Environment, Environment Protection Board, Winnipeq. MAIN SUBJECT: Transportation OTHER SUBJECTS: Oil and Gas OTHER MAP SHEETS: 106F 106K 106L 116I 116J 1160 116P 117A 117B 117C 117D 16-0235 106E 6940 14100 TASK FORCE ON NORTHERN OIL DEVELOPMENT Report on research under the Environmental-Social Pro-1972 gramme - Northern Pipelines. Environmental-Social Committee, Northern Pipelines, Task Force on Northern Oil Development. MAIN SUBJECT: Transportation OTHER SUBJECTS: Meteorology/Hydrology/Bedrock Geology/ Quaternary Geoscience/Oil and Gas/ Fisheries Resources/Ungulates/Furbearers and Large Carnivores OTHER MAP SHEETS: 106F 106K 106L 116I 116J 1160 116P 117A 117B 117C 117D

16-0236 105C 6315 13005 FINNIE, R. The evolution of Canol. Polar Notes, November, pp. 1959 28-35. MAIN SUBJECT: Transportation OTHER SUBJECTS: 011 and Gas OTHER MAP SHEETS: 105F 105J 105K 1050 16-0237 106E 6940 14100 GREENFIELD, W., D. FARLINGER 1974 Towards an environmental code. In Environmental assessment of the portion of the Mackenzie gas pipeline from Alaska to Alberta, Vol. 2. Prepared for Environment Protection Board, Winnipeq. 20 pp. MAIN SUBJECT: Transportation OTHER SUBJECTS: 011 and Gas OTHER MAP SHEETS: 106F 106K 106L 116I 116J 1160 116P 117A 117B 117C 117D 16-0238 105C 6315 13005 HOPKINS, O.B. 1943 The Canol project. Canadian Geographical Journal 17: 238-249. MAIN SUBJECT: Transportation OTHER SUBJECTS: 011 and Gas OTHER MAP SHEETS: 105F 105J 105K 1050 16-0239 106E 6940 14100 HURD, L.G. 1972 Progress report on gas pipeline research - the Northwest Project Study Group. National Research Council of Canada, Technical Memorandum 104, pp. 199-206. MAIN SUBJECT: Transportation OTHER SUBJECTS: 0il and Gas OTHER MAP SHEETS: 106F 106K 106L 116I 116J 1160 116P 117A 117B 117C 117D 16-0240 106E 6940 14100 INTER-DISCIPLINARY SYSTEMS LTD., TEMPLETON ENGINEERING COMPANY 1974 Environmental atlas. Environmental impact assessment of the portion of the Mackenzie gas pipeline from Alaska to Alberta, Vol. 3. Prepared for Environment Protection Board, Winnipeg. MAIN SUBJECT: Transportation OTHER SUBJECTS: Hydrology/Archaeological Resources/ Oil and Gas/Vegetation/Fisheries Resources/Ungulates/Furbearers and Large Carnivores/Birds OTHER MAP SHEETS: 106F 106K 106L 116I 116J 1160 116P 117A 117B 117C 117D

16-0241 106E 6940 14100 LEGGET, R.F., I.C. MacFARLANE (EDITORS) 1972 Canadian Northern Pipeline Conference Proceedings. National Research Council of Canada, Technical Memorandum 104. 331 pp. MAIN SUBJECT: Transportation OTHER SUBJECTS: Quaternary Geoscience OTHER MAP SHEETS: 106F 106K 106L 116I 116J 1160 116P 117A 117B 117C 117D 16-0242 105C 6315 13005 LISS, J.R. 1959 The Norman Wells-Canol project. Canadian Army Journal, October, pp. 122-128. MAIN SUBJECT: Transportation OTHER SUBJECTS: 011 and Gas OTHER MAP SHEETS: 105F 105J 105K 16-0243 105C 6325 13005 RICHARDSON, H.W. 1944 Controversial Canol. Engineering News-Record, May 18, pp. 78-84. MAIN SUBJECT: Transportation OTHER SUBJECTS: Oil and Gas OTHER MAP SHEETS: 105F 105J 105K 1050 16-0244 105C THOMSON, D.W. (EDITOR) 1970 Oil over the mountains. North 17(2):14-23; 17(3): 38-43. MAIN SUBJECT: Transportation OTHER SUBJECTS: Native Peoples OTHER MAP SHEETS: 105F 105J 105K 1050 16-0245 106E 6940 14100 WALLBANK, R.D. 1974 An index to the application of Canadian Arctic Gas Pipeline Ltd. with particular reference to environmental and technical topics. Pipeline Application Assessment Group, Ottawa. 235 pp. MAIN SUBJECT: Transportation OTHER SUBJECTS: Oil and Gas OTHER MAP SHEETS: 106F 106K 106L 116I 116J 1160 116P 117A 117B 117C 117D

```
16-0246 105C 6315 13005
FINNIE, R.
1945 Canol; the subarctic pipeline and refinery project
      constructed by Bechtel-Price Callahan for the Corps
      of Engineers, U.S. Army. 1942-1944. Taylor & Taylor,
      San Francisco. 210 pp.
      MAIN SUBJECT: Transportation
      OTHER SUBJECTS: Nil
      OTHER MAP SHEETS: 105F 105J 105K 1050
16-0247 095D 6232 14100
DZIUBAN, S.
1959 Military relations between the U.S. and Canada 1939-
      1945. U.S. Government Printing Office, Washington,
      D.C., pp. 199-240.
      MAIN SUBJECT: Transportation
      OTHER SUBJECTS: Nil
      OTHER MAP SHEETS: 105A 105B 105C 105D 105F 105J 105K
                         1050 115A 115B 115G 115J
16-0248 095D 6232 14100
U.S. GOVERNMENT
1962 United States treaties and other international agree-
      ments 1960-1962; Vol. 11-13. 3 Volumes. U.S. Govern-
      ment Printing Office, Washington, D.C.
      MAIN SUBJECT: Transportation
      OTHER SUBJECTS: Nil
      OTHER MAP SHEETS:
                         105A 105B 105C 105D 105F 105J 105K
                         1050 115A 115B 115G 115J
```



YUKON LAND AND RESOURCE INVENTORY

BIBLIOGRAPHIC INDEX BOOK

SUBJECT CATEGORY 14 ARCHAEOLOGICAL RESOURCES

GOVERNMENT OF THE YUKON TERRITORY

Canada Copyrights Reserved 1977

14-0001 115A 6047 13629 ALCOCK, F.J. 1952 General activities of the National Museum of Canada archaeology - field work. National Museum of Canada, Bulletin 126, pp. 5-7. MAIN SUBJECT: Archaeological Resources OTHER SUBJECTS: Nil OTHER MAP SHEETS: Nil 14-0002 1150 6343 13837 CHOQUETTE, L.P.E., et al. 1975 Paleopathology: exotoses of the third metacarpal in Pleistocene horses from the Yukon Territory. Canadian Journal of Earth Sciences 12(6):1053-1057. MAIN SUBJECT: Archaeological Resources OTHER SUBJECTS: Nil OTHER MAP SHEETS: Nil 14-0003 1161 6940 14100 CINQ-MARS, J. 1973 Preliminary archaeological study, Mackenzie Corridor. Archaeological Survey of Canada. Environmental-Social Committee, Northern Pipelines, Task Force on Northern Oil Development, Report No. 73-10, Ottawa. MAIN SUBJECT: Archaeological Resources OTHER SUBJECTS: Nil OTHER MAP SHEETS: 116J 1160 116P 117A 117B 117C 117D 14-0004 1161 6940 14100 CINQ-MARS, J. 1974 Preliminary archaeological study, Mackenzie Corridor. Canada, Dept. of Indian Affairs and Northern Development, Environmental-Social Committee, Northern Pipelines, Task Force on Northern Oil Development, Report No. 74-11, Ottawa. MAIN SUBJECT: Archaeological Resources OTHER SUBJECTS: Nil OTHER MAP SHEETS: 116J 1160 116P 117A 117B 117C 117D 14-0005 115H 6105 13700 COOK, J.P. 1968 Some microblade cores from the western boreal forest. Arctic Anthropology 5(1):121-127. MAIN SUBJECT: Archaeological Resources OTHER SUBJECTS: Nil . OTHER MAP SHEETS: Nil

```
14-0006 106K 6940 14100
DOYLE, D.V.
1974 Impact on the archaeological resources of the Yukon and
      Northwest. In Environmental impact assessment of the
      portion of the Mackenzie gas pipeline from Alaska to
     Alberta. Vol. IV, Research Reports, Chap. 10. Canada,
      Dept. of the Environment, Environment Protection Board,
      Winnipeg.
     MAIN SUBJECT: Archaeological Resources
     OTHER SUBJECTS: Nil
     OTHER MAP SHEETS: 106L 116I 116J 1160 116P 117A 117B
                         117C 117D
14-0007 115G 6121 13730
GATES, M.S.
1973 Archaeological reconnaissance in the Gladstone Pass
      region, southwest Yukon. Submitted to Arctic, 1973.
     MAIN SUBJECT: Archaeological Resources
     OTHER SUBJECTS: Nil
     OTHER MAP SHEETS: Nil
14-0008 115A 6008 13703
GATES, M.S.
1974 A preliminary brief concerning the state of an historic
      site in the Yukon. Unpublished Typescript.
     MAIN SUBJECT: Archaeological Resources
     OTHER SUBJECTS: Nil
     OTHER MAP SHEETS: Nil
14-0009 117A 6940 14100
GORDON, B.C.
1970 Recent archaeological investigations on the Arctic
     Yukon coast: including a description of the British
     Mountain complex at Trout Lake. Pages 67-86 In Smith,
     R.A., and J.W. Smith (Eds.). Early man and environ-
     ments in Northwest North America. University of Calgary,
     Archaeological Association, Paleo-Environmental Work-
     shop, Proceedings, Calgary.
     MAIN SUBJECT: Archaeological Resources
     OTHER SUBJECTS: Nil
     OTHER MAP SHEETS: 117D
14-0010 117A 6940 14100
GORDON, B.C.
1973 Mackenzie Delta archaeology - 1972. Pages 75-86 In
     Raymond, S., and P. Schledermann (Eds.). International
     Conference on the prehistory and paleoecology of Western
     North America, held in Calgary, November 1972. Univer-
     sity of Calgary, Archaeological Association, Calgary.
     MAIN SUBJECT: Archaeological Resources
     OTHER SUBJECTS: Nil
     OTHER MAP SHEETS: 117C 117D
```

14-0011 VOID

14-0012 1150 6357 13853 HARINGTON, C.R. 1975 A bone tool found with ice age mammal remains near Dawson City, Yukon Territory. Arctic Circular 23(1): 2-5. MAIN SUBJECT: Archaeological Resources OTHER SUBJECTS: Nil OTHER MAP SHEETS: Nil 14-0013 1160 6805 13945 HARINGTON, C.R., W.N. IRVING 1967 Some upper Pleistocene middens near Old Crow, Yukon Territory. Society of American Archaeologists, Annual Meeting, May 5, 1967. Ann Arbor, Michigan. MAIN SUBJECT: Archaeological Resources OTHER SUBJECTS: Quaternary Geoscience OTHER MAP SHEETS: 117A 117B 14-0014 1150 6805 13945 HARINGTON, C.R., et al. 1975 Bones say man lived in Yukon 27,000 years ago. Canadian Geographical Journal 91(1-2):42-48. MAIN SUBJECT: Archaeological Resources OTHER SUBJECTS: Nil OTHER MAP SHEETS: 1160 117A 117B 14-0015 1160 6805 13945 IRVING, W.N. 1968 Upper Pleistocene archaeology in Old Crow Flats, Yukon Territory. Revised from a paper read at the Alaska Science Conference, College, Alaska, September 1967. Arctic Circular 17(2):18-19. MAIN SUBJECT: Archaeological Resources OTHER SUBJECTS: Nil OTHER MAP SHEETS: 117A 117B

14-0016 1160 6805 13945 IRVING, W.N. 1971 Recent early man research in the north. Revised. Arctic Anthropology viii(2):68-82. MAIN SUBJECT: Archaeological Resources OTHER SUBJECTS: Nil OTHER MAP SHEETS: 117A 117B 14-0017 1160 6805 13945 IRVING, W.N., C.R. HARINGTON 1973 Upper Pleistocene radiocarbon-dated artifacts from the northern Yukon. Science 179(4071):335-340. MAIN SUBJECT: Archaeological Resources OTHER SUBJECTS: Quaternary Geoscience OTHER MAP SHEETS: 117A 117B 14-0018 1160 6805 13945 IRVING, W.N., J. CINQ-MARS 1974 A tentative archaeological sequence for Old Crow Flats, Y.T. Arctic Anthropology, Vol. xi, Supplement, pp. 65-81. MAIN SUBJECT: Archaeological Resources OTHER SUBJECTS: Nil OTHER MAP SHEETS: 117A 117B 14-0019 105D 6200 13600 JOHNSON, F., H.M. RAUP 1964 Geobotanical and archaeological reconnaissance. Investigations in southwest Yukon. Robert S. Peabody Academy Foundation for Archaeology 6(1):3-198. MAIN SUBJECT: Archaeological Resources OTHER SUBJECTS: Vegetation OTHER MAP SHEETS: 115A 115B 115G 115H 115J 14-0020 115A 6200 13600 JOHNSON, F. 1949 Archaeological, botanical and geological expedition to the southwestern Yukon, 1948. American Philosophical Society Year Book, 1948, pp. 203-204. MAIN SUBJECT: Archaeological Resources OTHER SUBJECTS: Vegetation OTHER MAP SHEETS: 115B 115G 115H 14-0021 115A 6400 13600 LANTIS, M. (EDITOR) 1970 Ethnohistory in southwestern Alaska and the southern Yukon: method and content. Studies of Anthropology No. 7. University Press of Kentucky. Lexington, Kentucky. 311 pp. MAIN SUBJECT: Archaeological Resources OTHER SUBJECTS: Settlement Patterns OTHER MAP SHEETS: 115B 115G 115H 115I

14-0022 115A 6041 13830 DE LAGUNA, F. 1972 Under Mount St. Elias: the history and culture of the Yskut at Tlingit. Smithsonian Contributions to Anthropology, vol. 7 (3 parts). Smithsonian Institute Press, Washington. MAIN SUBJECT: Archaeological Resources OTHER SUBJECTS: Nil OTHER MAP SHEETS: 115B 14-0023 115A 6147 13340 DE LAGUNA, F. 1953 Some problems in the relationship between Tlingit archaeology and ethnology. American Antiquity 18 (3):53-57.MAIN SUBJECT: Archaeological Resources OTHER SUBJECTS: Settlement Patterns OTHER MAP SHEETS: 115B 14-0024 115H 6250 13719 LOWDON, J.A., et al. 1970 Geological Survey of Canada radiocarbon data X. Radiocarbon 12:472-485. MAIN SUBJECT: Archaeological Resources OTHER SUBJECTS: Quaternary Geoscience OTHER MAP SHEETS: 1151 14-0025 105C 6400 13200 MacNEISH, R.S. 1960 The Callison site in the light of archaeological survey of southwest Yukon. National Museum of Canada, Bulletin No. 162, pp. 1-51. Ottawa. MAIN SUBJECT: Archaeological Resources OTHER SUBJECTS: Nil OTHER MAP SHEETS: 105D 105F 105M 115A 115B 115G 115H 115I 115J 1150 115P 14-0026 117D 6921 13932 MacNEISH, R.S. 1955 Archaeological investigations in the Yukon Territory. Arctic 8(3):195. MAIN SUBJECT: Archaeological Resources

> OTHER SUBJECTS: Nil OTHER MAP SHEETS: Nil

14-0027 1178 6921 13932 MacNEISH, R.S. 1959 Men out of Asia, as seen from the northwest Yukon. University of Alaska, Anthropolog 7(2):41-70. MAIN SUBJECT: Archaeological Resources OTHER SUBJECTS: Nil OTHER MAP SHEETS: 117C 117D 14-0028 1151 6250 13719 MacNEISH, R.S. 1960 Archaeological activities in the southwest Yukon. Arctic Circular 13(2):22-25. MAIN SUBJECT: Archaeological Resources OTHER SUBJECTS: Nil OTHER MAP SHEETS: Nil 14-0029 117D 6921 13932 MacNEISH, R.S. 1955 Archaeological excavations on the Yukon arctic coast in 1955. Arctic Circular 8(4):70-72. MAIN SUBJECT: Archaeological Resources OTHER SUBJECTS: Nil OTHER MAP SHEETS: Nil 14-0030 115G 6200 13600 MacNEISH, R.S. 1961 Buried history, recent archaeological endeavours in the Yukon Territory. North 8(4):1-2. MAIN SUBJECT: Archaeological Resources OTHER SUBJECTS: Nil OTHER MAP SHEETS: Nil 14-0031 117A 6940 14100 MacNEISH, R.S. 1956 Archaeological reconnaissance of the delta of the Mackenzie River and Yukon coast. National Museum of Canada Bulletin no. 142, pp. 46-81. MAIN SUBJECT: Archaeological Resources OTHER SUBJECTS: Nil OTHER MAP SHEETS: 117C 117D 14-0032 117D 6921 13932 MacNEISH, R.S. 1956 Prehistory invasion. Beaver, Summer 1956, pp. 46-48. MAIN SUBJECT: Archaeological Resources OTHER SUBJECTS: Nil OTHER MAP SHEETS: Nil

```
14-0033 117D 6921 13932
MacNEISH, R.S.
1956 The Engigstciak site on the Yukon arctic coast.
      University of Alaska, Anthropological Papers, May,
      pp. 91-111.
      MAIN SUBJECT: Archaeological Resources
      OTHER SUBJECTS: Nil
      OTHER MAP SHEETS: Nil
14-0034 115A 6921 13932
MacNEISH, R.S.
1962 Recent finds in the Yukon Territory of Canada. Pages
      20-26 In Prehistoric cultural relations between the
      arctic and temperate zones of North America. Arctic
      Institute of North America, Technical Paper 11,
      Montreal.
      MAIN SUBJECT: Archaeological Resources
      OTHER SUBJECTS: Nil
      OTHER MAP SHEETS: 117D
14-0035 115A 6125 13858
MacNEISH, R.S.
1960 Archaeological projects in Canada, 1959. Archaeology,
      Autumn, pp. 194-201.
      MAIN SUBJECT: Archaeological Resources
      OTHER SUBJECTS: Nil
      OTHER MAP SHEETS: Nil
14-0036 115G 6921 13932
MacNEISH, R.S.
1964
     The peopling of the New World as seen from northwest
      Yukon. Proceedings of the International Congress of
      Americanists 35(1):121-132.
      MAIN SUBJECT: Archaeological Resources
      OTHER SUBJECTS: Nil
      OTHER MAP SHEETS: 117D
14-0037 115A 6925 13858
MacNEISH, R.S.
1963 The early peopling of the New World as seen from the
      southwestern Yukon. University of Alaska, Anthropologi-
      cal Papers 10(2):93-106.
     MAIN SUBJECT: Archaeological Resources
      OTHER SUBJECTS: Nil
      OTHER MAP SHEETS: Nil
```

```
14-0038 105C 6200 13600
MacNEISH, R.S.
1964 Archaeological excavations, comparisons, and specu-
      lations. Investigations in southwest Yukon. Robert
      S. Peabody Academy Foundation for Archaeology 6(1):
      3-198.
      MAIN SUBJECT: Archaeological Resources
      OTHER SUBJECTS: Nil
      OTHER MAP SHEETS: 105D 105E 105F 105M 115A 115B 115G
                         115H 115I 115J 1150 115P 116B
14-0039 117D 6921 13932
MacNEISH, R.S.
1959 Firth River activities, 1956 and 1958. Arctic Circular,
      September, pp. 26-29.
      MAIN SUBJECT: Archaeological Resources
      OTHER SUBJECTS: Nil
      OTHER MAP SHETS: Nil
14-0040 115G 6125 13858
McALLISTER, D.E.
1963 Fish remains from a 600-year-old Yukon archaeological
      site. Canadian Field-Naturalist 77(4):232.
      MAIN SUBJECT: Archaeological Resources
      OTHER SUBJECTS: Nil
      OTHER MAP SHEETS: Nil
14-0041 106K 6940 14100
MILLAR, J.F.V.
1974 Proposal for archaeological salvage, pipeline corridor,
      Yukon and Northwest Territories. Canadian Arctic Gas
      Study Limited, Archaeological Supplement to the
      Biological Report Series.
      MAIN SUBJECT: Archaeological Resources
      OTHER SUBJECTS: Nil
      OTHER MAP SHEETS: 106L 116I 116J 1160 116P 117A 117B
                         117C 117D
14-0042 1160 6734 13941
MORLAN, R.E.
1969 Recent excavations at the Klo-Kut site, northern
      Yukon Territory. Paper read at the 34th Annual Meet-
      ing of the Society for American Archaeology, Milwaukee,
      May 1-3, 1969.
      MAIN SUBJECT: Archaeological Resources
      OTHER SUBJECTS: Nil
      OTHER MAP SHEETS: Nil
```

```
14-0043 1160 6734 13941
MORLAN, R.E.
1970 Toward the definition of a prehistoric Athabascan
      culture. Canadian Archaeological Association,
      Bulletin No. 2, pp. 24-33. Öttawa.
      MAIN SUBJECT: Archaeological Resources
      OTHER SUBJECTS: Nil
      OTHER MAP SHEETS: Nil
14-0044 115A 6200 13600
MORLAN, R.E.
1973 Problems and prospects in southwest Yukon archaeology.
      Paper presented to the 6th Annual Meeting of the Can-
      adian Archaeological Association, Burnaby, B.C.
      MAIN SUBJECT: Archaeological Resources
      OTHER SUBJECTS: Nil
      OTHER MAP SHEETS: 115B 115G 115H
14-0045 115G 6119 13839
MORLAN, R.E.
1973 Gladstone revisited. Canadian Archaeological Associa-
      tion, Bulletin No. 5, pp. 148-151. Ottawa.
      MAIN SUBJECT: Archaeological Resources
      OTHER SUBJECTS: Nil
      OTHER MAP SHEETS: Nil
14-0046 1156 6119 13839
MORLAN, R.E.
1974 Gladstone: on the value of refined horizontal control.
      Paper presented to the 7th Annual Meeting of the Can-
      adian Archaeological Association, Whitehorse.
      MAIN SUBJECT: Archaeological Resources
      OTHER SUBJECTS: Nil
      OTHER MAP SHEETS: Nil
14-0047 115A 6200 13600
MORLAN, R.E.
1974 Archaeology in the Kluane region, southwest Yukon
      Territory. Archaeological Survey of Canada, National
      Museum of Man. Ottawa. 20 pp.
      MAIN SUBJECT: Archaeological Resources
      OTHER SUBJECTS: Nil
      OTHER MAP SHEETS: 115B 115G 115H
14-0048 1156 6119 13839
MORLAN, R.E.
1974 Gladstone: an analysis of horizontal distributions.
      Arctic Anthropology Magazine, vol. xi, pp. 82.
     MAIN SUBJECT: Archaeological Resources
      OTHER SUBJECTS: Nil
      OTHER MAP SHEETS: Nil
```

14-0049 117A 6812 13931 MORLAN, R.E. 1972 NbVk-1: an historic fishing camp in Old Crow Flats, northern Yukon Territory. Mercury Series, Archaeological Survey of Canada, Paper No. 5. Ottawa. 44 pp. MAIN SUBJECT: Archaeological Resources OTHER SUBJECTS: Settlement Patterns OTHER MAP SHEETS: Nil 14-0050 1160 6734 13858 MORLAN, R.E. 1972 The Cadzow Lake site (MjVi-1): a multi-component historic Kutchin camp. Mercury Series, Archaeological Survey of Canada, Paper No. 3. Ottawa. MAIN SUBJECT: Archaeological Resources OTHER SUBJECTS: Nil OTHER MAP SHEETS: Nil 14-0051 1160 6734 13941 MORLAN, R.E. 1973 The later prehistory of the middle Porcupine drainage, northern Yukon Territory. Mercury Series, Archaeological Survey of Canada, Paper No. 11. Ottawa. 582 pp. MAIN SUBJECT: Archaeological Resources OTHER SUBJECTS: Nil OTHER MAP SHEETS: 116P 14-0052 117D 6921 13932 SCHLESIER, K.H. 1964 Die Bering - Landbrucke und die fruhen amerikanischen Spitzen - Traditionen. Saeculum 15(3):207-213. MAIN SUBJECT: Archaeological Resources OTHER SUBJECTS: Nil OTHER MAP SHEETS: Nil 14-0053 117D 6921 13932 WILMSEN, E.N. 1964 Flake tools in the American Arctic: some speculations. American Antiquity 29(3):338-344. MAIN SUBJECT: Archaeological Resources OTHER SUBJECTS: Nil OTHER MAP SHEETS: Nil

14-0054 115A 6200 13600 WORKMAN, W.B. 1974 Continuity and change in the prehistoric record from southwest Yukon Territory. Paper presented to the 7th Annual Meeting of the Canadian Archaeological Association, Whitehorse. MAIN SUBJECT: Archaeological Resources OTHER SUBJECTS: Nil OTHER MAP SHEETS: 115B 115G 115H 14-0055 115A 6052 13703 WORKMAN, W.B. 1974 First dated traces of Early Holocene man in the southwest Yukon Territory, Canada. Arctic Anthropology, vol. xi, supplement, pp. 94-103. MAIN SUBJECT: Archaeological Resources OTHER SUBJECTS: Nil OTHER MAP SHEETS: Nil 14-0056 115A 6500 13800 WORKMAN, W.B. 1973 The cultural significance of a volcanic ash, which fell in the upper Yukon Basin about 1400 years ago. Pages 239-261 In Raymond, S., and P. Schledermann (Eds.). International Conference on the Prehistory and Paleoecology of Western North America, Calgary, November 1972. University of Calgary Archaeological Association, 1973. MAIN SUBJECT: Archaeological Resources OTHER SUBJECTS: Nil OTHER MAP SHEETS: 115B 115G 115H 115I 14-0057 105D 6232 14100 JOHNSON, F. 1946 An archaeological survey along the Alaska Highway, 1944. American Antiquity 11(3):183-186. MAIN SUBJECT: Archaeological Resources OTHER SUBJECTS: Transportation OTHER MAP SHEETS: 115A 115B 115G 115J

```
14-0058 117D 6921 13932
MacNEISH, R.S.
1962 A discussion of the Recent geology and archaeological
      sites in the northern and southern Yukon. Problems
      of the Pleistocene and Arctic, Vol. 2, No. 2, pp. 40-
      43. McGill University, Montreal.
      MAIN SUBJECT: Archaeological Resources
      OTHER SUBJECTS: Quaternary Geoscience
      OTHER MAP SHEETS: Nil
14-0059
VOID
14-0060 115A 6139 13729
GATES, M.S.
1973 The Aishihik River Power Project archaeological survey:
      final report. Archaeological Survey of Canada, National
      Museum of Man. Ottawa.
      MAIN SUBJECT: Archaeological Resources
      OTHER SUBJECTS: Nil
      OTHER MAP SHEETS: 115H
14-0061 115A 6139 13729
GATES, M.S.
1972 Preliminary report on the Aishihik Valley Power Project
      archaeological survey for the National Museum of Man.
      Ottawa.
      MAIN SUBJECT: Archaeological Resources
      OTHER SUBJECTS: Nil
      OTHER MAP SHEETS: 115H
14-0062 115A 6136 13731
GATES, M.S.
1974 Archaeological investigations in the Aishihik drainage
      system. Archaeological Survey of Canada, Paper No. 15,
      pp. 64-67.
      MAIN SUBJECT: Archaeological Resources
      OTHER SUBJECTS: Nil
      OTHER MAP SHEETS: 115H
```

١

14-0063 115A 6136 13731 GATES, M.S. 1972 Aishihik River, archaeological survey project proposal. Unpublished typescript. MAIN SUBJECT: Archaeological Resources OTHER SUBJECTS: Nil OTHER MAP SHEETS: 115H 14-0064 115A 6136 13731 MORLAN, R.E. 1972 Aishihik Basin archaeology and the Aishihik River project. In Aishihik River power development, Yukon Territory: a preliminary environmental impact statement. Appendix A. Pearse Bowden Economic Consultants Limited. MAIN SUBJECT: Archaeological Resources OTHER SUBJECTS: Nil OTHER MAP SHEETS: 115H 14-0065 115A 6018 13700 GATES, M.S., F.M. ROBACK 1972 Ethnoarchaeology of the Tatshenshini River Basin. Preliminary Report. Unpublished. 23 pp. MAIN SUBJECT: Archaeological Resources OTHER SUBJECTS: Settlement Patterns OTHER MAP SHEETS: Nil 14-0066 115A 6018 13700 GATES, M.S., F.M. ROBACK n.d. An archaeological survey and ethnohistoric study of the Tatshenshini River Basin. Publication pending in National Historic Site Service Manuscript Series. 268 pp. MAIN SUBJECT: Archaeological Resources OTHER SUBJECTS: Settlement Patterns OTHER MAP SHEETS: Nil 14-0067

VOID

14-0068 115G 6200 13600 WORKMAN, W.B. 1974 Prehistory of the Aishihik-Kluane area, southwest Yukon Territory, Canada. Ph.D. Thesis, University of Wisconsin, Madison. MAIN SUBJECT: Archaeological Resources OTHER SUBJECTS: Nil OTHER MAP SHEETS: 115H 14-0069 115A 6136 13731 WORKMAN, W.B. 1969 Archaeological investigations in the Upper Aishihik Valley. Archaeological Survey of Canada, National Museum of Man. Ottawa. MAIN SUBJECT: Archaeological Resources OTHER SUBJECTS: Nil OTHER MAP SHEETS: 115H 14-0070 115A 6136 13731 WORKMAN, W.B. 1968 Archaeological excavations in the Upper Aishihik Valley in 1966 and 1968. Paper presented to the 19th Alaskan Science Congress, Whitehorse. MAIN SUBJECT: Archaeological Resources OTHER SUBJECTS: Nil OTHER MAP SHEETS: 115H 14-0071 VOID 14-0072 ALL 6940 14100 CAMPBELL, J.M. (EDITOR) 1962 Prehistoric cultural relations between the arctic and temperate zones of North America. Arctic Institute of North America, Technical Paper No. 11. 181 pp. MAIN SUBJECT: Archaeological Resources OTHER SUBJECTS: Nil OTHER MAP SHEETS: ALL 14-0073 ALL 6940 14100 DE LAGUNA, F. 1947 The prehistory of northern North America as seen from the Yukon. Memoirs of the Society for American Archaeology No. 3, Menasha, Wisconsin. 360 pp. MAIN SUBJECT: Archaeological Resources OTHER SUBJECTS: Nil OTHER MAP SHEETS: ALL

14-0074 VOID 14-0075 VOID 14-0076 ALL 6940 14100 CANADIAN ARCHAEOLOGICAL ASSOCIATION 1974 Canadian Archaeological Association 7th Annual Meeting, Whitehorse, March 7-9, 1974, Whitehorse. 12 pp. MAIN SUBJECT: Archaeological Resources OTHER SUBJECTS: Nil OTHER MAP SHEETS: ALL 14-0077 ALL 6940 14100 CANADA GAZETTE 1956 The Yukon Act: archaeological sites regulations. Canada Gazette 90(22):1193-1195. MAIN SUBJECT: Archaeological Resources OTHER SUBJECTS: Nil OTHER MAP SHEETS: ALL 14-0078 ALL 6940 14100 CRUIKSHANK, J. n.d. Resources for the past and for the future. Unpublished Typescript. 5 pp. MAIN SUBJECT: Archaeological Resources OTHER SUBJECTS: Historic Resources OTHER MAP SHEETS: ALL 14-0079 ALL 6940 14100 LEECHMAN, D. 1946 Prehistoric migration routes through the Yukon. Canadian Historical Review 27(4):383-390. MAIN SUBJECT: Archaeological Resources OTHER SUBJECTS: Quaternary Geoscience OTHER MAP SHEETS: ALL 14-0080 ALL 6940 14100 MacNEISH, R.S. Archaeological investigations in the arctic and 1957 subarctic. Arctic 10(3):189-190. MAIN SUBJECT: Archaeological Resources OTHER SUBJECTS: Nil OTHER MAP SHEETS: ALL

14-0081 ALL 6940 14100 MacNEISH, R.S. 1959 A speculative framework of northern North America prehistory as of April 1959. Anthropologica, N.S. 1(1-2):7-23.MAIN SUBJECT: Archaeological Resources OTHER SUBJECTS: Nil OTHER MAP SHEETS: ALL 14-0082 ALL 6940 14100 MacNEISH, R.S. 1960 Problems of circumpolar archaeology as seen from northwest Canada. Circumpolar Conference, 1958, pp. 17-26. MAIN SUBJECT: Archaeological Resources OTHER SUBJECTS: Nil OTHER MAP SHEETS: ALL 14-0083 ALL 6940 14100 MORLAN, R.E. 1973 Archaeological resource management in Yukon Territory. Pages 143-152 In Raymond, S., and P. Schledermann (Eds.). International Conference on the Prehistory and Paleoecology of western North America, Calgary, November 1972. University of Calgary, Archaeological Society. MAIN SUBJECT: Archaeological Resources OTHER SUBJECTS: Nil OTHER MAP SHEETS: ALL 14-0084 ALL 6940 14100 MORLAN, R.E. 1973 A technological approach to the little artifacts from Yukon Territory. Mercury Series, Archaeological Survey of Canada, Paper No. 7. Ottawa. 44 pp. MAIN SUBJECT: Archaeological Resources OTHER SUBJECTS: Settlement Patterns OTHER MAP SHEETS: ALL 14-0085 ALL 6940 14100 MORLAN, R.E. 1973 Archaeological resource preservation and management in the Yukon. Paper presented to the 6th Annual Meeting of the Canadian Archaeological Association, Burnaby. MAIN SUBJECT: Archaeological Resources OTHER SUBJECTS: Nil OTHER MAP SHEETS: ALL



YUKON LAND AND RESOURCE INVENTORY

BIBLIOGRAPHIC INDEX BOOK

SUBJECT CATEGORY 15 HISTORIC RESOURCES

GOVERNMENT OF THE YUKON TERRITORY

Canada Copyrights Reserved 1977

15-0001 105D 6404 13925 BEARSS, E.C. 1970 Proposed Klondike Gold Rush National Historic Park historic resource study. U.S. Dept. of the Interior, National Park Service. 302 pp. + Appendix. MAIN SUBJECT: Historic Resources OTHER SUBJECTS: Tourism and Recreation Services OTHER MAP SHEETS: 105E 105L 115I 115J 1150 116B 15-0002 105D 6404 13925 BERTON, P. 1972 Klondike: the last great gold rush, 1896-1899. Rev. Ed. Toronto, McClelland and Stewart. 472 pp. MAIN SUBJECT: Historic Resources OTHER SUBJECTS: Nil OTHER MAP SHEETS: 105E 105L 115I 115J 1150 116B 15-0003 105D 6426 14033 BURG, A. 1930 Today on the Yukon trail of 1898. National Geographic Magazine, July 1930. 126 pp. MAIN SUBJECT: Historic Resources OTHER SUBJECTS: Nil OTHER MAP SHEETS: 105E 105L 115I 115J 1150 116B 15-0004 105D 6440 14100 CANADA, PARKS CANADA 1972 Yukon River survey 1972. 8 Vols. Canada, Dept. of Indian Affairs and Northern Development, Parks Canada. MAIN SUBJECT: Historic Resources OTHER SUBJECTS: Tourism and Recreation Services OTHER MAP SHEETS: 105E 105L 115I 115J 1150 116B 15-0005 105D 6404 13925 CANADIAN ENVIRONMENTAL SCIENCES LTD. 1972 Provisional master plan for the Chilkoot Trail unit of the proposed Klondike Gold Rush International Historic Park. Vancouver, B.C. 41 pp. MAIN SUBJECT: Historic Resources OTHER SUBJECTS: Tourism and Recreation Services OTHER MAP SHEETS: 105E 105L 115I 115J 1150 116B 15-0006 105D 6404 13925 CAVAGNOL. J.J. Postmarked Alaska, a saga of early Alaska mails. 1957 Gossefs Printing Inc., Holton, Kansas. 105 pp. MAIN SUBJECT: Historic Resources OTHER SUBJECTS: Transportation OTHER MAP SHEETS: 105E 105L 115I 115J 1150 116B

15-0007 105D 6440 14100 DOWNS, A.G. 1972 Paddlewheels on the frontier: the story of the British Columbia and Yukon sternwheel steamers. Grav's Publishing Company, Sydney, B.C. 160 pp. MAIN SUBJECT: Historic Resources OTHER SUBJECTS: Transportation OTHER MAP SHEETS: 105E 105L 115I 115J 1150 116B 15-0008 105D 6404 13925 FERRELL, E. 1970 The Chilkoot Trail today. Alaska 36(2):1-2, 59-60. MAIN SUBJECT: Historic Resources OTHER SUBJECTS: Tourism and Recreation Services OTHER MAP SHEETS: 105E 105L 115I 115J 1150 116B 15-0009 105D 6404 13925 FUNSTON, F. 1896 Over the Chilkoot Pass to the Yukon. Scribners 29:14 pp. MAIN SUBJECT: Historic Resources OTHER SUBJECTS: Transportation OTHER MAP SHEETS: 105E 105L 115I 115J 1150 116B 15-0010 105D 6404 13925 GARLAND, H. 1898 Overland routes to the Klondike. National Geographic Magazine 9:113-116. MAIN SUBJECT: Historic Resources OTHER SUBJECTS: Transportation OTHER MAP SHEETS: 105E 105L 115I 115J 1150 116B 15-0011 105D 6404 13925 GILLIAT, R. 1954 Sternwheelers of the Yukon. Beaver, Summer, pp. 30-33. MAIN SUBJECT: Historic Resources OTHER SUBJECTS: Transportation OTHER MAP SHEETS: 105E 105L 115I 115J 1150 116B 15-0012 ALL 6940 14100 SCIENTIFIC AMERICAN 1903 Special issue on the Klondike. Scientific American, Vol. 56, Supp. No. 1442. MAIN SUBJECT: Historic Resources OTHER SUBJECTS: Nil OTHER MAP SHEETS: ALL

15-0013 105D 6440 14100 HARRINGTON, L. 1972 The Yukon River in Canada. Canadian Geographical Journal 85(6):200-209. MAIN SUBJECT: Historic Resources OTHER SUBJECTS: Nil OTHER MAP SHEETS: 105E 105L 115I 115J 1150 116B 15-0014 105D 6404 13925 INNES-TAYLOR, A. Trails in the Yukon Territory historic notes - Ogilvie's n.d. explorations 1887-1900. Unpublished. Whitehorse, Y.T. MAIN SUBJECT: Historic Resources OTHER SUBJECTS: Nil OTHER MAP SHEETS: 105E 105L 115I 115J 1150 116B 15-0015 105D 6440 14100 INNES-TAYLOR, A. n.d. The Yukon waterway. Unpublished. Whitehorse, Y.T. 26 pp. MAIN SUBJECT: Historic Resources OTHER SUBJECTS: Nil OTHER MAP SHEETS: 105E 105L 115I 115J 1150 116B 15-0016 105D 6404 13925 INNES-TAYLOR, A. Steamboat round the bend. Unpublished. Whitehorse, Y.T. 1972 MAIN SUBJECT: Historic Resources OTHER SUBJECTS: Transportation OTHER MAP SHEETS: 105E 105L 115I 115J 1150 116B 15-0017 105D 6440 14100 JENNESS, D. 1930 The Yukon telegraph line. Canadian Geographical Journal, December 1930, pp. 694-705. MAIN SUBJECT: Historic Resources OTHER SUBJECTS: Transportation OTHER MAP SHEETS: 105E 105L 115I 115J 1150 116B 15-0018 105D 6404 13925 JOHNSON, J.R. 1974 Yukon River patrol 1973. Royal Canadian Mounted Police Quarterly 39(1):20-25. MAIN SUBJECT: Historic Resources OTHER SUBJECTS: Nil OTHER MAP SHEETS: 105E 105L 115I 115J 1150 116B

```
15-0019 105D 6404 13925
KIRK, R.C.
1899 Twelve months in Klondike. London, William, Heine-
      mann. 273 pp.
      MAIN SUBJECT: Historic Resources
      OTHER SUBJECTS: Nil
      OTHER MAP SHEETS: 105E 105L 115I 115J 1150 116B
15-0020
VOID
15-0021
VOID
15-0022
VOID
15-0023 105D 6440 14100
LAWRENCE, G.
1965 Forty years on the Yukon telegraph. Mitchell Press Ltd.
      Vancouver. 122 pp.
     MAIN SUBJECT: Historic Resources
      OTHER SUBJECTS: Transportation
      OTHER MAP SHEETS: 105E 105L 115I 115J 1150 116B
15-0024 105D 6404 13925
LOTZ, J.R.
1964 On the trail of '98. Seattle Post-Intelligencer Pic-
      torial Review, Sunday, May 31, 1964, pp. 10-12.
      MAIN SUBJECT: Historic Resources
      OTHER SUBJECTS: Nil
      OTHER MAP SHEETS: 105E 105L 115I 115J 1150 116B
15-0025 105D 6404 13925
LOTZ, J.R.
1965 The Chilkoot Trail today. Canada, Dept. of Northern
      Affairs and Natural Resources, Northern Co-ordination and
      Research Centre, Yukon Research Project 4. Ottawa.
     MAIN SUBJECT: Historic Resources
      OTHER SUBJECTS: Tourism and Recreation Services
     OTHER MAP SHEETS: 105E 105L 115I 115J 1150 116B
15-0026
VOID
```

15-0027 105D 6404 13925 SAGE, W.N. n.d. Record of a trip to Dawson, 1898; the diary of John Smith. British Columbia Historical Quarterly 16(1-2): 67-97. MAIN SUBJECT: Historic Resources OTHER SUBJECTS: Nil OTHER MAP SHEETS: 105E 105L 115I 115J 1150 116B 15-0028 105D 6404 13925 SATTERFIELD, A. 1973 Chilkoot Pass, then and now. Alaska Northwest Publishing Company, Anchorage. 183 pp. MAIN SUBJECT: Historic Resources OTHER SUBJECTS: Tourism and Recreation Services OTHER MAP SHEETS: 105E 105L 115I 115J 1150 116B 15-0029 105D 6440 14100 SCHWATKA, F. 1884 Exploration of the Yukon River in 1883. American Geographical Society Journal, pp. 345-382. MAIN SUBJECT: Historic Resources OTHER SUBJECTS: Nil OTHER MAP SHEETS: 105E 105L 115I 115J 1150 116B 15-0030 105D 6440 14100 SCHWATKA, F. 1885 Along Alaska's great river. New York, Cassell. 360 pp. MAIN SUBJECT: Historic Resources OTHER SUBJECTS: Nil OTHER MAP SHEETS: 105E 105L 115I 115J 1150 116B 15-0031 105D 6404 13925 U.S., DEPT. OF NATURAL RESOURCES 1968 The Chilkoot trail: trail of '98. An official publication. U.S. Dept. of Natural Resources, Division of Lands, State of Alaska. 19 pp. MAIN SUBJECT: Historic Resources OTHER SUBJECTS: Tourism and Recreation Services OTHER MAP SHEETS: 105E 105L 115I 115J 1150 116B 15-0032 105D 6404 13925 U.S., NATIONAL PARK REVIEW 1971 Master plan: Klondike Gold Rush National Historic Park. Unpublished preliminary working draft. 43 pp. MAIN SUBJECT: Historic Resources OTHER SUBJECTS: Tourism and Recreation Services OTHER MAP SHEFTS: 105E 105L 115I 115J 1150 116B

15-0033 105D 6404 13925 WEBB, J.S. 1898 The river trip to the Klondike. Century 155:672-697. MAIN SUBJECT: Historic Resources OTHER SUBJECTS: Nil OTHER MAP SHEETS: 105E 105L 115I 115J 1150 116B 15-0034 105D 6440 14100 WEPPLER, J. 1968 The S.S. Klondike, the last sternwheeler, Canada, Dept. of Indian Affairs and Northern Development, National Historic Parks and Sites Branch, Manuscript Report 91. 125 pp. + Appendices. MAIN SUBJECT: Historic Resources OTHER SUBJECTS: Tourism and Recreation Services OTHER MAP SHEETS: 105E 105L 115I 115J 1150 116B 15-0035 105D 6404 13925 YUKON TERRITORY, DEPT. OF HEALTH, WELFARE AND REHABILITATION 1974 The Chilkoot trail. A guide to the gold rush trail of '98. Yukon Territory, Dept. of Health, Welfare and Rehabilitation, Corrections Branch; and U.S. Dept. of the Interior, National Park Service. MAIN SUBJECT: Historic Resources OTHER SUBJECTS: Tourism and Recreation Services OTHER MAP SHEETS: 105E 105L 115I 115J 1150 116B 15-0036 1150 6404 13925 FERRIS AND LEACH PRESS 1911 An abridged history with illustrations of the operations of the Yukon Gold Company. Press of Ferris and Leach, Philadelphia. 11 pp. MAIN SUBJECT: Historic Resources OTHER SUBJECTS: Economic Minerals OTHER MAP SHEETS: 116B 15-0037 1150 6404 13925 BAIRD, A. n.d. Part played by the Northwest Mounted Police in the early days of the Klondike goldfields. Unpublished Typescript. 11 pp. MAIN SUBJECT: Historic Resources OTHER SUBJECTS: Nil OTHER MAP SHEETS: 116B

15-0038 1150 6404 13925 BAIRD, A. 1965 Sixty years on the Klondike. Gordon Black Publications, Vancouver. 111 pp. MAIN SUBJECT: Historic Resources OTHER SUBJECTS: Nil OTHER MAP SHEETS: 116B 15-0039 1150 6404 13925 CADELL, H.M. 1914 The Klondike and Yukon Goldfield in 1913. Scottish Geographical Magazine, July, pp. 337-356. MAIN SUBJECT: Historic Resources OTHER SUBJECTS: Economic Minerals OTHER MAP SHEETS: 116B 15-0040 1150 6404 13925 CREWE, E.C. 1897 Gold fields of the Yukon and how to get there. Chicago. 61 pp. MAIN SUBJECT: Historic Resources OTHER SUBJECTS: Nil OTHER MAP SHEETS: 116B 15-0041 1150 6404 13925 DALL, W.H. 1898 The future of the Yukon goldfields. National Geographic Magazine 9:117-120. MAIN SUBJECT: Historic Resources OTHER SUBJECTS: Nil OTHER MAP SHEETS: 116B 15-0042 1150 6404 13925 DE LOBEL, L. 1899 Le Klondike, l'Alaska, le Yukon et les Isles Aleoutienees. (The Klondike, Alaska, Yukon and Aleutian Islands.) Bulletin de la Société de Géographie. Paris. 36 pp. MAIN SUBJECT: Historic Resources OTHER SUBJECTS: Nil OTHER MAP SHEETS: 116B 15-0043

.

VOID

```
15-0044 1150 6404 13925
DUNN, R.L.
1898 The country of the Klondike. Mining and Scientific
      Press 77 (1998-2000), Oct. 22, 29 and Nov. 25, 1898.
      MAIN SUBJECT: Historic Resources
      OTHER SUBJECTS: Nil
      OTHER MAP SHEETS: 116B
15-0045 1150 6404 13925
DE WINDT, H.
1897 The Klondike gold fields. Contemporary Review 27:305-
      311.
      MAIN SUBJECT: Historic Resources
      OTHER SUBJECTS: Nil
      OTHER MAP SHEETS: 116B
15-0046 1150 6404 13925
DYER, E.J.
1898 The gold fields of Canada and how to reach them.
     Published under the auspices of the Incorporated
      London Chamber of Mines. George Philip and Son, London.
      268 pp.
     MAIN SUBJECT: Historic Resources
      OTHER SUBJECTS: Nil
      OTHER MAP SHEETS: 116B
15-0047 1150 6404 13925
GREAT NORTHERN RAILWAY
1898 Alaska and the gold fields of the Yukon. Chicago.
      MAIN SUBJECT: Historic Resources
      OTHER SUBJECTS: Nil
      OTHER MAP SHEETS: 116B
15-0048 1150 6404 13925
GOODMAN, A.E.
     Klondyke gold fields, Yukon District. 32 pp.
n.d.
      MAIN SUBJECT: Historic Resources
      OTHER SUBJECTS: Nil
      OTHER MAP SHEETS: 116B
15-0049 1150 6404 13925
GOODRICH, H.B.
1898 History and condition of the Yukon gold districts to 1897.
      United States Geological Survey, Annual Report 1896-
      1897, pp. 103-133.
      MAIN SUBJECT: Historic Resources
      OTHER SUBJECTS: Economic Minerals
      OTHER MAP SHEETS: 116B
```

15-0050 1150 6404 13925 GOODRICH, H.B. 1897 The gold fields of Klondike and the Yukon Valley. Engineering Magazine 13:941-954. MAIN SUBJECT: Historic Resources OTHER SUBJECTS: Nil OTHER MAP SHEETS: 116B 15-0051 1150 6404 13925 HAMILTON, W.R. 1967 The Yukon story: a sourdough's record of goldrush days and Yukon progress from the earliest times to the present day. 2nd Edition. Mitchell Press Ltd., Vancouver, B.C. 261 pp. MAIN SUBJECT: Historic Resources OTHER SUBJECTS: Nil OTHER MAP SHEETS: 116B 15-0052 1150 6404 13925 LOWDEN, W.G. 1907 Mines of the Klondike. Alaska-Yukon Magazine 9(3): 206-212. MAIN SUBJECT: Historic Resources OTHER SUBJECTS: Economic Minerals OTHER MAP SHEETS: 116B 15-0053 1150 6404 13925 McANERNEY, J.M. Early gold mining in frozen ground. Polar Notes, No. 7, 1967 pp. 37-44. MAIN SUBJECT: Historic Resources OTHER SUBJECTS: Economic Minerals OTHER MAP SHEETS: 116B 15-0054 1150 6404 13925 PLEMPEL, C.A. 1897 The Klondike gold fields: their discovery, development and future possibilities. Maryland Publishing Company, Baltimore. 63 pp. MAIN SUBJECT: Historic Resources OTHER SUBJECTS: Nil OTHER MAP SHEETS: 116B 15-0055 1150 6404 13925 SEA CHEST 1972 Klondike maritime review 1897-1898. Journal of the Puget Sound Maritime Historical Society, March 1972, pp. 89-101. MAIN SUBJECT: Historic Resources OTHER SUBJECTS: Transportation OTHER MAP SHEETS: 116B

```
15-0056 1150 6404 13925
TOMPKINS, S.R.
1953 The Klondike gold rush - a great international adventure.
     B.C. Historical Society 17(3):223-239.
     MAIN SUBJECT: Historic Resources
     OTHER SUBJECTS: Nil
     OTHER MAP SHEETS: 116B
15-0057 1150 6404 13925
THOMSON, D.W.
1966
     The Yukon and William Ogilvie. Canadian Geographical
     Journal 73(6):194-197.
     MAIN SUBJECT: Historic Resources
     OTHER SUBJECTS: Nil
     OTHER MAP SHEETS: 116B
15-0058 1150 6404 13925
WADE, F.C.
1902 The Klondike: four year retrospect. Royal Colonial
      Institute, Proceedings 33:292-299.
     MAIN SUBJECT: Historic Resources
     OTHER SUBJECTS: Nil
      OTHER MAP SHEETS: 116B
15-0059 1150 6404 13925
WATSON, C.C.
1935 The Yukon Territory and the gold rush of '98. Univer-
      sity of British Columbia, Dept. of History, Vancouver.
     MAIN SUBJECT: Historic Resources
     OTHER SUBJECTS: Nil
     OTHER MAP SHEETS: 116B
15-0060 1150 6404 13925
WEPPLER, J.
1969 Klondike gold rush: a Canadian tragicomedy. Canada,
     Dept. of Indian Affairs and Northern Development,
      National and Historic Parks Branch, Manuscript Report
      no. 7. Ottawa. 28 pp.
     MAIN SUBJECT: Historic Resources
      OTHER SUBJECTS: Nil
      OTHER MAP SHEETS: 116B
15-0061 1150 6404 13925
WHITEHORSE BOARD OF TRADE
1958 Report on Yukon's gold rush jubilee, 1898-1958. Un-
      published report. Whitehorse, Y.T. 89 pp.
     MAIN SUBJECT: Historic Resources
      OTHER SUBJECTS: Tourism and Recreation Services
      OTHER MAP SHEETS: 116B
```

15-0062 1150 6404 13925 WOODSIDE, H.J. The discoverer of the Klondike. North 11(6):1-7. 1964 MAIN SUBJECT: Historic Resources OTHER SUBJECTS: Nil OTHER MAP SHEETS: 116B 15-0063 116B 6404 13925 BANK OF MONTREAL n.d. The legend of Canada's first bank in the Klondike. Unpublished. MAIN SUBJECT: Historic Resources OTHER SUBJECTS: Settlement Patterns OTHER MAP SHEETS: Nil 15-0064 116B 6404 13925 BUNOZ, E.M. 1904 Brief sketch of the work of the Catholic Church in the Yukon. The Northern Light, Dawson, pp. 6-10. MAIN SUBJECT: Historic Resources OTHER SUBJECTS: Nil OTHER MAP SHEETS: Nil 15-0065 116B 6404 13925 BUSH, E.F. 1972 Fort Herchmer, Dawson: past and present. Canada, Dept. of Indian Affairs and Northern Development, National and Historic Parks Branch, National Historic Sites Service, Manuscript report no. 78. MAIN SUBJECT: Historic Resources OTHER SUBJECTS: Tourism and Recreation Services OTHER MAP SHEETS: Nil 15-0066 116B 6404 13925 BUSH, E.F. 1973 Banking in the Klondike, 1898-1968. Canada, Dept. of Indian Affairs and Northern Devleopment, National Historic Parks and Sites Branch, Manuscript report no. 118. 128 pp. MAIN SUBJECT: Historic Resources OTHER SUBJECTS: Settlement Patterns OTHER MAP SHEETS: Nil

15-0067 116B 6404 13925 CANADA, NATIONAL HISTORIC PARKS AND SITES BRANCH 1974 Dawson City conservation study, Canada, Dept. of Indian Affairs and Northern Development, National Historic Parks and Sites Branch. Vols. 1-4. MAIN SUBJECT: Historic Resources OTHER SUBJECTS: Tourism and Recreation Services OTHER MAP SHEETS: Nil 15-0068 116B 6404 13925 CANADA, NORTHERN ADMINISTRATION BRANCH 1962 North. Special Klondike issue. Canada, Dept. of Northern Affairs and Natural Resources, Northern Administration Branch, pp. 1-45. MAIN SUBJECT: Historic Resources OTHER SUBJECTS: Settlement Patterns/Tourism and **Recreation Services** OTHER MAP SHEETS: Nil 15-0069 116B 6404 13925 CANADA, HISTORIC SITES AND MONUMENTS BOARD 1967 Early buildings of Dawson. Agenda Paper 1967-16. Canada, Dept. of Indian Affairs and Northern Development, Historic Sites and Monuments Board. 184 pp. MAIN SUBJECT: Historic Resources OTHER SUBJECTS: Nil OTHER MAP SHEETS: Nil 15-0070 116B 6404 13925 CANADA, PARKS CANADA 1975 List of the historic buildings at Dawson owned by Parks Canada. Canada, Dept. of Indian Affairs and Northern Development, Parks Canada. MAIN SUBJECT: Historic Resources OTHER SUBJECTS: Tourism and Recreation Services OTHER MAP SHEETS: Nil 15-0071 116B 6404 13925 CANADIAN WEEKLY BULLETIN 1962 News notes. Canadian Weekly Bulletin, vol. 17, no. 1-52. Ottawa. MAIN SUBJECT: Historic Resources OTHER SUBJECTS: Nil OTHER MAP SHEETS: Nil

15-0072 116B 6404 13925 DAWSON CITY GOLD RUSH FESTIVAL 1962 Souvenir Program. Unpublished. MAIN SUBJECT: Historic Resources OTHER SUBJECTS: Tourism and Recreation Services OTHER MAP SHEETS: Nil 15-0073 116B 6404 13925 FAULKNER, V.A.B. n.d. Historic buildings - Dawson, Yukon Territory. Unpublished Typescript. 15 pp. MAIN SUBJECT: Historic Resources OTHER SUBJECTS: Nil OTHER MAP SHEETS: Nil 15-0074 116B 6404 13925 GARRETT, R.M., A. ROGATNICK 1962 The Grand Palace Theatre. Royal Architectural Institute of Canada Journal 39(4):61-66. MAIN SUBJECT: Historic Resources OTHER SUBJECTS: Nil OTHER MAP SHEETS: Nil 15-0075 116B 6404 13925 GUTSELL, B. 1953 Dawson City. Geographical Bulletin No. 3. MAIN SUBJECT: Historic Resources OTHER SUBJECTS: Nil OTHER MAP SHEETS: Nil 15-0076 116B 6404 13925 HEATHCOTE, F.W. 1908 A banking outpost. Journal of the Canadian Banker's Association, October. MAIN SUBJECT: Historic Resources OTHER SUBJECTS: Settlement Patterns OTHER MAP SHEETS: Nil 15-0077 116B 6404 13925 INNES-TAYLOR, A. 1963 Information on old locomotives at Dawson City, Yukon Territory. Unpublished. 2 pp. Whitehorse, Y.T. MAIN SUBJECT: Historic Resources OTHER SUBJECTS: Nil OTHER MAP SHEETS: Nil

15-0078 116B 6404 13925 FAULKNER, V.A.B. 1969 List of recommended sites and areas of historic interest in Dawson area. Unpublished Personal Report. MAIN SUBJECT: Historic Resources OTHER SUBJECTS: Nil OTHER MAP SHEETS: Nil 15-0079 116B 6404 13925 BUSH, E.F. 1971 The Dawson daily news. Journalism on Canada's last frontier. Canada, Dept. of Indian Affairs and Northern Development, National Historic Parks and Sites Branch, Manuscript report no. 48. MAIN SUBJECT: Historic Resources OTHER SUBJECTS: Settlement Patterns OTHER MAP SHEETS: Nil 15-0080 116B 6404 13925 PALMER, F. 1899 Government and security in the Klondike. Forum 26: 603-614. MAIN SUBJECT: Historic Resources OTHER SUBJECTS: Settlement Patterns OTHER MAP SHEETS: Nil 15-0081 116B 6404 13925 PARMI, E.S. 1970 Recent important acquisitions - books on the Yukon. Polar Notes 10:66-72. MAIN SUBJECT: Historic Resources OTHER SUBJECTS: Nil OTHER MAP SHEETS: Nil 15-0082 105D 6404 13926 ROSS, V. 1922 The history of the Canadian Bank of Commerce, vol. 2. Pages 137-198 In The Yukon Adventure, Chapter III. Oxford University Press, Toronto. MAIN SUBJECT: Historic Resources OTHER SUBJECTS: Settlement Patterns OTHER MAP SHEETS: 116B 15-0083 116B 6404 13925 SERVICE, R.W. 1972 Collected poems of Robert Service. Dodd, Mead and Company, New York. 735 pp. MAIN SUBJECT: Historic Resources OTHER SUBJECTS: Nil OTHER MAP SHEETS: Nil

15-0084 116B 6404 13925 VOISEY, P. 1971 Dawson City, a case study in frontier urbanization 1896-1902. Essay for History 486, University of Calgary, Calgary, Alberta. 52 pp. MAIN SUBJECT: Historic Resources OTHER SUBJECTS: Settlement Patterns OTHER MAP SHEETS: Nil 15-0085 116B 6404 13925 WARNER, I. 1963 A museum for Dawson City. North, July-August, pp. 13-16. MAIN SUBJECT: Historic Resources OTHER SUBJECTS: Nil OTHER MAP SHEETS: Nil 15-0086 116B 6404 13925 WARNER, I. 1968 The cemeteries at Dawson. North 15:12-15. MAIN SUBJECT: Historic Resources OTHER SUBJECTS: Nil OTHER MAP SHEETS: Nil 15-0087 105D 6404 13925 WARNER, I. 1975 Taylor and Drury Ltd., Yukon merchants. Alaska Journal 5(2):74-80. MAIN SUBJECT: Historic Resources OTHER SUBJECTS: Nil OTHER MAP SHEETS: 116B 15-0088 1168 6404 13925 WOODSIDE, H.J. 1901 Dawson as it is. Canadian Magazine, September, pp. 403-413. MAIN SUBJECT: Historic Resources OTHER SUBJECTS: Nil OTHER MAP SHEETS: Nil 15-0089 116B 6404 13925 YUKON TERRITORY, RECORDS 1944 Dawson Flood, 1944. Vol. 63, File no. 35475. Whitehorse, Y.T. MAIN SUBJECT: Historic Resources OTHER SUBJECTS: Settlement Patterns OTHER MAP SHEETS: Nil

```
15-0090 105D 6043 13503
BUCKSAR, R.G.
1973 Canada's emerging northern metropolis. Habitat 16(5-6):
     39-43.
     MAIN SUBJECT: Historic Resources
     OTHER SUBJECTS: Settlement Patterns
     OTHER MAP SHEETS: Nil
15-0091 105D 6043 13503
DEMERS, F.J.A.
1906 Annual report of Inspector F.J.A. Demers. Royal North-
     west Mounted Police, Annual Report, 1905, Part II. White-
     horse.
     MAIN SUBJECT: Historic Resources
     OTHER SUBJECTS: Nil
     OTHER MAP SHEETS: Nil
15-0092 105D 6043 13503
DIOCESAN BOARD OF THE WOMEN'S AUXILIARY OF YUKON
1964 Five pioneer women of the Anglican Church in the Yukon.
     Published by Diocesan Board of the Women's Auxiliary
     of Yukon.
     MAIN SUBJECT: Historic Resources
     OTHER SUBJECTS: Nil
     OTHER MAP SHEETS: Nil
15-0093 105D 6043 13503
KELLETT, G.
1968 The houses of Whitehorse. North 15(Jan.-Feb.):18-23.
     MAIN SUBJECT: Historic Resources
      OTHER SUBJECTS: Nil
     OTHER MAP SHEETS: Nil
15-0094 117D 6933 13854
GODSELL, P.H.
1942 The passing of Herschel Island. Royal Canadian Mounted
      Police Quarterly 9(4):380-392.
     MAIN SUBJECT: Historic Resources
     OTHER SUBJECTS: Nil
     OTHER MAP SHEETS: Nil
15-0095 117D 6933 13854
KEMP, V.A.M.
1958 Without fear, favour or affection. Longmans, Green.
      Toronto. 264 pp.
     MAIN SUBJECT: Historic Resources
      OTHER SUBJECTS: Nil
      OTHER MAP SHEETS: Nil
```

15-0096 117D 6933 13854 KENTING OILFIELD SERVICES LTD. Background notes on Herschel Island. Unpublished Typescript. n.d. MAIN SUBJECT: Historic Resources OTHER SUBJECTS: Nil OTHER MAP SHEETS: Nil 15-0097 105D 6933 13854 PEAKE, F.A. 1964 The life and work of Isaac O. Stringer, Archbishop of Rupert's Land, sometime Bishop of Yukon, first missionary to the Eskimos at Herschel Island. Unpublished D.D Thesis, Anglican Church of Canada, General Synod Ontario. London, Ontario. 379 pp. MAIN SUBJECT: Historic Resources OTHER SUBJECTS: Nil OTHER MAP SHEETS: 116B 117D 15-0098 117D 6933 13854 STEVENSON, A. 1968 Whaler's wait. North 15(5):24-31. MAIN SUBJECT: Historic Resources OTHER SUBJECTS: Nil OTHER MAP SHEETS: Nil 15-0099 117D 6933 13854 STEVENSON, A. 1968 Herschel haven. North 15(6):24-32. MAIN SUBJECT: Historic Resources OTHER SUBJECTS: Nil OTHER MAP SHEETS: Nil 15-0100 117D 6933 13854 STEVENSON, A. 1969 Lawless land. North 16(1):22-30. MAIN SUBJECT: Historic Resources OTHER SUBJECTS: Nil OTHER MAP SHEETS: Nil 15-0101 117D 6933 13854 WARNER, I. 1973 Herschel Island. Alaska Journal 3(3):130-143. MAIN SUBJECT: Historic Resources OTHER SUBJECTS: Native Peoples OTHER MAP SHEETS: Nil

15-0102 117D 6933 13854 YUKON TERRITORY, RECORDS 1924 Anglican mission - Herschel Island, 1924-1928. Vol. 56, File no. 33821. Whitehorse, Y.T. MAIN SUBJECT: Historic Resources OTHER SUBJECTS: Nil OTHER MAP SHEETS: Nil 15-0103 117D 6933 13854 YUKON TERRITORY, RECORDS 1925 Herschel Island - RCMP records, 1925-1955. Vol. 56, File no. 33839. Whitehorse, Y.T. MAIN SUBJECT: Historic Resources OTHER SUBJECTS: Nil OTHER MAP SHEETS: Nil 15-0104 105D 6043 13503 MacBRIDE, W.D. 1945 A brief history of the White Pass and Yukon route and the trails of '98. Unpublished, Whitehorse. 12 pp. MAIN SUBJECT: Historic Resources OTHER SUBJECTS: Transportation OTHER MAP SHEETS: Nil 15-0105 105D 6043 13503 MARTIN, C. 1969 Gold rush, narrow gage: the story of the White Pass and Yukon route. Trans-Anglo Books, Los Angeles. 96 pp. MAIN SUBJECT: Historic Resources OTHER SUBJECTS: Transportation OTHER MAP SHEETS: Nil 15-0106 105D 6043 13503 WHITE PASS AND YUKON ROUTE 1901 Winter service: passenger, mail, express and freight to Dawson, season of 1901-1902. Winter Route Bulletin 2. December 1. MAIN SUBJECT: Historic Resources OTHER SUBJECTS: Transportation OTHER MAP SHEETS: Nil 15-0107 105A 6247 13720 CAMPBELL, R.B. 1882 The discovery and exploration of the Yukon (Pelly) River. Fifth Book of Reading Lessons, Royal Readers, Special Canadian Series. Thomas Nelson and Sons and James Campbell and Son, Toronto, pp. 435-443. MAIN SUBJECT: Historic REsources OTHER SUBJECTS: Nil OTHER MAP SHEETS: 105F 105G 105H 105K 105L 115I

15-0108 105A 6404 13925 CRESSWELL, R.H.S. 1963 Inland trail to the Klondike. Alaska Sportsman 29 (2-3), (5-8), (10-11).MAIN SUBJECT: Historic Resources OTHER SUBJECTS: Nil OTHER MAP SHEETS: 105D 105E 105F 105G 105H 105K 105L 115I 115J 1150 116B 15-0109 105A 6404 13925 WALKER, F. 1959 Overland trail to the Klondike. Alberta Historical Review, Winter, pp. 1-7. MAIN SUBJECT: Historic Resources OTHER SUBJECTS: Nil OTHER MAP SHEETS: 105D 105E 105F 105G 105H 105K 105L 115I 115J 1150 116B 15-0110 116B 6426 14033 BERTON, P. 1958 Fortymile: American outpost in the Canadian north. University of Toronto Quarterly xxii(4):413-423. MAIN SUBJECT: Historic Resources OTHER SUBJECTS: Nil OTHER MAP SHEETS: Nil 15-0111 105C 6010 13245 TESLIN WOMEN'S INSTITUTE 1972 A history of the settlement of Teslin. 22 pp. MAIN SUBJECT: Historic Resources OTHER SUBJECTS: Nil OTHER MAP SHEETS: 116B 15-0112 1160 6725 14059 HUNTER-TRADER-TRAPPER 1913 Rampart House, Yukon Territory. Hunter-Trader-Trapper 26:33-36. MAIN SUBJECT: Historic Resources OTHER SUBJECTS: Nil OTHER MAP SHEETS: Nil 15-0113 116B 6426 14033 INNES-TAYLOR, A. 1967 Early history of Fortymile and the Yukon. Unpublished. 5 pp. Whitehorse, Y.T. MAIN SUBJECT: Historic Resources OTHER SUBJECTS: Nil OTHER MAP SHEETS: Nil

```
15-0114 116B 6426 14033
JONES, C.
1973 New pages in the history of the Fortymile. Alaska
      39(2):33+.
     MAIN SUBJECT: Historic Resources
     OTHER SUBJECTS: Nil
     OTHER MAP SHEETS: Nil
15-0115 1150 6404 13925
LOTZ, J., A. INNES-TAYLOR
1967 The Yukon ditch. Canadian Geographical Journal 74(4):
      124-131.
     MAIN SUBJECT: Historic Resources
     OTHER SUBJECTS: Quaternary Geoscience
     OTHER MAP SHEETS: 116B
15-0116 1160 6735 13950
MOON, P.
1969 The mounties' last dog patrol. Canadian Magazine,
      pp. 2-6.
     MAIN SUBJECT: Historic Resources
     OTHER SUBJECTS: Nil
     OTHER MAP SHEETS: Nil
15-0117
VOID
15-0118
VOID
15-0119 1151 6426 14033
SYNERGY WEST LTD.
1974 The identification of a restoration/preservation pro-
      gram for Fort Selkirk and Fortymile, Y.T. Yukon Ter-
     ritory, Dept. of Tourism, Conservation and Information
      Services, Tourism and Information Branch, Whitehorse.
      63 pp.
     MAIN SUBJECT: Historic Resources
      OTHER SUBJECTS: Tourism and Recreation Services
      OTHER MAP SHEETS: 116B
```

15-0120 105C 6300 13300 DAVIDSON, G. 1901 Explanation of an Indian map of the rivers, lakes, trails and mountains from the Chilkaht to the Yukon. Reprint from Mazama, April, pp. 75-82. MAIN SUBJECT: Historic Resources OTHER SUBJECTS: Native Peoples OTHER MAP SHEETS: 105D 105E 105F 105K 105L 115A 115B 115G 115H 115J 15-0121 105D 6100 13400 DICKSON, H.G. 1904 Map of Alsek, Kaskawulsh and Kluane Division of the Whitehorse mining division. Scale 1 inch = 9 mi. MAIN SUBJECT: Historic Resources OTHER SUBJECTS: Nil OTHER MAP SHEETS: 105E 115H 15-0122 105A 6742 13620 MacGREGOR, J.G. 1970 The Klondike rush through Edmonton, 1897-1898. Toronto, McClelland and Stewart. 274 pp. MAIN SUBJECT: Historic Resources OTHER SUBJECTS: Nil OTHER MAP SHEETS: 105C 105D 105E 105F 105G 105H 105K 105L 105M 105N 1050 106C 106D 106E 106K 106L 115I 115J 1150 115P 116B 116G 116I 116J 1160 116P 15-0123 1150 6426 14033 RICKARD, T.A. 1943 The Klondike rush. Canadian Mining Journal 64:219-227. MAIN SUBJECT: Historic Resources OTHER SUBJECTS: Nil OTHER MAP SHEETS: 116B 15-0124 115G 6115 13840 YUKON TERRITORY, RECORDS 1935 Scientific expedition to Kluane Lake, 1935-1937. Vol. 59, File No. 34614. MAIN SUBJECT: Historic Resources OTHER SUBJECTS: Nil OTHER MAP SHEETS: Nil 15-0125 ALL 6940 14100 BEGG, A. 1896 Notes on the Yukon country. Scottish Geographical Magazine 12:553-559. MAIN SUBJECT: Historic Resources OTHER SUBJECTS: Nil OTHER MAP SHEETS: ALL

15-0126 ALL 6940 14100 BOSTOCK, H.S. 1972 Yukon Territory. Canadian Geographical Journal 85(4): 116-129. MAIN SUBJECT: Historic Resources OTHER SUBJECTS: Meteorology/Quaternary Geoscience/ Vegetation OTHER MAP SHEETS: ALL 15-0127 ALL 6940 14100 BURPEE, L.J. n.d. Western exploration, 1840-1867. II - The far north and the Yukon. Pages 293-313 In Shortt, A. and A.G. Doughty, (Eds.). Canada and its provinces 5. ca. 1917. MAIN SUBJECT: Historic Resources OTHER SUBJECTS: Nil OTHER MAP SHEETS: Nil 15-0128 ALL 6940 14100 BUSH, E.F. 1974 Commissioners of the Yukon, 1897-1918. Canada, Dept. of Indian Affairs and Northern Development, Canadian Historic Sites, Occasional Papers in Archaeology and History, No. 10, pp. 97-156. Ottawa. MAIN SUBJECT: Historic Resources OTHER SUBJECTS: Nil OTHER MAP SHEETS: ALL 15-0129 ALL 6940 14100 CAMPBELL, R. 1958 Two journals of Robert Campbell (Chief Factor, Hudson's Bay Company) 1808-1853. Limited Edition. MAIN SUBJECT: Historic Resources OTHER SUBJECTS: Nil OTHER MAP SHEETS: ALL 15-0130 ALL 6940 14100 CANADA, NATIONAL AND HISTORIC PARKS BRANCH 1968 National historic sites policy. Canada, Dept. of Indian Affairs and Northern Development, National and Historic Parks Branch, Ottawa. 15 pp. MAIN SUBJECT: Historic Resources OTHER SUBJECTS: Nil OTHER MAP SHEETS: ALL 15-0131 ALL 6940 14100 CANADA, NATIONAL AND HISTORIC PARKS BRANCH 1972 National historic sites policy. Canada, Dept. of Indian Affairs and Northern Development, National and Historic Parks Branch, Ottawa. 14 pp. MAIN SUBJECT: Historic Resources OTHER SUBJECTS: Nil OTHER MAP SHEETS: ALL

15-0132 ALL 6940 14100 CRUIKSHANK, J. 1961 The early Yukon. Royal Canadian Mounted Police Quarterly, July, pp. 30-32. MAIN SUBJECT: Historic Resources OTHER SUBJECTS: Nil OTHER MAP SHEETS: ALL 15-0133 ALL 6940 14100 DAWSON, G.M. n.d. Correspondence, notebook, diary and articles on geology. Also documents concerning the Yukon/Alaska boundary dispute. McGill University Library, Ref. CH418.002 and CH419.002. 1886-1897. MAIN SUBJECT: Historic Resources OTHER SUBJECTS: Nil OTHER MAP SHEETS: ALL 15-0134 ALL 6940 14100 DAWSON, G.M. n.d. Historical note on events in the Yukon district. Review of Historical Publications II:173-189. MAIN SUBJECT: Historic Resources OTHER SUBJECTS: Nil OTHER MAP SHEETS: ALL 15-0135 ALL 6940 14100 DOUTHWAITE, L.C. The Royal Canadian Mounted Police. Blackie and Son, 1939 London, England. 281 pp. MAIN SUBJECT: Historic Resources OTHER SUBJECTS: Nil OTHER MAP SHEETS: ALL 15-0136 ALL 6940 14100 DOWN, M.M. 1858-1958: a century of service. Sisters of Saint 1966 Ann, Victoria, B.C. 195 pp. MAIN SUBJECT: Historic Resources OTHER SUBJECTS: Nil OTHER MAP SHEETS: Nil 15-0137 ALL 6940 14100 FITZ-GERALD, W.G. Policing the wilderness. Outlook 87:431-439. 1907 MAIN SUBJECT: Historic Resources OTHER SUBJECTS: Nil OTHER MAP SHEETS: ALL

15-0138 ALL 6940 14100 GARTRELL, G.E. 1970 The work of the churches in the Yukon during the era of the Klondike gold rush. M.A. Thesis, University of Western Ontario. 177 pp. MAIN SUBJECT: Historic Resources OTHER SUBJECTS: Nil OTHER MAP SHEETS: ALL 15-0139 ALL 6940 14100 GERRARD, L. 1975 A brief history of Yukon settlements. Compiled for the Research Institute of Northern Canada. Unpublished report. MAIN SUBJECT: Historic Resources OTHER SUBJECTS: Settlement Patterns OTHER MAP SHEETS: ALL 15-0140 ALL 6940 14100 **GLENBOW-ALBERTA INSTITUTE** Roval Canadian Mounted Police. Glenbow Archives Series n.d. no. 5 (A bibliography of resource material). Glenbow-Alberta Institute, Calgary. 102 pp. Circa 1972. MAIN SUBJECT: Historic Resources OTHER SUBJECTS: Nil OTHER MAP SHEETS: ALL 15-0141 ALL 6940 14100 DISHER, A.L. 1962 The long march of the Yukon field force. Beaver, Outfit 293, pp. 4-15. MAIN SUBJECT: Historic Resources OTHER SUBJECTS: Nil OTHER MAP SHEETS: ALL 15-0142 ALL 6940 14100 FETHER, R.C. 1936 The Yukon field force. Pages 64-78 In The Royal Canadian Regiment. Gazette Printing Company, Montreal. MAIN SUBJECT: Historic Resources OTHER SUBJECTS: Nil OTHER MAP SHEETS: ALL 15-0143 ALL 6940 14100 CANADA, DEPT. OF NATIONAL DEFENCE 1950 The Yukon Field Force 1898-1900. Canada, Dept. of National Defence, Army Historical Section. Canadian Army Journal, Nov., pp. 30-34. MAIN SUBJECT: Historic Resources OTHER SUBJECTS: Nil OTHER MAP SHEETS: ALL

15-0144 ALL 6940 14100 HALDENDY, A. 1963 The Anglican Church in Yukon. An address delivered at Dawson Kiwanis Club, May 1963. 14 pp. MAIN SUBJECT: Historic Resources OTHER SUBJECTS: Settlement Patterns OTHER MAP SHEETS: ALL 15-0145 ALL 6940 14100 INNES-TAYLOR, A. n.d. A schematic study of the Yukon Territory - June, July, August, September and October. Unpublished. Whitehorse, Y.T. 13 pp. MAIN SUBJECT: Historic Resources OTHER SUBJECTS: Archaeological Resources OTHER MAP SHEETS: ALL 15-0146 ALL 6940 14100 INNES-TAYLOR, A. Some notes regarding the history of the Yukon. Unn.d. published. Whitehorse, Y.T. 28 pp. MAIN SUBJECT: Historic Resources OTHER SUBJECTS: Nil OTHER MAP SHEETS: ALL 15-0147 ALL 6940 14100 INNES-TAYLOR, A. 1966 Schematic study of historic places on the rivers of the Yukon and of places along trails that lead to the Klondike. Unpublished. Whitehorse, Y.T. 14 pp. MAIN SUBJECT: Historic Resources OTHER SUBJECTS: Nil OTHER MAP SHEETS: ALL 15-0148 ALL 6940 14100 INNES-TAYLOR, A. n.d. A comprehensive inventory of sites and areas of historic significance in the Yukon Territory (not including Dawson City). Includes an outline justifying declaration of a historic site and recommends action to be taken in respect to each site, restoration, preservation, etc., and recommends priorities. Unpublished personal report. Whitehorse, Y.T. MAIN SUBJECT: Historic Resources OTHER SUBJECTS: Nil OTHER MAP SHEETS: ALL

15-0149 ALL 6940 14100 INNES-TAYLOR, A. 1964 Location of some territorial historic sites in the Yukon Territory, 1964-1969. Unpublished photograph album. Whitehorse, Y.T. MAIN SUBJECT: Historic Resources OTHER SUBJECTS: Nil OTHER MAP SHEETS: ALL 15-0150 ALL 6940 14100 MATHEWS, R. 1968 The Yukon. Rivers of America Series, New York. 313 pp. MAIN SUBJECT: Historic Resources OTHER SUBJECTS: Settlement Patterns OTHER MAP SHEETS: ALL 15-0151 ALL 6940 14100 MINTER, R. 1966 Historical sketch of the Yukon Territory. Western Miner 39(8):54, 56-58, 60, 62, 64. MAIN SUBJECT: Historic Resources OTHER SUBJECTS: Nil OTHER MAP SHEETS: ALL 15-0152 ALL 6940 14100 MINTER, R. 1966 An historical sketch of the Yukon Territory. Pages 5-17 In Yukon resources today and tomorrow. Proceedings of the Second Yukon Northern Resources Conference, March, 1966, Whitehorse. MAIN SUBJECT: Historic Resources OTHER SUBJECTS: Nil OTHER MAP SHEETS: ALL 15-0153 ALL 6940 14100 MOORE, W. 1888 Exploration report on the Yukon Territory. Sessional paper of British Columbia. MAIN SUBJECT: Historic Resources OTHER SUBJECTS: Nil OTHER MAP SHEETS: ALL 15-0154 ALL 6940 14100 MURRAY, A.H. 1848 Journal of the Yukon, 1847-1848. Government Printing Bureau, Ottawa. 125 pp. MAIN SUBJECT: Historic Resources OTHER SUBJECTS: Nil OTHER MAP SHEETS: ALL

15-0155 ALL 6940 14100 PARNELL, C. 1942 Campbell of the Yukon. Beaver, June, pp. 4-6; Sept., pp. 16-18; December, pp. 23-27. MAIN SUBJECT: Historic Resources OTHER SUBJECTS: Nil OTHER MAP SHEETS: ALL 15-0156 ALL 6940 14100 PLACE, M.T. 1967 The Yukon. New York, Washburn. 211 pp. MAIN SUBJECT: Historic Resources OTHER SUBJECTS: Tourism and Recreation Services OTHER MAP SHEETS: ALL 15-0157 ALL 6940 14100 **PROVINCE PUBLISHING COMPANY** Map of the Klondyke and the Canadian Yukon routes 1897 thereto. Compiled by Province Publishing Company, Vancouver and Victoria. MAIN SUBJECT: Historic Resources OTHER SUBJECTS: Nil OTHER MAP SHEETS: ALL 15-0158 VOID 15-0159 ALL 6940 14100 SAWYERS, T.J. 1966 A history of the Church in the Yukon. B.D. thesis, University of Alberta, Edmonton. 123 pp. MAIN SUBJECT: Historic Resources OTHER SUBJECTS: Nil OTHER MAP SHEETS: ALL 15-0160 ALL 6940 14100 SOUGHAN, D.W. 1969 Call of the Yukon today. Geographical Magazine 41(5):357-361. MAIN SUBJECT: Historic Resources OTHER SUBJECTS: Settlement Patterns OTHER MAP SHEETS: ALL

15-0161 ALL 6940 14100 TURENNE, E. 1963 A century of history. The Catholic Church in the Yukon, 1862-1963. Address delivered at Dawson Kiwanis Club, April 23. 8 pp. MAIN SUBJECT: Historic Resources OTHER SUBJECTS: Nil OTHER MAP SHEETS: ALL 15-0162 ALL 6940 14100 SYNERGY WEST LTD. 1974 Historic sites evaluation, Yukon. Report prepared for Yukon Territory, Dept. of Tourism, Conservation and Information Services, Tourism and Information Branch, Whitehorse. 30 pp. MAIN SUBJECT: Historic Resources OTHER SUBJECTS: Nil OTHER MAP SHEETS: ALL 15-0163 ALL 6940 14100 WARNER, I. 1973 One hundred proud years: Royal Canadian Mounted Police. Alaska 39(11):18+ MAIN SUBJECT: Historic Resources OTHER SUBJECTS: Nil OTHER MAP SHEETS: ALL 15-0164 ALL 6940 14100 WHYARD, F. 1962 The first hundred years. North, Jan-Feb, pp. 30-32. MAIN SUBJECT: Historic Resources OTHER SUBJECTS: Nil OTHER MAP SHEETS: ALL 15-0165 ALL 6940 14100 WILSON, C. 1970 Campbell of the Yukon. Macmillan of Canada, Toronto. 189 pp. MAIN SUBJECT: Historic Resources OTHER SUBJECTS: Nil OTHER MAP SHEETS: ALL 15-0166 ALL 6940 14100 WOOD, Z.T. Notes on activities of Northwestern Mounted Police in n.d. the Yukon, and newspaper clippings from 1903. 1903 and 1909. Manuscript in Public Archives of Canada, PAC-MG30(E 14). MAIN SUBJECT: Historic Resources OTHER SUBJECTS: Nil OTHER MAP SHEETS: ALL

15-0167 ALL 6940 14100 WOODALL, R.G. 1964 The postal history of the Yukon Territory. Published by the author, Holtwood, Wimborne, Dorset, England. MAIN SUBJECT: Historic Resources OTHER SUBJECTS: Transportation OTHER MAP SHEETS: ALL 15-0168 ALL 6940 14100 WRIGHT, A.A. 1966 Yukon paperback. North 13(2):18-20. MAIN SUBJECT: Historic Resources OTHER SUBJECTS: Nil OTHER MAP SHEETS: ALL 15-0169 ALL 6940 14100 YUKON TERRITORY, RECORDS 1941 Royal Canadian Mounted Police, correspondence and reports, 1941-1950. Vol. 62, File No. 35411. Whitehorse, Y.T. MAIN SUBJECT: Historic Resources OTHER SUBJECTS: Nil OTHER MAP SHEETS: ALL 15-0170 ALL 6940 14100 ZASLOW, M. 1971 The opening of the Canadian north, 1870-1914. McClelland and Stewart Ltd., Toronto. 339 pp. MAIN SUBJECT: Historic Resources OTHER SUBJECTS: Nil OTHER MAP SHEETS: ALL 15-0171 ALL 6940 14100 SAWATSKY, D. 1975 Ghost town trails of the Yukon. Stagecoach Publishing Company, Langley, B.C. MAIN SUBJECT: Historic Resources OTHER SUBJECTS: Tourism and Recreation Services OTHER MAP SHEETS: ALL

```
15-0172 ALL 6940 14100
THOMPSON, A.
1908 Government of the Yukon. Alaska-Yukon Magazine
      5:413-414.
      MAIN SUBJECT: Historic Resources
      OTHER SUBJECTS: Nil
      OTHER MAP SHEETS: ALL
15-0173 ALL 6940 14100
SIFTON, C.
1899 Yukon administration. Speech to the House of Commons,
      Ottawa, March 30 and April 4, 1899. 42 pp.
      MAIN SUBJECT: Historic Resources
      OTHER SUBJECTS: Nil
      OTHER MAP SHEETS: ALL
15-0174
VOID
15-0175 ALL 6940 14100
U.S. DEPARTMENT OF TRADE AND LABOR
1904 Production and trade of Yukon Territory. Monthly
     Consular Reports No. 291, Dec., pp. 191-193.
     MAIN SUBJECT: Historic Resources
      OTHER SUBJECTS: Nil
     OTHER MAP SHEETS: ALL
15-0176
VOID
15-0177 ALL 6940 14100
WALSH, J.M.
1898 Report respecting the Yukon district. Prepared for
      Canada, Department of the Interior, Ottawa. 28 pp.
      MAIN SUBJECT: Historic Resources
      OTHER SUBJECTS: Nil
      OTHER MAP SHEETS: ALL
```

15-0178 ALL 6940 14100 BROWN, J.N.E. The evolution of law and government in the Yukon Tern.d. ritory. University of Toronto Studies, History and Economics Series, 1902-1907, Vol. 2, pp. 197-212. MAIN SUBJECT: Historic Resources OTHER SUBJECTS: Nil OTHER MAP SHEETS: ALL 15-0179 ALL 6940 14100 BROOKS, A.H. 1906 Recent publications on Alaska and Yukon Territory. Economic Geologist 1:340-359. MAIN SUBJECT: Historic Resources OTHER SUBJECTS: Bedrock Geology/Economic Minerals OTHER MAP SHEETS: ALL 15-0180 ALL 6940 14100 MORRISON, D.R. 1968 The politics of the Yukon Territory, 1898-1909. University of Toronto Press, Toronto. 136 pp. MAIN SUBJECT: Historic Resources OTHER SUBJECTS: Nil OTHER MAP SHEETS: ALL 15-0181 116B 6404 13925 HELPER, R. 1945 The Yukon gold rush: a study in social disorganization and reorganization. M.A. thesis, University of Toronto. 343 pp. MAIN SUBJECT: Historic Resources OTHER SUBJECTS: Nil OTHER MAP SHEETS: Nil 15-0182 ALL 6940 14100 CANADA, DEPARTMENT OF THE INTERIOR 1907 The Yukon Territory, its history and resources. Issued by direction of Hon. Frank Oliver, Minister of the Interior, Ottawa. Government Printing Bureau, Ottawa. 140 pp. MAIN SUBJECT: Historic Resources OTHER SUBJECTS: Settlement Patterns/Economic Minerals OTHER MAP SHEETS: ALL

15-0183 ALL 6940 14100 CANADA, DEPARTMENT OF THE INTERIOR 1909 The Yukon Territory, its history and resources. 2nd Edition, Revised and Enlarged. Issued by direction of Hon. Frank Oliver, Minister of the Interior, Ottawa. Government Printing Bureau, Ottawa. 181 pp. MAIN SUBJECT: Historic Resources OTHER SUBJECTS: Settlement Patterns/Economic Minerals OTHER MAP SHEETS: ALL 15-0184 ALL 6940 14100 CANADA, LANDS, PARKS AND FOREST BRANCH 1943 The Yukon Territory. A brief description of its administration, resources, and development. Canada, Dept. of Mines and Resources, Bureau of Northwest Territories and Yukon Affairs, Lands, Parks and Forest Branch, Ottawa. 31 pp. MAIN SUBJECT: Historic Resources

OTHER SUBJECTS: Settlement Patterns OTHER MAP SHEETS: ALL



YUKON LAND AND RESOURCE INVENTORY

BIBLIOGRAPHIC INDEX BOOK

SUBJECT CATEGORY 17 NATIVE PEOPLES

GOVERNMENT OF THE YUKON TERRITORY

Canada Copyrights Reserved 1977

17-0001 1160 6735 13950 ALFORD, M.E. 1964 Old Crow. Alaska Sportsman 30(2):22-24. MAIN SUBJECT: Native Peoples OTHER SUBJECTS: Settlement Patterns OTHER MAP SHEETS: Nil 17-0002 105A 6159 13226 ALFRED, B.M., et al. 1972 Blood groups and red cell enzymes of the Ross River (northern Tutchone) and Upper Liard (Slave) Indians. American Journal of Physical Anthropology 36(2):161-164. MAIN SUBJECT: Native Peoples OTHER SUBJECTS: Settlement Patterns OTHER MAP SHEETS: 105F 17-0003 1160 6735 13950 ANDERSEN, K.L., et al. 1960 Physical fitness of Arctic Indians. Journal of Applied Physiology 15:645-648. MAIN SUBJECT: Native Peoples OTHER SUBJECTS: Settlement Patterns OTHER MAP SHEETS: Nil 17-0004 105C 6600 13300 ARCAND, B. 1966 Ethnographic des Tutchone: Organization Socio-economique et processus acculturatif. Mémoire soumis à la Faculté des Sciences Sociales, Economiques, et Politique, Dept. d'Anthropologie de l'Université de Montréal. MAIN SUBJECT: Native Peoples OTHER SUBJECTS: Settlement Patterns OTHER MAP SHEETS: 105D 105E 105F 105G 105H 105I 105J 105K 105L 105M 105N 1050 106C 106D 106F 115A 115B 115G 115H 115I 115J 1150 115P 17-0005 106C 6600 13300 ASKILDSEN, T. 1962 Indianerne ved Peel River. (The Peel River Indians.) Norsk Polarinstitutt, Arbok, 1960, pp. 62-69. MAIN SUBJECT: Native Peoples OTHER SUBJECTS: Settlement Patterns OTHER MAP SHEETS: 106D 106E 106F 106K 106L 116A 116B 116G 116H 116I

```
17-0006 1160 6735 13950
BALIKCI, A.
1963 Vunta Kutchin social change. A study of the people of
     Old Crow, Yukon Territory. Canada, Dept. of Northern
     Affairs and Natural Resources, Northern Co-ordination
     and Research Centre, Ottawa. 161 pp.
     MAIN SUBJECT: Native Peoples
     OTHER SUBJECTS: Settlement Patterns
     OTHER MAP SHEETS: Nil
17-0007 116J 6853 13628
BALIKCI, A.
1963 Family organization of the Vunta Kutchin. Arctic
     Anthropology 1(2):62-69.
     MAIN SUBJECT: Native Peoples
     OTHER SUBJECTS: Settlement Patterns
     OTHER MAP SHEETS: 1160 117A 117B
17-0008 1160 6735 13950
BALIKCI, A.
1968 Perspectives on the atomistic type society, bad friends.
     Human Organization 27(3):191-199.
     MAIN SUBJECT: Native Peoples
     OTHER SUBJECTS: Settlement Patterns
     OTHER MAP SHEETS: Nil
17-0009 ALL 6940 14100
BINNING, G.
1941 Indians of the Yukon. Royal Canadian Mounted Police
     Quarterly, pp. 64-65.
     MAIN SUBJECT: Native Peoples
     OTHER SUBJECTS: Settlement Patterns
     OTHER MAP SHEETS: ALL
17-0010 116J 6735 13950
BORAM, C.
1973 Kutchin guarrelling. United States Bureau of American
     Ethnology 12(4):437-448.
     MAIN SUBJECT: Native Peoples
     OTHER SUBJECTS: Settlement Patterns
     OTHER MAP SHEETS: 1160 117A 117B
```

17-0011 105C 6010 13243 BULLEN, E.L. 1968 An historical study of the education of the Indians of Teslin, Yukon Territory. M.Ed. Thesis, University of Alberta, Edmonton. 252pp. MAIN SUBJECT: Native Peoples OTHER SUBJECTS: Settlement Patterns OTHER MAP SHEETS: Nil 17-0012 ALL 6940 14100 CANADA, DEPT. OF INDIAN AFFAIRS AND NORTHERN DEVELOPMENT 1967 Indians of Yukon and Northwest Territories. Canada, Dept. of Indian Affairs and Northern Development, Ottawa. 20 pp. MAIN SUBJECT: Native Peoples OTHER SUBJECTS: Settlement Patterns OTHER MAP SHEETS: ALL 17-0013 ALL 6940 14100 CANADA, DEPT. OF INDIAN AFFAIRS AND NORTHERN DEVELOPMENT 1970 Indian affairs: facts and figures. Canada, Dept. of Indian Affairs and Northern Development, Ottawa. 49 pp. MAIN SUBJECT: Native Peoples OTHER SUBJECTS: Settlement Patterns OTHER MAP SHEETS: ALL 17-0014 ALL 6940 14100 CANADA, DEPT. OF INDIAN AFFAIRS AND NORTHERN DEVELOPMENT 1971 Education program report: British Columbia and Yukon. Canada, Dept. of Indian Affairs and Northern Development, Indian-Eskimo Program, Information Centre. One Volume. Ottawa. MAIN SUBJECT: Native Peoples OTHER SUBJECTS: Settlement Patterns OTHER MAP SHEETS: ALL 17-0015 ALL 6940 14100 CANADA, DEPT. OF INDIAN AFFAIRS AND NORTHERN DEVELOPMENT 1972 Schedule of Indian reserves and settlements. Canada, Dept. of Indian Affairs and Northern Development. MAIN SUBJECT: Native Peoples OTHER SUBJECTS: Settlement Patterns

OTHER MAP SHEETS: ALL

17-0016 ALL 6940 14100 CANADA, DEPT. OF INDIAN AFFAIRS AND NORTHERN DEVELOPMENT 1973 The Canadian Indian: Yukon and Northwest Territories. Canada, Dept. of Indian Affairs and Northern Development, Ottawa. MAIN SUBJECT: Native Peoples OTHER SUBJECTS: Settlement Patterns OTHER MAP SHEETS: ALL 17-0017 105D 6043 13505 COULTER, E.J. 1966 Indians on the move. Beaver, Outfit 297(1):49-53. MAIN SUBJECT: Native Peoples OTHER SUBJECTS: Settlement Patterns OTHER MAP SHEETS: Nil 17-0018 ALL 6940 14100 CRUIKSHANK, J.M. 1969 The role of northern Canadian women in social change. M.A. Thesis, University of British Columbia, Vancouver. 139 pp. MAIN SUBJECT: Native Peoples OTHER SUBJECTS: Settlement Patterns OTHER MAP SHEETS: ALL 17-0019 ALL 6940 14100 CRUIKSHANK, J. 1971 The potential of traditional societies and of anthropology, their predator. Anthropologica 13(1-2):129-142. MAIN SUBJECT: Native Peoples OTHER SUBJECTS: Settlement Patterns OTHER MAP SHEETS: ALL 17-0020 ALL 6940 14100 CRUIKSHANK, J. 1971 Matrifocal families in the Canadian north. Pages 39-53 In Ishwuran, K. (Ed.). The Canadian family. Holt Rinehart and Winston, Toronto. MAIN SUBJECT: Native Peoples OTHER SUBJECTS: Settlement Patterns OTHER MAP SHEETS: ALL 17-0021 ALL 6940 14100 CRUIKSHANK, J. (COMPILER) 1973 Yukon Indians history and cultures: a preliminary bibliography. Revised. 36 pp. MAIN SUBJECT: Native Peoples OTHER SUBJECTS: Settlement Patterns OTHER MAP SHEETS: ALL

17-0022 ALL 6940 14100 CRUIKSHANK, J. 1975 Becoming a woman in Athapaskan society; changing traditions on the Upper Yukon River. Western Canadian Journal of Anthropology 5(2):1-14. MAIN SUBJECT: Native Peoples OTHER SUBJECTS: Settlement Patterns OTHER MAP SHEETS: ALL 17-0023 ALL 6940 14100 CUMMING, P.A., N.H. MICKENBURG (EDITORS) 1972 Native rights in Canada. 2nd Edition. Toronto, Indian-Eskimo Association of Canada in association with General Publishing Company, pp. 194-199. MAIN SUBJECT: Native Peoples OTHER SUBJECTS: Settlement Patterns/Historic Resources OTHER MAP SHEETS: ALL 17-0024 095C 6300 12950 DARNELL, R. 1970 The Kaska aesthetic of speech use. Western Canadian Journal of Anthropology 2(1):130-139. MAIN SUBJECT: Native Peoples OTHER SUBJECTS: Settlement Patterns OTHER MAP SHEETS: 095D 095E 105A 105B 105G 105H 105I 105J 17-0025 105B 6100 13000 DE LAGUNA, F. Some dynamic forces in the Tlingit society. South-1952 western Journal of Anthropology 8(1):1-2. MAIN SUBJECT: Native Peoples OTHER SUBJECTS: Settlement Patterns OTHER MAP SHEETS: 105C 105F 105G 115A 115B 17-0026 105A 6159 13226 DESAI, I.D., M. LEE 1974 Plasma vitamin E and cholesterol relationship in western Canadian Indians. American Journal of Clinical Nutrition 27:334-338. MAIN SUBJECT: Native Peoples OTHER SUBJECTS: Settlement Patterns OTHER MAP SHEETS: 105F

17-0027 105A 6159 13226 DESAI, I.D., M. LEE 1974 Vitamin E status of Indians of Western Canada. Canadian Journal of Public Health 65 (May-June): 191-196 MAIN SUBJECT: Native Peoples OTHER SUBJECTS: Settlement Patterns OTHER MAP SHEETS: 105F 17-0028 105A 6159 13226 DESAI, I.D., M. LEE 1974 Nutritional status of Canadian Indians: I. Biochemical studies at Upper Liard and Ross River, the Yukon Territory. Canadian Journal of Public Health 65: 369-374. MAIN SUBJECT: Native Peoples OTHER SUBJECTS: Settlement Patterns OTHER MAP SHEETS: 105F 17-0029 ALL 6940 14100 FREYMAN, A.J., G.T. ARMSTRONG 1969 The role of Indians and Eskimos in the Canadian mining industry. Candian Institute of Mining and Metallurgy Bulletin 686:643-646. MAIN SUBJECT: Native Peoples OTHER SUBJECTS: Settlement Patterns/Economic Minerals OTHER MAP SHEETS: ALL 17-0030 1160 6735 13950 HARRINGTON, L. 1961 Yukon's Arctic village, Old Crow. Beaver, Winter, pp. 4-10. MAIN SUBJECT: Native Peoples OTHER SUBJECTS: Settlement Patterns OTHER MAP SHEETS: Nil 17-0031 ALL 6940 14100 HELLABY, H.A. 1961 The Indian in social adjustment. North 8(5):22-23. MAIN SUBJECT: Native Peoples OTHER SUBJECTS: Settlement Patterns OTHER MAP SHEETS: ALL 17-0032 1160 6735 13950 HILDES, J.A., et al. 1959 Old Crow - a healthy Indian community. Canadian Medical Association Journal 81:837-841. MAIN SUBJECT: Native Peoples OTHER SUBJECTS: Settlement Patterns OTHER MAP SHEETS: Nil

17-0033 095C 6300 12950 HONIGMANN, J.J. 1947 Witch-fear in post-contact Kaska society. American Anthropologist, pp. 222-243. MAIN SUBJECT: Native Peoples OTHER SUBJECTS: Settlement Patterns OTHER MAP SHEETS: 095D 095E 105A 105B 205G 105H 105I 105J 17-0034 ALL 6940 14100 HONIGMANN, J.J. (EDITOR) 1963 Community organization and patterns of culture change among north Canadian and Alaskan Indians and Eskimos. Anthropologica 5(1):1-79. MAIN SUBJECT: Native Peoples OTHER SUBJECTS: Settlement Patterns OTHER MAP SHEETS: ALL 17-0035 1160 6735 13950 HONIGMANN, J.J. 1965 Social disintegration in five northern Canadian communities. Canadian Review of Sociology and Anthropology 2(4):199-214. MAIN SUBJECT: Native Peoples OTHER SUBJECTS: Settlement Patterns OTHER MAP SHEETS: Nil 17-0036 1160 6735 13950 IRVING. L. 1958 Naming of birds as part of the intellectual culture of Indians at Old Crow, Yukon Territory. Arctic 11:117-122. MAIN SUBJECT: Native Peoples OTHER SUBJECTS: Settlement Patterns OTHER MAP SHEETS: Nil 17-0037 1160 6735 13950 IRVING, L., et al. 1960 Metabolism and temperature of arctic Indian men during a cold night. Journal of Applied Physiology 15(4): 635-644. MAIN SUBJECT: Native Peoples OTHER SUBJECTS: Settlement Patterns OTHER MAP SHEETS: Nil

17-0038 ALL 6940 14100 JENNESS, D. 1937 The Indians of the Northwest Territories and Yukon. Pages 49-129 In Canada's Western Northland: its history, resources, population and administration. Canada, Dept. of Mines and Resources, Ottawa. MAIN SUBJECT: Native Peoples OTHER SUBJECTS: Settlement Patterns OTHER MAP SHEETS: ALL 17-0039 ALL 6940 14100 JENNESS, E. 1933 Tribes of the Mackenzie and Yukon Basins. Pages 87-101 In The Indian Tribes of Canada. Ryerson Press, Toronto. MAIN SUBJECT: Native Peoples OTHER SUBJECTS: Settlement Patterns OTHER MAP SHEETS: ALL 17-0040 106D 6853 13628 JONES, S. 1866 The Kutchin Tribes. Smithsonian Institute Annual Report. Washington, pp. 320-327. MAIN SUBJECT: Native Peoples OTHER SUBJECTS: Settlement Patterns OTHER MAP SHEETS: 106E 106F 106K 106L 116A 116B 116G 116H 116I 116J 1160 116P 117A 117B 17-0041 1160 6735 13950 JOSIE, E. 1973 Life in Old Crow village, part 1. North 20(5):22. MAIN SUBJECT: Native Peoples OTHER SUBJECTS: Settlement Patterns OTHER MAP SHEETS: Nil 17-0042 1160 6735 13950 KEIM, C.J. (EDITOR) 1964 Kutchin legends from Old Crow, Yukon Territory. University of Alaska Anthropological Papers 11(2):97-108. MAIN SUBJECT: Native Peoples OTHER SUBJECTS: Settlement Patterns OTHER MAP SHEETS: Nil 17-0043 105D 6012 13441 KING, A.R. 1967 The school at Mopass, a problem of identity. Holt, Rinehart and Winston, New York. 96 pp. MAIN SUBJECT: Native Peoples OTHER SUBJECTS: Settlement Patterns OTHER MAP SHEETS: Nil

17-0044 095C 6300 12950 LAMERS, F.A. 1975 Poverty of kinship? Kinship of poverty! The Kaska reconsidered. Western Canadian Journal of Anthropology 5(2):41-55. MAIN SUBJECT: Native Peoples OTHER SUBJECTS: Settlement Patterns OTHER MAP SHEETS: 95D 95E 105A 105B 105G 105H 105I 105J 17-0045 1160 6735 13950 LEECHMAN, D. 1948 Old Crow's village. Canadian Geographical Journal 37: 2-16. MAIN SUBJECT: Native Peoples OTHER SUBJECTS: Settlement Patterns OTHER MAP SHEETS: Nil 17-0046 115G 6147 1401 LEECHMAN, D. 1950 Aboriginal tree felling. National Museum of Canada Bulletin No. 118, Annual Report of the National Museum for the Fiscal Year 1948-1949, pp. 44-49. MAIN SUBJECT: Native Peoples OTHER SUBJECTS: Settlement Patterns OTHER MAP SHEETS: Nil 17-0047 1160 6735 13950 LEECHMAN. D. 1950 Loucheux tales. Journal of American Folklore 63:158-162. MAIN SUBJECT: Native Peoples OTHER SUBJECTS: Settlement Patterns OTHER MAP SHEETS: Nil 17-0048 116J 6853 13628 LEECHMAN, D. 1951 Folk-lore of the Vunta-Kutchin. National Museum of Canada, Annual Report, 1950-51, pp. 76-93. MAIN SUBJECT: Native Peoples OTHER SUBJECTS: Settlement Patterns OTHER MAP SHEETS: 1160 117A 117B 17-0049 116J 6853 13628 LEECHMAN, D. 1954 The Vunta-Kutchin. National Museum of Canada, Bulletin no. 130. Ottawa. 35 pp. MAIN SUBJECT: Native Peoples OTHER SUBJECTS: Settlement Patterns OTHER MAP SHEETS: 1160 117A 117B

17-0050 1160 6735 13950 LEWIS, M., et al. 1961 The blood groups of the Kutchin Indians at Old Crow, Yukon Territory. American Journal of Physical Anthropology 19(4):383-389. MAIN SUBJECT: Native Peoples OTHER SUBJECTS: Settlement Patterns OTHER MAP SHEETS: Nil 17-0051 105D 6214 13321 LLOYD, H.G. 1974 Report on review of northern native relocation programs. Policy and planning ACND Division. Canada, Dept. of Indian Affairs and Northern Development, Northern Policy and Program Planning Branch, Environmental Social Committee, Northern Pipelines, Task Force on Northern Oil Development, Report no. 74-48. Ottawa. MAIN SUBJECT: Native Peoples OTHER SUBJECTS: Settlement Patterns OTHER MAP SHEETS: 105K 17-0052 105C 6121 13900 McCLELLAN, C., D. RAINIER 1949 Ethnological survey of southern Yukon Territory, 1948. National Museum of Canada Bulletin no. 118, pp. 50-53. MAIN SUBJECT: Native Peoples OTHER SUBJECTS: Settlement Patterns OTHER MAP SHEETS: 105D 115A 115G 17-0053 105B 6019 13416 McCLELLAN, C. 1950 Culture change and native trade in southern Yukon Territory. Ph.D. Thesis, University of California. 262 pp. MAIN SUBJECT: Native Peoples OTHER SUBJECTS: Settlement Patterns OTHER MAP SHEETS: 105C 105D 105E 105F 105G 115A 115B 115G 115H 115I 115J 17-0054 105B 6100 13200 McCLELLAN, C. 1953 The Inland Tlingit. American Antiquity 18(3):47-52. MAIN SUBJECT: Native Peoples OTHER SUBJECTS: Settlement Patterns OTHER MAP SHEETS: 105C 105F 105G 115A 115B

17-0055 105B 6100 13000 McCLELLAN, C. 1954 The interrelations of social structure with northern Tlingit ceremonialism. Southwestern Journal of Anthropology 10:75-96. MAIN SUBJECT: Native Peoples OTHER SUBJECTS: Settlement Patterns OTHER MAP SHEETS: 105C 105F 105G 115A 115B 17-0056 105B 6100 13800 McCLELLAN, C. 1956 Shemanistic syncretism in southern Yukon. New York Academy of Science, Transactions, Series 2, Vol. 19, pp. 131-137. MAIN SUBJECT: Native Peoples OTHER SUBJECTS: Settlement Patterns OTHER MAP SHEETS: 105C 105D 105E 105F 115A 115B 115G 115H 115I 115J 17-0057 105B 6100 13000 McCLELLAN, C. 1961 Avoidance between siblings of the same sex in Northwestern America. Southwestern Journal of Anthropology 17(2):103-123. MAIN SUBJECT: Native Peoples OTHER SUBJECTS: Settlement Patterns OTHER MAP SHEETS: 105C 105D 105F 105G 17-0058 105C 6019 13416 McCLELLAN, C. 1963 Wealth, women and frogs among the Tagish Indians. International Review of Ethnology and Linguistics 58:121-128. MAIN SUBJECT: Native Peoples OTHER SUBJECTS: Settlement Patterns OTHER MAP SHEETS: 105D 17-0059 ALL 6900 14100 McCLELLAN, C. 1964 Culture contacts in the early historic period in northwestern North America. Arctic Anthropology 2(2):3-15. MAIN SUBJECT: Native Peoples OTHER SUBJECTS: Settlement Patterns OTHER MAP SHEETS: ALL 17-0060 ALL 6900 14100 McCLELLAN, C. 1970 The girl who married the bear. National Museum of Canada, National Museum of Man, Publications in Ethnology no. 2. 58 pp. MAIN SUBJECT: Native Peoples OTHER SUBJECTS: Settlement Patterns OTHER MAP SHEETS: ALL

17-0061 ALL 6940 14100 McCLELLAN, C. 1970 Indian stories about the first whites in northwestern North America. Pages 103-133 In Lontis, M. (Ed.). Ethnohistory in southwestern Alaska and the southern Yukon. Lexington, University Press of Kentucky. MAIN SUBJECT: Native Peoples OTHER SUBJECTS: Settlement Patterns OTHER MAP SHEETS: ALL 17-0062 105B 6200 13000 McCLELLAN, C. 1975 My old people say: an ethnographic survey of southern Yukon Territory. National Museum of Man, National Museum of Canada, Publications in Ethnology, No. 6, Part 1. 324 pp. MAIN SUBJECT: Native Peoples OTHER SUBJECTS: Settlement Patterns OTHER MAP SHEETS: 105C 105D 105E 105F 105G 115A 115B 115G 115H 115I 115J 17-0063 1160 6853 13628 McKENNAN, R.A. 1965 The Chandalar Kutchin. Arctic Institute of North America, Technical Paper No. 17. 156 pp. MAIN SUBJECT: Native Peoples OTHER SUBJECTS: Archaeological Resources OTHER MAP SHEETS: 116P 117A 117B 17-0064 ALL 6940 14100 McDONALD, R. 1972 A grammar of the Tukduh language. London, Society for Promoting Christian Knowledge, 1911. Reprint Edition. Dept. of Education, Curriculum Div., Yellowknife, N.W.T. 201 pp. MAIN SUBJECT: Native Peoples OTHER SUBJECTS: Settlement Patterns OTHER MAP SHEETS: ALL 17-0065 105A 6151 12118 MacNEISH, J.H. (EDITOR) 1957 The Poole Field Letters. Anthropologica 4:47-60. MAIN SUBJECT: Native Peoples OTHER SUBJECTS: Settlement Patterns OTHER MAP SHEETS: 105B 17-0066 1160 6735 13950 MARSHALL, H. 1970 Problems of a contemporary arctic village. Arctic 23(4):286-287. MAIN SUBJECT: Native Peoples OTHER SUBJECTS: Settlement Patterns OTHER MAP SHEETS: Nil

17-0067 105A 6159 13226 MYERS, G.S., M. LEE 1974 Comparison of oral health in four Canadian Indian communities. Journal of Dental Research 53(2):385-392. MAIN SUBJECT: Native Peoples OTHER SUBJECTS: Settlement Patterns OTHER MAP SHEETS: 105F 17-0068 1160 6735 13950 NETRO, J. 1972 A book of Indian legends and stories from Old Crow, Yukon Territory. Whitehorse Star, Whitehorse. 28 pp. MAIN SUBJECT: Native Peoples OTHER SUBJECTS: Settlement Patterns/Historic Resources OTHER MAP SHEETS: Nil 17-0069 ALL 6940 14100 OILWEEK 1972 Yukon Indians seeking help in coming land claims battle. Oilweek 23(12):14. MAIN SUBJECT: Native Peoples OTHER SUBJECTS: Settlement Patterns OTHER MAP SHEETS: ALL 17-0070 106D 6853 13628 OSGOOD, C. 1934 Kutchin tribal distribution and synonomy. American Anthropologist 36:168-179. MAIN SUBJECT: Native Peoples OTHER SUBJECTS: Settlement Patterns OTHER MAP SHEETS: 106E 106F 106K 106L 116A 116B 116G 116H 116I 116J 1160 116P 117A 117B 17-0071 ALL 6940 14100 OSGOOD, C. 1936 The distribution of the northern Athabaskan Indians. Yale University, Publications in Anthropology, No. 7, pp. 3-23. New Haven, Conn. MAIN SUBJECT: Native Peoples OTHER SUBJECTS: Settlement Patterns OTHER MAP SHEETS: ALL

17-0072 106D 6853 13628 OSGOOD, C. 1936 Contributions to the ethnography of the Kutchin. Yale University Publications in Anthropology, No. 14. New Haven, Conn. 189 pp. MAIN SUBJECT: Native Peoples OTHER SUBJECTS: Settlement Patterns OTHER MAP SHEETS: 106E 106F 106K 106L 116A 116B 116G 116H 116I 116J 1160 116P 117A 117B 17-0073 115J 6500 13800 OSGOOD, C. 1971 The Han Indians: a compilation of ethnographic and historical data on the Alaska-Yukon boundary. Yale University Publications in Anthropology, No. 74. New Haven, Conn. 173 pp. MAIN SUBJEC: Native Peoples OTHER SUBJECTS: Settlement Patterns OTHER MAP SHEETS: 1150 116B 17-0074 106D 6734 13950 POPPE, R. 1971 Kutchin bibliography - an annotated bibliography of northern Yukon Kutchin Indians. Prepared for Canada, Dept. of the Environment, Canadian Wildlife Service, Edmonton, Alberta. MAIN SUBJECT: Native Peoples OTHER SUBJECTS: Settlement Patterns OTHER MAP SHEETS: 106E 106F 106K 106L 116A 116B 116G 116H 116I 116J 1160 116P 117A 117B 17-0075 115H 6008 13703 ROBACK, F.M., M.S. GATES 1973 Patterns of trade in two southern Tutchone settlements, southwest Yukon: an ethnohistorical approach. Paper presented to the International Conference on the Prehistory and Paleoecology of the Western Arctic and Subarctic, Calgary. 57 pp. MAIN SUBJECT: Native Peoples OTHER SUBJECTS: Settlement Patterns/Archaeological **Resources/Historic Resources** OTHER MAP SHEETS: Nil

17-0076 ALL 6940 14100 ROBB, J., J. CRUIKSHANK 1970 Their own Yukon. Unpublished manuscript. 72 pp. MAIN SUBJECT: Native Peoples OTHER SUBJECTS: Settlement Patterns/Historic Resources OTHER MAP SHEETS: ALL 17-0077 ALL 6940 14100 RODDIS, J.S. 1969 Employment prospects for Yukon Indians. Canada, Dept. of Manpower and Immigration. 17 pp. MAIN SUBJECT: Native Peoples OTHER SUBJECTS: Settlement Patterns OTHER MAP SHEETS: ALL 17-0078 105D 6043 13503 SCHAEFER, 0. 1962 Alcohol withdrawal syndrome in a newborn infant of a Yukon Indian mother. Canadian Medical Association Journal 87:1333-1334. MAIN SUBJECT: Native Peoples OTHER SUBJECTS: Settlement Patterns OTHER MAP SHEETS: Nil 17-0079 106D 6853 13628 SCURVEY, E., R. CHARLIE Kutchin Indian words and meanings. Whitehorse Star, n.d. Whitehorse. 12 pp. MAIN SUBJECT: Native Peoples OTHER SUBJECTS: Settlement Patterns OTHER MAP SHEETS: 106E 106F 106K 106L 116A 116B 116G 116H 116I 116J 1160 116P 117A 117B 17-0080 115A 6102 13823 SIAS, J. 1973 Collected Indian stories. Unpublished typescript. Kluane, Y.T. 16 pp. MAIN SUBJECT: Native Peoples OTHER SUBJECTS: Settlement Patterns OTHER MAP SHEETS: 115B 115G 17-0081 1156 6102 13823 SIAS, J. 1973 A recording of Indian history, Kluane Lake to White River area, Yukon Territory. Unpublished typescript. Kluane, Y.T. 19 pp. MAIN SUBJECT: Native Peoples OTHER SUBJECTS: Settlement Patterns/Historic Resources OTHER MAP SHEETS: Nil

17-0082 115A 6102 13823 SIAS, J. 1973 Translations and interpretations of mountains, rivers and creeks. Unpublished typescript. Kluane Y.T. 4 pp. MAIN SUBJECT: Native Peoples OTHER SUBJECTS: Settlement Patterns/Historic Resources OTHER MAP SHEETS: 115B 115G 17-0083 106C 6700 13400 SLOBODIN, R. Band organization of the Peel River Kutchin. Ph.D. 1959 Thesis, Columbia University. 178 pp. MAIN SUBJECT: Native Peoples OTHER SUBJECTS: Settlement Patterns OTHER MAP SHEETS: 106D 106E 106K 106L 116A 116B 116G 116H 116I 17-0084 106C 6700 13400 SLOBODIN, R. 1970 Eastern Kutchin warfare. Anthropologica 2(1):76-94. MAIN SUBJECT: Native Peoples OTHER SUBJECTS: Settlement Patterns OTHER MAP SHEETS: 106D 106E 106K 106L 116A 116B 116G 116H 116I 17-0085 106C 6700 13400 SLOBODIN, R. 1960 Some social functions of Kutchin anxiety. American Anthropologist 62:122-133. MAIN SUBJECT: Native Peoples OTHER SUBJECTS: Settlement Patterns OTHER MAP SHEETS: 106D 106E 106K 106L 116A 116B 116G 116H 116I 17-0086 106D 6700 13400 SLOBODIN, R. The stolen girls. North 10(4):34-34. 1963 MAIN SUBJECT: Native Peoples OTHER SUBJECTS: Settlement Patterns OTHER MAP SHEETS: 106E 106F 106K 106L 116A 116B 116G 116H 116I 116J 1160 116P 117A 117B 17-0087 116B 6404 13925 SLOBODIN, R. 1963 'The Dawson Boys' - Peel River Indians and the Klondike Gold Rush. Polar Notes, no. 5, pp. 24-35. MAIN SUBJECT: Native Peoples OTHER SUBJECTS: Settlement Patterns OTHER MAP SHEETS: Nil

17-0088 106D 6700 13400 SLOBODIN, R. 1964 Kutchin polyandry and the culture of poverty. Canada, Dept. of Northern Affairs and Natural Resources. Northern Co-ordination and Research Centre. 15 pp. MAIN SUBJECT: Native Peoples OTHER SUBJECTS: Settlement Patterns OTHER MAP SHEETS: 106E 106F 106K 106L 116A 116B 116G 116H 116I 116J 1160 116P 117A 117B 17-0089 106C 6700 13400 SLOBODIN, R. 1965 Leadership and participation in a Kutchin trapping party. Contributions of Anthropology: Band Societies. Proceedings of the Conference on Band Organization. National Museum of Canada, Bulletin No. 288, pp. 56-92. MAIN SUBJECT: Native Peoples OTHER SUBJECTS: Settlement Patterns OTHER MAP SHEETS: 106D 106E 106F 106K 106L 116A 116B 116G 116H 116I 17-0090 106D 6700 13400 SLOBODIN, R. 1970 Kutchin concepts of reincarnation. Western Canada Journal of Anthropology 2(1):67-69. MAIN SUBJECT: Native Peoples OTHER SUBJECTS: Settlement Patterns OTHER MAP SHEETS: 106E 106F 106K 106L 116A 116B 116G 116H 116I 116J 1160 116P 117A 117B 17-0091 106D 6700 13400 SPENCE, I. 1962 The trend toward settlement. Canada, Dept. of Northern Affairs and Natural Resources, Northern Welfare, pp. 15-16. MAIN SUBJECT: Native Peoples OTHER SUBJECTS: Settlement Patterns OTHER MAP SHEETS: 106E 106F 106K 106L 116A 116B 116G 116H 116I 116J 1160 116P 117A 117B 17-0092 106D 6700 13400 THOMPSON, J. 1972 Preliminary study of traditional Kutchin clothing in museums. National Museum of Man, National Museum of Canada, Ethnology Division, Mercury Series. Paper No. 1. 92 pp. MAIN SUBJECT: Native Peoples OTHER SUBJECTS: Settlement Patterns OTHER MAP SHEETS: 106E 106F 106K 106L 116A 116B 116G 116H 116I 116J 1160 116P 117A 117B

17-0093 1160 6735 13950 WARNER, I. 1973 Old Crow, Yukon: perimeter of paradise. Whitehorse Star, Whitehorse. 20 pp. MAIN SUBJECT: Native Peoples OTHER SUBJECTS: Settlement Patterns OTHER MAP SHEETS: Nil 17-0094 ALL 6940 14100 WEIGEL, H. 1969 The dilemma of the Yukon Indian. Unpublished Paper. Prepared for Education Foundations 407, University of Saskatchewan, Saskatoon. 37 pp. MAIN SUBJECT: Native Peoples OTHER SUBJECTS: Settlement Patterns OTHER MAP SHEETS: ALL 17-0095 106D 6700 13400 WEST, F.H. 1959 On the distribution and territories of the western Kutchin tribes. University of Alaska, Anthropological Papers 7(2):113-116. MAIN SUBJECT: Native Peoples OTHER SUBJECTS: Settlement Patterns OTHER MAP SHEETS: 106E 106F 106K 106L 116A 116B 116G 116H 116I 116J 1160 116P 117A 117B 17-0096 105B 6100 14100 WHITE, G.M. 1972 Craft manual of Yukon Tlingit. Rouan, Montana. 56 pp. MAIN SUBJECT: Native Peoples OTHER SUBJECTS: Settlement Patterns OTHER MAP SHEETS: 105C 105F 105G 115A 115B 17-0097 106D 6700 13400 WOTTON, D.T.F. 1967 The coming of Christianity to the Kutchin. Thesis, St. Augustines College, Canterbury, England. 76 pp. MAIN SUBJECT: Native Peoples OTHER SUBJECTS: Settlement Patterns OTHER MAP SHEETS: 106E 106F 106K 106L 116A 116B 116G 116H 116I 116J 1160 116P 117A 117B 17-0098 ALL 6940 14100
YUKON NATIVE BROTHERHOOD
1970 Brief presented to the Special Senate Committee on Poverty, July 23, 1970. Whitehorse. 17 pp. MAIN SUBJECT: Native Peoples OTHER SUBJECTS: Settlement Patterns OTHER MAP SHEETS: ALL

17-0099 ALL 6940 14100

YUKON NATIVE BROTHERHOOD

1972 The education of Yukon Indians: a position paper. Northian 8:6-14. MAIN SUBJECT: Native Peoples OTHER SUBJECTS: Settlement Patterns OTHER MAP SHEETS: ALL

17-0100 105D 6043 13503

YUKON NATIVE BROTHERHOOD

1972 Proposal: Yukon Indian Centre to show feasible the takeover of what is presently called Coudert Residence by the Indian people of the Yukon. Whitehorse, Y.T. MAIN SUBJECT: Native Peoples OTHER SUBJECTS: Settlement Patterns OTHER MAP SHEETS: Nil

17-0101 ALL 6940 14100

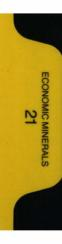
- YUKON NATIVE BROTHERHOOD
- 1973 Together today for our children tomorrow a statement of grievances and an approach to settlement by the Yukon Indian people. Whitehorse, Y.T. MAIN SUBJECI: Native Peoples OTHER SUBJECTS: Settlement Patterns OTHER MAP SHEETS: ALL

17-0102 ALL 6940 14100

YUKON TERRITORIAL GOVERNMENT

1973 The employment prospects for Yukon Indians. Yukon

Territorial Government, Assessment Roll, Whitehorse, Y.T. MAIN SUBJECTS: Native Peoples OTHER SUBJECTS: Settlement Patterns OTHER MAP SHEETS: ALL 17-0103 1160 6735 13950 HILDES, J.A., et al. 1965 Surveys of respiratory virus antibodies in an arctic Indian population. Canadian Medical Association Journal 93(19):1015-1018. MAIN SUBJECT: Native Peoples OTHER SUBJECTS: Nil OTHER MAP SHEETS: Nil 17-0104 ALL 6940 14100 LUECK, A.R. 1975 Economic predictions for the Yukon after Indian land claims are settled. Proceedings of the 5th Northern Resources Conference, Whitehorse, October 22-24, 1975, pp. 72-76. MAIN SUBJECT: Native Peoples OTHER SUBJECTS: Nil OTHER MAP SHEETS: ALL 17-0105 ALL 6940 14100 PRICE, J.A. 1972 U.S. and Canadian Indian periodicals. Canadian Review of Sociology and Anthropology 9(2):150-162. MAIN SUBJECT: Native Peoples OTHER SUBJECTS: Settlement Patterns OTHER MAP SHEETS: ALL 17-0106 ALL 6940 14100 CRUIKSHANK, J. 1974 Through the eyes of strangers: a preliminary survey of land use history in the Yukon during the late 19th century. Report to the Yukon Government and Yukon Archives. MAIN SUBJECT: Native Peoples OTHER SUBJECTS: Historic Resources OTHER MAP SHEETS: ALL



YUKON LAND AND RESOURCE INVENTORY

BIBLIOGRAPHIC INDEX BOOK

SUBJECT CATEGORY 21

GOVERNMENT OF THE YUKON TERRITORY

Canada Copyrights Reserved 1977

```
21-0001 106D 6402 13548
AHO, A.E.
1949 Mineralogy of some heavy sands of the McQuesten River
      area, Y.T. B.A. thesis, Dept. of Geology, University
      of British Columbia, Vancouver, B.C.
      MAIN SUBJECT: Economic Minerals
      OTHER SUBJECTS: Nil
      OTHER MAP SHEETS: 115P
21-0002 105D 6212 13620
CAIRNES, D.D.
1907 Explorations in a portion of the Yukon south of
      Whitehorse. Geological Survey Dept., Summary Report
      for 1906, pp. 22-30.
      MAIN SUBJECT: Economic Minerals
      OTHER SUBJECTS: Bedrock Geology
      OTHER MAP SHEETS: 115I
21-0003 ALL 6940 14100
AMERICAN INSTITUTE OF MINING ENGINEERS
1905 Yukon Territory Canada. Yukon World Print, Dawson,
      Y.T. 32 pp.
      MAIN SUBJECT: Economic Minerals
      OTHER SUBJECTS: Meteorology/Transportation
      OTHER MAP SHEETS: ALL 1150 116B
21-0004 ALL 6940 14100
MACQUEEN, R.W.
      Sediments, zinc and lead, Rocky Mountain Belt, Canadian
1976
      Cordillera. Geoscience Canada 3(2):71-81.
      MAIN SUBJECT: Economic Minerals
      OTHER SUBJECTS: Bedrock Geology/Oil and Gas
      OTHER MAP SHEETS: ALL
21-0005 105K 6246 13335
BROCK, J.S.
1973 Geophysical exploration leading to the discovery of
      the Faro deposit. Canadian Mining and Metallurgical
      Bulletin 66(738):97-116.
     MAIN SUBJECT: Economic Minerals
     OTHER SUBJECTS: Bedrock Geology
      OTHER MAP SHEETS: Nil
```

```
21-0006 105M 6355 13518
BOYLE, R.W.
1955 Permafrost, oxidation phenomena and hydrogeochemi-
      cal prospecting in the Mayo area (Abstr.). Geologi-
      cal Society of America, Bulletin 66:1701. See also
      Paper presented at the 6th Alaskan Science Congress,
      June 1-4, 1955.
      MAIN SUBJECT: Economic Minerals
      OTHER SUBJECTS: Hydrology/Bedrock Geology/Quaternary
                       Geoscience
      OTHER MAP SHEETS: Nil
21-0007 105M 6355 13518
BOYLE, R.W., C.B. CRAGG
1957 Soil analyses as a method of geochemical prospecting
      in Keno Hill - Galena Hill area, Yukon Territory.
      Geological Survey of Canada, Bulletin 39.
      MAIN SUBJECT: Economic Minerals
      OTHER SUBJECTS: Bedrock Geology/Quaternary Geoscience/
                       Vegetation
      OTHER MAP SHEETS: Nil
21-0008 105M 6415 13420
BOYLE, R.W., C.F. GLEESON
1972 Gold in the heavy mineral concentrates of stream sedi-
      ments, Keno Hill area, Yukon Territory. Geological
      Survey of Canada, Paper 71-51.
      MAIN SUBJECT: Economic Minerals
      OTHER SUBJECTS: Bedrock Geology/Quaternary Geoscience
      OTHER MAP SHEETS: 106D 115P 116A
21-0009 105M 6400 13500
BOYLE, R.W., et al.
1955 Geochemical investigation of the heavy metal content
      of stream and spring waters in the Keno Hill - Galena
      Hill area, Yukon Territory. Geological Survey of
      Canada, Bulletin 32.
      MAIN SUBJECT: Economic Minerals
      OTHER SUBJECTS: Hydrology/Bedrock Geology/Quaternary
                       Geoscience
      OTHER MAP SHEETS: Nil
21-0010 105M 6400 13500
BOYLE, R.W., et al.
1955 A geochemical investigation of the heavy metal content
      of the streams in the Keno Hill - Galena Hill area,
      Yukon Territory. Geological Survey of Canada, Paper
      54-18 (Includes Preliminary Map 54-18).
     MAIN SUBJECT: Economic Minerals
      OTHER SUBJECTS: Hydrology/Bedrock Geology
      OTHER MAP SHEETS: Nil
```

```
21-0011 105M 6400 13515
BOYLE, R.W., et al.
1956 Geochemical investigation of heavy metal content of
     streams and springs in the Galena Hill - Mount Hal-
     dane area, Yukon Territory. Geological Survey of
     Canada, Bulletin 36.
     MAIN SUBJECT: Economic Minerals
     OTHER SUBJECTS: Hydrology/Bedrock Geology/
                      Quaternary Geoscience
     OTHER MAP SHEETS: 115P
21-0012 105D 6355 13518
BOYLE, R.W.
1955 Geochemical prospecting in the Yukon. Canadian
     Mining Journal 76(6):51-55.
      MAIN SUBJECT: Economic Minerals
      OTHER SUBJECTS: Hydrology/Bedrock Geology/
                      Quaternary Geoscience
      OTHER MAP SHEETS: 105M
21-0013 105M 6355 13518
BOYLE, R.W.
1965 The geochemistry of arsenic, Keno Hill - Galena Hill
      area, Yukon, Canada. Pages 757-770 In Dr. D.N. Wadia
      Commemorative Volume. Mining, Geological and Metal-
      lurgical Institute of India. Calcutta, India.
      MAIN SUBJECT: Economic Minerals
      OTHER SUBJECTS: Bedrock Geology
      OTHER MAP SHEETS: Nil
21-0014 105K 6222 13323
ANVIL MINING CORPORATION
1969 The Anvil project. In The developing North. Trans-
      actions of the Third Northern Resource Conference,
      Whitehorse, April. 33 pp.
      MAIN SUBJECT: Economic Minerals
      OTHER SUBJECTS: Nil
      OTHER MAP SHEETS: Nil
21-0015 105D 6043 13503
CAIRNES, D.D.
1907 Recent developments in mining in the southern Yukon.
      Canadian Mining Journal 28(n.sl):87-88, 121-122.
      MAIN SUBJECT: Economic Minerals
      OTHER SUBJECTS: Bedrock Geology/Quaternary Geoscience
```

OTHER MAP SHEETS: 1151

21-0016 105M 6409 13507 CAIRNES, D.D. 1916 Mayo area - Scroggie, Barker, Thistle and Kirkman Creeks. Geological Survey of Canada, Summary Report for 1915, pp. 10-36. MAIN SUBJECT: Economic Minerals OTHER SUBJECTS: Bedrock Geology/Quaternary Geoscience OTHER MAP SHEETS: 106D 115J 115N 1150 115P 116A 21-0017 095E 6408 13555 CATHRO, R.J. 1969 Tungsten in Yukon. In The developing North. Transactions of the Third Northern Resources Conference, Whitehorse, Y.T., April. MAIN SUBJECT: Economic Minerals OTHER SUBJECTS: Nil OTHER MAP SHEETS: 105H 105I 105J 105K 105M 105N 1050 105P 106D 115P 116A 21-0018 105K 6215 13312 CHISHOLM, E.O. 1957 Geophysical exploration of a lead-zinc deposit in Yukon Territory. Pages 269-277 In Methods and case histories in mining geophysics. Canadian Institute of Mining and Metallurgy, Comm. Geophys. MAIN SUBJECT: Economic Minerals OTHER SUBJECTS: Nil OTHER MAP SHEETS: Nil 21-0019 ALL 6940 14100 WHITMORE, D.R.E., et al. 1969 Mineral deposits of Canada. Geological Survey of Canada, Map 1252A. MAIN SUBJECT: Economic Minerals OTHER SUBJECTS: Nil OTHER MAP SHEETS: ALL 21-0020 ALL 6940 14100 AHO, A.E. 1970 More discoveries in Yukon. Western Miner 43(11): 56-58. MAIN SUBJECT: Economic Minerals OTHER SUBJECTS: Quaternary Geoscience OTHER MAP SHEETS: ALL 105K

21-0021 105M 6401 13505 COCKFIELD, W.E. Silver-lead deposits of the Keno Hill area, Mayo 1921 District, Yukon. Geological Survey of Canada, Summary Report for 1920 (Pt. A), pp. 1-6 (Including Map 1860). MAIN SUBJECT: Economic Minerals OTHER SUBJECTS: Bedrock Geology OTHER MAP SHEETS: 106D 21-0022 106F 6517 13257 DAHLSTROM, C.D.A. 1963 Snake River iron ore deposit. Western Miner and Oil Review 36(5):24-25. MAIN SUBJECT: Economic Minerals OTHER SUBJECTS: Nil OTHER MAP SHEETS: Nil 21-0023 106F 6517 13257 DAHLSTROM, C.D.A. 1972 Snake River deposit. Proceedings of the 4th Northern Resources Conference, Whitehorse, Y.T., pp. 95-96. MAIN SUBJECT: Economic Minerals OTHER SUBJECTS: Bedrock Geology OTHER MAP SHEETS: Nil 21-0024 105D 6048 13510 DARKE, K.H. 1956 The Whitehorse Copper Belt, Yukon Territory. B.A. thesis, Dept. of Geology, University of British Columbia, Vancouver, B.C. MAIN SUBJECT: Economic Minerals OTHER SUBJECTS: Nil OTHER MAP SHEETS: Nil 21-0025 1150 6404 13925 DAWSON, G.M. 1899 Summary report of the Geological Survey Department for the year 1897, by the Director. Geological Survey of Canada, Annual Report for 1897 (New Series), Volume X (Pt. A), pp. 7-9. MAIN SUBJECT: Economic Minerals OTHER SUBJECTS: Quaternary Geoscience OTHER MAP SHEETS: 116B

```
21-0026 1150 6404 13925
DAWSON, E.H.
1932 Report on the gravel reserves and operations of the
      Yukon Consolidated Gold Corp. prepared for Yukon Con-
      solidated Gold Corp. Excerpts quoted by Bostock,
      H.S. In Geological Survey of Canada, Summary Report
      for 1932 (Pt. A-II), 1933.
      MAIN SUBJECT: Economic Minerals
      OTHER SUBJECTS: Nil
      OTHER MAP SHEETS: 116B
21-0027 1150 6404 13925
EVERETTE, W.E.
1908 The geology of the Klondike - genesis of the forma-
      tion of gold in the placer gravels in the Klondike -
      Yukon mining region, geography of the Klondike region,
      mining of gold placer gravels in Klondike - Yukon
      Valley by dredgers, cost of extracting gold. Sci-
      entific American, Supplement Nos. 1661, pp. 410-411;
      and No. 1670, pp. 14-16.
     MAIN SUBJECT: Economic Minerals
      OTHER SUBJECTS: Bedrock Geology/Quaternary Geo-
                       science
      OTHER MAP SHEETS: 116B
21-0028 105A 6026 12917
DOWLING, D.B. (COMPILER)
1915 Coal fields of British Columbia. Geological Survey
      of Canada, Memoir 69 (Includes many maps, especially
      Map 1435 entitled "Liard River coal-areas").
      MAIN SUBJECT: Economic Minerals
      OTHER SUBJECTS: Nil
      OTHER MAP SHEETS: Nil
21-0029 105K 6256 13214
FINDLAY, R.B.
1969 Mineralogical study and trend surface analysis of the
      Lad Group, Yukon Territory. B.A.Sc. thesis, Dept. of
      Geology, University of British Columbia, Vancouver,
      B.C.
      MAIN SUBJECT: Economic Minerals
      OTHER SUBJECTS: Nil
      OTHER MAP SHEETS: Nil
21-0030 105K 6222 13323
GAFFIN, J.
1975 Cyprus Anvil hammers out big expansion in the Yukon.
      Canadian Mining Journal 96(8):24-29.
      MAIN SUBJECT: Economic Minerals
      OTHER SUBJECTS: Nil
      OTHER MAP SHEETS: Nil
```

21-0031 105M 6415 13400 GEOLOGICAL SURVEY OF CANADA 1971 Chemical results of heavy mineral concentrates from stream sediments in Keno Hill, Yukon Territory. Geological Survey of Canada, Open File 46. MAIN SUBJECT: Economic Minerals OTHER SUBJECTS: Bedrock Geology/Quaternary Geoscience OTHER MAP SHEETS: 106D 21-0032 117C 6912 14006 GILLESPIE, A.A. 1948 The Firth River gold strikes. Western Miner 21(5): 78. MAIN SUBJECT: Economic Minerals OTHER SUBJECTS: Nil OTHER MAP SHEETS: Nil 21-0033 1150 6404 13925 GLEESON, C.F. 1963 Heavy mineral investigations, Project Klondike. Pages 16-17 In Summary of research: Field, 1962. Geological Survey of Canada, Paper 63-1. MAIN SUBJECT: Economic Minerals OTHER SUBJECTS: Hydrology/Bedrock Geology OTHER MAP SHEETS: 116B 21-0034 105M 6400 13530 GLEESON, C.F., et al. 1965 Heavy metal content of stream and spring waters, Mount Haldane, Yukon Territory. Geological Survey of Canada, Preliminary Map 22-1964. MAIN SUBJECT: Economic Minerals OTHER SUBJECTS: Hydrology/Bedrock Geology OTHER MAP SHEETS: 115P 21-0035 106D 6415 13400 GLEESON, C.F., et al. 1965 Heavy metal content of stream and spring waters, Rackla River, Yukon Territory. Geological Survey of Canada, Preliminary Map 24-1964. MAIN SUBJECT: Economic Minerals OTHER SUBJECTS: Hydrology/Bedrock Geology OTHER MAP SHEETS: Nil

```
21-0036 106D 6415 13400
GLEESON, C.F., et al.
1965 Heavy metal content of stream and spring sediments,
      Rackla River, Yukon Territory. Geological Survey
      of Canada, Preliminary Map 25-1964.
      MAIN SUBJECT: Economic Minerals
      OTHER SUBJECTS:
                       Bedrock Geology/Quaternary Geo-
                       science
      OTHER MAP SHEETS: Nil
21-0037 105M 6400 13500
GLEESON, C.F., et al.
1965 Heavy metal content of stream and spring sediments,
      Keno Hill, Yukon Territory. Geological Survey of
      Canada, Preliminary Map 21-1964.
      MAIN SUBJECT: Economic Minerals
      OTHER SUBJECTS: Bedrock Geology/Quaternary Geo-
                       science
      OTHER MAP SHEETS: Nil
21-0038 105M 6400 13500
GLEESON, C.F., et al.
1965 Heavy metal content of stream and spring waters,
      Keno Hill, Yukon Territory. Geological Survey of
      Canada, Preliminary Map 20-1964.
      MAIN SUBJECT: Economic Minerals
      OTHER SUBJECTS: Hydrology/Bedrock Geology
      OTHER MAP SHEETS: Nil
21-0039 105M 6400 13430
GLEESON, C.F., et al.
1965 Heavy metal content of stream and spring sediments,
      Mayo Lake, Yukon Territory. Geological Survey of
      Canada, Preliminary Map 19-1964.
      MAIN SUBJECT: Economic Minerals
      OTHER SUBJECTS: Hydrology/Bedrock Geology
      OTHER MAP SHEETS: Nil
21-0040 105M 6400 13430
GLEESON, C.F., et al.
1965 Heavy metal content of stream and spring waters,
      Mayo Lake, Yukon Territory. Geological Survey of
      Canada, Preliminary Map 18-1964.
      MAIN SUBJECT: Economic Minerals
      OTHER SUBJECTS: Hydrology/Bedrock Geology
     OTHER MAP SHEETS: Nil
```

21-0041 105M 6400 13530 GLEESON, C.F., et al. 1965 Heavy metal content of stream and spring sediments Mount Haldane, Yukon Territory. Geological Survey of Canada, Preliminary Map 23-1964. MAIN SUBJECT: Economic Minerals OTHER SUBJECTS: Bedrock Geology/Quaternary Geoscience OTHER MAP SHEETS: 115P 21-0042 106D 6415 13530 GLEESON, C.F. 1965 Heavy metal content of stream and spring sediments Dublin Gulch, Yukon Territory. Geological Survey of Canada, Preliminary Map 31-1964. MAIN SUBJECT: Economic Minerals OTHER SUBJECTS: Bedrock Geology/Quaternary Geoscience OTHER MAP SHEETS: Nil 21-0043 106D 6415 13530 GLEESON, C.F., et al. 1965 Heavy metal content of stream and spring waters, Dublin Gulch, Yukon Territory. Geological Survey of Canada, Preliminary Map 30-1964. MAIN SUBJECT: Economic Minerals OTHER SUBJECTS: Hydrology/Bedrock Geology OTHER MAP SHEETS: Nil 21-0044 106D 6415 13500 GLEESON, C.F., et al. 1965 Heavy metal content of stream and spring waters, McQuesten Lake, Yukon Territory. Geological Survey of Canada, Preliminary Map 28-1964. MAIN SUBJECT: Economic Minerals OTHER SUBJECTS: Hydrology/Bedrock Geology OTHER MAP SHEETS: Nil 21-0045 106D 6415 13500 GLEESON, C.F., et al. 1965 Heavy metal content of stream and spring sediments, McQuesten Lake, Yukon Territory. Geological Survey of Canada, Preliminary Map 29-1964. MAIN SUBJECT: Economic Minerals OTHER SUBJECTS: Bedrock Geology/Quaternary Geoscience OTHER MAP SHEETS: Nil

21-0046 106D 6415 13430 GLEESON, C.F., et al. 1965 Heavy metal content of stream and spring waters, Scougale Creek, Yukon Territory. Geological Survey of Canada, Preliminary Map 26-1964. MAIN SUBJECT: Economic Minerals OTHER SUBJECTS: Hydrology/Bedrock Geology OTHER MAP SHEETS: Nil 21-0047 106D 6415 13430 GLEESON, C.F., et al. 1965 Heavy metal content of stream and spring sediments, Scougale Creek, Yukon Territory. Geological Survey of Canada, Preliminary Map 27-1964. MAIN SUBJECT: Economic Minerals OTHER SUBJECTS: Bedrock Geology/Quaternary Geoscience OTHER MAP SHEETS: Nil 21-0048 105M 6356 13515 WRIGHT, W.R. 1951 Geology of the Besner Milosovich property, Keno Hill, Mayo District, Yukon. B.A. thesis, Dept. of Geology, University of British Columbia, Vancouver, B.C. MAIN SUBJECT: Economic Minerals OTHER SUBJECTS: Bedrock Geology OTHER MAP SHEETS: Nil 21-0049 105M 6415 13400 GLEESON, C.F. 1967 The distribution and behaviour of metals in stream sediments and waters of the Keno Hill area, Yukon Territory. Pages 134-144 In Cameron, E.M. (Ed.). Proceedings on Symposium on Geochemical Prospecting, Ottawa, April 1966. Geol. Surv. Can. Paper 66-54. MAIN SUBJECT: Economic Minerals OTHER SUBJECTS: Hydrology/Bedrock Geology OTHER MAP SHEETS: 106D 21-0050 115J 6244 13849 GODWIN, C.I. 1976 Casino, Y.T., a porphyry copper-molybdenum deposit. Canadian Institute of Mining and Metallurgy, Special Volume No. 15. MAIN SUBJECT: Economic Minerals OTHER SUBJECTS: Nil OTHER MAP SHEETS: Nil

```
21-0051 115J 6244 13849
GODWIN, C.I.
1976 Supergene enrichment Casino porphyry deposit, Y.T.
      Page 19 In Geomorphology of the Canadian Cordillera
      and its bearing on mineral deposits. Geological
      Association of Canada, Cordilleran Section, Program
      and Abstracts.
      MAIN SUBJECT: Economic Minerals
      OTHER SUBJECTS: Nil
      OTHER MAP SHEETS: Nil
21-0052 105D 6043 13503
GRABHER, D.E.
1974 Skarn - ore relations in a contact metasomatic Ca-
      Fe deposit, Little Chief Mine, Whitehorse, Yukon
      Territory. M.Sc. thesis of Geology, University of
      Wisconsin, Madison.
      MAIN SUBJECT: Economic Minerals
      OTHER SUBJECTS: Bedrock Geology
      OTHER MAP SHEETS: Nil
21-0053 106F 6517 13257
GROSS, G.A.
1965 Geology of iron ore deposits and iron formations of
      Canada. Pages 142-143 In Report of activities:
      Field, 1964. Geological Survey of Canada, Paper
      65-1.
      MAIN SUBJECT: Economic Minerals
      OTHER SUBJECTS: Bedrock Geology
      OTHER MAP SHEETS: Nil
21-0054 106F 6517 13217
GROSS, G.A.
1963 Laboratory investigation of Snake River iron-forma-
      tion, Yukon Territory. In Summary of activities:
      office and laboratory, 1962. Geological Survey of
      Canada, Paper 63-2.
      MAIN SUBJECT: Economic Minerals
      OTHER SUBJECTS: Bedrock Geology
      OTHER MAP SHEETS: Nil
21-0055 106F 6517 13257
GROSS, G.A.
1970 Iron ore deposits of Canada and the West Indies.
      Pages 237-269 In Survey of world iron ore resources,
      occurrence and appraisal. U.N. Dept. of Economic and
      Social Affairs, New York.
      MAIN SUBJECT: Economic Minerals
      OTHER SUBJECTS: Nil
      OTHER MAP SHEETS: Nil
```

21-0056 1151 6208 13615 HACOUEBARD, P.A. 1970 Petrographic correlation of coal seams at Carmacks, Yukon Territory (1151/1). Page 19 In Report of activities, Part A: April to October, 1969. Geological Survey of Canada, Paper 70-1 (Pt. A). MAIN SUBJECT: Economic Minerals OTHER SUBJECTS: Nil OTHER MAP SHEETS: Nil 21-0057 1151 6210 13625 HACOUEBARD, P.A. 1970 The correlation of the main seam in the Tantalus Butte coal mine at Carmacks, Y.T. Geological Survey of Canada, Topical Report No. 140. MAIN SUBJECT: Economic Minerals OTHER SUBJECTS: Nil OTHER MAP SHEETS: Nil 21-0058 095B 6030 12000 HARRIS, D.P., et al. 1970 The methodology employed to estimate potential mineral supply of the Canadian Northwest -- an analysis based on geologic opinion and systems simulation. Canada, Dept. of Energy, Mines and Resources, Mineral Resources Branch, Mineral Information Bulletin MR 105, pp. 1-56. MAIN SUBJECT: Economic Minerals OTHER SUBJECTS: Nil OTHER MAP SHEETS: 095C 095D 105A 105B 105C 105D 115A 21-0059 105M 6355 13518 HANSON, G. 1932 Manganese deposits of Canada. Geological Survey of Canada, Economic Geology Series No. 12. MAIN SUBJECT: Economic Minerals OTHER SUBJECTS: Nil OTHER MAP SHEETS: Nil 21-0060 1150 6403 13925 McCONNELL, R.G., J.B. TYRRELL 1901 Preliminary note on the gold deposits and gold mining in the Klondike region, Yukon District. Pages 55-62 In Summary report of the Geological Survey Department for the year 1898, by the Director. Geological Survey of Canada, Annual Report for 1898 (New Series), Vol. XI (Pt. A). MAIN SUBJECT: Economic Minerals OTHER SUBJECTS: Hydrology/Quaternary Geoscience/ Forestry OTHER MAP SHEETS: 116B

21-0061 105D 6043 13503 HILKER, R.G. 1967 The Whitehorse copper belt. Western Miner 40(7): 37-54 (and other supporting articles). MAIN SUBJECT: Economic Minerals OTHER SUBJECTS: Bedrock Geology/Quaternary Geoscience OTHER MAP SHEETS: Nil 21-0062 105D 6043 13503 HILKER, R.G. 1967 Copper mining on the Whitehorse copper belt, Yukon Territory. Paper presented at the 1967 Alaskan Science Conference, College, Alaska. MAIN SUBJECT: Economic Minerals OTHER SUBJECTS: Nil OTHER MAP SHEETS: Nil 21-0063 1151 6244 13849 HORSNAIL, R.F., P.E. FOX 1974 Geochemical exploration in permafrost terrains with particular reference to the Yukon Territory. Canadian Mining and Metallurgical Bulletin 67(741): 56-60. MAIN SUBJECT: Economic Minerals OTHER SUBJECTS: Quaternary Geoscience OTHER MAP SHEETS: 115J 21-0064 1151 6203 13707 HUSS, F. 1965 Geology and mineralogy of the Brown-McDade Ore Zone, Dawson Range, Yukon Territory. B.Sc. thesis, Dept. of Geology, University of British Columbia, Vancouver, B.C. MAIN SUBJECT: Economic Minerals OTHER SUBJECTS: Bedrock Geology/Quaternary Geoscience OTHER MAP SHEETS: Nil 21-0065 105K 6222 13323 IRVINE, W.T., J. GONDI 1972 Major lead-zinc deposits of western Canada. 24th International Geological Congress, Montreal, Field Excursion Guidebook A24 - C24. MAIN SUBJECT: Economic Minerals OTHER SUBJECTS: Bedrock Geology OTHER MAP SHEETS: Nil

21-0066 105M 6355 13518 JOHNSTON, A.W., J.M. POWELSON 1951 Development of Mayo mining district; Mayo, Yukon Territory. Geological Association of Canada, Proceedings 4:41-48. MAIN SUBJECT: Economic Minerals OTHER SUBJECTS: Bedrock Geology OTHER MAP SHEETS: Nil 21-0067 1150 6404 13925 LUND, J. 1951 Cold water thawing of frozen placer gravel. Canadian Mining and Metallurgical Bulletin 44(468):273-277. MAIN SUBJECT: Economic Minerals OTHER SUBJECTS: Quaternary Geoscience OTHER MAP SHEETS: 116B 21-0068 105D 6010 13442 McCONNELL, R.G. Note on the Windy Arm silver-bearing veins. Canadi-1906 an Mining Institute Journal 9:49-53. MAIN SUBJECT: Economic Minerals OTHER SUBJECTS: Bedrock Geology OTHER MAP SHEETS: Nil 21-0069 105D 6046 13505 McCONNELL, R.G. 1909 The Whitehorse copper belt, Yukon Territory. Canada, Dept. of Mines, Geological Survey Branch, Publication 1050 (Includes Maps 1026, 1041, 1044, 1045, 1046, 1047, 1048, 1049). MAIN SUBJECT: Economic Minerals OTHER SUBJECTS: Meteorology/Bedrock Geology/ Quaternary Geoscience/Hydroelectric/ Forestry OTHER MAP SHEETS: Nil 21-0070 1150 6404 13925 McCONNELL, R.G. 1907 Report on gold values in the Klondike high level gravels. Geological Survey of Canada, Publication No. 979 (Includes Map 1011). MAIN SUBJECT: Economic Minerals OTHER SUBJECTS: Nil OTHER MAP SHEETS: 116B

21-0071 1150 6404 13925 McCONNELL, R.G. 1906 Klondike district. Geological Survey Department, Summary Report for 1906, pp. 20-21. MAIN SUBJECT: Economic Minerals OTHER SUBJECTS: Nil OTHER MAP SHEETS: 116B 21-0072 105E 6430 13925 McCONNELL, R.G. 1905 Yukon District. Geological Survey of Canada, Annual Report for 1901, Vol. XIV (Pt. A), pp. 25-39 (Includes Maps 752 and 753). MAIN SUBJECT: Economic Minerals OTHER SUBJECTS: Bedrock Geology/Quaternary Geoscience/Forestry OTHER MAP SHEETS: 1151 115N 1150 116B 116C 21-0073 1150 6404 13925 McCONNELL, R.G. Klondike District, Yukon Territory. Geological 1904 Survey of Canada, Summary report for 1903, Vol. XV (Pt. A), pp. 34-42. MAIN SUBJECT: Economic Minerals OTHER SUBJECTS: Nil OTHER MAP SHEETS: 116B 21-0074 1150 6405 13930 McCONNELL, R.G. 1900 Preliminary report on the Klondike gold fields, Yukon District, Canada. Geological Survey of Canada, Publication 687 (Includes Map 688). MAIN SUBJECT: Economic Minerals OTHER SUBJECTS: Bedrock Geology/Quaternary Geoscience OTHER MAP SHEETS: 116B 21-0075 1150 6406 13929 McCALLUM, W.S. 1960 A study of the economic potential of the dredge tailings of the Klondike Gold Fields. B.Sc. thesis, Dept. of Geology, University of British Columbia, Vancouver, B.C. MAIN SUBJECT: Economic Minerals OTHER SUBJECTS: Bedrock Geology/Quaternary Geoscience OTHER MAP SHEETS: 116B

21-0076 105B 6004 13022 MacDONALD, R.C. 1947 The gossan of a lead deposit in limestone, Yukon Territory. M.A.Sc. thesis, Dept. of Geology, University of British Columbia, Vancouver, B.C. MAIN SUBJECT: Economic Minerals OTHER SUBJECTS: Bedrock Geology OTHER MAP SHEETS: Nil 21-0077 105K 6940 14100 McCROSSAN, R.G., R.M. PROCTOR 1971 Mineral potential of arctic Canada. University of Missouri Rolla Journal 2:31-37. MAIN SUBJECT: Economic Minerals OTHER SUBJECTS: Oil and Gas OTHER MAP SHEETS: 117A 117C 117D 21-0078 1150 6404 13925 McFARLAND, W.H.S. 1939 Operations of the Yukon Consolidated Gold Corporation. Canadian Institute of Mining and Metallurgy, Transactions 42:537-549. MAIN SUBJECT: Economic Minerals OTHER SUBJECTS: Quaternary Geoscience OTHER MAP SHEETS: 116B 21-0079 1150 6404 13925 MIERS, N.A. 1902 Gold mining in Klondike. Popular Science Monthly 61:230-240. MAIN SUBJECT: Economic Minerals OTHER SUBJECTS: Nil OTHER MAP SHEETS: 116B 21-0080 115A 6003 13709 BRITISH COLUMBIA, MINISTER OF MINES 1953 Squaw Creek, Northwestern District No. 1. B.C. Minister of Mines Report for 1932, pp. 75-79. B.C. Dept. of Mines, Victoria. MAIN SUBJECT: Economic Minerals OTHER SUBJECTS: Nil OTHER MAP SHEETS: Nil

21-0081 105A 6059 13113 MULLIGAN, R. 1968 Metallogeny of the Cassiar batholith, Yukon and British Columbia. Canadian Mining and Metallurgical Bulletin 61(671):274. MAIN SUBJECT: Economic Minerals OTHER SUBJECTS: Bedrock Geology OTHER MAP SHEETS: 105B 21-0082 105B 6030 13000 MULLIGAN, R. 1969 Metallogeny of the region adjacent to the northern part of the Cassiar batholith, Yukon Territory and British Columbia (parts of 104-0, P, and 105-B). Geological Survey of Canada, Paper 68-70. MAIN SUBJECT: Economic Minerals OTHER SUBJECTS: Bedrock Geology OTHER MAP SHEETS: Nil 21-0083 095E 6400 13635 MURPHY, J.D., W.D. SINCLAIR 1974 Exploration for lead-zinc in the Selwyn and Mackenzie Mountains, Yukon and Northwest Territories. Prospectors and Developers Association Conference, Toronto, March 11, 1974. MAIN SUBJECT: Economic Minerals OTHER SUBJECTS: Bedrock Geology OTHER MAP SHEETS: 105H 105I 105J 105K 105M 105N 1050 105P 106D 115P 116A 21-0084 105M 6403 13547 MUSTART, D.A. 1965 A spectrographic and mineralogic investigation of alluvial gold from the central Yukon. B.Sc. thesis, Dept. of Geology, University of British Columbia, Vancouver, B.C. MAIN SUBJECT: Economic Minerals OTHER SUBJECTS: Bedrock Geology OTHER MAP SHEETS: 106D 1150 115P 116B 21-0085 1150 6404 13925 RICKARD, T.A. 1908 Dredging in the Yukon. Mining and Scientific Press, Aug. 29, 1908, pp. 290-293; and Sept. 12, 1908, pp. 354-357. MAIN SUBJECT: Economic Minerals OTHER SUBJECTS: Quaternary Geoscience OTHER MAP SHEETS: 116B

```
21-0086 1150 6422 13858
PERRY, O.B.
1915 Development of dredging in the Yukon Territory.
      Canadian Mining Institute, Transactions 38:26-44.
      MAIN SUBJECT: Economic Minerals
      OTHER SUBJECTS: Nil
      OTHER MAP SHEETS: 116B
21-0087 1150 6422 13858
RANSOM, A.E.
1920 Electric dredging in the Yukon. Electric Journal
      17(March):86-90.
      MAIN SUBJECT: Economic Minerals
      OTHER SUBJECTS: Nil
      OTHER MAP SHEETS: 116B
21-0088 105M 6357 13522
STOCKWELL, C.H.
1926 Galena Hill, Mayo District, Yukon. Geological Sur-
      vey of Canada, Summary Report for 1925 (Pt. A) (In-
      cludes Map 2096).
      MAIN SUBJECT: Economic Minerals
      OTHER SUBJECTS: Bedrock Geology/Quaternary Geo-
                       science
      OTHER MAP SHEETS: Nil
21-0089 105F 6139 13225
SCHMIDT, A.J.
1961 The Stormy Mountain molybdenum prospect of Canol
      Metal Mines Ltd., Yukon Territory. B.A.Sc. thesis,
      Dept. of Geology, University of British Columbia,
Vancouver, B.C. 50 pp.
      MAIN SUBJECT: Economic Minerals
      OTHER SUBJECTS: Bedrock Geology/Vegetation
      OTHER MAP SHEETS: Nil
21-0090 1151 6207 13704
SAAGER, R., A.J. SINCLAIR
1974 Factor analysis of stream sediment geochemical data
      from the Mount Nansen area, Y.T., Canada. Mineral.
      Deposita (Berl.) 9:243-252.
      MAIN SUBJECT: Economic Minerals
      OTHER SUBJECTS: Nil
      OTHER MAP SHEETS: Nil
```

21-0091 105M 6354 13533 SMITH, A.C., et al. 1965 Overburden drilling at United Keno Hill Mines Ltd. Canadian Mining Journal 86(5):72-76. MAIN SUBJECT: Economic Minerals OTHER SUBJECTS: Quaternary Geoscience OTHER MAP SHEETS: Nil 21-0092 105D 6043 13503 SMITH, F.M. 1971 Geochemical exploration over complex mountain glacial terrain in the Whitehorse copper belt, Yukon Territory; features, results and interpretations. Pages 265-275 In Geochemical exploration. Canadian Institute of Mining and Metallurgy, Special Volume No. 11. MAIN SUBJECT: Economic Minerals OTHER SUBJECTS: Quaternary Geoscience/Pedology OTHER MAP SHEETS: Nil 21-0093 105M 6408 13505 AHO, A.E. 1962 Mayo district. Western Miner and Oil Review 35(7): 39; 35(9):54; 35(10):82. MAIN SUBJECT: Economic Minerals OTHER SUBJECTS: Nil OTHER MAP SHEETS: 106D 21-0094 105D 6043 13503 STRETCH, R.H. 1900 Notes on the Whitehorse copper belt, Yukon Territory. Engineering and Mining Journal 70:277-278. MAIN SUBJECT: Economic Minerals OTHER SUBJECTS: Bedrock Geology/Quaternary Geoscience OTHER MAP SHEETS: Nil 21-0095 105A 6240 13346 TEMPELMAN-KLUIT, D.J. 1972 Geology and origin of the Faro, Vangorda, and Swim concordant zinc-lead deposits, central Yukon Territory. Geological Survey of Canada, Bulletin 208 (Including Map 1261A). MAIN SUBJECT: Economic Minerals OTHER SUBJECTS: Bedrock Geology OTHER MAP SHEETS: 105B 105F 105G 105H 105J 105K 105L 21-0096 1150 6404 13925 TYRRELL, J.B. 1906 Development of placer gold mining in the Klondike District, Canada. Institute of Mining Engineers, Transactions 31:556-574. MAIN SUBJECT: Economic Minerals OTHER SUBJECTS: Nil OTHER MAP SHEETS: 116B 21-0097 1150 6404 13925 TYRRELL, J.B. 1907 Concentration of gold in the Klondike. Economic Geoloqy 2(4):343-349. MAIN SUBJECT: Economic Minerals OTHER SUBJECTS: Bedrock Geology/Quaternary Geoscience OTHER MAP SHEETS: 116B 21-0098 1150 6404 13925 TYRRELL, J.B. 1912 The gold of the Klondike. Royal Society of Canada, Transactions, 3rd Series 6:29-59. MAIN SUBJECT: Economic Minerals OTHER SUBJECTS: Bedrock Geology/Quaternary Geoscience OTHER MAP SHEETS: 116B 21-0099 105M 6355 13518 UNITED KENO HILL MINES LTD. 1949 United Keno Hill. Western Miner 22(1):37-40. MAIN SUBJECT: Economic Minerals OTHER SUBJECTS: Bedrock Geology OTHER MAP SHEETS: Nil 21-0100 105M 6354 13534 VAN TASSELL, R.E. 1969 Exploration by overburden drilling at United Keno Hill Mines Limited. Colorado School of Mines Quarterly 69(1):457-478. MAIN SUBJECT: Economic Minerals OTHER SUBJECTS: Bedrock Geology/Quaternary Geoscience OTHER MAP SHEETS: Nil

21-0101 105M 6355 13518 VISEL, C.E. Private report to American Smelting and Refining n.d. Corporation and now in the geological files of United Keno Hill Mines, Elsa, Yukon (Referred to In Geological Survey of Canada, Paper 57-1). MAIN SUBJECT: Economic Minerals OTHER SUBJECTS: Nil OTHER MAP SHEETS: Nil 21-0102 105D 6402 13548 WARREN, H.V., R.M. THOMPSON 1944 Minor elements in gold. Economic Geology 39(7): 457-471. MAIN SUBJECT: Economic Minerals OTHER SUBJECTS: Bedrock Geology OTHER MAP SHEETS: 105M 106D 115J 1150 115P 116B 21-0103 ALL 6940 14100 ARCHER CATHRO AND ASSOCIATES LTD. 1972 Northern Cordillera mineral inventory, Yukon and Northwest Territories. Volumes I-IV + Maps. Whitehorse and Vancouver. (Updated annually available only by subscription). MAIN SUBJECT: Economic Minerals OTHER SUBJECTS: Nil OTHER MAP SHEETS: ALL 21-0104 ALL 6940 14100 CRAIG, D.B., P.J. LAPORTE 1972 North of 60 - Mineral industry report 1969 and 1970. Vol. 1 - Yukon Territory and southwestern sector, District of Mackenzie. Canada, Dept. of Indian Affairs and Northern Development, Northern Economic Development Branch, Report EGS 1972-1. MAIN SUBJECT: Economic Minerals OTHER SUBJECTS: Nil OTHER MAP SHEETS: ALL 21-0105 ALL 6940 14100 CRAIG, D.B., M.W. MILNER 1975 North of 60 - Mineral industry report 1971 and 1972, Yukon Territory. Volume 1 of 3. Canada, Dept. of Indian Affairs and Northern Development, Northern Natural Resources and Environment Branch, Report EGS 1975-6. MAIN SUBJECT: Economic Minerals OTHER SUBJECTS: Nil OTHER MAP SHEETS: ALL

21-0106 095E 6515 13300 FINDLAY, D.C. 1967 The mineral industry of Yukon Territory and southwestern District of Mackenzie, 1966. Geological Survey of Canada, Paper 67-40. MAIN SUBJECT: Economic Minerals OTHER SUBJECTS: Bedrock Geology 105A 105B 105D 105E 105F 105H 105J OTHER MAP SHEETS: 105K 105L 105M 106D 106F 115A 115B 115F 115G 115I 115J 115N 1150 115P 116B 116C 21-0107 095D 6459 13360 FINDLAY, D.C. 1969 The mineral industry of Yukon Territory and southwestern District of Mackenzie, 1968. Geological Survey of Canada, Paper 69-55. MAIN SUBJECT: Economic Minerals OTHER SUBJECTS: Nil OTHER MAP SHEETS: 095E 105D 105F 105G 105H 105K 105L 105M 106C 106D 115A 115B 115F 115G 115H 115I 115J 115K 115N 1150 116A 116B 116C 21-0108 105A 6456 13318 FINDLAY, D.C. 1969 The mineral industry of Yukon Territory and southwestern District of Mackenzie, 1967. Geological Survey of Canada, Paper 68-68. MAIN SUBJECT: Economic Minerals OTHER SUBJECTS: Bedrock Geology/Oil and Gas OTHER MAP SHEETS: 105B 105C 105D 105E 105F 105G 105J 105K 105L 105M 1050 106C 106D 115A 115B 115F 115G 115I 115J 115K 1150 115P 116C 21-0109 ALL 6940 14100 GREEN, L.H., C.I. GODWIN 1963 The mineral industry of Yukon Territory and southwestern District of Mackenzie, 1962. Geological Survey of Canada, Paper 63-38. MAIN SUBJECT: Economic Minerals OTHER SUBJECTS: Nil OTHER MAP SHEETS: ALL 21-0110 105A 6730 14054 GREEN, L.H., C.I. GODWIN The mineral industry of Yukon Territory and south-1964 western District of Mackenzie, Northwest Territories, 1963. Geological Survey of Canada, Paper 64-36. MAIN SUBJECT: Economic Minerals OTHER SUBJECTS: Nil 105B 105D 105F 105J 105K 105M 106D OTHER MAP SHEETS: 106F 115A 115I 115J 1150 115P 116B 116C 116N

21-0111 ALL 6940 14100 GREEN, L.H. 1965 The mineral industry of Yukon Territory and southwestern District of Mackenzie, 1964. Geological Survey of Canada, Paper 65-19. 94 pp. MAIN SUBJECT: Economic Minerals OTHER SUBJECTS: Nil OTHER MAP SHEETS: ALL 21-0112 095D 6450 13417 GREEN, L.H. 1966 The mineral industry of Yukon Territory and southwestern District of Mackenzie, 1965. Geological Survey of Canada, Paper 66-31. MAIN SUBJECT: Economic Minerals OTHER SUBJECTS: Nil OTHER MAP SHEETS: 105B 105C 105D 105F 105G 105H 105K 105M 106D 115G 115H 115I 115J 1150 115P 116B 116C 21-0113 095E 6403 13548 SKINNER, R. 1961 Mineral industry of Yukon Territory and southwestern District of Mackenzie, 1960. Geological Survey of Canada, Paper 61-23. MAIN SUBJECT: Economic Minerals OTHER SUBJECTS: Nil OTHER MAP SHEETS: 105D 105E 105F 105G 105H 105J 105M 106D 115A 115G 115I 115J 1150 115P 116B 116C 21-0114 105B 6403 13548 SKINNER, R. 1962 Mineral industry of Yukon Territory and southwestern District of Mackenzie, 1961. Geological Survey of Canada, Paper 62-27. MAIN SUBJECT: Economic Minerals OTHER SUBJECTS: Nil OTHER MAP SHEETS: 105D 105F 105G 105J 105M 106D 115A 115G 115I 1150 115P 116B 21-0115 ALL 6940 14100 SINCLAIR, W.D., G.W. GILBERT 1975 North of 60 - Mineral industry report, 1973, Yukon Territory. Canada, Dept. of Indian Affairs and Northern Development, Northern Natural Resources and Environment Branch, Report EGS 1975-7. MAIN SUBJECT: Economic Minerals OTHER SUBJECTS: Nil OTHER MAP SHEETS: ALL

21-0116 ALL 6940 14100 SINCLAIR, W.D., et al. 1975 North of 60 - mineral industry report, 1974, Yukon Territory. Canada, Dept. of Indian Affairs and Northern Development, Northern Natural Resources and Environment Branch, Report EGS 1975-9. MAIN SUBJECT: Economic Minerals OTHER SUBJECTS: Nil OTHER MAP SHEETS: ALL 21-0117 1151 6221 13641 ABBOTT, J.G. 1971 Geology of the Williams Creek copper prospect, central Yukon. B.Sc. thesis, Dept. of Geological Sciences, University of British Columbia, Vancouver, B.C. MAIN SUBJECT: Economic Minerals OTHER SUBJECTS: Meteorology/Bedrock Geology/Quaternary Geoscience/Vegetation OTHER MAP SHEETS: Nil 21-0118 ALL 6940 14100 AHO, A.E., J.S. BROCK 1972 Handicaps to mining development in Yukon and the far north. Western Miner 45(10):42+. MAIN SUBJECT: Economic Minerals OTHER SUBJECTS: Nil OTHER MAP SHEETS: ALL 21-0119 105D 6212 13544 CAIRNES, D.D. 1910 Preliminary memoir on the Lewes and Nordenskiold Rivers coal district. Geological Survey of Canada, Memoir 5 (Including Maps 10A and 11A). MAIN SUBJECT: Economic Minerals OTHER SUBJECTS: Hydrology/Quaternary Geoscience/ Vegetation OTHER MAP SHEETS: 105E 105L 115A 115H 115I 21-0120 105D 6022 13505 CAIRNES, D.D. 1916 Wheaton District, southern Yukon. Supplement to Geological Survey of Canada, Memoir 31. Geological Survey of Canada, Summary Report for 1915, pp. 36-49. MAIN SUBJECT: Economic Minerals OTHER SUBJECTS: Bedrock Geology/Quaternary Geoscience OTHER MAP SHEETS: Nil

21-0121 115J 6309 13854 CAIRNES, D.D. Scroggie, Barker, Thistle and Kirkman Creeks, Yukon 1917 Territory. Geological Survey of Canada, Memoir 97 (Includes Map 178A). MAIN SUBJECT: Economic Minerals OTHER SUBJECTS: Bedrock Geology/Quaternary Geoscience/Forestry OTHER MAP SHEETS: 1150 21-0122 116B 6423 13842 COCKFIELD, W.E. 1919 Silver-lead deposits of the Twelve Mile area, Yukon. Geological Survey of Canada, Summary Report for 1918 (Pt. B), pp. 15-17. MAIN SUBJECT: Economic Minerals OTHER SUBJECTS: Bedrock Geology/Quaternary Geoscience OTHER MAP SHEETS: Nil 21-0123 115N 6345 14035 COCKFIELD, W.E. 1919 Explorations in Yukon Territory. Geological Survey of Canada, Summary Report for 1917 (Pt. B), pp. 1-8. MAIN SUBJECT: Economic Minerals OTHER SUBJECTS: Bedrock Geology/Quaternary Geoscience OTHER MAP SHEETS: Nil 21-0124 106D 6407 13509 COCKFIELD, W.E. 1922 Silver-lead deposits of Davidson Mountains, Mayo District, Yukon. Geological Survey of Canada, Summary Report for 1921 (Pt. A), pp. 1-6 (Including Maps 1937, 1940, 1943). MAIN SUBJECT: Economic Minerals OTHER SUBJECTS: Bedrock Geology/Quaternary Geoscience OTHER MAP SHEETS: Nil 21-0125 106D 6426 13514 COCKFIELD. W.E. 1924 Silver-lead deposits of Beaver River area, Yukon. Geological Survey of Canada, Summary Report for 1923 (Pt. A), pp. 22-28. MAIN SUBJECT: Economic Minerals OTHER SUBJECTS: Bedrock Geology OTHER MAP SHEETS: Nil

21-0126 1151 6445 14100 COLLIER. A.J. 1903 The coal resources of the Yukon, Alaska. U.S. Geological Survey, Bulletin 218 (Ser. A, Econ. Geol. No. 26), pp. 9-18, 21-25. MAIN SUBJECT: Economic Minerals OTHER SUBJECTS: Bedrock Geology OTHER MAP SHEETS: 116B 116C 21-0127 105A 6033 12853 DAWSON, K.M. 1964 Geology of the Mount Hundere lead-zinc-silver deposits, Watson Lake, Y.T. B.Sc. thesis, Dept. of Geology, University of British Columbia, Vancouver, B.C. MAIN SUBJECT: Economic Minerals OTHER SUBJECTS: Bedrock Geology OTHER MAP SHEETS: Nil 21-0128 115H 6138 13609 FAIRBANK, B. 1973 Geology of the Mack's copper deposit, Yukon Territory. B.A.Sc. thesis, Dept. of Geological Sciences, University of British Columbia, Vancouver, B.C. MAIN SUBJECT: Economic Minerals OTHER SUBJECTS: Nil OTHER MAP SHEETS: Nil 21-0129 ALL 6940 14100 SINCLAIR, W.D., et al. 1976 Mineral Industry Report, 1975, Yukon Territory. Canada, Dept. of Indian Affairs and Northern Development, Report EGS 1976-15. MAIN SUBJECT: Economic Minerals OTHER SUBJECTS: Nil OTHER MAP SHEETS: ALL 21-0130 105F 6133 13208 ARCHER, A.R. 1967 Geochemical prospecting in the Ketza River district. Western Miner 40(4):29-37. MAIN SUBJECT: Economic Minerals OTHER SUBJECTS: Meteorology/Bedrock Geology/ Quaternary Geoscience/Vegetation OTHER MAP SHEETS: Nil

21-0131 105M 6355 13515 ENGINEERING AND MINING JOURNAL 1964 Overburden drilling method used in permafrost exploration (United Keno Hill Mines). Engineering and Mining Journal 165(11):83. MAIN SUBJECT: Economic Minerals OTHER SUBJECTS: Quaternary Geoscience OTHER MAP SHEETS: Nil 21-0132 115F 6157 14033 ALLEN, C.C. 1961 The platinum metals. Canada, Dept. of Mines and Technical Surveys, Mineral Resources Division, Mineral Report No. 3. 68 pp. MAIN SUBJECT: Economic Minerals OTHER SUBJECTS: Nil OTHER MAP SHEETS: 115G 21-0133 105D 6045 13502 KINDLE, E.D. 1964 Copper and iron resources, Whitehorse copper belt, Yukon Territory. Geological Survey of Canada, Paper 63-41 (Including Map 49-1962). MAIN SUBJECT: Économic Minerals OTHER SUBJECTS: Nil OTHER MAP SHEETS: Nil 21-0134 1150 6405 13930 McCONNELL, R.G. 1902 Yukon District. Pages 16-52 In Summary report of the Geological Survey Department for the year 1899, by the Director. Geological Survey of Canada, Annual Report for 1899 (n.s.), Vol. XII (Pt. A). (Includes Map 688). MAIN SUBJECT: Economic Minerals OTHER SUBJECTS: Hydrology/Bedrock Geology/Quaternary Geoscience/Forestry OTHER MAP SHEETS: 116B 21-0135 105M 6408 13535 AHO, A.E. 1964 Mineral potential of the Mayo District. Western Miner 37(10):80-88. MAIN SUBJECT: Economic Minerals OTHER SUBJECTS: Nil OTHER MAP SHEETS: 106D 1150 115P 116A 116B

21-0136 095D 6500 13400 AHO, A.E. 1969 Lead-zinc province of Yukon. Canadian Mining and Metallurgical Bulletin 62(684):397-409. MAIN SUBJECT: Economic Minerals OTHER SUBJECTS: Nil OTHER MAP SHEETS: 095E 105A 105B 105C 105E 105F 105G 105H 105I 105J 105K 105L 105M 105N 1050 105P 106B 106C 106D 115I 115N 1150 115P 116A 116B 116C 21-0137 105D 6100 13400 WE HEALDATH CONSULTANTS LTD. 1975 Mineral deposit - land use map, Whitehorse, Yukon Territory (105D). Geological Survey of Canada, Open File No. 289. MAIN SUBJECT: Economic Minerals OTHER SUBJECTS: Nil OTHER MAP SHEETS: Nil 21-0138 095C 6400 13047 AHO. A.E. 1969 Base metal province of Yukon. Canadian Institute of Mining and Metallurgy, Transactions 72:71-83. MAIN SUBJECT: Economic Minerals OTHER SUBJECTS: Bedrock Geology 095D 095E 105A 105B 105C 105D 105E OTHER MAP SHEETS: 105F 105G 105H 105I 105J 105K 105L 105M 105N 1050 105P 115A 115B 115C 115F 115G 115H 115I 115J 115K 115N 1150 115P 21-0139 105D 6424 13640 ALCOCK, F.J. 1930 Zinc and lead deposits of Canada. Geological Survey of Canada, Economic Geology Series No. 8. MAIN SUBJECT: Economic Minerals OTHER SUBJECTS: Bedrock Geology OTHER MAP SHEETS: 105E 105F 105M 106D 115J 116B 116C 21-0140 105E 6200 13400 BOSTOCK, H.S. 1932 The mining industry of Yukon, 1931. Geological Survey of Canada, Summary report for 1931 (Pt. A), pp. 1-13. MAIN SUBJECT: Economic Minerals OTHER SUBJECTS: Bedrock Geology/Quaternary Geoscience OTHER MAP SHEETS: 115I

21-0141 105M 6500 13400 BOSTOCK, H.S. 1934 The mining industry of Yukon, 1933, and notes on the geology of Carmacks map-area. Geological Survey of Canada, Summary report for 1933 (Pt. A), pp. 1-8. MAIN SUBJECT: Economic Minerals OTHER SUBJECTS: Bedrock Geology/Quaternary Geoscience OTHER MAP SHEETS: 106D 115I 115J 1150 115P 116C 21-0142 105D 6408 13505 BYERS, W.F. 1937 The geology and ore deposits of the Yukon Territories. B.A.Sc. thesis, Dept. of Geology, University of British Columbia, Vancouver, B.C. MAIN SUBJECT: Economic Minerals OTHER SUBJECTS: Bedrock Geology/Quaternary Geoscience OTHER MAP SHEETS: 105M 106D 115F 115G 115I 115K 1150 116C 21-0143 105D 6800 13600 CAIRNES, D.D. 1915 Economic possibilities of the Yukon. Canadian Institute of Mining and Metallurgy, Transactions 18:45-78. MAIN SUBJECT: Economic Minerals OTHER SUBJECTS: Quaternary Geoscience/Transportation/ Forestry/Vegetation/Agriculture OTHER MAP SHEETS: 105E 106D 106E 115A 115B 115F 115G 115H 115I 115J 115K 115N 1150 115P 116A 116B 116C 116N 1160 21-0144 105D 6300 13600 CAIRNES, D.D. 1915 Exploration in southwestern Yukon. Geological Survey of Canada, Summary report for 1914, pp. 10-33 (Including Map 1491). MAIN SUBJECT: Economic Minerals OTHER SUBJECTS: Bedrock Geology OTHER MAP SHEETS: 115A 115B 115F 115G 115H 115I 115J 115K 21-0145 105J 6300 13000 CHISHOLM, E.O., J.S. BROCK 1967 The application of saturation prospecting techniques to Yukon exploration. Canadian Mining Journal 88(4): 136-139. MAIN SUBJECT: Economic Minerals OTHER SUBJECTS: Bedrock Geology OTHER MAP SHEETS: Nil

21-0146 105M 6408 13505 WILLIAMS, C.F. 1922 The Mayo District in Yukon Territory. Engineering and Mining Journal Press 113(24):1039-1046. MAIN SUBJECT: Economic Minerals OTHER SUBJECTS: Nil OTHER MAP SHEETS: 106D 21-0147 105M 6408 13505 COCKFIELD, W.E. 1924 The Mayo silver-lead district, Yukon. Canadian Mining Journal 45(37):891-893. Also In Mining Magazine 30(2):122-123. MAIN SUBJECT: Economic Minerals OTHER SUBJECTS: Nil OTHER MAP SHEETS: 106D 21-0148 105P 6600 13200 DAWSON, K.M. 1974 Carbonate-hosted zinc-lead deposits of the northern Canadian Cordillera. Geological Survey of Canada, Open File No. 237, pp. 65-67. MAIN SUBJECT: Economic Minerals OTHER SUBJECTS: Nil OTHER MAP SHEETS: 106B 106C 106D 106E 106F 21-0149 105N 6700 13400 DAWSON, K.M. 1975 Carbonate-hosted zinc-lead deposits of the northern Canadian Cordillera. Pages 239-241 In Report of activities, Part A: April to October 1974. Geological Survey of Canada, Paper 75-1 (Pt. A). MAIN SUBJECT: Economic Minerals OTHER SUBJECTS: Bedrock Geology OTHER MAP SHEETS: 1050 105P 106B 106C 106D 106E 106F 106L 21-0150 095C 6400 13047 GABRIELSE, H. 1969 Lower Cambrian strata and base metals. Western Miner 42(2):22-28.MAIN SUBJECT: Economic Minerals OTHER SUBJECTS: Bedrock Geology OTHER MAP SHEETS: 095D 095E 105A 105B 105C 105E 105F 105G 105H 105I 105J 105K 105L 105M 105N 1050 105P

21-0151 1051 6500 13600 GARRETT, R.G. 1971 Molybdenum, tungsten and uranium in acid plutonic rocks as a guide to regional exploration, S.E. Yukon. Canadian Mining Journal 92(4):37-40. MAIN SUBJECT: Economic Minerals OTHER SUBJECTS: Bedrock Geology OTHER MAP SHEETS: 105J 105K 105L 105M 105N 105O 105P 115I 115P 116A 21-0152 1051 6500 13400 GARRETT, R.G. 1973 Regional geochemical study of Cretaceous acidic rocks in the northern Canadian Cordillera as a tool for broad mineral exploration. Proceedings, 4th International Geochem. Explor. Symp., London, pp. 203-219. MAIN SUBJECT: Economic Minerals OTHER SUBJECTS: Nil OTHER MAP SHEETS: 105J 105K 105M 105N 105O 105P 106D 115P 116B 21-0153 1150 6400 13800 GLEESON, C.F., G.M. ARCHIBALD 1964 Studies of wood tin in the Klondike area, Yukon Territory. Pages 73-74 In Summary of activities: office and laboratory, 1963. Geological Survey of Canada, Paper 64-2. MAIN SUBJECT: Economic Minerals OTHER SUBJECTS: Bedrock Geology OTHER MAP SHEETS: Nil 21-0154 105C 6200 13200 GWILLIM, J.C. 1901 Report on the Atlin Mining District, British Columbia. Geological Survey Branch, Annual Report for 1899 (New Series), Vol. XII (Pt. B) (Including Map 742). See Also: Summary report of the Director. Geological Survey Branch, Annual Report for 1899 (New Series), Vol. XII (Pt. A), pp. 52-75. MAIN SUBJECT: Economic Minerals OTHER SUBJECTS: Meteorology/Hydrology/Bedrock Geology/ Quaternary Geoscience OTHER MAP SHEETS: 105D 105E 105F 21-0155 ALL 6940 14100 AHO, A.E., J.S. BROCK Handicaps to mining development in Yukon and the far 1972 north. Part II. Western Miner 45(11):14+. MAIN SUBJECT: Economic Minerals OTHER SUBJECTS: Nil OTHER MAP SHEETS: ALL

```
21-0156 105D 6500 13800
McCONNELL, R.G.
1903 Exploration of the Stewart River from its mouth to
      Fraser Falls, the Yukon between Stewart and Cliff
      Creek and the Whitehorse copper deposits, Yukon.
      Pages 38-52A In Dawson, G.M. Summary report of the
      Geological Survey Department for the year 1900, by
      the Director; Pages 1-38 In Bell, R. Annual Report
      for 1900. Geological Survey Branch, Annual Report
      for 1900, Vol. 8 (Pt. A).
      MAIN SUBJECT: Economic Minerals
      OTHER SUBJECTS: Bedrock Geology/Quaternary Geo-
                       science
      OTHER MAP SHEETS:
                        105M 1150 115P 116B
21-0157 105B 6100 13000
MULLIGAN, R.
1966 Metallogenic study of the beryllium-tin province of
      the Cassiar Batholith, Yukon and British Columbia.
      Pages 46-47 In Report of activities, May to October,
      1965. Geological Survey of Canada, Paper 66-1.
      MAIN SUBJECT: Economic Minerals
      OTHER SUBJECTS: Nil
      OTHER MAP SHEETS: Nil
21-0158 105B 6100 13000
MULLIGAN, R.
1967 Metallogenic study of the beryllium-tin province of
      the Cassiar Batholith, Yukon and British Columbia.
      Pages 206-207 In Report of activities, Part A: May
      to October, 1966. Geological Survey of Canada, Paper
      67-1 (Pt. A).
      MAIN SUBJECT: Economic Minerals
      OTHER SUBJECTS: Nil
      OTHER MAP SHEETS: Nil
21-0159 105B 6100 13000
MULLIGAN, R.
1970 Metallogenic study, northern Cassiar Batholith Brit-
      ish Columbia (104-0, P, 105-B). Pages 101-102 In
      Report of activities, Part A: April to October, 1969.
      Geological Survey of Canada, Paper 70-1 (Pt. A).
      MAIN SUBJECT: Economic Minerals
      OTHER SUBJECTS: Nil
      OTHER MAP SHEETS: Nil
```

21-0160 1050 6500 13000 MURPHY, J.D., W.D. SINCLAIR 1974 Exploration for lead-zinc in the Selwyn and Mackenzie Mountains, Yukon and Northwest Territories. Paper presented at the Prospectors and Developers' Association Convention, Toronto. 14 pp. MAIN SUBJECT: Economic Minerals OTHER SUBJECTS: Bedrock Geology OTHER MAP SHEETS: 105P 106B 106C 21-0161 105C 6300 13800 O'NEILL, J.J., H.C. GUNNING 1934 Platinum and allied metal deposits of Canada. Geological Survey of Canada, Economic Geology Series No. 13. MAIN SUBJECT: Economic Minerals OTHER SUBJECTS: Nil OTHER MAP SHEETS: 105E 115A 115G 115I 115J 21-0162 095C 6940 14100 PADGHAM, W.A. 1973 Mineral potential of the Northwest Territories. Pages 337-368 In Aitken, J.D., and D.J. Glass (Eds.). Proceedings of the Symposium on the Geology of the Canadian Arctic, Saskatoon. Canadian Society of Petroleum Geologists, and the Geological Association of Canada. MAIN SUBJECT: Economic Minerals OTHER SUBJECTS: Bedrock Geology 095D 095E 105A 105G 105H 105I 105J OTHER MAP SHEETS: 105K 105M 105N 1050 105P 106B 106C 106D 106E 106F 106K 106L 115P 116A 116H 116I 116P 117A 117D 21-0163 095D 6500 13800 ROBERTS, A.K. 1948 Mineral deposits of the Yukon. B.A.Sc. thesis, Dept. of Geology, University of British Columbia, Vancouver. MAIN SUBJECT: Economic Minerals OTHER SUBJECTS: Nil OTHER MAP SHEETS: 105A 105B 105C 105D 105E 105F 105G 105H 105M 115A 115F 115G 115H 115I 115J 115K 115N 1150 115P 116B 116C 21-0164 105A 6100 12800 ROSE, E.R. 1970 Uranium and vanadium content of assorted rocks in Canada. Pages 63-64 In Report of activities, Part B: November 1969 to March 1970. Geological Survey of Canada, Paper 70-1 (Pt. B). MAIN SUBJECT: Economic Minerals OTHER SUBJECTS: Bedrock Geology OTHER MAP SHEETS: Nil

21-0165 095C 6700 13400 SANGSTER, D.F., R.D. LANCASTER Geology of Canadian lead and zinc deposits. Pages 1975 302-310 In Report of activities, Part A. Geological Survey of Canada, Paper 76-1A. MAIN SUBJECT: Economic Minerals OTHER SUBJECTS: Nil OTHER MAP SHEETS: 095D 095E 105A 105B 105H 106B 106C 106D 106E 106F 106K 106L 116A 116B 116G 116H 116I 21-0166 106C 6426 13231 SANGSTER, D.F. 1975 Geology of Canadian lead and zinc deposits. Pages 235-237 In Report of activities, Part A: April to October, 1974. Geological Survey of Canada, Paper 75-1 (Pt. A). MAIN SUBJECT: Economic Minerals OTHER SUBJECTS: Bedrock Geology/Quaternary Geoscience OTHER MAP SHEETS: Nil 21-0167 095C 6500 13000 SNOW, W.E. 1936 Ore deposits of Alaska and the Yukon. M.A.Sc. thesis, Dept. of Geology, University of British Columbia, Vancouver, B.C. MAIN SUBJECT: Economic Minerals OTHER SUBJECTS: Bedrock Geology/Quaternary Geoscience OTHER MAP SHEETS: 095D 095E 105A 105B 105C 105D 105E 105F 105G 105H 105I 105J 105K 105L 105M 105N 1050 105P 106B 106C 106D 115A 115B 115C 115F 115G 115H 115I 115J 115K 115N 1150 115P 116A 116B 1160 21-0168 095D 6300 13800 THOMAS, L.O. 1943 Mineral possibilities of areas adjacent to the Alaska Highway. Canadian Institute of Mining and Metallurgy, Transactions 46:375-401. MAIN SUBJECT: Economic Minerals OTHER SUBJECTS: Nil OTHER MAP SHEETS: 105A 105B 105C 105D 105E 105F 115A 115B 115F 115G 115H 115J 115K

```
21-0169 1051 6246 12951
McINTOSH, R.T., R.L. LARSEN
1968 Engineering report, Dec./68 for Hudson Bay Mining and
     Smelting Ltd. Filed for Assessment Credits, Dept. of
     Indian Affairs and Northern Development, Whitehorse.
     MAIN SUBJECT: Economic Minerals
     OTHER SUBJECTS: Nil
     OTHER MAP SHEETS: Nil
21-0170 095E 6116 12703
SEVENSMA, P.H.
     Engineering report - Mt. Grant Mines Ltd. Prospectus.
1971
     Alberta Securities Commission.
     MAIN SUBJECT: Economic Minerals
     OTHER SUBJECTS: Nil
     OTHER MAP SHEETS: Nil
21-0171 095E 6131 12736
TILSLEY, J.E.
1968 Engineering report (Nov./68) for Athabasca Columbia
     Mining Ltd. Filed for Assessment Credits, Dept. of
      Indian Affairs and Northern Development, Whitehorse.
     MAIN SUBJECT: Economic Minerals
     OTHER SUBJECTS: Nil
     OTHER MAP SHEETS: Nil
21-0172 095E 6134 12744
SANDERS, K.G.
n.d. Engineering report prepared for Canada Tungsten Min-
      ing Corp. Ltd. Filed for Assessment Credits, Dept.
      of Indian Affairs and Northern Development, White-
      horse.
     MAIN SUBJECT: Economic Minerals
     OTHER SUBJECTS: Nil
     OTHER MAP SHEETS: Nil
21-0173 105A 6048 12852
TOUGH, T.R.
1972 Engineering report (Nov./72). In Morning Star Mines
     Ltd. Prospectus. British Columbia Securities Commission.
     MAIN SUBJECT: Economic Minerals
     OTHER SUBJECTS: Nil
     OTHER MAP SHEETS: Nil
```

21-0174 105A 6031 12814 PIKE, W. 1896 Through the sub-arctic forest; a record of a canoe journey from Fort Wrangel to the Pelly Lakes, and down the Yukon River to the Bering Sea. Edward Arnold, London. 295 pp. MAIN SUBJECT: Economic Minerals OTHER SUBJECTS: Nil OTHER MAP SHEETS: Nil 21-0175 105B 6003 13022 TAGSETH, E.A. 1967 Engineering report (Sept./67) prepared for S. Papp and Associates. Filed for Assessment Credits, Dept. of Indian Affairs and Northern Development, Whitehorse. MAIN SUBJECT: Economic Minerals OTHER SUBJECTS: Nil OTHER MAP SHEETS: Nil 21-0176 105B 6004 13044 PARENT, D. 1972 Engineering report (Nov./72). In Cone Mountain Mines Ltd. Prospectus. Alberta Securities Commission. MAIN SUBJECT: Economic Minerals OTHER SUBJECTS: Nil OTHER MAP SHEETS: Nil 21-0177 105B 6014 13023 WEYMARK, W.J. 1968 Engineering report (Jan./68). In Emperor Mines Ltd. Prospectus. British Columbia Securities Commission. MAIN SUBJECT: Economic Minerals OTHER SUBJECTS: Nil OTHER MAP SHEETS: Nil 21-0178 105B 6021 13051 BLACK, E.D. 1967 Engineering report (Nov./67) prepared for Pacific Giant Steel Ores Ltd. Filed for Assessment Credits, Dept. of Indian Affairs and Northern Development, Whitehorse. MAIN SUBJECT: Economic Minerals OTHER SUBJECTS: Nil OTHER MAP SHEETS: Nil

21-0179 ALL 6940 14100 CANADA, DEPARTMENT OF ENERGY, MINES AND RESOURCES Mineral occurrences index. Dept. of Energy, Mines and Resources, Mineral Development, Ottawa. MAIN SUBJECT: Economic Minerals OTHER SUBJECTS: Nil OTHER MAP SHEETS: ALL 21-0180 ALL 6940 14100 CANADA, DEPARTMENT OF INDIAN AFFAIRS AND NORTHERN DEVELOPMENT 1972 North of 60. Preliminary mining activity report, 1970 and 1971. Dept. of Indian Affairs and Northern Development, Northern Natural Resources and Environment Branch, Oil and Mineral Division, Mining Section. MAIN SUBJECT: Economic Minerals OTHER SUBJECTS: Nil OTHER MAP SHEETS: ALL 21-0181 105B 6002 13136 CATHRO, R.J. 1974 Engineering report (Mar./74) prepared for Darva Resources and Development, Ltd. Vancouver Stock Exchange. MAIN SUBJECT: Economic Minerals OTHER SUBJECTS: Nil OTHER MAP SHEETS: Nil 21-0182 1058 6012 13143 ADAMSON, R.S. 1972 Engineering report (Nov./72). In Cypress Resources Ltd. Prospectus. British Columbia Securities Commission. MAIN SUBJECT: Economic Minerals OTHER SUBJECTS: Nil OTHER MAP SHEETS: Nil 21-0183 ALL 6940 14100 CANADA, DEPARTMENT OF INDIAN AFFAIRS AND NORTHERN DEVELOPMENT 1973 North of 60. Preliminary mining activity report, 1972. Dept. of Indian Affairs and Northern Development, Northern Natural Resources and Environment Branch, Oil and Mineral Division, Mining Section. MAIN SUBJECT: Economic Minerals OTHER SUBJECTS: Industrial Surficial Deposits OTHER MAP SHEETS: ALL

21-0184 ALL 6940 14100 CANADA, DEPARTMENT OF INDIAN AFFAIRS AND NORTHERN DEVELOPMENT 1972 North of 60. Mines and minerals activities 1971. Annual Publication. Dept. of Indian Affairs and Northern Development, Northern Natural Resources and Environment Branch, Oil and Mineral Division, Mining Section. MAIN SUBJECT: Economic Minerals OTHER SUBJECTS: Nil OTHER MAP SHEETS: ALL 21-0185 105B 6058 13002 WATSON, K.D. 1968 Engineering report (July/68) prepared for Dome Petroleum Ltd. Filed for Assessment Credits, Dept. of Indian Affairs and Northern Development, Whitehorse. MAIN SUBJECT: Economic Minerals OTHER SUBJECTS: Nil OTHER MAP SHEETS: Nil 21-0186 105C 6004 13336 SIROLA, W.M. 1964 Engineering report (July/64) prepared for Kerr-Addison Mines, Ltd. Filed for Assessment Credits, Dept. of Indian Affairs and Northern Development, Whitehorse. MAIN SUBJECT: Economic Minerals OTHER SUBJECTS: Nil OTHER MAP SHEETS: Nil 21-0187 105C 6058 13346 WALKER, J.L. 1968 Geochemistry report (Oct./68) prepared for Boswell River Mines, Ltd. Filed for Assessment Credits, Dept. of Indian Affairs and Northern Development, Whitehorse. MAIN SUBJECT: Economic Minerals OTHER SUBJECTS: Nil OTHER MAP SHEETS: Nil 21-0188 105C 6019 13337 JURY, R.G. 1975 Engineering report (Aug./75). In Ribeck Asbestos Corp. Ltd. Prospectus. British Columbia Securities Commission. MAIN SUBJECT: Economic Minerals OTHER SUBJECTS: Nil OTHER MAP SHEETS: Nil

```
21-0189 105C 6043 13322
MILLICAN, J.A.
1970 Engineering report (Mar./70). In Contex Silver Mines,
      Ltd. Prospectus. British Columbia Securities Commis-
      sion.
      MAIN SUBJECT: Economic Minerals
      OTHER SUBJECTS: Nil
      OTHER MAP SHEETS: Nil
21-0190 105C 6043 13321
ANTAL, J.W.
1967 Engineering report (Nov./67). In Mt. Grant Mines Ltd.
      Prospectus. Alberta Securities Commission.
      MAIN SUBJECT: Economic Minerals
      OTHER SUBJECTS: Nil
      OTHER MAP SHEETS: Nil
21-0191 105D 6013 13406
HILKER, R.G.
1969 Engineering report (Oct./69). In Premier Mining Corp.
      Ltd. Prospectus. British Columbia Securities Commis-
      sion.
      MAIN SUBJECT: Economic Minerals
      OTHER SUBJECTS: Nil
      OTHER MAP SHEETS: Nil
21-0192 105D 6004 13428
VINCENT, J.S.
1971 Engineering report (Mar./71) prepared for Spartan
      Exploration Ltd. British Columbia Securities Com-
      mission.
      MAIN SUBJECT: Economic Minerals
      OTHER SUBJECTS: Nil
      OTHER MAP SHEETS: Nil
21-0193 105D 6002 13438
MacDONALD CONSULTANTS LTD., ACRES WESTERN LTD.
1968 Feasibility report (Oct./68), Venus Mines. MacDonald
      Consultants Ltd. and Acres Western Ltd.
      MAIN SUBJECT: Economic Minerals
      OTHER SUBJECTS: Nil
      OTHER MAP SHEETS: Nil
```

21-0194 105D 6003 13440 SEVENSMA, P.H. 1968 Engineering report (Dec./68) prepared for Montana Mines Ltd. Filed for Assessment Credits, Dept. of Indian Affairs and Northern Development, Whitehorse. MAIN SUBJECT: Economic Minerals OTHER SUBJECTS: Nil OTHER MAP SHEETS: Nil 21-0195 105D 6004 13442 DOLMAGE CAMPBELL AND ASSOCIATES LTD. 1967 Feasibility study (Nov./67) prepared for Arctic Mining and Exploration Ltd. MAIN SUBJECT: Economic Minerals OTHER SUBJECTS: Nil OTHER MAP SHEETS: Nil 21-0196 105D 6009 13443 KEIRANS, M.D. 1966 Engineering report (Dec./66) prepared for Gui-Por Uranium Mines and Minerals Ltd. Filed for Assessment Credits, Dept. of Indian Affairs and Northern Development, Whitehorse. MAIN SUBJECT: Economic Minerals OTHER SUBJECTS: Nil OTHER MAP SHEETS: Nil 21-0197 105D 6009 13450 SUTHERLAND, H.H. 1966 Geochemistry report (Nov./66) prepared for Green Valley Mines Ltd. Filed for Assessment Credits, Dept. of Indian Affairs and Northern Development, Whitehorse. MAIN SUBJECT: Economic Minerals OTHER SUBJECTS: Nil OTHER MAP SHEETS: Nil 21-0198 ALL 6500 13800 BOSTOCK, H.S. 1941 Mining industry of Yukon, 1939 and 1940. Geological Survey of Canada, Memoir 234. MAIN SUBJECT: Economic Minerals OTHER SUBJECTS: Nil OTHER MAP SHEETS: ALL

```
21-0199 105D 6001 13507
HILKER, R.G.
1970 Engineering report (Jan./70). In Eagle River Mines
     Ltd. Prospectus. British Columbia Securities Com-
     mission.
     MAIN SUBJECT: Economic Minerals
     OTHER SUBJECTS: Nil
     OTHER MAP SHEETS: Nil
21-0200 105D 6015 13504
McCRINDLE, W.B.
1966 Engineering report (Nov./66) prepared for Silver Pack
     Mines Ltd. Filed for Assessment Credits, Dept. of
      Indian Affairs and Northern Development, Whitehorse.
     MAIN SUBJECT: Economic Minerals
     OTHER SUBJECTS: Nil
     OTHER MAP SHEETS: Nil
21-0201 105D 6500 13800
BOSTOCK, H.S.
1938 Mining industry of Yukon, 1937. Geological Survey
     of Canada, Memoir 218.
     MAIN SUBJECT:
                   Economic Minerals
      OTHER SUBJECTS: Nil
     OTHER MAP SHEETS: 105E 105M 1050 106D 115G 115I 115N
                        1150 115P 116B 116C
21-0202 105D 6006 13459
CATHRO, R.J.
1967 Engineering report (Oct./67) prepared for Mogar Mines
     Ltd. Filed for Assessment Credits, Dept. of Indian
     Affairs and Northern Development, Whitehorse.
     MAIN SUBJECT: Economic Minerals
     OTHER SUBJECTS: Nil
     OTHER MAP SHEETS: Nil
21-0203 105D 6500 13400
MacLEAN, T.A.
1914 Lode mining in Yukon: an investigation of quartz
     deposits in the Klondike Division. Canada, Dept. of
     Mines, Mines Branch, Publication No. 222.
     MAIN SUBJECT: Economic Minerals
     OTHER SUBJECTS: Bedrock Geology/Quaternary Geo-
                      science
     OTHER MAP SHEETS: 106D 1150 116B
```

21-0204 105D 6019 13502 TOUGH, T.R. 1971 Engineering report (Mar./71). In Whitehorse Silver Mines Ltd. Prospectus. British Columbia Securities Commission. MAIN SUBJECT: Economic Minerals OTHER SUBJECTS: Nil OTHER MAP SHEETS: Nil 21-0205 105D 6030 13517 TAYLOR, R.S. 1969 Engineering report (Sept./69) prepared for Luscar Ltd. Filed for Assessment Credits, Dept. of Indian Affairs and Northern Development, Whitehorse. MAIN SUBJECT: Economic Minerals OTHER SUBJECTS: Nil OTHER MAP SHEETS: Nil 21-0206 105D 6028 13537 TAIT, D.H. 1968 Engineering report (July/68) prepared for Double A Mines Ltd. Filed for Assessment Credits, Dept. of Indian Affairs and Northern Development, Whitehorse. MAIN SUBJECT: Economic Minerals OTHER SUBJECTS: Nil OTHER MAP SHEETS: Nil 21-0207 105D 6055 13410 PARKER, A.R. 1968 Engineering report (June/68) prepared for Esansee Exploration Ltd. British Columbia Securities Commission. MAIN SUBJECT: Economic Minerals OTHER SUBJECTS: Nil OTHER MAP SHEETS: Nil 21-0208 105D 6039 13506 ARGY, G.H. 1969 Engineering report (Jan./69) prepared for Quatsino Copper-Gold Mines Ltd. British Columbia Securities Commission. MAIN SUBJECT: Economic Minerals OTHER SUBJECTS: Nil OTHER MAP SHEETS: Nil

21-0209 105D 6033 13458 TINDALE, J.L., G.W. SANDERS 1968 Engineering report (July/68) prepared for Prado Exploration Ltd. Filed for Assessment Credits, Dept. of Indian Affairs and Northern Development, Whitehorse. MAIN SUBJECT: Economic Minerals OTHER SUBJECTS: Nil OTHER MAP SHEETS: Nil 21-0210 105D 6035 13453 WALCOTT, P.E., J. LLOYD 1969 Geophysical report (Dec./68 and Jan./69) prepared for Alice Lake Mines Ltd. British Columbia Securities Commission. MAIN SUBJECT: Economic Minerals OTHER SUBJECTS: Nil OTHER MAP SHEETS: Nil 21-0211 105D 6039 13550 ARCHER, A.R. 1972 Engineering report (June/72) prepared for Lewes River Mines Ltd. Filed for Assessment Credits, Dept. of Indian Affairs and Northern Development, Whitehorse. MAIN SUBJECT: Economic Minerals OTHER SUBJECTS: Nil OTHER MAP SHEETS: Nil 21-0212 105D 6038 13409 HILKER, R.G. 1969 Engineering report (Oct./69). Filed for Assessment Credits, Dept. of Indian Affairs and Northern Development, Whitehorse. MAIN SUBJECT: Economic Minerals OTHER SUBJECTS: Nil OTHER MAP SHEETS: Nil 21-0213 105D 6033 13455 LLOYD, J. 1969 Geophysical report (Feb./69) prepared for Alice Lake Mines Ltd. British Columbia Securities Commission. MAIN SUBJECT: Economic Minerals OTHER SUBJECTS: Nil OTHER MAP SHEETS: Nil

```
21-0214 105D 6032 13519
SPENCE, R.
1969 Engineering report (Sept./69) prepared for Luscar
     Ltd. Filed for Assessment Credits, Dept. of Indian
     Affairs and Northern Development, Whitehorse.
     MAIN SUBJECT: Economic Minerals
     OTHER SUBJECTS: Nil
     OTHER MAP SHEETS: Nil
21-0215 105E 6101 13558
PARKER, A.R.
1968 Engineering report (Nov./68). In Takhini River Mines
     Ltd. Prospectus. British Columbia Securities Com-
     mission.
     MAIN SUBJECT: Economic Minerals
     OTHER SUBJECTS: Nil
     OTHER MAP SHEETS: Nil
21-0216 105F 6102 13343
SEVENSMA, P.H.
1966 Engineering report (Nov./66). In Boswell River Mines
      Ltd. Prospectus. British Columbia Securities Commis-
      sion.
     MAIN SUBJECT: Economic Minerals
      OTHER SUBJECTS: Nil
     OTHER MAP SHEETS: Nil
21-0217 105F 6122 13318
GALESKI, R.B.
1966 Geophysical report (July/66) prepared for Iola Mines
     Ltd. Filed for Assessment Credits, Dept. of Indian
     Affairs and Northern Development, Whitehorse.
     MAIN SUBJECT: Economic Minerals
      OTHER SUBJECTS: Nil
     OTHER MAP SHEETS: Nil
21-0218 105F 6117 13312
RIORDAN, P.H.
1955 Engineering report (Sept./55) prepared for Asbestos
      Corp. Ltd. Filed for Assessment Credits, Dept. of
      Indian Affairs and Northern Development, Whitehorse.
     MAIN SUBJECT: Economic Minerals
     OTHER SUBJECTS: Nil
     OTHER MAP SHEETS: Nil
```

```
21-0219 105F 6116 13308
GIFFORD, R.G.
1965 Engineering report (Nov./65) prepared for Cominco.
      Filed for Assessment Credits, Dept. of Indian Affairs
      and Northern Development, Whitehorse.
     MAIN SUBJECT: Economic Minerals
      OTHER SUBJECTS: Nil
      OTHER MAP SHEETS: Nil
21-0220 105F 6129 13217
ARCHER, A.R.
1967 Engineering report (Nov./67) prepared for Northwest
      Exploration Ltd. Filed for Assessment Credits, Dept.
      of Indian Affairs and Northern Development, White-
      horse.
      MAIN SUBJECT: Economic Minerals
      OTHER SUBJECTS: Nil
      OTHER MAP SHEETS: Nil
21-0221 105F 6132 13236
HACHEY, J.H.
1966
    Engineering report (Oct./66) prepared for Tay River
      Mines Ltd. Filed for Assessment Credits, Dept. of
      Indian Affairs and Northern Development, Whitehorse.
      MAIN SUBJECT: Economic Minerals
      OTHER SUBJECTS: Nil
      OTHER MAP SHEETS: Nil
21-0222 105F 6152 13253
PARKER, A.R.
     Engineering report (Apr./67) summarized In Silver
1967
      Chief Minerals Ltd. Prospectus. British Columbia
      Securities Commission.
     MAIN SUBJECT: Economic Minerals
     OTHER SUBJECTS: Nil
     OTHER MAP SHEETS: Nil
21-0223 1056 6104 13050
STEVENSON, W.G., R. PHILIP
1962 Engineering report (Oct./62) prepared for Asbestos
     Corp. Filed for Assessment Credits, Dept. of In-
     dian Affairs and Northern Development, Whitehorse,
     MAIN SUBJECT: Economic Minerals
     OTHER SUBJECTS: Nil
     OTHER MAP SHEETS: Nil
```

```
21-0224 1056 6121 13130
GUTRATH, G.C.
1975 Engineering report (May/74 and Jan./75). In Hesca
      Resources Corp. Ltd. Prospectus. British Columbia
      Securities Commission.
     MAIN SUBJECT: Economic Minerals
      OTHER SUBJECTS: Nil
     OTHER MAP SHEETS: Nil
21-0225 105G 6157 13032
BROCK, J.S.
1968 Engineering report (Sept./68) prepared for Atlas
      Exploration Ltd. Filed for Assessment Credits, Dept.
     of Indian Affairs and Northern Development, White-
     horse.
     MAIN SUBJECT: Economic Minerals
     OTHER SUBJECTS: Nil
     OTHER MAP SHEETS: Nil
21-0226 105G 6129 13102
SEVENSMA, P.H., R.T. HEARD
1967 Engineering report (Feb./67) prepared for Northlake
     Mines Ltd. Filed for Assessment Credits, Dept. of
      Indian Affairs and Northern Development, Whitehorse.
     MAIN SUBJECT: Economic Minerals
     OTHER SUBJECTS: Nil
     OTHER MAP SHEETS: Nil
21-0227 105H 6108 12840
SEVENSMA, P.H.
1969 Engineering report (Jan./69). In Montana Mines Ltd.
     Prospectus. British Columbia Securities Commission.
     MAIN SUBJECT: Economic Minerals
     OTHER SUBJECTS: Nil
     OTHER MAP SHEETS: Nil
21-0228 105H 6115 12830
ROBERTS, A.F.
1974 Engineering report (May/74) prepared for Tandem Re-
     sources Ltd. Vancouver Stock Exchange.
     MAIN SUBJECT: Economic Minerals
     OTHER SUBJECTS: Nil
     OTHER MAP SHEETS: Nil
```

21-0229 105H 6116 12946 OLUK, P.R. 1960 Engineering report (Dec./60). Filed for Assessment Credits, Dept. of Indian Affairs and Northern Development, Whitehorse. MAIN SUBJECT: Economic Minerals OTHER SUBJECTS: Nil OTHER MAP SHEETS: Nil 21-0230 105H 6127 12929 OSTENSOE, E.A. 1965 Engineering report (Aug./65). Filed for Assessment Credits, Dept. of Indian Affairs and Northern Development, Whitehorse. MAIN SUBJECT: Economic Minerals OTHER SUBJECTS: Nil OTHER MAP SHEETS: Nil 21-0231 105H 6121 12816 SEVENSMA, P.H. 1973 Engineering report (July/73). In Corrie Copper Ltd. Prospectus. British Columbia Securities Commission. MAIN SUBJECT: Economic Minerals OTHER SUBJECTS: Nil OTHER MAP SHEETS: Nil 21-0232 ALL 6940 14100 GREEN, L.H. 1968 Lode mining potential of Yukon Territory. Geological Survey of Canada, Paper 67-36. MAIN SUBJECT: Economic Minerals OTHER SUBJECTS: Bedrock Geology/Oil and Gas OTHER MAP SHEETS: ALL 21-0233 105H 6156 12924 CHAPLIN, R.E. 1967 Engineering report (Oct./67). In Spartan Explorations Ltd. Prospectus. British Columbia Securities Commission, Vancouver. MAIN SUBJECT: Economic Minerals OTHER SUBJECTS: Nil OTHER MAP SHEETS: Nil

21-0234 105H 6154 12910 REEVE, A.F. 1967 Engineering report (June/67). In Telkwa Mountain Mines Ltd. Prospectus. British Columbia Securities Commission. MAIN SUBJECT: Economic Minerals OTHER SUBJECTS: Nil OTHER MAP SHEETS: Nil 21-0235 105H 6150 12803 CRAWFORD, W.J. 1962 Engineering report (Sept./62) prepared for Canada Tungsten Mining Corp. Ltd. Filed for Assessment Credits, Dept. of Indian Affairs and Northern Development, Whitehorse. MAIN SUBJECT: Economic Minerals OTHER SUBJECTS: Nil OTHER MAP SHEETS: Nil 21-0236 105J 6256 13006 CATHRO, R.J. 1967 Engineering report (May/67). In Northern Empire Mines Ltd. Prospectus. British Columbia Securities Commission. MAIN SUBJECT: Economic Minerals OTHER SUBJECTS: Nil OTHER MAP SHEETS: Nil 21-0237 105K 6203 13303 SEVENSMA, P.H. 1969 Engineering report (May/69). In Sunset Mining Corp. Ltd. Prospectus. British Columbia Securities Commission. MAIN SUBJECT: Economic Minerals OTHER SUBJECTS: Nil OTHER MAP SHEETS: Nil 21-0238 105K 6313 13315 SULLIVAN, J. 1966 Engineering report (Dec./66). In Golden Gate Exploration, Ltd. Prospectus. British Columbia Securities Commission. MAIN SUBJECT: Economic Minerals OTHER SUBJECTS: Nil OTHER MAP SHEETS: Nil

21-0239 105K 6207 13253 SUTHERLAND, H.H. 1966 Engineering report (Mar./66). In Great Yukon Mines Ltd. Prospectus. British Columbia Securities Commission. MAIN SUBJECT: Economic Minerals OTHER SUBJECTS: Nil OTHER MAP SHEETS: Nil 21-0240 105K 6238 13245 HAMPTON, M.O. 1967 Engineering report (Oct./67) prepared for Anvil Mining Corp. Ltd. Filed for Assessment Credits, Dept. of Indian Affairs and Northern Development, Whitehorse. MAIN SUBJECT: Economic Minerals OTHER SUBJECTS: Nil OTHER MAP SHEETS: Nil 21-0241 105L 6226 13409 SULLIVAN, J. 1966 Engineering report (Dec./66) prepared for Golden Gate Exploration Ltd. Filed for Assessment Credits, Dept. of Indian Affairs and Northern Development, Whitehorse. MAIN SUBJECT: Economic Minerals OTHER SUBJECTS: Nil OTHER MAP SHEETS: Nil 21-0242 105L 6210 13449 SEVENSMA, P.H. 1966 Engineering report (Oct./66). <u>In</u> Glenlyon Mines Ltd. Prospectus. British Columbia Securities Commission. MAIN SUBJECT: Economic Minerals OTHER SUBJECTS: Nil OTHER MAP SHEETS: Nil 21-0243 ALL 6940 14100 MacKAY, B.R. 1947 Coal reserves of Canada. Reprint of Chapter 1 and Appendix A of Report of the Royal Commission on Coal, 1946 and four supplementary maps relating to estimates of coal reserves. King's Printer, Ottawa. 113 pp. MAIN SUBJECT: Economic Minerals OTHER SUBJECTS: Nil OTHER MAP SHEETS: ALL 105L

21-0244 ALL 6940 14100 BOSTOCK, H.S. 1953 Potential mineral resources of Yukon Territory. Geological Survey of Canada, Paper 50-14 (Revised Edition). MAIN SUBJECT: Economic Minerals OTHER SUBJECTS: 0il and Gas OTHER MAP SHEETS: ALL 21-0245 105M 6454 13515 CROTEAU, F.L. 1968 Engineering report (June/68). In Fort George Mining and Exploration Ltd. Prospectus. British Columbia Securities Commission. MAIN SUBJECT: Economic Minerals OTHER SUBJECTS: Nil OTHER MAP SHEETS: Nil 21-0246 105M 6356 13545 AHO, A.E., D.J. TEMPELMAN-KLUIT 1963 Engineering report (Nov./63) prepared for Silver Titan Mines Ltd. File for Assessment Credits, Dept. of Indian Affairs and Northern Development, Whitehorse. MAIN SUBJECT: Economic Minerals OTHER SUBJECTS: Nil OTHER MAP SHEETS: Nil 21-0247 105M 6351 13519 SEVENSMA, P.H. 1968 Engineering report (Dec./68). In Silver Spring Mines Ltd. Prospectus. British Columbia Securities Commission. MAIN SUBJECT: Economic Minerals OTHER SUBJECTS: Nil OTHER MAP SHEETS: Nil 21-0248 105M 6358 13508 TIMMINS, W.G. 1972 Engineering report (May/72). In Arc Resources Ltd. Prospectus. British Columbia Securities Commission. MAIN SUBJECT: Economic Minerals OTHER SUBJECTS: Nil OTHER MAP SHEETS: Nil

:

21-0249 ALL 6940 14100 LITTLE, H.W. 1959 Tungsten deposits of Canada. Geological Survey of Canada, Economic Geology Series No. 17. MAIN SUBJECT: Economic Minerals OTHER SUBJECTS: Nil OTHER MAP SHEETS: ALL 21-0250 105M 6456 13500 VAN TASSELL, R.E. 1968 Engineering report (April/68) prepared for United Keno Hill Mines. Filed for Assessment Credits, Dept. of Indian Affairs and Northern Development, Whitehorse. MAIN SUBJECT: Economic Minerals OTHER SUBJECTS: Nil OTHER MAP SHEETS: Nil 21-0251 105N 6346 13248 COATES, M.E. 1969 Engineering report (Jan./69) prepared for Hess Project. Filed for Assessment Credits, Dept. of Indian Affairs and Northern Development, Whitehorse. MAIN SUBJECT: Economic Minerals OTHER SUBJECTS: Nil OTHER MAP SHEETS: 1050 21-0252 ALL 6940 14100 BOYLE, R.W. 1968 The geochemistry of silver and its deposits -- with notes on geochemical prospecting for the element. Geological Survey of Canada, Bulletin 160. MAIN SUBJECT: Economic Minerals OTHER SUBJECTS: Bedrock Geology OTHER MAP SHEETS: ALL 105M 21-0253 1050 6414 13756 SERAPHIM, R.H. 1975 Engineering report (Mar./75) prepared for Silver Standard Mining Co. Ltd. Vancouver Stock Exchange. MAIN SUBJECT: Economic Minerals OTHER SUBJECTS: Nil OTHER MAP SHEETS: 116A

```
21-0254 1050 6317 13005
ALLEN, J.F., A. FINDLAY
1972 Macmillan tungsten deposit. Proceedings, 4th North-
     ern Resources Conference, Whitehorse, pp. 97-101.
     MAIN SUBJECT: Economic Minerals
     OTHER SUBJECTS: Nil
     OTHER MAP SHEETS: Nil
21-0255 105M 6317 13009
CATHRO, R.J.
1969 Tungsten in Yukon. Western Miner 42(4):23-40.
     MAIN SUBJECT: Economic Minerals
     OTHER SUBJECTS: Nil
     OTHER MAP SHEETS: 1050 106D 115P
21-0256 106C 6451 13341
NIELSEN, P.P., G.C. GUTRATH
1973 Engineering report (Aug./73) prepared for Cypress
      Resources Ltd. Vancouver Stock Exchange.
     MAIN SUBJECT: Economic Minerals
     OTHER SUBJECTS: Nil
     OTHER MAP SHEETS: Nil
21-0257 106C 6457 13345
BAIRD, J.G.
1968 Engineering report (Aug./68) prepared for Hercules
      Exploration Corp. Ltd. Filed for Assessment Credits,
      Dept. of Indian Affairs and Northern Development,
      Whitehorse.
      MAIN SUBJECT: Economic Minerals
      OTHER SUBJECTS: Nil
      OTHER MAP SHEETS: Nil
21-0258 106C 6457 13318
ARCHER, A.R.
1968 Engineering report (Sept./68) prepared for Bonnet
      Plume River Mines Ltd. Prospectus. British Columbia
      Securities Commission.
      MAIN SUBJECT: Economic Minerals
      OTHER SUBJECTS: Nil
      OTHER MAP SHEETS: Nil
```

_

```
21-0259 106C 6453 13327
ADAMSON, R.S.
1972 Engineering report (Apr./72) prepared for Cypress
      Resources Ltd. British Columbia Securities Commis-
      sion.
      MAIN SUBJECT: Economic Minerals
      OTHER SUBJECTS: Nil
      OTHER MAP SHEETS: Nil
21-0260 106C 6438 13313
MacLEOD, J.W.
1975 Engineering report (Feb./75) prepared for Highhawk
      Mines Ltd. Vancouver Stock Exchange.
      MAIN SUBJECT: Economic Minerals
      OTHER SUBJECTS: Nil
      OTHER MAP SHEETS: Nil
21-0261 106C 6426 13232
BARRIER REEF RESOURCES LTD.
1973 Shareholders report (Nov./73). Barrier Reef Resources
      Ltd., Vancouver, B.C.
      MAIN SUBJECT: Economic Minerals
      OTHER SUBJECTS: Nil
      OTHER MAP SHEETS: Nil
21-0262 106C 6426 13232
BARRIER REEF RESOURCES LTD.
1974 Annual report. Barrier Reef Resources Ltd., Vancouver.
      MAIN SUBJECT: Economic Minerals
      OTHER SUBJECTS: Nil
      OTHER MAP SHEETS: Nil
21-0263 106C 6426 13251
GUTRATH, G.C.
1974 Engineering report (Feb./74) prepared for Cypress
      Resources Ltd. Vancouver Stock Exchange.
      MAIN SUBJECT: Economic Minerals
OTHER SUBJECTS: Nil
      OTHER MAP SHEETS: Nil
21-0264 106C 6435 13231
CHISHOLM, E.O.
1974 Engineering report (June/74) prepared for Canorex
      Development Ltd. Filed for Assessment Credits, Dept.
      of Indian Affairs and Northern Development, Whitehorse.
      MAIN SUBJECT: Economic Minerals
      OTHER SUBJECTS: Nil
      OTHER MAP SHEETS: Nil
```

21-0265 106B 6611 13553 MORIN, J.A. 1975 Mineral exploration in Northern Yukon. Paper presented at the 3rd Annual Geoscience Forum, Whitehorse, 1975. MAIN SUBJECT: Economic Minerals OTHER SUBJECTS: Bedrock Geology OTHER MAP SHEETS: 106C 106E 106L 116A 116B 116C 21-0266 106C 6437 13235 CHISHOLM, E.O. 1975 Engineering report (March/75) prepared for Dune Mines Ltd. Prospectus. British Columbia Securities Commission. MAIN SUBJECT: Economic Minerals OTHER SUBJECTS: Nil OTHER MAP SHEETS: Nil 21-0267 106D 6437 13235 CHISHOLM, E.O. 1969 Engineering report (Mar./68 and Jan./69) prepared for Rackla River Mines Ltd. Prospectus. British Columbia Securities Commission. MAIN SUBJECT: Economic Minerals OTHER SUBJECTS: Nil OTHER MAP SHEETS: Nil 21-0268 106D 6413 13433 JOHNSTON, A.R. 1969 Engineering report (June/69) prepared for Cominco Ltd. Filed for Assessment Credits, Dept. of Indian Affairs and Northern Development, Whitehorse. MAIN SUBJECT: Economic Minerals OTHER SUBJECTS: Nil OTHER MAP SHEETS: Nil 21-0269 106D 6401 13538 HOLCAPEK, F. 1973 Engineering report (Oct./73) prepared for Belmoral Mines Ltd. Vancouver Stock Exchange. MAIN SUBJECT: Economic Minerals OTHER SUBJECTS: Nil OTHER MAP SHEETS: Nil

```
21-0270 106D 6401 13556
CAMPBELL, D.D.
1965 Review report on the geology and ore reserves of the
      Peso Silver Mines Ltd. properties, Yukon Territory.
      Prepared for Peso Silver Mines Ltd., pp. 31-39. (Ad-
      dendum published in 1966).
      MAIN SUBJECT: Economic Minerals
      OTHER SUBJECTS: Bedrock Geology
      OTHER MAP SHEETS: 1151
21-0271 106D 6405 13538
WHITE, L.G.
1964 Engineering report (Jan./64) prepared for Mayo Silver
      Mines Ltd. Prospectus. British Columbia Securities
      Commission.
      MAIN SUBJECT: Economic Minerals
      OTHER SUBJECTS: Nil
      OTHER MAP SHEETS: Nil
21-0272 106D 6426 13514
GUTRATH, G.C.
1975 Engineering report (Jan./75). In Hesca Resources
      Ltd. Prospectus. British Columbia Securities Com-
      mission.
      MAIN SUBJECT: Economic Minerals
      OTHER SUBJECTS: Nil
      OTHER MAP SHEETS: Nil
21-0273 106D 6447 13437
McLEOD, G.H.
1970 Engineering report (Mar./70) prepared for Wind River
      Mines Ltd. Prospectus. British Columbia Securities
      Commission.
      MAIN SUBJECT: Economic Minerals
      OTHER SUBJECTS: Nil.
      OTHER MAP SHEETS: Nil
21-0274 106D 6426 13452
GUTRATH, G.C.
1974 Engineering report (Aug./74) prepared for Thunder
      Creek Mines Ltd. Vancouver Stock Exchange.
      MAIN SUBJECT: Economic Minerals
      OTHER SUBJECTS: Nil
      OTHER MAP SHEETS: Nil
```

21-0275 106D 6459 13402 SERAPHIM, R.H. 1968 Engineering report (Aug./68) prepared for Cyprus Exploration Ltd. Filed for Assessment Credits, Dept. of Indian Affairs and Northern Development, Whitehorse. MAIN SUBJECT: Economic Minerals OTHER SUBJECTS: Nil OTHER MAP SHEETS: Nil 21-0276 106E 6505 13415 SIMPSON, J.G., J.F. PAGELLA 1969 Engineering report (Oct./69) prepared for Bonnet Plume River Mines Ltd. Filed for Assessment Credits, Dept. of Indian Affairs and Northern Development, Whitehorse. MAIN SUBJECT: Economic Minerals OTHER SUBJECTS: Nil OTHER MAP SHEETS: Nil 21-0277 115A 6018 13724 SAWYER, J.B. 1968 Engineering report (Jan./68) prepared for Husky Syndicate. Filed for Assessment Credits, Dept. of Indian Affairs and Northern Development, Whitehorse. MAIN SUBJECT: Economic Minerals OTHER SUBJECTS: Nil OTHER MAP SHEETS: Nil 21-0278 115A 6019 13720 CATHRO, R.J. 1968 Engineering report (Sept./68) prepared for Kel-Glen Mines Ltd. Filed for Assessment Credits, Dept. of Indian Affairs and Northern Development, Whitehorse. MAIN SUBJECT: Economic Minerals OTHER SUBJECTS: Nil OTHER MAP SHEETS: Nil 21-0279 115A 6017 13622 HILKER, R.G. 1971 Engineering report (Mar./71). In Charta Mines Ltd. Prospectus. British Columbia Securities Commission. MAIN SUBJECT: Economic Minerals OTHER SUBJECTS: Nil OTHER MAP SHEETS: Nil

```
21-0280 115A 6029 13734
CROWHURST, J.J.
1972 Engineering report (Mar./72). In Kathex Mining Co.
      Ltd. Prospectus. British Columbia Securities Com-
      mission.
      MAIN SUBJECT: Economic Minerals
      OTHER SUBJECTS: Nil
      OTHER MAP SHEETS: Nil
21-0281 105C 6500 13400
BOSTOCK, H.S.
1937 Mining industry of Yukon, 1936. Geological Survey
      of Canada, Memoir 209.
      MAIN SUBJECT: Economic Minerals
      OTHER SUBJECTS: Nil
      OTHER MAP SHEETS: 105D 105M 106D 115A 115G 115I 115J
                        1150 115P 116B 116C
21-0282 105C 6425 14030
BOSTOCK, H.S.
1936 Mining industry of Yukon, 1935. Geological Survey
      of Canada, Memoir 193.
      MAIN SUBJECT: Economic Minerals
      OTHER SUBJECTS: Nil
      OTHER MAP SHEETS: 105E 105M 115A 115G 115I 115J 115N
                         1150 115P 116B 116C
21-0283 115B 6057 13832
WALKER, A.J.
1956 Engineering report (Jan./56) prepared for Teck Corp.
      Ltd. Filed for Assessment Credits, Dept. of Indian
      Affairs and Northern Development, Whitehorse.
      MAIN SUBJECT: Economic Minerals
      OTHER SUBJECTS: Nil
      OTHER MAP SHEETS: Nil
21-0284 1158 6101 13842
SIMPSON, D.H.
1956 Engineering report (June/56). In Stride Exploration
      and Development Co. Ltd. Prospectus. British Columbia
      Securities Commission.
      MAIN SUBJECT: Economic Minerals
      OTHER SUBJECTS: Nil
      OTHER MAP SHEETS: 115G
```

21-0285 115G 6107 13853 WHITE, L.G. 1953 Engineering report (June/53) prepared for Barymin Co. Ltd. Filed for Assessment Credits, Dept. of Indian Affairs and Northern Development, Whitehorse. MAIN SUBJECT: Economic Minerals OTHER SUBJECTS: Nil OTHER MAP SHEETS: Nil 21-0286 115G 6119 13928 McGINN, G.J. 1967 Engineering report (Aug./67). Filed for Assessment Credits, Dept. of Indian Affairs and Northern Development, Whitehorse. MAIN SUBJECT: Economic Minerals OTHER SUBJECTS: Nil OTHER MAP SHEETS: Nil 21-0287 1156 6130 13939 CLARK, A.R. 1956 Engineering report (Feb./56) prepared for Teck Exploration Co. Ltd. Filed for Assessment Credits, Dept. of Indian Affairs and Northern Development, Whitehorse. MAIN SUBJECT: Economic Minerals OTHER SUBJECTS: Nil OTHER MAP SHEETS: Nil 21-0288 115F 6114 14004 NEWMAN, W.R. 1970 Engineering report (Aug./70) prepared for Newman Exploration Ltd. Filed for Assessment Credits, Dept. of Indian Affairs and Northern Development, Whitehorse. MAIN SUBJECT: Economic Minerals OTHER SUBJECTS: Nil OTHER MAP SHEETS: Nil 21-0289 115F 6201 14038 MURARO, T.W. 1966 Engineering report (July/66) prepared for Cominco Ltd. Filed for Assessment Credits, Dept. of Indian Affairs and Northern Development, Whitehorse. MAIN SUBJECT: Economic Minerals OTHER SUBJECTS: Nil OTHER MAP SHEETS: 115K

21-0290 ALL 6940 14100 JOHNSTON, R.A.A. 1915 A list of Canadian mineral occurrences. Geological Survey of Canada, Memoir 74. MAIN SUBJECT: Economic Minerals OTHER SUBJECTS: Nil OTHER MAP SHEETS: ALL 21-0291 115F 6145 14045 CATHRO, R.J. 1968 Engineering report (Mar./68). In Canyon City Exploration Ltd. Prospectus. British Columbia Securities Commission. MAIN SUBJECT: Economic Minerals OTHER SUBJECTS: Nil OTHER MAP SHEETS: Nil 21-0292 115H 6138 13607 DARNEY, R.J. 1967 Engineering report (June/67) prepared for Atlas Exploration Ltd. Filed for Assessment Credits, Dept. of Indian Affairs and Northern Development, Whitehorse. MAIN SUBJECT: Economic Minerals OTHER SUBJECTS: Nil OTHER MAP SHEETS: Nil 21-0293 115F 6134 14057 MOFFIT, F.H., A. KNOPF 1910 Mineral resources of the Nabesna-White River District, Alaska. U.S. Geological Survey, Bulletin 417, pp. 51-57. (See also U.S.G.S. Bulletin 379, pp. 161-180). MAIN SUBJECT: Economic Minerals OTHER SUBJECTS: Bedrock Geology OTHER MAP SHEETS: Nil 21-0294 115H 6132 13627 PHILP, R. 1967 Engineering report prepared for Aishihik Syndicate. Filed for Assessment Credits, Dept. of Indian Affairs and Northern Development, Whitehorse. MAIN SUBJECT: Economic Minerals OTHER SUBJECTS: Nil OTHER MAP SHEETS: Nil

21-0295 ALL 6940 14100 CAMPBELL, J.D. 1967 Guide to coal deposits, Yukon and Mackenzie Territories: a compilation. Research Council of Alberta, Report No. 66-6. 33 pp. + Map (Scale 1:3,000,000). MAIN SUBJECT: Economic Minerals OTHER SUBJECTS: Nil OTHER MAP SHEETS: ALL 115H 21-0296 115H 6121 13605 TESLIN EXPLORATIONS LTD. 1972 Brief submitted to Yukon Territory Water Board Hearing, by Teslin Explorations Ltd., Whitehorse. MAIN SUBJECT: Economic Minerals OTHER SUBJECTS: Nil OTHER MAP SHEETS: Nil 21-0297 105D 6123 13608 CAIRNES, D.D. 1908 Whitehorse and Tantalus regions. Geological Survey Branch, Summary Report for 1907, pp. 10-15 (Includes Map 1033). MAIN SUBJECT: Economic Minerals OTHER SUBJECTS: Nil OTHER MAP SHEETS: 105E 105L 115I 21-0298 115H 6119 13627 CHISHOLM. E.O. 1970 Engineering report (Aug./70) prepared for Lion Mines Ltd. Filed for Assessment Credits, Dept. of Indian Affairs and Northern Development, Whitehorse. MAIN SUBJECT: Economic Minerals OTHER SUBJECTS: Nil OTHER MAP SHEETS: Nil 21-0299 1151 6206 13712 SAWYER, J.B., R.A. DICKINSON n.d. Porphyry mineralization at Mt. Nansen. Canadian Institute of Mining and Metallurgy, Special Volume No. 15. In press. MAIN SUBJECT: Economic Minerals OTHER SUBJECTS: Bedrock Geology OTHER MAP SHEETS: Nil

21-0300 105D 6403 13923 BROCK, R.W. 1910 Work of the Director - Yukon Territory. Geological Survey Branch, Summary Report for 1909, pp. 14-26. MAIN SUBJECT: Economic Minerals OTHER SUBJECTS: Quaternary Geoscience OTHER MAP SHEETS: 115F 115I 1150 116B 21-0301 1151 6201 13754 HORNSNAIL, R.F. 1975 Maloney Creek ("Pot Group") Cu-Mo Prospect, Yukon Territory. Pages 83-88 In Bradshaw, P.M.D., et al. Section B - the Canadian Cordillera. Pages 15-107 In Bradshaw, P.M.D. (Comp. and Ed.). Conceptual models in exploration geochemistry: the Canadian Cordillera and the Canadian Shield. Journal of Geochemical Exploration 4(1):213 pp. MAIN SUBJECT: Economic Minerals OTHER SUBJECTS: Nil OTHER MAP SHEETS: Nil 21-0302 105B 6430 14030 BOSTOCK, H.S. 1939 Mining industry of Yukon, 1938. Geological Survey of Canada, Memoir 220. MAIN SUBJECT: Economic Minerals OTHER SUBJECTS: Nil OTHER MAP SHEETS: 105D 105E 105M 106D 115A 115I 1150 115P 116B 116C 21-0303 115J 6241 13837 COCKFIELD. W.E. 1928 Silver lead deposits of Rude Creek, Yukon. Geological Survey of Canada, Summary Report for 1927 (Pt.A), pp. 11-13. MAIN SUBJECT: Economic Minerals OTHER SUBJECTS: Bedrock Geology OTHER MAP SHEETS: Nil 21-0304 115N 6304 14055 CATHRO, R.J. 1974 Engineering report (April/74) prepared for Great Bear Mining Ltd. Prospectus. British Columbia Securities Commission. MAIN SUBJECT: Economic Minerals OTHER SUBJECTS: Nil OTHER MAP SHEETS: Nil

21-0305 115J 6244 13849 PHILLIPS, M.P., C.I. GODWIN 1970 Geology and rotary drilling of the Casino Silver Mines property. Western Miner 43(11):43-49. MAIN SUBJECT: Economic Minerals OTHER SUBJECTS: Bedrock Geology OTHER MAP SHEETS: Nil 21-0306 115N 6304 14055 IKONA, C.K., R. DARNEY 1975 Engineering report (Jan./75) prepared for Great Bear Mining Co. Ltd. Vancouver Stock Exchange. MAIN SUBJECT: Economic Minerals OTHER SUBJECTS: Nil OTHER MAP SHEETS: Nil 21-0307 1150 6355 13944 ADNEY, T. 1900 The Klondike Stampede of 1897-1898. New York and London, Harper & Brothers. 470 pp. MAIN SUBJECT: Economic Minerals OTHER SUBJECTS: Nil OTHER MAP SHEETS: 116B 21-0308 1150 6342 13909 ARMSTRONG, W.P. 1969 Engineering report (Feb./69) prepared for Cominco Ltd. Filed for Assessment Credits, Dept. of Indian Affairs and Northern Development, Whitehorse. MAIN SUBJECT: Economic Minerals OTHER SUBJECTS: Nil OTHER MAP SHEETS: Nil 21-0309 1150 6343 13840 ENGINEERING AND MINING JOURNAL 1902 Foreign mining news; Yukon. Engineering and Mining Journal 74(5):166. MAIN SUBJECT: Economic Minerals OTHER SUBJECTS: Nil OTHER MAP SHEETS: Nil 21-0310 1150 6352 13854 CANADA, DEPARTMENT OF THE INTERIOR 1909 The Yukon Territory, its history and resources. 2nd Edition, Revised and Enlarged. Canada, Dept. of the Interior, pp. 116-120. MAIN SUBJECT: Economic Minerals OTHER SUBJECTS: Nil OTHER MAP SHEETS: Nil

```
21-0311 1150 6453 13913
HILCHEY, G.R.
1961 Engineering report (Nov./61) prepared for Klondike
      Lode Gold Mines Ltd. British Columbia Securities
      Commission.
      MAIN SUBJECT: Economic Minerals
      OTHER SUBJECTS: Nil
      OTHER MAP SHEETS: Nil
21-0312 1050 6353 13918
HILCHEY, G.R.
1962 Engineering report (Sept./62) prepared for Klondike
      Lode Gold Mines Ltd. British Columbia Securities
      Commission.
      MAIN SUBJECT: Economic Minerals
      OTHER SUBJECTS: Nil
      OTHER MAP SHEETS: Nil
21-0313 115P 6347 13733
MacLEOD, J.W.
1975 Engineering report (May/75) prepared for Beach Gold
      Mines Ltd. Vancouver Stock Exchange.
      MAIN SUBJECT: Economic Minerals
      OTHER SUBJECTS: Nil
      OTHER MAP SHEETS: Nil
21-0314 106D 6503 13547
LANG, A.H.
1951 Canadian deposits of uranium and thorium. Geological
      Survey of Canada, Paper 51-10.
      MAIN SUBJECT: Economic Minerals
      OTHER SUBJECTS: Bedrock Geology
      OTHER MAP SHEETS: 115P
21-0315 116A 6438 13650
JURY, R.G.
1973 Engineering report (May/73) prepared for Hart River
      Mines Ltd. Vancouver Stock Exchange.
      MAIN SUBJECT: Economic Minerals
      OTHER SUBJECTS: Nil
      OTHER MAP SHEETS: Nil
```

21-0316 116A 6437 13652 PHILP, R.H. 1968 Engineering report (Jun./68) prepared for Reindeer Exploration Ltd. Filed for Assessment Credits, Dept. of Indian Affairs and Northern Development, Whitehorse. MAIN SUBJECT: Economic Minerals OTHER SUBJECTS: Nil OTHER MAP SHEETS: Nil 21-0317 116A 6439 13648 FULCHER, B.C. 1969 Engineering report (July/69) prepared for Montana Mines Ltd. Filed for Assessment Credits, Dept. of Indian Affairs and Northern Development, Whitehorse. MAIN SUBJECT: Economic Minerals OTHER SUBJECTS: Nil OTHER MAP SHEETS: Nil 21-0318 116A 6417 13753 PHILP, R.H. 1973 Engineering report (Jan./73) prepared for Belmoral Mines Ltd. Prospectus. British Columbia Securities Commission. MAIN SUBJECT: Economic Minerals OTHER SUBJECTS: Nil OTHER MAP SHEETS: Nil 21-0319 116A 6417 13753 HOLCAPEK, F. 1975 Engineering report (July/75) prepared for Canalta Resources Ltd. Vancouver Stock Exchange. MAIN SUBJECT: Economic Minerals OTHER SUBJECTS: Nil OTHER MAP SHEETS: Nil 21-0320 116C 6401 14053 MILLAR, J.F.V. 1965 Engineering report (Oct./66) prepared for Northern Exploration Development Corp. Ltd. Filed for Assessment Credits, Dept. of Indian Affairs and Northern Development, Whitehorse. MAIN SUBJECT: Economic Minerals OTHER SUBJECTS: Nil OTHER MAP SHEETS: Nil

21-0321 105B 6403 13537 BOSTOCK, H.S. 1935 The mining industry of Yukon, 1934. Geological Survey of Canada, Memoir 178. MAIN SUBJECT: Economic Minerals OTHER SUBJECTS: Nil OTHER MAP SHEETS: 105C 105E 105M 106D 115A 115I 115J 1150 115P 116B 21-0322 1168 6426 14048 WHITE, G.P. 1966 Engineering report (Oct./66) prepared for Sphere Development Corp. Ltd. Prospectus. British Columbia Securities Commission. MAIN SUBJECT: Economic Minerals OTHER SUBJECTS: Nil OTHER MAP SHEETS: 116C 21-0323 116C 6428 14043 STEVENSON, W.G. 1964 Engineering report (Dec./64) prepared for Asbestos Corp. Filed for Assessment Credits, Dept. of Indian Affairs and Northern Development, Whitehorse. MAIN SUBJECT: Economic Minerals OTHER SUBJECTS: Nil OTHER MAP SHEETS: Nil 21-0324 116C 6427 14039 BUDINSKI, D.R. 1969 Geology of the Clinton orebody. Western Miner 42(9): 30-32. MAIN SUBJECT: Economic Minerals OTHER SUBJECTS: Bedrock Geology OTHER MAP SHEETS: Nil 21-0325 116C 6428 14043 CASSIAR ASBESTOS CORP. LTD. 1974 Cassiar Asbestos Corp. Ltd. - the Clinton Creek Mine. In Mineral industries in Western Canada. Guidebook, 10th Commonwealth Mining and Metallurgy Congress, Sept. 2-28, Section V - Yukon Territory, Article B. 16 pp. MAIN SUBJECT: Economic Minerals OTHER SUBJECTS: Nil OTHER MAP SHEETS: Nil

21-0326 116C 6026 14038 MACKIE, J.A.C. 1968 Engineering report (Nov./68) prepared for Acheron Mines Ltd. Prospectus. British Columbia Securities Commission. MAIN SUBJECT: Economic Minerals OTHER SUBJECTS: Nil OTHER MAP SHEETS: Nil 21-0327 116C 6435 14023 RIORDAN, P.H. 1958 Engineering report (Dec./58) prepared for Asbestos Corp. Filed for Assessment Credits, Dept. of Indian Affairs and Northern Development, Whitehorse. MAIN SUBJECT: Economic Minerals OTHER SUBJECTS: Nil OTHER MAP SHEETS: Nil 21-0328 116C 6435 14023 NEAL, H.E. 1958 Engineering report (Sept./69) prepared for Selwyn Exploration Ltd. Filed for Assessment Credits, Dept. of Indian Affairs and Northern Development, Whitehorse. MAIN SUBJECT: Economic Minerals OTHER SUBJECTS: Nil OTHER MAP SHEETS: Nil 21-0329 116C 6428 14008 CANADA, DEPARTMENT OF THE INTERIOR 1916 The Yukon Territory, its history and resources. 3rd Edition, Revised and Enlarged. Canada, Dept. of the Interior, pp. 160-163. MAIN SUBJECT: Economic Minerals OTHER SUBJECTS: Nil OTHER MAP SHEETS: Nil 21-0330 116C 6419 14012 JANES, R.H. 1964 Engineering report (Nov./64) prepared for Canadian Johns-Manville Corp. Ltd. Filed for Assessment Credits, Dept. of Indian Affairs and Northern Development, Whitehorse. MAIN SUBJECT: Economic Minerals OTHER SUBJECTS: Nil OTHER MAP SHEETS: Nil

```
21-0331 116B 6417 13943
PARKER, A.R.
1966 Engineering report (May/66). In Silver City Mines Ltd.
     Prospectus. British Columbia Securities Commission.
     MAIN SUBJECT: Economic Minerals
     OTHER SUBJECTS: Nil
     OTHER MAP SHEETS: Nil
21-0332 116B 6419 13959
COCKFIELD, W.E.
1928 Silver-lead deposits of Fifteenmile Creek, Yukon.
     Geological Survey of Canada, Summary Report for 1927
      (Part A), pp. 8-10.
     MAIN SUBJECT: Economic Minerals
     OTHER SUBJECTS: Nil
     OTHER MAP SHEETS: 116C
21-0333 116B 6446 13826
THORNBACK, C.R.
1972 The North Patrol, Part 1. Alaska 38(1):11-14, 57,
      58.
     MAIN SUBJECT: Economic Minerals
     OTHER SUBJECTS: Nil
     OTHER MAP SHEETS: Nil
21-0334 1168 6400 13940
ENGINEERING AND MINING JOURNAL
1900 Mining in the Yukon. Engineering and Mining Journal
     69(25):742.
     MAIN SUBJECT: Economic Minerals
     OTHER SUBJECTS: Nil
     OTHER MAP SHEETS: Nil
21-0335 116C 6441 14100
OWEN, E.B.
1968 Damsite investigation, Page 8 In Report of activities,
      Part B: November 1967 to March 1968. Geological Sur-
      vey of Canada, Paper 68-1 (Pt. B).
      MAIN SUBJECT: Economic Minerals
      OTHER SUBJECTS: Bedrock Geology/Hydroelectric
      OTHER MAP SHEETS: Nil
```

```
21-0336 116B 6417 13809
HOLCAPEK, F.
1975 Engineering report (Aug./75) prepared for Acheron
      Mines Ltd. Vancouver Stock Exchange.
      MAIN SUBJECT: Economic Minerals
      OTHER SUBJECTS: Nil
      OTHER MAP SHEETS: Nil
21-0337 1050 6304 13012
WESTERN MINER
     Barite - Canada could supply arctic drills. Western
1974
      Miner 47(11):30-31.
      MAIN SUBJECT: Economic Minerals
      OTHER SUBJECTS: Nil
      OTHER MAP SHEETS: Nil
21-0338 117A 6845 13635
LATOUR, B.A.
1956 The Moose River coal deposit, Northwest Territories.
      Geological Survey of Canada. Unpublished Internal
      Report.
      MAIN SUBJECT: Economic Minerals
      OTHER SUBJECTS: Nil
      OTHER MAP SHEETS: Nil
21-0339 1150 6405 13925
TROOP, G.R.F.
1957 Gold dredging in the Klondike. Pages 273-281 In
      Stovell, J.A. (Chairman), et al. Mining in Canada.
      6th Commonwealth Mining and Metallurgy Congress.
      597 pp.
      MAIN SUBJECT: Economic Minerals
      OTHER SUBJECTS: Nil
      OTHER MAP SHEETS: 116B
21-0340 ALL 6940 14100
VOKES, F.M.
1963 Molybdenum deposits of Canada. Geological Survey of
      Canada, Economic Geology Report No. 20 (Includes Map
      1045A-M3).
      MAIN SUBJECT: Economic Minerals
      OTHER SUBJECTS: Nil
      OTHER MAP SHEETS: ALL
```

21-0341 106F 6515 13303 DAHLSTROM, C.D.A. 1964 Search for oil and gas turns up 20 billion tons ore. Northern Miner 50(27), Sept. 24/64 Magazine Supplement, pp. 82-83. MAIN SUBJECT: Economic Minerals OTHER SUBJECTS: Nil OTHER MAP SHEETS: Nil 21-0342 105H 6116 12836 CROTEAU, F.L. 1970 Engineering report (July/70) prepared for Welland Consolidated Mining Ltd. British Columbia Securities Commission. MAIN SUBJECT: Economic Minerals OTHER SUBJECTS: Nil OTHER MAP SHEETS: Nil 21-0343 ALL 6940 14100 MULLIGAN, R.H. 1975 Geology of Canadian tin occurrences. Geological Survey of Canada, Economic Geology Report No. 28. 155 pp. + Map. MAIN SUBJECT: Economic Minerals OTHER SUBJECTS: Bedrock Geology OTHER MAP SHEETS: ALL 105N 106D 21-0344 115K 6201 14038 PAPEZIK, V.A. 1955 Heazlewoodite from Miles Ridge, Yukon. American Mineralogist 40(4):692-693. MAIN SUBJECT: Economic Minerals OTHER SUBJECTS: Bedrock Geology OTHER MAP SHEETS: Nil 21-0345 1150 6315 13926 CANADA, DEPARTMENT OF THE INTERIOR 1899 Information respecting the Yukon District. Page 38 In Annual Report, 1899, Dept. of the Interior, Part 8. Canada, Dept. of the Interior. MAIN SUBJECT: Economic Minerals OTHER SUBJECTS: Nil OTHER MAP SHEETS: Nil

21-0346 105F 6131 13215 AHO, A.
 Ano, A. 1955 Geologic report on the Kay Group of Claims and Upper White Creek, Ketza River area, Yukon Territory. British Yukon Exploration Co. Filed for Assessment Credits, Dept. of Indian Affairs and Northern Develop- ment, Whitehorse; or, Canada, Dept. of Mines and Tech- nical Surveys. MAIN SUBJECT: Economic Minerals OTHER SUBJECTS: Nil
21-0347 117A 6818 13751 JELETZKY, J.A.
 1960 Uppermost Jurassic and Cretaceous rocks, east flank of the Richardson Mountains between Stony Creek and Lower Donna River, Northwest Territories 106M and 107B (Part of). Geological Survey of Canada, Paper 59-14. MAIN SUBJECT: Economic Minerals OTHER SUBJECTS: Bedrock Geology OTHER MAP SHEETS: Nil
21-0348 ALL 6940 14100
CRAIG, D.B., M.W. MILNER 1973 Study of coal in the Yukon. Canada, Dept. of Indian Affairs and Northern Development, Northern Natural Resources and Environment Branch, Oil and Minerals Division, Mining Section, Ms Report. Unpublished. 27 pp. MAIN SUBJECT: Economic Minerals OTHER SUBJECTS: Nil OTHER MAP SHEETS: ALL
21-0349 ALL 6940 14100 LITTLE, H.W., et al.
 1970 Economic minerals of Western Canada. Pages 490-546 In Douglas, R.J.W. (Ed.). Geology and economic minerals of Canada. Chapter IX. Geological Survey of Canada, Economic Geology Report No. 1. 833 pp. + Maps and Sections. MAIN SUBJECT: Economic Minerals OTHER SUBJECTS: Bedrock Geology OTHER MAP SHEETS: ALL

21-0350 0950 6335 13000 SINCLAIR, W.D. 1975 Mineral exploration in southern Yukon. Paper presented to the 3rd Annual Geoscience Forum, Whitehorse, Dec. 2-3, 1975. 13 pp. MAIN SUBJECT: Economic Minerals OTHER SUBJECTS: Nil OTHER MAP SHEETS: 095D 095E 105A 105B 105C 105D 105E 105F 105G 105H 105I 105J 105K 105L 105M 105N 1050 105P 115A 115B 115C 115F 115G 115H 115I 115J 115K 115N 1150 115P 21-0351 115J 6244 13849 ARCHER, A.R., C.A. MAIN 1971 Casino, Yukon; a geochemical discovery of an unglaciated Arizona-type porphyry. Canadian Institute of Mining and Metallurgy, Special Volume No. 11, pp. 67-77. MAIN SUBJECT: Economic Minerals OTHER SUBJECTS: Bedrock Geology OTHER MAP SHEETS: Nil 21-0352 ALL 6940 14100 ROSE, E.R. 1973 Geology of vanadiferous occurrences of Canada. Geological Survey of Canada, Economic Geology Report No. 29. 130 pp. MAIN SUBJECT: Economic Minerals OTHER SUBJECTS: Bedrock Geology OTHER MAP SHEETS: ALL 105D 105J 117A 21-0353 116C 6426 14044 CHRISTIAN, J.D. 1966 The development of the Clinton Creek asbestos deposit and its effect on the Yukon. Paper presented to the 2nd Northern Resource Conference, Whitehorse, March 1966, pp. 148-155. See also Western Miner 39(4): 216-220(1966). MAIN SUBJECT: Economic Minerals OTHER SUBJECTS: Nil OTHER MAP SHEETS: Nil

21-0354 1151 6208 13616 STOVELL, J.A., et al. (CHAIRMAN) 1957 Underground coal mining. Pages 537-573 In Stovell, J.A., et al. (Chair.). Mining in Canada. 6th Commonwealth Mining and Metallurgy Congress. 597 pp. MAIN SUBJECT: Economic Minerals OTHER SUBJECTS: Nil OTHER MAP SHEETS: Nil 21-0355 ALL 6940 14100 SUTHERLAND BROWN, A., et al. 1971 Metallogeny of the Canadian Cordillera. Canadian Institute of Mining and Metallurgy Bulletin 64(709): 37-61. See also Canadian Institute of Mining and Metallurgy Transactions 74:121-145. MAIN SUBJECT: Economic Minerals OTHER SUBJECTS: Nil OTHER MAP SHEETS: ALL 21-0356 106C 6455 13318 SMITH, F.M. 1968 Engineering report (Aug./68). Prepared for Bonnet Plume River Mines Ltd. Filed for Assessment Credits, Dept. of Indian Affairs and Northern Development, Whitehorse. MAIN SUBJECT: Economic Minerals OTHER SUBJECTS: Nil OTHER MAP SHEETS: Nil 21-0357 105M 6415 13400 GLEESON, C.F. 1966 Silver content of stream and spring sediments, Keno Hill area, Yukon Territory. Geological Survey of Canada, Preliminary Map 46-1965. MAIN SUBJECT: Economic Minerals OTHER SUBJECTS: Bedrock Geology/Quaternary Geoscience OTHER MAP SHEETS: 106D 115P 21-0358 105M 6415 13400 GLEESON, C.F. 1966 Zinc content of stream and spring sediments, Keno Hill area, Yukon Territory. Geological Survey of Canada, Preliminary Map 47-1965. MAIN SUBJECT: Economic Minerals OTHER SUBJECTS: Bedrock Geology/Quaternary Geoscience OTHER MAP SHEETS: 106D 115P

```
21-0359 105M 6415 13400
GLEESON, C.F.
1966 Arsenic content of stream and spring sediments, Keno
     Hill area, Yukon Territory. Geological Survey of
     Canada, Preliminary Map 48-1965.
     MAIN SUBJECT: Economic Minerals
     OTHER SUBJECTS: Bedrock Geology/Quaternary Geoscience
     OTHER MAP SHEETS: 106D 115P
21-0360 105M 6415 13400
GLEESON, C.F.
1967
     Antimony content of stream and spring sediments, Keno
     Hill area, Yukon Territory. Geological Survey of Can-
      ada, Preliminary Map 49-1965.
     MAIN SUBJECT: Economic Minerals
     OTHER SUBJECTS: Bedrock Geology/Quaternary Geoscience
     OTHER MAP SHEETS: 106D 115P
21-0361 105M 6415 13400
GLEESON, C.F.
1967 Molybdenum content of stream and spring sediments, Keno
      Hill area, Yukon Territory. Geological Survey of Can-
      ada, Preliminary Map 51-1965.
     MAIN SUBJECT: Economic Minerals
      OTHER SUBJECTS: Bedrock Geology/Quaternary Geoscience
      OTHER MAP SHEETS: 106D 115P
21-0362 105M 6415 13400
GLEESON, C.F.
1968 Copper content of stream and spring sediments, Keno
      Hill area, Yukon Territory. Geological Survey of
      Canada, Preliminary Map 50-1965.
     MAIN SUBJECT: Economic Minerals
     OTHER SUBJECTS: Bedrock Geology/Quaternary Geoscience
     OTHER MAP SHEETS: 106D 115P
21-0363 105M 6415 13400
GLEESON, C.F.
1968 Tungsten and tin content of stream and spring sediments,
      Keno Hill area, Yukon Territory. Geological Survey of
      Canada, Preliminary Map 52-1965.
     MAIN SUBJECT: Economic Minerals
      OTHER SUBJECTS: Bedrock Geology/Quaternary Geoscience
      OTHER MAP SHEETS: 106D 115P
```

21-0364 105M 6415 13400 GLEESON, C.F. 1968 Nickel content of stream and spring sediments, Keno Hill area, Yukon Territory. Geological Survey of Canada, Preliminary Map 53-1965. MAIN SUBJECT: Economic Minerals OTHER SUBJECTS: Bedrock Geology/Quaternary Geoscience OTHER MAP SHEETS: 106D 115P 21-0365 105M 6415 13400 GLEESON, C.F. 1968 Boron content of stream and spring sediments, Keno Hill area, Yukon Territory. Geological Survey of Canada, Preliminary Map 56-1965. MAIN SUBJECT: Economic Minerals OTHER SUBJECTS: Bedrock Geology/Quaternary Geoscience OTHER MAP SHEETS: 106D 115P 21-0366 105M 6415 13400 GLEESON, C.F. 1968 Cobalt content of stream and spring sediments, Keno Hill area, Yukon Territory. Geological Survey of Canada, Preliminary Map 56-1965. MAIN SUBJECT: Economic Minerals OTHER SUBJECTS: Bedrock Geology/Quaternary Geoscience OTHER MAP SHEETS: 106D 115P 21-0367 105M 6415 13400 GLEESON, C.F. 1966 Lead content of stream and spring sediments, Keno Hill area, Yukon Territory. Geological Survey of Canada, Preliminary Map 45-1965. MAIN SUBJECT: Economic Minerals OTHER SUBJECTS: Bedrock Geology/Quaternary Geoscience OTHER MAP SHEETS: 106D 115P 21-0368 ALL 6940 14100 AHO, A.E. 1966 Exploration methods in Yukon with special reference to Anvil District. Canadian Mining Journal 87(7): 50-58. Also Pages 52-76 In Yukon's resources, today and tomorrow. Proceedings of the Second Yukon Northern Resource Conference, Whitehorse, March 1966. MAIN SUBJECT: Economic Minerals OTHER SUBJECTS: Bedrock Geology/Quaternary Geoscience OTHER MAP SHEETS: ALL 105K

21-0369 105K 6515 13303 AHO, A.E. 1966 Exploration in Yukon with special reference to the Anvil-Vangorda District. Western Miner 39(4):127-148. MAIN SUBJECT: Economic Minerals OTHER SUBJECTS: Bedrock Geology/Quaternary Geoscience/ Transportation OTHER MAP SHEETS: 105M 106F 115I 1150 116B 21-0370 105M 6415 13515 CANADIAN INSTITUTE OF MINING AND METALLURGY 1961 Current operations at United Keno Hill Mines. United Keno Hill Mines Ltd. Bull. Can. Inst. Mining and Metallurgy 54:722-739. MAIN SUBJECT: Economic Minerals OTHER SUBJECTS: Nil OTHER MAP SHEETS: Nil 21-0371 106F 6515 13303 OILWEEK Yukon iron ore deposit claims world title. Oilweek 1962 13(23):18-20.MAIN SUBJECT: Economic Minerals OTHER SUBJECTS: Nil OTHER MAP SHEETS: Nil 21-0372 105D 6043 13507 BREWER, W.M. 1905 Bornite ores of British Columbia and Yukon. Canadian Institute of Mining and Metallurgy Transactions 8: 172-182. MAIN SUBJECT: Economic Minerals OTHER SUBJECTS: Bedrock Geology OTHER MAP SHEETS: Nil 21-0373 106D 6403 13547 CAIRNES, D.D. 1912 Quartz mining in the Klondike District. Geological Survey of Canada, Summary Report for 1911, pp. 33-40. MAIN SUBJECT: Economic Minerals OTHER SUBJECTS: Nil OTHER MAP SHEETS: 1150 116B

,

21-0374 116B 6433 14028 CAIRNES, D.D. 1915 Yukon. Pages 47-152 In Dowling, D.B. Coalfields and coal resources of Canada. Geological Survey of Canada, Memoir 59. MAIN SUBJECT: Economic Minerals OTHER SUBJECTS: Bedrock Geology OTHER MAP SHEETS: 116C 21-0375 105D 6010 13440 CAIRNES, D.D. 1917 Lode mining in the Windy Arm portion, Conrad Mining District, Southern Yukon. Geological Survey of Canada, Summary Report for 1916, pp. 34-44. MAIN SUBJECT: Economic Minerals OTHER SUBJECTS: Nil OTHER MAP SHEETS: Nil 21-0376 115F 6157 14032 CAMPBELL, F.A. 1960 Nickel deposits in the Quill Creek and White River areas, Yukon. Canadian Institute of Mining and Metallurgy Bulletin 53:953-959. MAIN SUBJECT: Economic Minerals OTHER SUBJECTS: Nil OTHER MAP SHEETS: 115G 21-0377 105K 6222 13323 CHISHOLM, E.O. 1959 Geochemical exploration of a Yukon Pb-Zn deposit. Western Miner 32(11):36-47. MAIN SUBJECT: Economic Minerals OTHER SUBJECTS: Nil OTHER MAP SHEETS: Nil 21-0378 105M 6408 13505 COCKFIELD, W.E. 1919 Mayo area, Yukon. Geological Survey of Canada, Summary Report for 1918 (Pt. B), pp. 1-15. MAIN SUBJECT: Economic Minerals OTHER SUBJECTS: Bedrock Geology/Quaternary Geoscience OTHER MAP SHEETS: 106D 115P

21-0379 105M 6408 13505 COCKFIELD, W.E. 1921 The silver-lead ores of Mayo District, Yukon. Canadian Mining Journal 42(3):44-45. MAIN SUBJECT: Economic Minerals OTHER SUBJECTS: Nil OTHER MAP SHEETS: 106D 21-0380 105M 6408 13505 COCKFIELD, W.E. 1921 Mayo area, Yukon. Geological Survey of Canada, Summary Report for 1919 (Pt. B), pp. 3-7. MAIN SUBJECT: Economic Minerals OTHER SUBJECTS: Bedrock Geology OTHER MAP SHEETS: 106D 21-0381 105M 6355 13515 COCKFIELD, W.E. 1924 Geology and ore deposits of Keno Hill, Mayo District, Yukon. Geological Survey of Canada, Summary Report for 1923 (Pt. A), pp. 1-21. MAIN SUBJECT: Economic Minerals OTHER SUBJECTS: Bedrock Geology OTHER MAP SHEETS: Nil 21-0382 1151 6355 13920 COOKE, H.C. 1946 Canadian lode gold areas (Summary account). Geological Survey of Canada, Economic Geology Series No. 15. MAIN SUBJECT: Economic Minerals OTHER SUBJECTS: Nil OTHER MAP SHEETS: 1150 21-0383 105E 6421 14050 COOKE, H.C., W.A. JOHNSTON 1932 Gold occurrences of Canada - summary account. Geological Survey of Canada, Economic Geology Series No. 10. MAIN SUBJECT: Economic Minerals OTHER SUBJECTS: Quaternary Geoscience OTHER MAP SHEETS: 105M 106D 115B 115G 115N 1150 115P 116B

21-0384 105F 6310 13008 DAWSON, K.R. 1975 Barite, fluorite and celestite deposits and occurrences in Canada. Pages 257-259 In Report of activities, Part A: April to October, 1974. Geological Survey of Canada, Paper 75-1 (Pt. A). MAIN SUBJECT: Economic Minerals OTHER SUBJECTS: Nil OTHER MAP SHEETS: 1050 21-0385 115F 6257 14032 ECKSTRAND, O.R. 1972 Geology of Canadian nickel deposits. Pages 81-82 In Report of activities, Part A: April to October, 1971. Geological Survey of Canada, Paper 72-1 (Pt. A). MAIN SUBJECT: Economic Minerals OTHER SUBJECTS: Nil OTHER MAP SHEETS: 115G 21-0386 105A 6940 14100 GAFFIN, J. 1975 The Yukon - Canada's exploration hotspot. Canadian Mining Journal 96(5):40-44. MAIN SUBJECT: Economic Minerals OTHER SUBJECTS: Nil OTHER MAP SHEETS: 105B 105D 105F 105G 105K 105L 105M 106B 106C 115I 1150 115P 116A 116B 1160 21-0387 1150 6405 13925 GILLESPIE, A.A. 1954 Klondike placer mining problems. Western Miner and Oil Review 27(9):44-45. MAIN SUBJECT: Economic Minerals OTHER SUBJECTS: Transportation OTHER MAP SHEETS: 115P 116B 21-0388 115N 6313 14058 GREIG, J.A. 1976 Claymore gold placers, Ladue River area, Yukon-Alaska. Page 21 In Geomorphology of the Canadian Cordillera and its bearing on mineral deposits. Geological Association of Canada, Programs and Abstracts, Cordilleran Section. MAIN SUBJECT: Economic Minerals OTHER SUBJECTS: Quaternary Geoscience OTHER MAP SHEETS: Nil

```
21-0389 116C 6436 14025
GROSS, G.A.
1969 Geology of iron deposits in Canada; northern Ontario,
      Yukon, Queen Charlotte Islands (41, 116C, 103F). Pages
      111-112 In Report of activities, Part A: April to
      October, 1968. Geological Survey of Canada, Paper
      69-1 (Pt. A).
      MAIN SUBJECT: Economic Minerals
      OTHER SUBJECTS: Nil
      OTHER MAP SHEETS: Nil
21-0390 105M 6355 13515
HICKS, H.B.
1949 The United Keno Hill Mines. Western Miner 22(11):
      46-56.
      MAIN SUBJECT: Economic Minerals
      OTHER SUBJECTS: Nil
      OTHER MAP SHEETS: Nil
21-0391 105M 6355 13515
HICKS, H.B.
1952 Exploration, development and production practices at
      United Keno Hill Mines, Ltd. Canadian Mining and
      Metallurgy Bulletin 45(486):587-597.
      MAIN SUBJECT: Economic Minerals
      OTHER SUBJECTS: Nil
      OTHER MAP SHEETS: Nil
21-0392 105D 6011 13513
HYLANDS, J.J.
1966 Petrology and mineralogy of the Yukon antimony stibnite
      deposit, Yukon Territory. B.A.Sc. thesis, Dept. of
      Geology, University of British Columbia, Vancouver.
      MAIN SUBJECT: Economic Minerals
      OTHER SUBJECTS: Bedrock Geology/Quaternary Geoscience
      OTHER MAP SHEETS: Nil
21-0393 105M 6408 13505
JOHNSTON. G.F.
1920 The Mayo silver area, Yukon Territory. Canadian Min-
      ing Journal 41-990-991.
      MAIN SUBJECT: Economic Minerals
      OTHER SUBJECTS: Nil
      OTHER MAP SHEETS: 106D
```

21-0394 105D 6043 13503 KINDLE, E.D. 1963 Copper deposits of Yukon and northern British Columbia. Page 17 In Summary of research: Field, 1962. Geological Survey of Canada, Paper 63-1. MAIN SUBJECT: Economic Minerals OTHER SUBJECTS: Nil OTHER MAP SHEETS: 115A 21-0395 105D 6043 13510 KINDLE, E.D. 1965 Studies of copper deposits, Yukon Territory and northern British Columbia. Page 37 In Report of activities: Field, 1964. Geological Survey of Canada, Paper 65-1. MAIN SUBJECT: Economic Minerals OTHER SUBJECTS: Nil OTHER MAP SHEETS: Nil 21-0396 115A 6156 14027 KIRKHAM, R.V. 1971 Geology of copper and molybdenum deposits. Page 85 In Report of activities, Part A: April to October, 1970. Geological Survey of Canada, Paper 71-1 (Pt. A). MAIN SUBJECT: Economic Minerals OTHER SUBJECTS: Nil OTHER MAP SHEETS: 115G 21-0397 ALL 6940 14100 LANG, A.H., et al. 1962 Canadian deposits of uranium and thorium. 2nd Edition. Geological Survey of Canada, Economic Geology Series No. 16 (Includes Map 1045A-M1). MAIN SUBJECT: Economic Minerals OTHER SUBJECTS: Nil OTHER MAP SHEETS: ALL 105C 21-0398 105H 6107 12957 LEAMING, S.F. 1975 Miscellaneous investigations. Pages 589-592 In Report of activities, Part A: April to October, 1974. Geological Survey of Canada, Paper 75-1 (Pt. A). MAIN SUBJECT: Economic Minerals OTHER SUBJECTS: Bedrock Geology OTHER MAP SHEETS: 115A

21-0399 105D 6043 13503 MORINAGE, S., K. UCHIDA 1968 Geology and ore deposits of the Whitehorse ore zone, Yukon Territory, Canada. Mining Geology 18(2-3), nos. 88-89:115-133. MAIN SUBJECT: Economic Minerals OTHER SUBJECTS: Bedrock Geology OTHER MAP SHEETS: Nil 21-0400 105B 6023 13120 MULLIGAN, R. 1960 Beryllium occurrences in Canada. Geological Survey of Canada, Paper 60-21. MAIN SUBJECT: Economic Minerals OTHER SUBJECTS: Nil OTHER MAP SHEETS: Nil 21-0401 095E 6124 12720 MULLIGAN, R. 1964 Studies of tin and beryllium occurrences in Canada. Page 81 In Summary of activities: Field, 1963. Geological Survey of Canada, Paper 64-1. MAIN SUBJECT: Economic Minerals OTHER SUBJECTS: Nil OTHER MAP SHEETS: Nil 21-0402 106D 6403 13547 MULLIGAN, R. 1965 Geology of tin and beryllium occurrences in Canada. Pages 151-152 In Report of activities: Field, 1964. Geological Survey of Canada, Paper 65-1. MAIN SUBJECT: Economic Minerals OTHER SUBJECTS: Nil OTHER MAP SHEETS: 115G 1150 115P 21-0403 ALL 6940 14100 MULLIGAN, R. 1968 Geology of Canadian beryllium deposits. Geological Survey of Canada, Economic Geology Report No. 23 (Includes Map 1218A). MAIN SUBJECT: Economic Minerals OTHER SUBJECTS: Bedrock Geology OTHER MAP SHEETS: ALL 105B

```
21-0404 105F 6110 13225
MULLIGAN. R.
1969 Geology of Canadian lithophile metals. Page 116 In
      Report of activities, Part A: April to October, 1968.
      Geological Survey of Canada, Paper 69-1 (Pt. A).
     MAIN SUBJECT: Economic Minerals
      OTHER SUBJECTS: Nil
      OTHER MAP SHEETS: Nil
21-0405 105F 6355 13518
PATTERSON, J.W.
1963 Silver. Canadian Mining Journal 84(2):104-106.
      MAIN SUBJECT: Economic Minerals
      OTHER SUBJECTS: Nil
      OTHER MAP SHEETS: 105G 105M 106D
21-0406 116B 6402 13910
RODNEY, W.
1976 Pioneer dredging in the Klondike. Alaska Journal 6(1):
      50-54.
      MAIN SUBJECT: Economic Minerals
      OTHER SUBJECTS: Nil
      OTHER MAP SHEETS: Nil
21-0407 ALL 6940 14100
ROSE, E.R.
1973 Geology of vanadium and vanadiferous occurrences of
      Canada. Geological Survey of Canada, Economic Geology
      Report No. 27 (Includes Map 1321A).
      MAIN SUBJECT: Economic Minerals
      OTHER SUBJECTS: Nil
      OTHER MAP SHEETS: ALL 105A 105J 117A
21-0408 1151 6204 13710
SAAGĘR, R., F. BIANCONI
1971 The Mount Nansen gold-silver deposit, Yukon Territory,
      Canada. Mineralium Deposita 6:209-224.
      MAIN SUBJECT: Economic Minerals
      OTHER SUBJECTS: Nil
      OTHER MAP SHEETS: Nil
```

21-0409 117C 6919 13934 SANDY, R.W. 1948 Placer gold on the Firth River, routes to the area. Western Miner 21(6):85-86. MAIN SUBJECT: Economic Minerals OTHER SUBJECTS: Bedrock Geology/Transportation/ Fisheries Resources/Ungulates/Furbearers and Large Carnivores/Birds OTHER MAP SHEETS: 117D 21-0410 1050 6310 13008 SANGSTER, D.F. 1971 Geology of lead and zinc deposits in Canada. Page 91 In Report of activities, Part A: April to October, 1970. Geological Survey of Canada, Paper 71-1 (Pt. A). MAIN SUBJECT: Economic Minerals OTHER SUBJECTS: Bedrock Geology OTHER MAP SHEETS: Nil 21-0411 1050 6310 13008 SANGSTER, D.F. 1971 Geology of lead and zinc deposits in Canada. Pages 12-15 In Report of activities, Part B: November 1970 to _March 1971. Geological Survey of Canada, Paper 71-1 (Pt. B). MAIN SUBJECT: Economic Minerals OTHER SUBJECTS: Bedrock Geology OTHER MAP SHEETS: Nil 21-0412 1050 6310 13008 McGREGOR, D.C. 1970 Paleontology report F1-11-1970-DCM. Geological Survey of Canada, Internal Report, Ottawa. MAIN SUBJECT: Economic Minerals OTHER SUBJECTS: Bedrock Geology OTHER MAP SHEETS: 1150 21-0413 1150 6351 13850 SCHMIDT, H.H. 1964 Standard sprinkler system strips frozen overburden. Engineering and Mining Journal 165(7):80-81. MAIN SUBJECT: Economic Minerals OTHER SUBJECTS: Quaternary Geoscience OTHER MAP SHEETS: Nil

21-0414 106D 6403 13548 THOMPSON, R.M. 1945 An occurrence of cassiterite at Dublin Gulch, Yukon Territory. Economic Geology 40:142-147. MAIN SUBJECT: Economic Minerals OTHER SUBJECTS: Nil OTHER MAP SHEETS: Nil 21-0415 105D 6355 13518 THORPE, R.I. 1971 Geological study of silver deposits in Canada. Pages 94-96 In Report of activities, Part A: April to October 1970. Geological Survey of Canada, Paper 71-1 (Pt. A). MAIN SUBJECT: Economic Minerals OTHER SUBJECTS: Bedrock Geology OTHER MAP SHEETS: 105M 115I 21-0416 VOID 21-0417 105M 6403 13547 WARREN, H.V., R.M. THOMPSON 1944 Tin in western Canada. Western Miner 17(8):40. MAIN SUBJECT: Economic Minerals OTHER SUBJECTS: Nil OTHER MAP SHEETS: 106D 21-0418 105M 6455 13515 WERNECKE, L. n.d. Annual reports of Manager on Operations of the Treadwell Yukon Company Ltd. Internal files, United Keno Hill Mines, Elsa, Yukon Territory. (In Geol. Surv. Can., Paper 57-1). MAIN SUBJECT: Economic Minerals OTHER SUBJECTS: Nil OTHER MAP SHEETS: Nil

21-0419 ALL 6940 14100 MULLIGAN, R. 1966 Geology of Canadian tin occurrences. Geological Survey of Canada, Paper 64-54 (Includes Map 32-1964). MAIN SUBJECT: Economic Minerals OTHER SUBJECTS: Bedrock Geology OTHER MAP SHEETS: ALL 105B 21-0420 105N 6400 13200 MULLIGAN, R. 1970 Geology of Canadian lithophile metals. Page 102 In Report of activities, Part A: April to October, 1969. Geological Survey of Canada, Paper 70-1 (Pt. A). MAIN SUBJECT: Economic Minerals OTHER SUBJECTS: Nil OTHER MAP SHEETS: 1050 115P 21-0421 105D 6408 13505 HURST, M.E. Arsenic-bearing deposits in Canada. Geological Survey 1927 of Canada, Economic Geology Series No. 4. MAIN SUBJECT: Economic Minerals OTHER SUBJECTS: Nil OTHER MAP SHEETS: 105M 106D 115P 21-0422 105D 6500 13800 COCKFIELD, W.E. 1931 The mining industry in Yukon and parts of Northern British Columbia in 1930. Geological Survey of Canada, Summary Report for 1930 (Pt. A), pp. 1-16. MAIN SUBJECT: Economic Minerals OTHER SUBJECTS: Nil OTHER MAP SHEETS: 105E 105F 105M 1150 116B 116C 21-0423 105D 6500 13400 COCKFIELD, W.E. 1930 The mining industry of Yukon, 1929. Geological Survey of Canada, Summary Report for 1929 (Part A), pp. 1-15. MAIN SUBJECT: Economic Minerals OTHER SUBJECTS: Nil OTHER MAP SHEETS: 105M 106D 115N 1150 116B 116C

21-0424 105C 6500 13400 BOSTOCK, H.S. 1933 The mining industry of Yukon, 1932. Geological Survey of Canada, Summary Report for 1932 (Part A-II), pp. 1-14. MAIN SUBJECT: Economic Minerals OTHER SUBJECTS: Bedrock Geology/Quaternary Geoscience OTHER MAP SHEETS: 105F 105M 106D 115B 115I 1150 115P 21-0425 ALL 6940 14100 YATES, A.B. 1972 Mineral production soars in Yukon but declines in Northwest Territories. Western Miner 45(4):94+. MAIN SUBJECT: Economic Minerals OTHER SUBJECTS: Nil OTHER MAP SHEETS: ALL 21-0426 105F 6300 13000 AHO, A.E. 1966 Mineral exploration and possible regional structural control of mineralization in the Ross River area of the Yukon. Canadian Institute of Mining and Metallurgy, Annual Western Meeting, Calgary, October 1966. MAIN SUBJECT: Economic Minerals OTHER SUBJECTS: Nil OTHER MAP SHEETS: 105G 105J 105K 21-0427 1150 6404 13925 HESTER, B.W. 1971 Geology and evaluation of placer gold deposits in the Klondike area, Yukon Territory. Institution of Mining and Metallurgy, Transactions, Section B, Applied Earth Science, pp. B60-B67. MAIN SUBJECT: Economic Minerals OTHER SUBJECTS: Bedrock Geology/Quaternary Geoscience OTHER MAP SHEETS: 116B 21-0428 1151 6210 13705 COOPE, J.A. 1966 Geochemical prospecting in the Dawson Range. Mining Congress Journal 52(5):62-69. MAIN SUBJECT: Economic Minerals OTHER SUBJECTS: Bedrock Geology/Quaternary Geoscience OTHER MAP SHEETS: Nil

21-0429 105D 6428 14008 CANADA, DEPARTMENT OF THE INTERIOR 1907 The Yukon Territory - its history and resources. Canada, Dept. of the Interior, pp. 50-51, 64-65. MAIN SUBJECT: Economic Minerals OTHER SUBJECTS: Nil OTHER MAP SHEETS: 116B 116C 21-0430 ALL 6940 14100 AHO, A.E. 1963 Silver in the Yukon. Canadian Mining and Metallurgical Bulletin 56(611):232-239. MAIN SUBJECT: Economic Minerals OTHER SUBJECTS: Nil OTHER MAP SHEETS: ALL 21-0431 ALL 6940 14100 AHO, A.E. 1972 Mineral resources outlook. Proceedings of the 4th Northern Resources Conference, Whitehorse, pp. 2-17. MAIN SUBJECT: Economic Minerals OTHER SUBJECTS: Nil OTHER MAP SHEETS: ALL 21-0432 095C 6600 13300 BARRY, G.S., A.J. FREYMAN 1970 Mineral endowment of the Canadian northwest - a subjective probability assessment. Canada, Dept. of Energy, Mines and Resources, Mineral Resources Branch, Mineral Information Bulletin MR 105, pp. 59-95. MAIN SUBJECT: Economic Minerals OTHER SUBJECTS: Nil OTHER MAP SHEETS: 095D 095E 105A 105B 105C 105D 105E 105F 105G 105H 105I 105J 105K 105L 105M 105N 1050 105P 106B 106C 106D 106E 106F 115A 115B 115C 115F 115G 115H 115I 115J 115K 115N 1150 115P 116A 116B 116C 116F 116G 116H 21-0433 ALL 6940 14100 BRADSHAW, P.M. 1976 The effects of Pleistocene geology and physiography on exploration geochemistry in the northern Cordillera. Page 12 In Geomorphology of the Canadian Cordillera and its bearing on mineral deposits. Geological Association of Canada, Cordilleran Section, Programs and Abstracts. MAIN SUBJECT: Economic Minerals OTHER SUBJECTS: Quaternary Geoscience OTHER MAP SHEETS: ALL

21-0434 ALL 6940 14100 BRITISH COLUMBIA HYDRO & POWER AUTHORITY 1966 The mining industry of B.C. and the Yukon. 2nd Edition. B.C. Hydro & Power Authority, Industrial Development Department. MAIN SUBJECT: Economic Minerals OTHER SUBJECTS: Nil OTHER MAP SHEETS: ALL 21-0435 ALL 6940 14100 B.C. AND YUKON CHAMBER OF MINES 1962 List of mines, oils and quarries, British Columbia, Yukon, Northwest Territories, Alberta, Saskatchewan. B.C. and Yukon Chamber of Mines, Vancouver, B.C. 8 pp. MAIN SUBJECT: Economic Minerals OTHER SUBJECTS: Industrial Surficial Deposits/ Oil and Gas OTHER MAP SHEETS: ALL 21-0436 ALL 6940 14100 B.C. AND YUKON CHAMBER OF MINES Mining exploration review, British Columbia-Yukon. n.d. Annual Review (1970-71 published Jan. 1971; 1972-73 published Jan. 1973). Superceded by Mining Exploration & Development Review, British Columbia-Yukon (1973-74 on). MAIN SUBJECT: Economic Minerals OTHER SUBJECTS: Nil OTHER MAP SHEETS: ALL 21-0437 ALL 6940 14100 B.C. AND YUKON CHAMBER OF MINES 1971 Location map of mining properties in B.C. and the Yukon Territory. Vancouver, B.C. MAIN SUBJECT: Economic Minerals OTHER SUBJECTS: Nil OTHER MAP SHEETS: ALL 21-0438 ALL 6940 14100 B.C. AND YUKON CHAMBER OF MINES Mining development review. Annual. Vancouver, n.d. B.C. 1970 - . MAIN SUBJECT: Economic Minerals OTHER SUBJECTS: Nil

OTHER MAP SHEETS: ALL

21-0439 ALL 6940 14100 PRICE WATERHOUSE AND COMPANY 1972 The Yukon mining industry in 1971. Vancouver, B.C. MAIN SUBJECT: Economic Minerals OTHER SUBJECTS: Nil OTHER MAP SHEETS: ALL 21-0440 ALL 6940 14100 BROCK, J.S. 1975 Mining: Yukon's first industry - review of current exploration activity. Western Miner 48(2):63-66. MAIN SUBJECT: Economic Minerals OTHER SUBJECTS: Nil OTHER MAP SHEETS: ALL 21-0441 ALL 6940 14100 BROWN, C.J. 1963 Yukon "mines in the making". Western Miner and Oil Review 36(10):32-36. MAIN SUBJECT: Economic Minerals OTHER SUBJECTS: Nil OTHER MAP SHEETS: ALL 21-0442 ALL 6940 14100 BUCK, W.K. 1964 Mineral resources of the Canadian northland. Internal Report. Canada, Dept. of Mines and Technical Surveys. MAIN SUBJECT: Economic Minerals OTHER SUBJECTS: Nil OTHER MAP SHEETS: ALL 21-0443 ALL 6940 14100 CAIRNES, D.D. 1912 The Yukon coal fields. Canadian Mining Institute, Transactions 15:364-395. MAIN SUBJECT: Economic Minerals OTHER SUBJECTS: Nil OTHER MAP SHEETS: ALL

21-0444 105D 6405 13935 CAIRNES, D.D., et al. 1913 Excursions in northern British Columbia and Yukon Territory along the North Pacific coast. Excursion C8 - Yukon and Malaspina. Geological Survey of Canada, Guidebook 10, pp. 87-120. MAIN SUBJECT: Economic Minerals OTHER SUBJECTS: Bedrock Geology/Quaternary Geoscience OTHER MAP SHEETS: 105E 115I 115J 1150 116B 21-0445 ALL 6940 14100 CANADA, DEPARTMENT OF INDIAN AFFAIRS AND NORTHERN DEVELOPMENT 1967 Mining in the North and mining activity in the Yukon and Northwest Territories. Queen's Printer, Ottawa. 32 pp. MAIN SUBJECT: Economic Minerals OTHER SUBJECTS: Nil OTHER MAP SHEETS: ALL 21-0446 ALL 6940 14100 CANADA, HOUSE OF COMMONS 1970 An act respecting minerals in the Yukon Territory (Yukon Minerals Act). Bill C-187. First Reading, Nov. 9, 1970. Queen's Printer, Ottawa. 56 pp. MAIN SUBJECT: Economic Minerals OTHER SUBJECTS: Nil OTHER MAP SHEETS: ALL 21-0447 ALL 6940 14100 CARR, D. WM. & ASSOCIATES LTD. 1968 The Yukon economy: its potential for growth and continuity. Volume V - Reference study on minerals. Prepared for Dept. of Indian Affairs and Northern Development, and the Government of the Yukon Territory. MAIN SUBJECT: Economic Minerals OTHER SUBJECTS: Settlement Patterns OTHER MAP SHEETS: ALL 21-0448 ALL 6940 14100 CARROLL, J.W.F. (CHAIRMAN), et al. 1947 Report of the Roval Commission on Coal - 1946. Minister of Reconstruction and Supply. King's Printer, Ottawa. 663 pp. MAIN SUBJECT: Economic Minerals OTHER SUBJECTS: Nil OTHER MAP SHEETS: ALL

21-0449 ALL 6940 14100 CHAMBERLAIN, J.A., A.G. JOHNSTON 1970 Nickel in Canada. Geological Survey of Canada, Map 1258A. MAIN SUBJECT: Economic Minerals OTHER SUBJECTS: Bedrock Geology OTHER MAP SHEETS: ALL 21-0450 ALL 6940 14100 CRAIG, D.B. 1975 Yukon mining and exploration 1975. Western Miner 48(10):16-18.MAIN SUBJECT: Economic Minerals OTHER SUBJECTS: Nil OTHER MAP SHEETS: ALL 21-0451 ALL 6940 14100 CRAIG, D.B. 1975 Current trends in Yukon mineral exploration. Paper prepared for Prospectors and Developers Association Convention, March 12, Toronto, Ont. 7 pp. MAIN SUBJECT: Economic Minerals OTHER SUBJECTS: Bedrock Geology OTHER MAP SHEETS: ALL 21-0452 ALL 6940 14100 CRAIG, D.B., J.A. KELLY 1970 A critical review of northern mineral potential. Canadian Mining Journal 91(4):76, 93-98. MAIN SUBJECT: Economic Minerals OTHER SUBJECTS: Nil OTHER MAP SHEETS: ALL 21-0453 ALL 6940 14100 DANIELS, W.D. 1971 Economic characteristics of the Yukon mining industry. M.A. thesis, University of Alberta, Edmonton. MAIN SUBJECT: Economic Minerals OTHER SUBJECTS: Nil OTHER MAP SHEETS: ALL

21-0454 ALL 6940 14100 DAWSON, J.C. 1968 Mining industry of British Columbia and Yukon, industry survey report. B.C. Hydro & Power Authority, Industrial Development Dept., Vancouver. 53 pp. MAIN SUBJECT: Economic Minerals OTHER SUBJECTS: Nil OTHER MAP SHEETS: ALL 21-0455 ALL 6940 14100 DUBNIE, A., W.K. BUCK 1965 Progress of mineral development in northern Canada. Polar Record 12(81):683-702. MAIN SUBJECT: Economic Minerals OTHER SUBJECTS: Transportation/Hydroelectric/ Oil and Gas OTHER MAP SHEETS: ALL 21-0456 ALL 6940 14100 DYSON, P. 1975 Coal - north of 60°, Canada. Part 1 - Yukon. Prepared by Paul Dyson Consultants and Holdings Ltd., Calgary, Alberta. MAIN SUBJECT: Economic Minerals OTHER SUBJECTS: Nil OTHER MAP SHEETS: ALL 21-0457 ALL 6940 14100 FIELDER, F.M. (EDITOR) 1974 Canadian mines handbook 1974-1975. The Northern Miner, Northern Miner Press Ltd., Toronto, Vancouver. MAIN SUBJECT: Economic Minerals OTHER SUBJECTS: Land Status OTHER MAP SHEETS: ALL 21-0458 ALL 6940 14100 FINDLAY, D.C. 1972 Geology and mineral deposits of Yukon Territory and part of southwest District of Mackenzie, Northwest Territories. Geological Survey of Canada, Open File 87. MAIN SUBJECT: Economic Minerals OTHER SUBJECTS: Bedrock Geology OTHER MAP SHEETS: ALL

21-0459 ALL 6940 14100 FRASER, D.B., J.W. PATTERSON 1962 Lead and zinc in Canada, 1960. Canada, Dept. of Mines and Technical Surveys, Mineral Resources Division. 82 pp. MAIN SUBJECT: Economic Minerals OTHER SUBJECTS: Nil OTHER MAP SHEETS: ALL 21-0460 ALL 6940 14100 GEOLOGICAL SURVEY OF CANADA 1971 Resource map of Yukon. Revised edition. Canada, Dept. of Energy, Mines and Resources. MAIN SUBJECT: Economic Minerals OTHER SUBJECTS: Land Status/Transportation OTHER MAP SHEETS: ALL 21-0461 ALL 6940 14100 GILBERT, G.W. 1974 Notes on placer mining in the Yukon Territory. Canada, Dept. of Indian Affairs and Northern Development, Office of Regional Geologist, Whitehorse. MAIN SUBJECT: Economic Minerals OTHER SUBJECTS: Nil OTHER MAP SHEETS: ALL 21-0462 ALL 6940 14100 GREEN, L.H. 1966 Mineral potential of Yukon. Pages 162-180 In Yukon's resources, today and tomorrow. Proceedings of the Second Northern Resource Conference, Whitehorse, March. MAIN SUBJECT: Economic Minerals OTHER SUBJECTS: Nil OTHER MAP SHEETS: ALL 21-0463 ALL 6940 14100 GROSS, G.A. 1965 Geology of iron deposits in Canada. Geological Survey of Canada, Economic Geology Report No. 22, Vol. 1. (Includes Map 1187A). MAIN SUBJECT: Economic Minerals OTHER SUBJECTS: Nil OTHER MAP SHEETS: ALL

٢

21-0464 ALL 6940 14100 HERBERT, C.F. 1966 Alaska's resources. Pages 87-92 <u>In</u> Yukon's resources, today and tomorrow. Proceedings of the Second Northern Resource Conference, Whitehorse, March. MAIN SUBJECT: Economic Minerals OTHER SUBJECTS: Nil OTHER MAP SHEETS: ALL 21-0465 ALL 6940 14100 HILKER, R.G. 1972 Exploration geochemistry. Proceedings of the 4th Northern Resources Conference, Whitehorse, pp. 106-110. MAIN SUBJECT: Economic Minerals OTHER SUBJECTS: Nil OTHER MAP SHEETS: ALL 21-0466 ALL 6940 14100 HORNAL, R.W., D.B. CRAIG 1971 Mineral exploration north of 60° , trends and advancements. Paper presented to Prospectors' and Developers' Association Convention, Toronto. 19 pp. + Appendix. MAIN SUBJECT: Economic Minerals OTHER SUBJECTS: Nil OTHER MAP SHEETS: ALL 21-0467 ALL 6940 14100 HORNAL, R.W., D.B. CRAIG 1974 Highlights of mining exploration in Northern Canada for 1973. Paper presented to Prospectors' and Developers' Association Convention, Toronto. 7 pp. MAIN SUBJECT: Economic Minerals OTHER SUBJECTS: Nil OTHER MAP SHEETS: ALL 21-0468 ALL 6940 14100 KINDLE, E.D. 1969 A statistical analysis of 1700 copper deposits, Cordilleran region of Canada. Page 52 In Report of activities, Part B: November 1968 to March 1969. Geological Survey of Canada, Paper 69-1 (Pt. B). MAIN' SUBJECT: Economic Minerals OTHER SUBJECTS: Nil OTHER MAP SHEETS: ALL

21-0469 ALL 6940 14100 CANADA, DEPARTMENT OF INDIAN AFFAIRS AND NORTHERN DEVELOPMENT 1974 Preliminary mining activity report, 1973. Canada, Dept. of Indian Affairs and Northern Development, Northern Natural Resources and Environment Branch, Oil and Mineral Division, Mining Section. MAIN SUBJECT: Economic Minerals OTHER SUBJECTS: Industrial Surficial Deposits OTHER MAP SHEETS: ALL 21-0470 ALL 6940 14100 CANADA, DEPARTMENT OF INDIAN AFFAIRS AND NORTHERN DEVELOPMENT 1975 North of 60 - mines and minerals activities, 1974. Canada, Dept. of Indian Affairs and Northern Development, Northern Natural Resources and Environment Branch, Oil and Mineral Division, Mining Section. MAIN SUBJECT: Economic Minerals OTHER SUBJECTS: Nil OTHER MAP SHEETS: ALL 21-0471 ALL 6940 14100 CANADA, DEPARTMENT OF INDIAN AFFAIRS AND NORTHERN DEVELOPMENT 1975 North of 60 - mines and minerals statistics. Monthly publication. Canada, Dept. of Indian Affairs and Northern Development, Northern Natural Resources and Environment Branch, Oil and Mineral Division, Mining Section. MAIN SUBJECT: Economic Minerals OTHER SUBJECTS: Nil OTHER MAP SHEETS: ALL 21-0472 ALL 6940 14100 CANADA, DEPARTMENT OF INDIAN AFFAIRS AND NORTHERN DEVELOPMENT 1971 Mines and minerals north of 60°; mining activity in the Yukon and the Northwest Territories. Annual publication. Canada, Dept. of Indian Affairs and Northern Development, Northern Economic Development Branch, Ottawa. MAIN SUBJECT: Economic Minerals OTHER SUBJECTS: Nil OTHER MAP SHEETS: ALL 21-0473 ALL 6940 14100 PIKE, A.E. 1963 The effect of mining on the economy of the Territory. Paper presented to the 1st Northern Resources Conference, March 20-22. 7 pp. MAIN SUBJECT: Economic Minerals OTHER SUBJECTS: Nil OTHER MAP SHEETS: ALL

21-0474 ALL 6940 14100 PRICE WATERHOUSE AND COMPANY 1970 The Yukon mining industry in 1969. Report prepared at the request of the Mining Association of B.C. (Covers the period 1960-1969). MAIN SUBJECT: Economic Minerals OTHER SUBJECTS: Nil OTHER MAP SHEETS: ALL 21-0475 ALL 6940 14100 CANADA, DEPARTMENT OF NORTHERN AFFAIRS AND NATURAL RESOURCES 1964 Guide to northern non-renewable resources. Canada, Dept. of Northern Affairs and Natural Resources, Resources Division. MAIN SUBJECT: Economic Minerals OTHER SUBJECTS: Settlement Patterns/Oil and Gas OTHER MAP SHEETS: ALL 21-0476 ALL 6940 14100 CANADA, DEPARTMENT OF NORTHERN AFFAIRS AND NATURAL RESOURCES 1965 Quarterly report - mining in northern Canada. Issues: 1963-1965. Canada, Dept. of Northern Affairs and Natural Resources, Resources Division. MAIN SUBJECT: Economic Minerals OTHER SUBJECTS: Nil OTHER MAP SHEETS: ALL 21-0477 ALL 6940 14100 SALTER, J.H. 1975 The feasibility of Yukon smelting. Proceedings of the 5th Northern Resources Conference, Whitehorse, pp. 5-8. MAIN SUBJECT: Economic Minerals OTHER SUBJECTS: Nil OTHER MAP SHEETS: ALL 21-0478 ALL 6940 14100 SCHMIDT, H.H. 1966 The future of placer mining. Pages 151-161 In Yukon resources, today and tomorrow. Proceedings of the Second Northern Resources Conference, Whitehorse, March. MAIN SUBJECT: Economic Minerals OTHER SUBJECTS: Nil OTHER MAP SHEETS: ALL

21-0479 ALL 6940 14100 SMITHERINGALE, W.V. 1963 Minerals of the Yukon. Paper presented to the 1st Northern Resources Conference, Whitehorse, March. 9 pp. MAIN SUBJECT: Economic Minerals OTHER SUBJECTS: Nil OTHER MAP SHEETS: ALL 21-0480 ALL 6940 14100 STEPHENS, F.H. 1966 Yukon in 1966 - production declines, exploration expands... Western Miner 39(8):36-45. MAIN SUBJECT: Economic Minerals OTHER SUBJECTS: Nil OTHER MAP SHEETS: ALL 21-0481 ALL 6940 14100 THOMPSON, A.R. 1972 Mining and environment. Proceedings of the 4th Northern Resources Conference, Whitehorse, pp. 54-59. MAIN SUBJECT: Economic Minerals OTHER SUBJECTS: 0il and Gas OTHER MAP SHEETS: ALL 21-0482 ALL 6940 14100 TREVOR, B.J. 1969 Recent major mining developments North of 60. Canadian Mining Journal 90(4):49-53. MAIN SUBJECT: Economic Minerals OTHER SUBJECTS: Nil OTHER MAP SHEETS: ALL 21-0483 ALL 6940 14100 TYRE, R. 1972 Yukon mines deliver record \$94 million mineral output. Trade and Commerce 67(5):18. MAIN SUBJECT: Economic Minerals OTHER SUBJECTS: Nil OTHER MAP SHEETS: ALL

OIL AND GAS

YUKON LAND AND RESOURCE INVENTORY

BIBLIOGRAPHIC INDEX BOOK

SUBJECT CATEGORY 23 OIL AND GAS .

GOVERNMENT OF THE YUKON TERRITORY

Canada Copyrights Reserved 1977

23-0001 106E 6719 13800 MOORHOUSE, M.D. 1961 Geological field party 39-1961, Eagle Plain, Yukon Territory. Mobil Oil of Canada Ltd. 17 pp. + Map. DIAND 57-1-2-25. Large, regional geology map. MAIN SUBJECT: 011 and Gas OTHER SUBJECTS: Bedrock Geology OTHER MAP SHEETS: 106L 116F 116G 116H 116I 116J 116K 116N 1160 116P 23-0002 1161 6900 13845 TRETTIN, H.P., D.B. BULLOCK 1960 Geologic report of Babbage River Permits 2942-2956, Yukon Territory. Prepared by D. Bruce Bullock and Associates Ltd. for Union Oil Company of California. 27 pp. + Appendices and Maps. DIAND 28-1-3-6. MAIN SUBJECT: 011 and Gas OTHER SUBJECTS: Meteorology/Bedrock Geology/ Quaternary Geoscience/Transportation/ Vegetation/Ungulates/Furbearers and Large Carnivores/Birds OTHER MAP SHEETS: 116J 116N 1160 116P 117A 117B 23-0003 106E 6731 13733 MELOCHE, M.J. 1964 Geological field party 26, 1963; Eagle Plain, Yukon Territory. Socony Mobil Oil of Canada Ltd. 21 pp. + Map and Stratigraphic Sections. DIAND 57-1-2-30. Large regional geology map. MAIN SUBJECT: 011 and Gas OTHER SUBJECTS: Bedrock Geology OTHER MAP SHEETS: 106L 116F 116G 116H 116I 116J 116K 116N 1160 116P 23-0004 095B 6100 12400 KOCH, N.G., G.F. STANSBERRY 1959 Report on surface geology, Liard Plateau area, Northwest Territories and Yukon Territory. Pan American Petroleum Corporation. 17 pp. + Appendix and Maps. DIAND 60-1-1-27. MAIN SUBJECT: 0il and Gas OTHER SUBJECTS: Bedrock Geology OTHER MAP SHEETS: 095C

23-0005 106E 6600 13401 HUGHES, R.D. 1958 Preliminary geologic report, Permits 692 and 693, Peel River area, Yukon Territory. Prepared by Bullock, Hughes and Tillman Ltd. for Merrill Petroleums Ltd. 13 pp. + Maps and Sections. DIAND 12-1-6-4. MAIN SUBJECT: 0il and Gas OTHER SUBJECTS: Bedrock Geology OTHER MAP SHEETS: Nil 23-0006 106E 6546 13353 WALPER, J.L., D.B. BULLOCK Geological report on Permits 1337 and 1338, Peel River 1959 Area, Yukon Territory. Prepared by D. Bruce Bullock and Associates Ltd. for Midland Petroleums Ltd. 46 pp. + Appendix and Map. DIAND 565-1-6-3. MAIN SUBJECT: 011 and Gas OTHER SUBJECTS: Meteorology/Bedrock Geology/ Quaternary Geoscience/Transportation/ Native Peoples/Vegetation/Ungulates/ Furbearers and Large Carnivores OTHER MAP SHEETS: 106F 23-0007 116F 6508 14042 NELSON, S.J., D.B. BULLOCK 1960 Paleontological interpretation of Bear Anticline, Tatonduk River Area, Y.T. Prepared by D. Bruce Bullock and Associates Ltd. for Amerada Petroleum Corp. 7 pp. + Appendix and Map. DIAND 1-2-2-12. MAIN SUBJECT: 0il and Gas OTHER SUBJECTS: Bedrock Geology OTHER MAP SHEETS: Nil 23-0008 095C 6100 12400 PEDDER, A.E.H. 1961 Preliminary report on the Nahanni Area geological survey. Triad Oil Co. Ltd. 11 pp. + Maps and Stratigraphic Logs. DIAND 39-1-3-4. MAIN SUBJECT: 0il and Gas OTHER SUBJECTS: Nil OTHER MAP SHEETS: 095D

23-0009 116I 6730 13630 BULLOCK, D.B. 1957 Preliminary geological report, Permits 1146, 1147, and 1148, Eagle Plains Area, Yukon Territory. Prepared by Bullock, Hughes and Tillman Ltd. for Charter Oil Co. Ltd. 28 pp. + Appendices and Maps. DIAND 100-1-2-3. MAIN SUBJECT: 0il and Gas OTHER SUBJECTS: Meteorology/Bedrock Geology/Quaternary Geoscience/Transportation/Vegetation/ Ungulates/Furbearers and Large Carnivores OTHER MAP SHEETS: 116P 23-0010 106F 6540 13330 BULLOCK, D.B. 1958 Geological report on Permits 1337 and 1338; Peel River Area, Yukon Territory. Prepared by Bullock and Hughes Ltd. for Midland Petroleums Ltd. 18 pp. + Map. DIAND 565-1-6-2. MAIN SUBJECT: 0il and Gas OTHER SUBJECTS: Meteorology/Bedrock Geology/ Quaternary Geoscience/Transportation/ Vegetation/Ungulates/Furbearers and Large Carnivores OTHER MAP SHEETS: Nil 23-0011 106L 6700 13455 BULLOCK, D.B. 1957 Preliminary geological report, Permits 1334, 1335, 1336, 1474 and 1475, Peel Plateau Area, Yukon Territory. Prepared by Bullock, Hughes and Tillman Ltd. for Midland Petroleum Ltd. 31 pp. + Map and Photomosaic. DIAND 565-1-6-1. MAIN SUBJECT: 0il and Gas OTHER SUBJECTS: Meteorology/Bedrock Geology/ Quaternary Geoscience/Transportation/ Vegetation/Ungulates/Furbearers and Large Carnivores OTHER MAP SHEETS: Nil 23-0012 116J 6752 14100 STEWART, H.J., et al. Report on surface geology, Porcupine Plateau Area, 1961 on Porcupine Plateau Permits Nos. 2957-2983 and 1604. Pan American Petroleum Corporation. 15 pp. + Appendix and Map. DIAND 60-1-2-11 and 11A. MAIN SUBJECT: 011 and Gas OTHER SUBJECTS: Nil

OTHER MAP SHEETS: 116K 116N 1160

23-0013 116B 6730 13900 BRECHTEL, F.C., et al. 1961 Photogeological evaluation of the Porcupine Area, Yukon Territory. Conducted by Geophoto Services Ltd. and prepared by H.J. Stewart for Pan American Petroleum Corp. 38 pp. + Regional Maps. DIAND 60-2-2-11. MAIN SUBJECT: 0il and Gas OTHER SUBJECTS: Bedrock Geology/Quaternary Geoscience/ Transportation OTHER MAP SHEETS: 116C 116F 116G 116J 116K 116N 1160 23-0014 106L 6900 13730 STANSBERRY, G.F., H.J. STEWART 1960 Report on surface geology, Richardson Mountain Area, during the period June 15 to August 15th, 1959 on Yukon Territory Permits and Northwest Territories Permits Nos. 1760-1770 and 2746-2753. Pan American Petroleum Corporation. 11 pp. + Maps. DIAND 60-1-2-22 and 60-1-2-108. MAIN SUBJECT: 0il and Gas OTHER SUBJECTS: Bedrock Geology OTHER MAP SHEETS: 116I 116P 117A 23-0015 1160 6800 13803 BULLOCK, D.B. 1957 Preliminary geologic report, Permits 1308 and 1309, Eagle Plains Area, Yukon Territory. Prepared by Bullock, Hughes and Tillman Ltd. for Guaranty Trust of Canada Ltd. DIAND 538-1-2-1. MAIN SUBJECT: Oil and Gas OTHER SUBJECTS: Meteorology/Bedrock Geology/ Quaternary Geoscience/Transportation/ Vegetation/Ungulates/Furbearers and Large Carnivores OTHER MAP SHEETS: Nil 23-0016 1160 6800 13800 PENTLAND, A.G., A.R. ALLEN Report on the geology, Permit 1415, Yukon Territory. 1957 Prepared by Pentland and Allen Petroleum Consultants Ltd. for Joseph Paradis. DIAND 575-1-2-1. MAIN SUBJECT: 0il and Gas OTHER SUBJECTS: Meteorology/Quaternary Geoscience/ Transportation/Vegetation OTHER MAP SHEETS: Nil

```
23-0017 116P 7000 13700
COLLINS, G.M., et al.
1966
       Geologic report on the Beaufort Shelf Area, Yukon
       and Northwest Territories. Prepared by V. Zay
       Smith Associates Ltd. for Nassau Exploration Ltd.
       69 pp. + Plates and Maps. DIAND 677-1-3-1.
       MAIN SUBJECT: 0il and Gas
       OTHER SUBJECTS: Meteorology/Hydrology/Bedrock
                        Geology/Quaternary Geoscience
       OTHER MAP SHEETS: 117A 117C 117D
23-0018 116J 6640 13900
BULLOCK, D.B.
1958
       Preliminary geological report, Porcupine Plateau
       Group, Eagle Plain area, Yukon Territory. Prepared
       by Bullock, Hughes & Tillman Ltd. for Canadian
       Husky Oil Ltd. 72 pp. + Appendices and Maps. DIAND
       86-1-2-2.
       MAIN SUBJECT: 0il and Gas
       OTHER SUBJECTS: Meteorology/Bedrock Geology/
                        Quaternary Geoscience/Transportation/
                        Vegetation/Ungulates/Furbearers and
                        Large Carnivores
       OTHER MAP SHEETS: Nil
23-0019 116P 6740 13730
BULLOCK. D.B.
1958
       Geological report, Porcupine Plain Group, Eagle
       Plain area, Yukon Territory. Prepared by Bullock
       and Hughes Consultant Geologists for Canadian
       Husky Oil Ltd. 10 pp. + Maps. DIAND 86-1-2-4.
       MAIN SUBJECT: 0il and Gas
       OTHER SUBJECTS: Bedrock Geology
       OTHER MAP SHEETS: Nil
23-0020 1160 6741 13840
BULLOCK, D.B.
       Preliminary geological report, Porcupine Plain
1958
       Group, Eagle Plain area, Yukon Territory. Prepared
       by Bullock, Hughes and Tillman Ltd. for Canadian
       Husky Oil Ltd. 39 pp. + Appendices and Maps.
       MAIN SUBJECT: 0il and Gas
       OTHER SUBJECTS: Meteorology/Bedrock Geology/
                        Quaternary Geoscience/Transportation/
                        Vegetation/Ungulates/Furbearers and
                        Large Carnivores
       OTHER MAP SHEETS: 116P
```

```
23-0021 116B 6533 13850
BULLOCK, D.B.
1959 Preliminary geological report, North and South
      Ogilvie Groups, Ogilvie River area, Yukon Ter-
      ritory. Prepared by Bullock, Hughes & Tillman Ltd.
      for Canadian Husky Oil Ltd. and Canadian Superior
      Oil of California Ltd. 44 pp. + Appendices, Plates,
      and Maps. DIAND 86-1-2-5.
      MAIN SUBJECT: 011 and Gas
      OTHER SUBJECTS: Meteorology/Bedrock Geology/
                       Quaternary Geoscience/Transportation/
                       Vegetation/Ungulates/Furbearers and
                       Large Carnivores
      OTHER MAP SHEETS: 116C 116F 116G
23-0022 1160 6730 13815
BULLOCK, D.B.
1957 Preliminary geologic report, Permits 1090 and 1091,
      Eagle Plains area, Yukon Territory. Prepared by
      Bullock, Hughes and Tillman Ltd. for Guaranty Trust
      Co. of Canada Ltd. 21 pp. + Appendix and Maps.
      DIAND 538-1-2-3.
      MAIN SUBJECT: 0il and Gas
      OTHER SUBJECTS: Meteorology/Bedrock Geology/
                       Quaternary Geoscience/Transportation/
                       Vegetation/Ungulates/Furbearers and
                       Large Carnivores
      OTHER MAP SHEETS: Nil
23-0023 117A 6810 13745
BULLOCK, D.B.
     Preliminary geologic report, Permit 1385, Eagle
1957
      Plains area, Yukon Territory. Prepared by Bullock,
      Hughes & Tillman Ltd. for Guaranty Trust Co. of Can-
      ada Ltd. 24 pp. + Appendix and Maps. DIAND 538-1-2-2.
      MAIN SUBJECT: 0il and Gas
      OTHER SUBJECTS: Meteorology/Bedrock Geology/
                       Quaternary Geoscience/Transportation/
                       Vegetation/Ungulates/Furbearers and
                       Large Carnivores
      OTHER MAP SHEETS: Nil
23-0024 106E 6800 13600
STANSBERRY, G.F.
1960 Report on surface geology, Eagle Plains area, on
      Yukon Territory Permits and Northwest Territories
      Permits Nos. 1760-1770. Pan American Petroleum
      Corporation. 7 pp. + Appendix and Maps.
     DIAND 60-1-2-21.
     MAIN SUBJECT: 011 and Gas
      OTHER SUBJECTS: Bedrock Geology/Quaternary Geoscience
      OTHER MAP SHEETS: 106L 116F 116G 116H 116I 116J 116N
                         1160 116P
```

23-0025 106E 6600 13500 MILLER, V.C., C.F. MILLER 1960 Final report and analysis of a photogeologic study of the Ogilvie Mountains-Porcupine Plateau area in Yukon Territory. Prepared by Miller and Associates Inc. for Placid Oil Company. 44 pp. + Maps. DIAND 331-2-2-3. MAIN SUBJECT: 0il and Gas OTHER SUBJECTS: Bedrock Geology OTHER MAP SHEETS: 116G 116H 23-0026 106F 6605 13200 BRECHTEL, F.C., P. FUENNING 1958 Photogeologic evaluation of the Peel Plateau Area, Yukon and Northwest Territories. Prepared by Geophoto Services Ltd. for Husky Oil & Refining Ltd. and California Superior Oil of California Ltd. 33 pp. + Maps. DIAND 86-2-2-20. MAIN SUBJECT: 0il and Gas OTHER SUBJECTS: Bedrock Geology OTHER MAP SHEETS: 106K 23-0027 116N 6940 14100 KAWASE, Y., G.F. STANSBERRY 1960 Report on surface geology, Arctic Mountain area, on Yukon Territory Permits and Northwest Territories Permits Nos. 1739-1759. Pan American Petroleum Corp. 6 pp. + Appendix and Regional Maps. DIAND 60-1-3-20. MAIN SUBJECT: 0il and Gas OTHER SUBJECTS: Bedrock Geology OTHER MAP SHEETS: 1160 116P 117A 117B 117C 117D 23-0028 106E 6830 13600 PERRY, R.G. Geological report on the Porcupine-Eagle Plains 1960 area, Yukon Territory. Prepared for Consolidated Mic Mac Oils Ltd. 78 pp. + Appendices and Regional Maps. DIAND 38-1-2-32. MAIN SUBJECT: 0il and Gas OTHER SUBJECTS: Meteorology/Bedrock Geology/ Quaternary Geoscience/Vegetation OTHER MAP SHEETS: 106L 116G 116H 116I 116N 1160 116P 117A 117B

23-0029 106E 6653 13525 PETERSON, K.E., G.F. STANSBERRY Report on surface geology, Peel Plateau area, on 1960 Yukon Territory Permits and Northwest Territories Permits 1739-1759. Pan American Petroleum Corporation. 10 pp. + Regional Maps. DIAND 60-1-6-19. MAIN SUBJECT: Oil and Gas OTHER SUBJECTS: Bedrock Geology OTHER MAP SHEETS: 106F 106K 106L 23-0030 116P 6930 13930 HUGHES, R.L., et al. 1960 Photogeology of the Arctic Plateau area, Yukon and Northwest Territories. Conducted by V. Zay Smith Associates and prepared by G.F. Stansberry for Pan American Petroleum Corporation. 15 pp. + Regional Maps. DIAND 60-2-3-18. MAIN SUBJECT: 0il and Gas OTHER SUBJECTS: Bedrock Geology OTHER MAP SHEETS: 117A 117B 117D 23-0031 106F 6550 13330 BULLOCK D.B. 1958 Preliminary geological report, Peel Plateau Group, Peel Plateau area, Northwest and Yukon Territories. Prepared by Bullock and Hughes Consultant Geologists for Canadian Husky Oil Ltd. and Canadian Superior Oil of California Ltd. 29 pp. + Appendices and Maps. DIAND 86-1-6-19. MAIN SUBJECT: Oil and Gas OTHER SUBJECTS: Meteorology/Bedrock Geology/ Quaternary Geoscience/Transportation/ Vegetation/Ungulates/Furbearers and Large Carnivores OTHER MAP SHEETS: Nil 23-0032 106E 6535 13645 WALPER, J.L., D.B. BULLOCK 1960 Geological report, Ogilvie Mountains - S.E. Porcupine Plateau area, Yukon Territory. Prepared by D. Bruce Bullock and Associates Ltd. for Placid Oil Company. 67 pp. + Appendices and Maps. DIAND 331-1-2-5. MAIN SUBJECT: 0il and Gas OTHER SUBJECTS: Bedrock Geology/ Quaternary Geoscience OTHER MAP SHEETS: 116G 116H

23-0033 106K 6940 14100 CAMPBELL, D.L., J.C. SPROULE 1959 Geological reconnaissance report, Consolidated Mic Mac Oils Ltd., Driftwood River Basin, Yukon Territory. Prepared for Consolidated Mic Mac Oils Ltd. by J.C. Sproule and Associates. 15 pp. + Plates and Regional Maps. DIAND 38-1-3-28. MAIN SUBJECT: Oil and Gas OTHER SUBJECTS: Meteorology/Bedrock Geology/ Quaternary Geoscience/Transportation OTHER MAP SHEETS: 106L 116I 116J 116K 116N 1160 116P 117A 117B 117C 117D 23-0034 1050 6630 13515 SHOULDICE, D.H., et al. 1963 Report on 1963 surface mapping in the Wind River, Mackenzie Mountains, Bonnet Plume River and Snake River areas in the Yukon and Northwest Territories. Shell Canada Limited. 97 pp. + Regional Maps. DIAND 37-1-6-58. MAIN SUBJECT: Oil and Gas OTHER SUBJECTS: Meteorology/Quaternary Geoscience/ Bedrock Geology/Settlement Patterns/ Vegetation/Ungulates/Furbearers and Large Carnivores 105P 106B 106C 106D 106E 106F OTHER MAP SHEETS: 106L 23-0035 106E 6710 13320 SMITH, D.W. 1965 Reflection seismograph survey of the Peel Plateau area, Northwest and Yukon Territories 1964-65. Northern Exploration Division, Shell Canada Ltd. DIAND 37-6-6-59. MAIN SUBJECT: 011 and Gas OTHER SUBJECTS: Meteorology/Bedrock Geology/ Quaternary Geoscience/Transportation OTHER MAP SHEETS: 106F 106K 106L 23-0036 106E 6700 13524 SHOULDICE, D.H., et al. 1965 Report on 1964 surface mapping completed in Yukon and Northwest Territories. Northern Division Exploration, Shell Canada Ltd. 222 pp. + Maps. DIAND 37-1-6-60. MAIN SUBJECT: 011 and Gas OTHER SUBJECTS: Meteorology/Bedrock Geology/ Quaternary Geoscience/Vegetation/ Ungulates/Furbearers and Large Carnivores OTHER MAP SHEETS: 106F 106L

23-0037 1160 6800 13810 PENTLAND, A.G., A.R. ALLEN Report on the geology, Permit 1434, Yukon Ter-1958 ritory. Prepared by Pentland and Allen Petroleum Consultants Ltd. for Frank Leska. 18 pp. + Map and Photomosaic. DIAND 557-1-2-1. MAIN SUBJECT: 0il and Gas OTHER SUBJECTS: Meteorology/Bedrock Geology/ Quaternary Geoscience/Transportation/ Vegetation OTHER MAP SHEETS: Nil 23-0038 1160 6800 13810 PENTLAND, A.G., A.R. ALLEN Report on the geology, Permit 1426, Yukon Territory. 1957 Prepared by Pentland and Allen Petroleum Consultants for David McNair. 17 pp. + Photomosaic and Map. DIAND 564-1-3-1. MAIN SUBJECT: 0il and Gas OTHER SUBJECTS: Meteorology/Bedrock Geology/Quaternary Geoscience/Transportation/Vegetation OTHER MAP SHEETS: Nil 23-0039 1160 6800 13810 PENTLAND, A.G., A.R. ALLEN 1957 Report on the geology, Permit 1383, Yukon Territory. Prepared by Pentland and Allen Petroleum Consultants for J. Graham (Assigned to Comet Petroleum and Eagle Plain Explorations Ltd.). 17 pp. + Photomosaics and Map. DIAND 554-1-2-3. MAIN SUBJECT: Oil and Gas OTHER SUBJECTS: Meteorology/Bedrock Geology/Quaternary Geoscience/ Transportation/ Vegetation OTHER MAP SHEETS: Nil 23-0040 1160 6750 13845 PENTLAND, A.G., A.R. ALLEN Geophysical report, Permit 1383, Yukon Territory. 1958 Prepared by Pentland and Allen Petroleum Consultants Ltd. for Laburnum Enterprises Ltd. 9 pp. + Photomosaic and Map. DIAND 554-10-2-6. MAIN SUBJECT: 0il and Gas OTHER SUBJECTS: Meteorology/Bedrock Geology/ Quaternary Geoscience/Transportation/ Vegetation OTHER MAP SHEETS: Nil

```
23-0041 1160 6688 13810
PENTLAND, A.G., A.R. ALLEN
       Report on the geology, Permit 1435, Yukon Territory.
1957
       Prepared by Pentland and Allen Petroleum Consultants
       Ltd. for Island Prince Copper Ltd. 17 pp. + Photo-
       mosaic and Map. DIAND 545-1-2-1.
       MAIN SUBJECT: 0il and Gas
       OTHER SUBJECTS: Meteorology/Bedrock Geology/Qua-
                        ternary Geoscience/Transportation/
                        Vegetation
       OTHER MAP SHEETS: Nil
23-0042 1160 6800 13915
PENTLAND, A.G., A.R. ALLEN
       Geophysical report, Permits 1430 and 1426, Yukon
1958
       Territory. Prepared by Pentland and Allen Petroleum
       Consultants Ltd. for Laburnum Enterprises Ltd. 11
       pp. + Photomosaic and Map. DIAND 554-10-2-9.
       MAIN SUBJECT: 0il and Gas
       OTHER SUBJECTS: Meteorology/Bedrock Geology/Quater-
                        nary Geoscience/Transportation/
                        Vegetation
       OTHER MAP SHEETS: Nil
23-0043 106B 6940 14100
IMPERIAL OIL ENTERPRISES LTD.
       Ogilvie Mountains - Eagle Plains area, Yukon. Pre-
1963
       pared for Imperial Oil Enterprises Ltd. 15 pp. +
       Regional Isopach Maps and Sections. DIAND 7-1-2-46.
       MAIN SUBJECT: 011 and Gas
       OTHER SUBJECTS: Bedrock Geology/Transportation
                          106C 106D 106E 106F 106K 106L 116A
       OTHER MAP SHEETS:
                          116B 116C 116F 116G 116H 116I 116J
                          116K 116N 1160 116P 117A 117B 117C
                          117D
23-0044 106E 6600 13400
BRAUN, L.T., P. FUENNING
       Field investigations, Central Ogilvie Ranges - Western
1962
       Mackenzie Mountains, Yukon and N.W.T., Permits 1418-
       1420 inclusive. Prepared by Geophoto Service Ltd. for
       Pan American Petroleum Corporation. 49 pp. + Regional
       Maps. DIAND 60-1-2-12.
       MAIN SUBJECT: 0il and Gas
       OTHER SUBJECTS: Bedrock Geology
       OTHER MAP SHEETS: 106F 116H
```

23-0045 095C 6017 12432 LARSON, M.L. Report on surface geologic examinations conducted on 1969 Chevron Permits 1469 and 2723, Yukon. Pan American Petroleum Corporation. 5 pp. + Maps. DIAND 60-1-2-76. MAIN SUBJECT: 011 and Gas OTHER SUBJECTS: Bedrock Geology OTHER MAP SHEETS: Nil 23-0046 106E 6800 13629 WILLIAMS, G.K. 1960 Geologic report of Mackenzie and Richardson Mountains, Yukon and N.W.T. Prepared by D. Bruce Bullock and Associates Ltd. for Honolulu Oil Corporation. 58 pp. + Plates, Appendices and Maps. DIAND 60-1-6-121. MAIN SUBJECT: Oil and Gas OTHER SUBJECTS: Bedrock Geology OTHER MAP SHEETS: 106F 106L 116P 117A 23-0047 106E 6600 13310 BULLOCK, D.B. 1959 Preliminary geological report, Permits 1416 to 1422, Peel Plateau area, Yukon Territory. Prepared by Bullock, Hughes and Tillman Ltd. for Honolulu Oil Corporation. 42 pp. + Appendices and Maps. DIAND 60-1-6-120. MAIN SUBJECT: 011 and Gas OTHER SUBJECTS: Meteorology/ Bedrock Geology/ Quaternary Geoscience/Transportation/ Vegetation/Ungulates/Furbearers and Large Carnivores OTHER MAP SHEETS: 106F 23-0048 095B 6100 12700 FUENNING, P. 1959 Reconnaissance photogeologic evaluation, Liard Plateau, Northwest Territories, Yukon and British Columbia. Prepared by Geophoto Services Ltd. for The Atlantic Refining Company. 48 pp + Regional Maps. DIAND 246-2-1-1. MAIN SUBJECT: 011 and Gas OTHER SUBJECTS: Bedrock Geology/Quaternary Geoscience OTHER MAP SHEETS: 095C 095D

23-0049 116G 6741 13740 WUEST, W.F. 1958 Geologic map, Eagle Plains area, Yukon Territory. Figure No. 1. Western Minerals Ltd. for Peel Plateau Exploration Ltd. DIAND 579-1-3-4. MAIN SUBJECT: Oil and Gas OTHER SUBJECTS: Bedrock Geology OTHER MAP SHEETS: 116H 116I 116J 1160 116P 23-0050 0950 6028 12530 WILLIAMS, G.K., D.B. BULLOCK Middle Devonian outcrop study, Southern Yukon and N.W.T. Prepared for Charles S. Payson. 29 pp. + 1961 Appendices and Maps. DIAND 578-1-1-3. MAIN SUBJECT: 011 and Gas OTHER SUBJECTS: Bedrock Geology OTHER MAP SHEETS: Nil 23-0051 1160 6800 13810 PENTLAND, A.G., A.R. ALLEN Geological report, Permit 1430, Yukon Territory. 1957 Prepared by Pentland and Allen Petroleum Consultants Ltd. for Peel River Gas and Oil Ltd. 17 pp. + Photomosaic and Map. DIAND 580-1-3-1. MAIN SUBJECT: 0il and Gas OTHER SUBJECTS: Meteorology/Bedrock Geology/ Transportation/Vegetation OTHER MAP SHEETS: Nil 23-0052 095C 6100 12400 WOOD, P.W.J. Stratigraphy of the Laird Plateau area. Imperial 1962 Oil Limited. 11 pp. + Maps. DIAND 7-1-4-42. MAIN SUBJECT: 0il and Gas OTHER SUBJECTS: Meteorology/Bedrock Geology/ Transportation OTHER MAP SHEETS: Nil 23-0053 106E 6700 13200 PERRY, R.G. Geological report on exploration work in the Yukon 1954 and Northwest Territories during 1953. Peel Plateau Exploration Ltd. 91 pp. + Appendices and Regional Maps + Sections. DIAND 579-1-3-2 (Text) and 579-6-3-1 (Maps in folio). MAIN SUBJECT: Oil and Gas OTHER SUBJECTS: Meteorology/Bedrock Geology/ Quaternary Geoscience/Transportation/ Vegetation OTHER MAP SHEETS: 106K 106L 116G 116H 116I 116J

23-0054 116J 6635 13915 BULLOCK, D.B., H.P. TRETTIN Preliminary geological report on Porcupine Permits 1960 2938-2941. Prepared by D. Bruce Bullock and Associates Ltd. for Union Oil Company of California. 14 pp. + Appendix, Map and Sections. DIAND 28-1-3-7. MAIN SUBJECT: Oil and Gas OTHER SUBJECTS: Bedrock Geology/Quaternary Geoscience/Transportation/Vegetation/ Ungulates/Furbearers and Large Carnivores OTHER MAP SHEETS: Nil 23-0055 095B 6030 12400 BRADY, W.B. 1960 The geology of the Liard River area, Northwest Territories, Yukon Territory and British Columbia. Prepared for Union Oil Company of California. 99 pp. + Maps and Plates. DIAND 28-1-5-4. MAIN SUBJECT: Oil and Gas OTHER SUBJECTS: Bedrock Geology/Quaternary Geoscience/Transportation OTHER MAP SHEETS: 095C 23-0056 117C 6940 14100 HENEKS, R., G.M. COLLINS 1959 Geology and structural interpretation of the British Mountains Area, Yukon Territory. Prepared by V. Zay Smith Associates Ltd. for Woodley Canadian Oil Company and Banff Oil Ltd. 17 pp. + Maps. DIAND 28-1-3-1. MAIN SUBJECT: 0il and Gas OTHER SUBJECTS: Bedrock Geology/Quaternary Geoscience OTHER MAP SHEETS: 117D 23-0057 116G 6741 13740 WUEST, W.F. 1958 Geology, Eagle Plains - Caribou Anticline, Yukon Territory. Western Minerals Ltd. for Peel Plateau Exploration Ltd. 23 pp. + Regional Map. DIAND 579-1-3-13. MAIN SUBJECT: 0il and Gas OTHER SUBJECTS: Bedrock Geology/Quaternary Geoscience OTHER MAP SHEETS: 116H 116I 116J 1160 116P

```
23-0058 106E 6540 13352
BULLOCK, D.B.
1958
       Geological report on Permits 1423 and 1424, Peel
       River area, Yukon Territory. Prepared by Bullock
       and Hughes Consultant Geologists for Neil W.
       Tracy. 19 pp. + Appendix and Map. DIAND 614-1-
       6-2.
       MAIN SUBJECT: 0il and Gas
       OTHER SUBJECTS: Meteorology/Bedrock Geology/
                        Quaternary Geoscience/Transportation/
                        Vegetation/Ungulates/Furbearers and
                        Large Carnivores
                         106F
       OTHER MAP SHEETS:
23-0059 1160 6800 13800
HUNT, C.W.
1960
       Regional geology, photo-geology and tectomorphic
       analysis, Driftwood River, Yukon Territory. Pre-
       pared by C. Warren Hunt Exploration Ltd. for West-
       ates Petroleum Ltd. (Permit 1302). 83 pp. +
       Plates and Maps. DIAND 621-1-2-1.
       MAIN SUBJECT: 0il and Gas
       OTHER SUBJECTS: Bedrock Geology/Quaternary Geo-
                        science/Transportation
       OTHER MAP SHEETS: Nil
23-0060 105D 6240 13630
MURPHY, J.G., et al.
       Geologic evaluation of Exploratory Permits Nos.
1969
       6749, 6750 and 6751, Whitehorse area, Yukon Ter-
       ritory. Prepared by J.C. Sproule and Associates Ltd.
       for Yukon Oil and Gas Development Limited. 10 pp.
       + Appendices and Maps. DIAND 798-1-2-1.
       MAIN SUBJECT: 011 and Gas
       OTHER SUBJECTS: Bedrock Geology
       OTHER MAP SHEETS: 1151
23-0061 106F 6533 13230
YONT, D.R.
1962
       Lower and Middle Devonian stratigraphy of the Snake
       River area, Yukon and Northwest Territories.
       Texaco Exploration Company. 10 pp. + Appendix and
             DIAND 17-1-6-13
       Map.
       MAIN SUBJECT: Oil and Gas
       OTHER SUBJECTS: Bedrock Geology/Quaternary
                        Geoscience
       OTHER MAP SHEETS: Nil
```

23-0062 095B 6100 12300 EDWARDS, R.G. Geologic evaluation of La Biche Permits, Yukon and 1960 Northwest Territories. Texaco Exploration Company. 12 pp. + Maps. DIAND 17-1-1-7. MAIN SUBJECT: 0il and Gas OTHER SUBJECTS: Bedrock Geology OTHER MAP SHEETS: 095C 23-0063 095C 6010 12530 WILLIAMS, G.K. 1960 Geological report, Permit 3084, Yukon Territory. Prepared by D. Bruce Bullock & Associates Ltd. for Harry H. Lipsig. 11 pp. + Map and Sections. DIAND 591-1-4-1. MAIN SUBJECT: 0il and Gas OTHER SUBJECTS: Bedrock Geology/Transportation OTHER MAP SHEETS: Nil 23-0064 106E 6550 13445 PENTLAND, A.G., A.R. ALLEN 1957 Report on the geology, Permit No. 1438, Yukon Territory. Prepared by Pentland and Allen Petroleum Consultants Ltd. for Rock River Gas and Oil Ltd. 15 pp. + Map and Photomosaic. DIAND 594-1-6-2. MAIN SUBJECT: 011 and Gas OTHER SUBJECTS: Meteorology/Bedrock Geology/ Vegetation OTHER MAP SHEETS: Nil 23-0065 116A 6735 13637 HUGHES, R.L., G.M. COLLINS 1959 Areal geology of the Eagle Plain Area, Yukon Territory. Prepared by V. Zay Smith Associates for Amerada Petroleum Corporation. 12 pp. + Maps. DIAND 1-2-2-8. MAIN SUBJECT: 011 and Gas OTHER SUBJECTS: Bedrock Geology/Quaternary Geoscience. OTHER MAP SHEETS: 116B 116F 116G 116H 116I 116J 1160 116P

23-0066 1160 6800 13810 PENTLAND, A.G., A.R. ALLEN 1958 Report on the geology, Permit 1432, Yukon Territory. Prepared by Pentland and Allen Petroleum Consultants Ltd. for I. Shulman. 13 pp. + Map and Photomosaic. DIAND 599-1-2-4. MAIN SUBJECT: 0il and Gas OTHER SUBJECTS: Meteorology/Bedrock Geology/Quaternary Geoscience/Transportation/ Vegetation OTHER MAP SHEETS: Nil 23-0067 1160 6800 13810 PENTLAND, A.G., A.R. ALLEN Report on the geology, Permit 1408, Yukon Territory. 1957 Report prepared by Pentland and Allen Petroleum Consultants Ltd. for W.E. Simpson. 16 pp. + Map and Photomosaic. DIAND 600-1-2-1. MAIN SUBJECT: 0il and Gas OTHER SUBJECTS: Meteorology/Bedrock Geology/ Transportation/Vegetation OTHER MAP SHEETS: Nil 23-0068 116J 6650 13915 PENTLAND, A.G., A.R. ALLEN Report on the geology Permit 1307, Yukon Territory. 1958 Prepared by Pentland and Allen Petroleum Consultants Ltd. for Spes Exploration Ltd. 11 pp. + Map and Photomosaic. DIAND 603-1-2-2. MAIN SUBJECT: 0il and Gas OTHER SUBJECTS: Nil OTHER MAP SHEETS: Nil 23-0069 1160 13810 PENTLAND, A.G., A.R. ALLEN 1957 Report of the geology, Permits 1305 and 1306, Yukon Territory. Prepared by Pentland and Allen Petroleum Consultants Ltd. for Spes Exploration Ltd. 19 pp. + Map and Photomosaic. DIAND 603-1-2-1. MAIN SUBJECT: 0il and Gas OTHER SUBJECTS: Meteorology/Bedrock Geology/ Quaternary Geoscience/Transportation/ Vegetation OTHER MAP SHEETS: Nil

23-0070 095B 6100 12300 COOK, R.J.B., et al. Geological analysis and report for Liard Plateau 1970 area - Tudisco Permits. Prepared by Mathewson Oils Ltd. for M.A.R. Tudisco. 30 pp. + Appendices, Maps, Tables, Letters, etc. DIAND 835-1-1-1. MAIN SUBJECT: 0il and Gas OTHER SUBJECTS: Bedrock Geology OTHER MAP SHEETS: 095C 23-0071 1050 6150 13530 BROSCOE, A., R.B. SMITH 1969 Memorandum report, photogeologic evaluation, Whitehorse Basin area, Yukon Territory, Canada. Prepared by Geophoto Services Inc. (Denver) and Geophoto Services Ltd. (Calgary) for Ensign Oil Ltd. 14 pp. + Maps. DIAND 683-2-2-1. MAIN SUBJECT: 011 and Gas OTHER SUBJECTS: Bedrock Geology/Quaternary Geoscience OTHER MAP SHEETS: 105E 115H 23-0072 095B 6100 12300 WILLIAMS, G.K., J.C. SPROULE 1957 Preliminary geological report, Liard River area, N.W.T. Prepared by J. C. Sproule & Associates for Sun Oil Company, Murphy Corporation, and Stanwell Oil & Gas Limited. 33 pp. + Supplemental Report, Tables, Plates, Sections, Appendices and Regional Maps. DIAND 54-1-4-1. MAIN SUBJECT: 0il and Gas OTHER SUBJECTS: Bedrock Geology/Quaternary Geoscience/Transportation OTHER MAP SHEETS: 095C 23-0073 116A 6545 13730 BRECHTEL, F.C., P. FUENNING 1958 Photogeologic evaluation of the Ogilvie Basin area, Yukon Territory. Prepared by Geophoto Services Ltd. for Husky Oil and Refining Ltd. and Canadian Superior Oil of California Ltd. 63 pp. + Maps. DIAND 86-2-2-3. MAIN SUBJECT: 0il and Gas OTHER SUBJECTS: Bedrock Geology/Quaternary Geoscience OTHER MAP SHEETS: 116B 116C 116F 116G 116H

23-0074 1161 6800 13615 HUGHES, R.L., et al. 1960 Areal geology and structural interpretation of the Porcupine Plain area. Prepared by V. Zay Smith Associates Ltd. for Consolidated Mic Mac Oils Ltd. 61 pp. + Plates & Maps. DIAND 38-1-3-31. MAIN SUBJECT: 0il and Gas OTHER SUBJECTS: Bedrock Geology/Quaternary Geoscience OTHER MAP SHEETS: 116J 1160 116P 23-0075 106E 6730 13600 CAMPBELL, D.L., J.C. SPROULE 1958 Geological reconnaissance report; Glacier Explorers Ltd., P&N.G. Holdings, Lower Mackenzie Basin area, N.W.T. Prepared by J. C. Sproule and Assoc. for Glacier Explorers Ltd. 41 pp. + Regional Maps and Sections and Plates. DIAND 530-1-6-8. MAIN SUBJECT: Oil and Gas OTHER SUBJECTS: Meteorology/Bedrock Geology/ Quaternary Geoscience/Settlement Patterns/Transportation OTHER MAP SHEETS: 106F 106K 106L 116H 116I 116P 23-0076 106E 6546 13550 JONES, E.W. Hungry Lake, NTS 106E, 116H. Project 45-6-4-66-1. 1968 Chevron Standard Ltd. 2 pp. + Maps. DIAND 45-8-4-61. MAIN SUBJECT: 0il and Gas OTHER SUBJECTS: Bedrock Geology OTHER MAP SHEETS: 116H 23-0077 116H 6555 13615 WALLACE, F.K., G.M. COLLINS 1968 Geologic evaluation of Peel River area, Yukon Territory. Prepared by V. Zay Smith Associates Ltd. for Sun Oil Company. 15 pp. + Maps. DIAND 54-3-6-1. MAIN SUBJECT: 0il and Gas OTHER SUBJECTS: Bedrock Geology/Quaternary Geoscience OTHER MAP SHEETS: Nil

23-0078 095C 6937 14000 UNDERHILL, J.C. 1965 Surface geological reconnaissance, Yukon and Northwest Territories adjacent to Mackenzie River. Imperial Oil Enterprises Ltd. 20 pp. + Regional Maps. DIAND 7-1-6-51. MAIN SUBJECT: 0il and Gas OTHER SUBJECTS: Meteorology/Bedrock Geology/ Transportation OTHER MAP SHEETS: 106K 106L 116P 117A 117D 23-0079 106E 6700 13349 BRAUN, L.T., P. FUENNING Photogeologic evaluation of the Peel Basin area, North-1964 west Territories and Yukon. Prepared by Geophoto Services Ltd. for undisclosed client. 80 pp. + Appendix, Plates, Sections and Regional Maps. DIAND 705-2-4-3. MAIN SUBJECT: 0il and Gas OTHER SUBJECTS: Bedrock Geology/Quaternary Geoscience/ Transportation OTHER MAP SHEETS: 106F 106K 106L 23-0080 106E 6700 13200 IMPERIAL OIL LTD. 1961 Surface geology of the Peel Plateau area. Imperial Oil Limited. 22 pp. + Regional Isopach Maps (dated 1962). DIAND 7-1-6-37. MAIN SUBJECT: Oil and Gas OTHER SUBJECTS: Meteorology/Bedrock Geology/Quaternary Geoscience/Transportation OTHER MAP SHEETS: 106F 106K 23-0081 095C 6100 12200 MENELEY, R.A. Surface geology of the South Nahanni area between Petitot River, Latitude 60'00' and Cli Lake, Latitude 1960 62⁰00'. Imperial Oil Limited. DIAND 7-1-4-19. MAIN SUBJECT: 011 and Gas OTHER SUBJECTS: Meteorology/Bedrock Geology/ Transportation OTHER MAP SHEETS: Nil

23-0082 116I 6655 13735 HARDING, N.C., R.A. GEYER 1956 Excerpts from final report, gravity and magnetic survey, Eagle Plains, Yukon Territory. Prepared by Geophysical Service International Corporation for Peel Plateau Exploration Co. 4 pp. DIAND 579-8-3-6. MAIN SUBJECT: 0il and Gas OTHER SUBJECT: Bedrock Geology OTHER MAP SHEETS: 116J 23-0083 095B 6010 12345 ZIMMERLY, R.F. 1961 Final report on geophysical operations on Permits No. 1003, 1004, 1005. Texaco Exploration Company. 2 pp. + Maps. DIAND 17-6-1-10. MAIN SUBJECT: Oil and Gas OTHER SUBJECTS: Bedrock Geology OTHER MAP SHEETS: 095C 23-0084 0958 6010 12345 ZIMMERLY, R.F. 1963 Final report on geophysical operations on Permits Nos. 1004 and 1005. Texaco Exploration Company. 2 pp. + Maps. DIAND 17-6-1-15. MAIN SUBJECT: 0il and Gas OTHER SUBJECTS: Bedrock Geology OTHER MAP SHEETS: 095C 23-0085 095C 6047 12445 KIRK, R.H. 1970 Reflection seismograph survey, La Biche River area, Yukon Territory. Prepared by Ray Geophysical Ltd. (Div. of Mandrel Industries, Inc.) for Ponderay Exploration Co., Ltd. 5 pp. + Appendices, Maps, and Tables. DIAND 703-6-1-2. MAIN SUBJECT: 0il and Gas OTHER SUBJECTS: Nil OTHER MAP SHEETS: Nil 23-0086 117A 6848 13838 BULLOCK, D.B., W.B. GALLUP Preliminary report, Mesozoic study, Arctic Plateau 1964 area, Y.T. Prepared by D. Bruce Bullock and Associates Ltd. and W.B. Gallup for The British American Oil Company Ltd. 8 pp. + Appendix and Index Maps. DIAND 2-1-3-13. MAIN SUBJECT: 0il and Gas OTHER SUBJECTS: Bedrock Geology OTHER MAP SHEETS: Nil

23-0087 1161 6700 13715 HEINRICHS, C.C., D.W. HOLDER Excerpts from seismograph survey interim report on 1955 Eagle Plains area, Yukon Territories, Canada. Prepared by Geophysical Service International Corporation for Peel Plateau Exploration Company. 4 pp. + Maps(1956). DIAND 579-6-3-5. MAIN SUBJECT: 0il and Gas OTHER SUBJECTS: Bedrock Geology/Transportation OTHER MAP SHEETS: 116J 23-0088 1161 6630 13650 FITZER, V.G., N.J. CHRISTIE 1958 Excerpts from seismic survey of Eagle Plain, SE/4 Yukon Territory, Canada. Prepared by Explorations Consultants Ltd. for Peel Plateau Exploration Ltd. (Western Minerals Operator). 8 pp. + Maps. DIAND 579-6-3-8. MAIN SUBJECT: Oil and Gas OTHER SUBJECTS: Quaternary Geoscience/Transportation OTHER MAP SHEETS: Nil 23-0089 1161 6615 13715 WUEST, W.F., J.A. LEGGE JR. LTD. 1959 Exploratory deep test - Chance No. 1; Eagle Plains area - Yukon Territory. Western Minerals Ltd. for Peel Plateau Exploration Ltd. 5 pp. + Maps. DIAND 579-1-3-9. MAIN SUBJECTS: 011 and Gas OTHER SUBJECTS: Bedrock Geology OTHER MAP SHEETS: Nil 23-0090 1161 6745 13620 STATES EXPLORATION COMPANY, CANADA 1957 Porcupine River area, surface elevation and Bouguer gravity maps. Schiflett Exploration Co. Ltd. for Peel Plateau Exploration Ltd. DIAND 579-1-3-4. MAIN SUBJECT: Oil and Gas OTHER SUBJECTS: Nil OTHER MAP SHEETS: 116J 1160 116P

23-0091 106E 6700 13320 KIDD, F.A., et al. 1964 Reflection seismograph survey of the Peel Plateau area Yukon and Northwest Territories for Shell Canada Ltd. Summer 1964. Northern Division Exploration, Shell Canada Limited. 5 pp. + Regional Maps. DIAND 37-6-6-56. MAIN SUBJECT: 0il and Gas OTHER SUBJECTS: Meteorology/Bedrock Geology/ Transportation OTHER MAP SHEETS: 106F 106K 106L 23-0092 105D 6200 13545 BLAIR, R.W. 1970 Geologic field investigation, Whitehorse Basin, Yukon Territory. Prepared by Geophoto Services Ltd. for Dome Petroleum Ltd. 42 pp. + Appendix, Maps, Sections and Plates. DIAND 5-1-3-17. MAIN SUBJECT: 011 and Gas OTHER SUBJECTS: Bedrock Geology OTHER MAP SHEETS: 105E 115H 23-0093 105E 6200 13544 GALESKI, R.B. 1970 Study of magnetic data, Whitehorse area, Yukon Prepared for Dome Petroleum Ltd. 8 pp. + Magnetic map. DIAND 5-7-2-16. MAIN SUBJECT: 0il and Gas OTHER SUBJECTS: Nil OTHER MAP SHEETS: 115H 23-0094 095C 6006 12507 FLOWER, L.G. 1961 Prospect data and final report on Beavercrow, Beaver River, Yukon. The California Standard Company (Northern Division, Northern District). 19 pp. + Map. DIAND 45-1-1-27. MAIN SUBJECT: 0il and Gas OTHER SUBJECTS: Nil OTHER MAP SHEETS: Nil 23-0095 1166 6558 13658 SEISMOGRAPH SERVICE CORPORATION OF CANADA 1963 Statistical report on a seismograph survey conducted in the Yukon Territory. (Geophysical report to accompany geological report on Permits 1073-1082, 1085, 1086 ($E_{\frac{1}{2}}$), 1339 ($N_{\frac{1}{2}}$) and 1342, Group 46). Prepared for the California Standard Company. 70 pp. + Maps. DIAND 45-6-2-37. MAIN SUBJECT: Oil and Gas OTHER SUBJECTS: Bedrock Geology OTHER MAP SHEETS: 116H

23-0096 116H 6556 13720 DIXON, L.E. 1959 Seismic survey - Beavercrow and Blackstone areas, Yukon Territory, Canada. Prepared by Geophysical Service International Corporation for The California Standard Company. DIAND 45-6-2-36. MAIN SUBJECT: 0il and Gas OTHER SUBJECTS: Quaternary Geoscience/ Vegetation OTHER MAP SHEETS: Nil 23-0097 106E 6630 13630 CHERNOFF, M.N., et al. 1963 Results of geological investigations Group 46. Permit Nos. 1073-1082, 1085, 1086 (E¹₂), 1339 (N¹₂), and 1342. The California Standard Company. 97 pp. + Regional and Detailed Maps. DIAND 45-1-2-26. MAIN SUBJECT: 0il and Gas OTHER SUBJECTS: Bedrock Geology OTHER MAP SHEETS: 116G 116H 116I 116J 23-0098 106E 6700 13200 SPROULE, J.C. & ASSOCIATES LTD. 1958 Geological reconnaissance report, Glacier Explorers Ltd. P&N.G. Holdings, Lower Mackenzie Basin area, N.W.T. Prepared for Glacier Explorers Ltd. 41 pp. + Appendices & Maps. DIAND 530-1-6-7. MAIN SUBJECT: 0il and Gas OTHER SUBJECTS: Meteorology/Bedrock Geology/ Quaternary Geoscience OTHER MAP SHEETS: 106F 106J 106K 106L 116H 116I 23-0099 106B 6800 13600 AITKEN, J.D., S.R.L. HARDING Stratigraphy of the northern Mackenzie Mountains, 1960 Northwest Territories and Yukon. Prepared by J.C. Sproule and Associates for the Atlantic Refining Co. 61 pp. + Plates, Appendix and Maps. DIAND 246-1-6-4. and DIAND 246-1-6-5 (Appendix). MAIN SUBJECT: Oil and Gas OTHER SUBJECTS: Bedrock Geology/Quaternary Geoscience OTHER MAP SHEETS: 106C 106E 106F 105K 106L 116H 116I 116P

23-0100 106E 6630 13600 BULLOCK, D.B., H.P. TRETTIN 1960 Geological report of parts of Ogilvie Basin, Eagle Plain, Ogilvie and Richardson Mountains. Prepared by D. Bruce Bullock & Associates for Amerada Petroleum Corp. 48 pp. + Appendices, Logs and Regional Isopach DIAND 1-1-2-13 and 1-1-2-14 (Map folio). Maps. MAIN SUBJECT: 011 and Gas OTHER SUBJECTS: Bedrock Geology OTHER MAP SHEETS: 106F 116C 116F 116G 116H 116I 23-0101 106E 6604 13400 STUART, R.A. 1960 Geological report on Permit 1343 (Trevor Mountains). The California Standard Company. 7 pp. + Map. DIAND 45-1-6-11. MAIN SUBJECT: 011 and Gas OTHER SUBJECTS: Bedrock Geology/Quaternary Geoscience/ Vegetation/Ungulates/Furbearers and Large Carnivores/Fisheries Resources/ Birds OTHER MAP SHEETS: 106F 106K 106L 23-0102 106L 6900 13727 STUART, R.A. 1960 Fort McPherson area. Geological report on Permits 2114-2124, 2139-2141. The California Standard Co. 8 pp. + Regional Maps. DIAND 45-1-6-8. MAIN SUBJECT: 0il and Gas OTHER SUBJECTS: Bedrock Geology OTHER MAP SHEETS: 116I 116P 117A 23-0103 106E 6613 13200 BRECHTEL, F.C., P. FUENNING 1959 Photogeologic evaluation and field examination: Area I - Peel Plateau, Area II - Peel Plateau-Richardson Mountains, Area III - Ontaratue River, Area IV - Big Lake; Northwest Territories and Yukon Territory. Prepared by Geophoto Services Ltd. for Great Plains Development Company of Canada Ltd. 73 pp. + Appendices and Regional Maps. DIAND 76-2-6-4. MAIN SUBJECT: 0il and Gas OTHER SUBJECTS: Bedrock Geology/Quaternary Geoscience OTHER MAP SHEETS: 106F 106K 106L

23-0104 106E 6608 13425 BULLOCK, D.B. Geological report on Permits 692, 693, 694, 695, 696, 1954 697 & 698 - Peel River area, Yukon Territory. Prepared by Bullock and Hughes Petroleum Geologists Ltd. 26 pp. + Appendices and Regional Maps. DIAND 510-1-6-1. MAIN SUBJECT: 0il and Gas OTHER SUBJECTS: Bedrock Geology/Quaternary Geoscience. OTHER MAP SHEETS: 106F 106L 23-0105 106E 6730 13600 MacDONALD, J.S., M.D. MANGUS 1960 Glacier project: geological report of the Richardson Mountains - Knorr Range Area, Yukon and Northwest Territories, Canada. The Atlantic Refining Company. 55 pp. + Plates, Sections and Regional Maps. DIAND 246-1-6-10. MAIN SUBJECT: 0il and Gas OTHER SUBJECTS: Meteorology/Hydrology/Bedrock Geology/ Quaternary Geoscience/Vegetation/ Ungulates/Furbearers and Large Carnivores OTHER MAP SHEETS: 106F 106L 116P 23-0106 106E 6634 13529 GEOPHOTO SERVICES LTD. 1959 Stratigraphic sections Area I - Peel Plateau, Area II -Peel Plateau-Richardson Mountains, Area III - Ontaratue River, Area IV - Big Lake, Northwest Territories and Yukon. Prepared for Great Plains Development Co. of Canada Ltd. 3 pp. + Plates. DIAND 76-1-6-5. MAIN SUBJECT: Oil and Gas OTHER SUBJECTS: Bedrock Geology OTHER MAP SHEETS: 106F 106L 23-0107 116N 6900 13627 LLOYD, G.V., N.N. PETERSON Geological reconnaissance report; The Calgary and 1961 Edmonton Corporation Limited P&N.G. Permits, Old Crow Area, Yukon Territory. Prepared by J.C. Sproule and Associates for The Calgary and Edmonton Corporation Ltd. 46 pp. + Plates, Appendix, Figures, Maps, Sections and Addendum Letter. DIAND 25-1-3-18. MAIN SUBJECT: Oil and Gas OTHER SUBJECTS: Meteorology/Bedrock Geology/ Quaternary Geoscience/Vegetation/ Ungulates/Furbearers and Large Carnivores/Birds OTHER MAP SHEETS: 1160 116P 117A 117B

23-0108 106L 6700 13426 PENTLAND, A.G., A.R. ALLEN 1958 Geophysical report, Permit 1384, Northwest Territories. Prepared by Pentland and Allen Petroleum Consultants Ltd. for Laburnum Enterprises Ltd. 8 pp. + Map and Photomosaic. DIAND 554-10-6-7. MAIN SUBJECT: Oil and Gas OTHER SUBJECTS: Meteorology/Bedrock Geology/ Quaternary Geoscience/Transportation/ Vegetation OTHER MAP SHEETS: Nil 23-0109 1161 6730 13645 BULLOCK, D.B. 1957 Preliminary geological report, Permits 1061, 1062, 1063, 1065 and 1066, Eagle Plains area, Yukon Territory. Prepared by Bullock, Hughes and Tillman Ltd. for Canada Southern Petroleum. 31 pp. + Appendix and Maps. DIAND 352-1-2-2. MAIN SUBJECT: 0il and Gas OTHER SUBJECTS: Meteorology/Bedrock Geology/ Quaternary Geoscience/Vegetation/ Furbearers and Large Carnivores/ Ungulates OTHER MAP SHEETS: 116P 23-0110 116F 6627 14001 CHERNOFF, M.N. 1963 Results of geological investigations. Group 46. Permits 1487, 1493 $(S_{\frac{1}{2}})$, 1504 $(N_{\frac{1}{2}})$. The California Standard Company. 43 pp. + Appendix and Maps. DIAND 45-1-2-28. MAIN SUBJECT: 0il and Gas OTHER SUBJECTS: Bedrock Geology OTHER MAP SHEETS: 116G 116J 116K 23-0111 1166 6645 13839 STUART, R.A. 1960 East Porcupine Block. Geological report on Permits 1076-1082, 1339 (N♭), 1342. DIAND 45-1-2-19. MAIN SUBJECT: 0il and Gas OTHER SUBJECTS: Bedrock Geology OTHER MAP SHEETS: 116J 23-0112 116F 6645 13830 STUART, R.A. West Porcupine Block. Geological report on West Ogil-1960 vie Mountains. Permits 1487, 1493 (S¹/₂), 1504 (N¹/₂), 1574, 1576 (E_{2}), 2674. The California Standard Co. 10 pp. + Maps. DIAND 45-1-2-17. (In Pelzer, 1960). MAIN SUBJECT: 0il and Gas OTHER SUBJECTS: Bedrock Geology OTHER MAP SHEETS: 116G

23-0113 116G 6615 13915 STUART, R.A. East Porcupine Block. Geological report on Permits 1083, 1084, 1339 ($S_{\frac{1}{2}}$), 1340, 1341. The California 1960 Standard Company. 6 pp. + Maps. DIAND 45-1-2-12. MAIN SUBJECT: 0il and Gas OTHER SUBJECTS: Bedrock Geology OTHER MAP SHEETS: 116J 23-0114 116J 6704 13927 BULLOCK, D.B. 1957 Preliminary geologic report, Permit 1064, Eagle Plains area, Yukon Territory. Prepared by Bullock, Hughes and Tillman Ltd. for Canada Southern Petroleum Co. 24 pp. + Appendix and Maps. DIAND 352-1-2-1. MAIN SUBJECT: 0il and Gas OTHER SUBJECTS: Meteorology/Bedrock Geology/ Quaternary Geoscience/Vegetation/ Ungulates/Furbearers and Large Carnivores OTHER MAP SHEETS: 1160 23-0115 116J 6706 13929 LYONS, V.J. 1958 Geological report on Permit 1604, Old Crow Area, Yukon Territory. Prepared by Bullock and Hughes for Pan American Petroleum Corp. 17 pp. + Appendix and Map. DIAND 60-1-2-4. MAIN SUBJECT: 0il and Gas OTHER SUBJECTS: Meteorology/Bedrock Geology/ Quaternary Geoscience/Vegetation/ Ungulates/Furbearers and Large Carnivores OTHER MAP SHEETS: 1160 23-C116 116N 6800 13800 PENTLAND, A.G., A.R. ALLEN 1957 Report on the geology, Permit 1302, Yukon Territory. Prepared for Gas Bay Petroleums Ltd. (Canadian Western Oil Co. reassignment). DIAND 529-1-3-1. MAIN SUBJECT: Oil and Gas OTHER SUBJECTS: Meteorology/Bedrock Geology/ Quaternary Geoscience/Vegetation OTHER MAP SHEETS: 1160

23-0117 106E 6540 13415 BULLOCK, D.B. 1958 Geological report on Permit 1425, Peel River area, Yukon Territory. Prepared by Bullock & Hughes Consulting Geologists for Granwick Mines Ltd. 18 pp. + Maps. DIAND 332-1-6-1. MAIN SUBJECT: 0il and Gas OTHER SUBJECTS: Meteorology/Bedrock Geology/ Quaternary Geoscience/Vegetation/ Ungulates/Furbearers and Large Carnivores OTHER MAP SHEETS: Nil 23-0118 095C 6030 12400 HOVDEBO, H.R. Geological report to accompany application to renew 1959 Permit Nos. 1468, 1469, 1470, 1471, 1472. South Beaver River Block, South Group (Group B). The California Standard Co. 14 pp. DIAND 45-1-1-21. MAIN SUBJECT: 0il and Gas OTHER SUBJECTS: Bedrock Geology OTHER MAP SHEETS: Nil 23-0119 095B 6100 12200 HOVDEBO, H.R. 1960 Geological report to accompany application to surrender Permit Nos. 2528 (E¹₂), 2532 (E¹₂), 2534, 2536, 2537 (W₂), North Beaver River Block, South Group (Group B) Yukon - N.W.T. The California Standard Co. 13 pp. + Map. DIAND 45-1-1-20. MAIN SUBJECT: 0il and Gas OTHER SUBJECTS: Bedrock Geology/Quaternary Geoscience OTHER MAP SHEETS: 095C 23-0120 095C 6100 12515 BRADY, W.B. CONSULTING LTD. 1965 Geological evaluation, Permits 3301 to 3307, Virginia Falls area, Northwest Territories and Yukon. Prepared for Canada Southern Petroleum Ltd. 21 pp. + Appendix and Maps. DIAND 352-1-1-19. MAIN SUBJECT: 0il and Gas OTHER SUBJECTS: Bedrock Geology/Quaternary Geoscience OTHER MAP SHEETS: Nil

23-0121 095C 6100 12519 GEOPHOTO SERVICES LTD. Photogrammetric evaluation, Permits 3301 - 3307, 1965 Virginia Falls area, Northwest Territories and Yukon. Memorandum report prepared for Canada Southern Petroleum Ltd. 19 pp. + Maps. DIAND 352-2-1-18. MAIN SUBJECT: Oil and Gas OTHER SUBJECTS: Bedrock Geology OTHER MAP SHEETS: Nil 23-0122 0955 6100 12200 VRYHEID, H.W. Geological field party 22, 1962; Southern Mackenzie 1963 Mountains and the Liard Plateau area, Yukon and Northwest Territories. Socony Mobil Oil of Canada, Ltd. 15 pp. + Regional Map and Stratigraphic sections. DIAND 57-1-5-31. MAIN SUBJECT: 0il and Gas OTHER SUBJECTS: Bedrock Geology OTHER MAP SHEETS: 095C 095D 23-0123 116A 6800 13627 HOVER, F.B. 1961 Geological report on the Porcupine Basin and surrounding area, Yukon and Northwest Territories. Prepared by Amerada Petroleum Corporation. 340 pp. + Regional Maps. DIAND 1-1-2-15. MAIN SUBJECT: 0il and Gas OTHER SUBJECTS: Bedrock Geology/Quaternary Geoscience OTHER MAP SHEETS: 116B 116F 116G 116H 116I 116J 1160 116P 23-0124 1166 6730 13645 PAGE, R.J. 1960 Statistical report of a seismograph survey conducted in the Yukon Territory. Prepared by Seismograph Service Corporation of Canada for Amerada Petroleum Corporation. 7 pp. + Maps. DIAND 1-7-2-19. MAIN SUBJECT: 011 and Gas **OTHER SUBJECTS: Nil** OTHER MAP SHEETS: 116H 116P

1

23-0125 106L 6900 13727 PELZER, E.E. 1960 Final report on exploration of Fort McPherson Block, North Group. The California Standard Co. 2 pp. + Appendix (report by R.A. Stuart, listed separately see 23-0102). DIAND 45-1-6-8. MAIN SUBJECT: 011 and Gas OTHER SUBJECTS: Nil OTHER MAP SHEETS: 1161 116P 117A 23-0126 106E 6615 12830 MURPHY, J.G. 1958 Photogeologic report of the Peel Plateau Project area, Northwest Territories. Prepared for Pan American Petroleum Corporation. 44 pp. + Regional Maps. DIAND 60-2-6-6. MAIN SUBJECT: 0il and Gas OTHER SUBJECTS: Nil OTHER MAP SHEETS: 106F 106K 106L 23-0127 106E 6800 13600 MURPHY, J.G. 1957 Photogeologic report of the Eagle Plain project area, Yukon Territory. Prepared for Pan American Petroleum Corp. 36 pp. + Regional Maps. DIAND 60-2-2-7. MAIN SUBJECT: 0il and Gas OTHER SUBJECTS: Bedrock Geology/Quaternary Geoscience OTHER MAP SHEETS: 106L 116G 116H 116I 116J 1160 116P 23-0128 106E 6721 13808 SINCLAIR CANADA OIL COMPANY 1960 Lithologic descriptions, Yukon and N.W.T. DIAND 41-1-71-1. MAIN SUBJECT: 0il and Gas OTHER SUBJECTS: Bedrock Geology OTHER MAP SHEETS: 106F 106L 116G 116H 116I 116J 1160 116P 23-0129 106E 6700 13530 HUGHES, R.L., H.S. SCHERP Memorandum report, photogeologic study of Paleozoic 1960 stratigraphy, Northern Mackenzie and Eastern Richardson Mountains, Yukon and Northwest Territories. Prepared by V. Zay Smith Associates for Richfield Oil Corp. 12 pp. + Plates. DIAND 68-2-6-4. MAIN SUBJECT: 0il and Gas OTHER SUBJECTS: Bedrock Geology OTHER MAP SHEETS: 106F 106L

23-0130 106K 6700 13200 GEOPHOTO SERVICES LTD. Photogeomorphic evaluation, Arctic Red River -1960 Grandview Hills area, Northwest Territories and Yukon. Prepared for Richfield Oil Group. 47 pp. + Maps. DIAND 68-2-6-3. MAIN SUBJECT: 0il and Gas OTHER SUBJECTS: Bedrock Geology/Quaternary Geoscience OTHER MAP SHEETS: 106L 23-0131 106E 6544 13420 WALPER, J., D.B. BULLOCK Geological report on Permit 1425, Peel River area, 1960 Yukon Territory. Prepared by D. Bruce Bullock and Associates Ltd. for Granwick Mines Ltd. 37 pp. + Maps. DIAND 332-1-6-2. MAIN SUBJECT: 011 and Gas OTHER SUBJECTS: Bedrock Geology/Quaternary Geoscience/Native Peoples OTHER MAP SHEETS: Nil 23-0132 095B 6059 12402 HUGHES, R.D. Geology of territorial oil and gas Permit 1006. Pre-1957 pared by Bullock, Hughes and Tillman Ltd. for Canada Southern Petroleum Ltd. 21 pp. + Map. DIAND 352-1-1-3. MAIN SUBJECT: Oil and Gas OTHER SUBJECTS: Bedrock Geology OTHER MAP SHEETS: 095C 23-0133 095C 6100 12500 GEOPHOTO SERVICES LTD. 1963 Photogeologic evaluation and field investigation Permits 3301-3307, Virginia Falls area, Northwest Territories and Yukon. Prepared for Canada Southern Petroleum Ltd. 27 pp. + Map. DIAND 352-2-4-16. MAIN SUBJECT: 0il and Gas OTHER SUBJECTS: Bedrock Geology OTHER MAP SHEETS: Nil

23-0134 095B 6100 12200 BRADY, W.B. CONSULTING LTD. 1967 The stratigraphy and economic prospects of contiguous parts of the Yukon, Northwest Territories and British Columbia. Prepared for Canada Southern Petroleum. 104 pp. + Logs, Regional Isopach Maps and Cross Sections. DIAND 352-1-1-25. MAIN SUBJECT: 0il and Gas OTHER SUBJECTS: Bedrock Geology/Quaternary Geoscience OTHER MAP SHEETS: 095C 095D 23-0135 116H 6540 13630 CROOK, G.C. General geology, geomorphology and fracture analysis 1966 survey of P.&.N.G. Permits 5467 and 5468. Prepared by Overland Exploration Services Ltd. for Boswell Leaseholds Ltd. 37 pp. + Maps. DIAND 694-2-6-1. MAIN SUBJECT: 0il and Gas OTHER SUBJECTS: Bedrock Geology/Quaternary Geoscience/Transportation OTHER MAP SHEETS: Nil 23-0136 116H 6730 13615 TORKELSON, O.I. British American Oil Company surface exploration, 1957 1957 Eagle Plain area, Yukon Territory. Summary letter to Oil Conservation Engineers, Dept. of Northern Affairs and Natural Resources. 3 pp. DIAND 2-1-2-10. MAIN SUBJECT: 0il and Gas OTHER SUBJECTS: Bedrock Geology OTHER MAP SHEETS: 116I 116J 1160 116P 23-0137 106K 6700 13349 HARDING, N.L. 1958 Excerpts from final field report, helicopter gravity survey, Peel River area, Yukon - N.W.T. Prepared by Geophysical Service International Corporation for Western Minerals Ltd. 7 pp. + Maps. DIAND 579-8-3-7. MAIN SUBJECT: Oil and Gas OTHER SUBJECTS: Nil OTHER MAP SHEETS: 106L

23-0138 095C 6045 12415 DeWITT, J.F.C. 1963 Photogeologic report on the LaBiche River Block, Yukon and Northwest Territories (Permit No. 3232). Prepared by DeWitt and Associates Ltd. for Western Decalta Petroleum Ltd. 10 pp. + Maps. DIAND 19-2-4-14. MAIN SUBJECT: 0il and Gas OTHER SUBJECTS: Bedrock Geology/Quaternary Geoscience OTHER MAP SHEETS: Nil 23-0139 095B 6030 12400 CROMBIE, G.P. Geological progress report for Northwest Territories 1957 Permits Nos. 1003, 1004, and 1005 (Grouped). Texaco Exploration Company. 2 pp. + Map. DIAND 17-1-1-2. MAIN SUBJECT: 0il and Gas OTHER SUBJECTS: Bedrock Geology OTHER MAP SHEETS: 095C 23-0140 095B 6100 12200 LOWTHER, J. Geology of the Frontal Mountain Ranges between Lati-tudes 60° and 63° northwest of Liard and Mackenzie 1958 Rivers, Northwest Territories. Texaco Exploration Company Ltd. 45 pp. + Maps and Sections. DIAND 17-1-1-3. MAIN SUBJECT: 0il and Gas OTHER SUBJECTS: Bedrock Geology OTHER MAP SHEETS: 095C 23-0141 095D 6015 12930 BULLOCK. D.B. 1956 Preliminary geologic report on Yukon Territory permits 855, 856, 857, 858, and 953. Prepared by D.B. Bullock for Neil W. Tracey. 19 pp. + Appendices, Maps and Photomosaics. DIAND 614-1-1-1. MAIN SUBJECT: 0il and Gas OTHER SUBJECTS: Bedrock Geology/Quaternary Geoscience OTHER MAP SHEETS: 105A

23-0142 116H 6730 13600 GEOPHOTO SERVICES LTD. 1969 Photogeologic map, East Eagle Basin area, Northwest Territories and Yukon. Prepared for undisclosed client. DIAND 705-2-2-7. MAIN SUBJECT: 0il and Gas OTHER SUBJECTS: Bedrock Geology OTHER MAP SHEETS: 116I 1160 116P 23-0143 116B 6730 13600 BRAUN, L.T., P. FUENNING 1963 Photogeological evaluation of the Ogilvie Mountains area. Prepared by Geophoto Services, Ltd. for undisclosed client. 75 pp. + Regional Maps and Sections. DIAND 705-2-2-5. MAIN SUBJECT: Oil and Gas OTHER SUBJECTS: Bedrock Geology/Quaternary Geoscience/Transportation OTHER MAP SHEETS: 116C 116F 116G 116J 116K 116N 1160 23-0144 116N 6940 14100 FUENNING, P. Photogeologic evaluation of the North Yukon area, 1964 Northwest Territories and Yukon. Prepared by Geophoto Services Ltd. for undisclosed client. 43 pp. + Maps. DIAND 705-2-3-6. MAIN SUBJECT: Oil and Gas OTHER SUBJECTS: Bedrock Geology/Quaternary Geoscience/Transportation OTHER MAP SHEETS: 1160 116P 117A 117B 117C 117D 23-0145 116P 6730 13644 CROOK, W.G. 1968 General geology, geomorphology and fracture analysis survey of P.&N.G. Permits 5451 and 5452. Prepared by Overland Exploration Services Ltd. for Boswell Leaseholds Ltd. 46 pp. + Maps. DIAND 694-2-6-3. MAIN SUBJECT: Oil and Gas OTHER SUBJECTS: Bedrock Geology/Quaternary Geoscience OTHER MAP SHEETS: Nil

23-0146 116H 6520 13629 CROOK, W.G. 1968 General geology, geomorphology and fracture analysis survey of P.&N.G. Permits 5485 and 5486. Prepared by Overland Exploration Services Ltd. for Boswell Leaseholds Ltd. 36 pp. + Maps. DIAND 694-2-6-2. MAIN SUBJECT: 011 and Gas OTHER SUBJECTS: Bedrock Geology/Quaternary Geoscience OTHER MAP SHEETS: Nil 23-0147 116P 6730 13530 WALPER, J.L., G.K. WILLIAMS 1960 Progress report on geological field work, Permits 3059 and 3060. Prepared by D. Bruce Bullock and Associates Ltd. for Guaranty Trust Co. of Canada Ltd. 11 pp. + Map. DIAND 538-1-2-5. MAIN SUBJECT: 0il and Gas OTHER SUBJECTS: Bedrock Geology/Quaternary Geoscience OTHER MAP SHEETS: Nil 23-0148 116A 6733 13825 BULLOCK, D.B. 1958 Summary report of geology - Porcupine Plains, Porcupine Plateau, Peel Plateau and Ogilvie Basin. Prepared by Bullock and Hughes Consultant Geologists for Canadian Husky Oil Ltd. 10 pp. + able. DIAND 86-1-2-6. MAIN SUBJECT: 011 and Gas OTHER SUBJECTS: Nil OTHER MAP SHEETS: 116B 116C 116F 116G 116H 1160 116P 23-0149 1166 6800 13627 VAN WART, D.D., et al. 1963 Photogrammetric structural evaluation, Eagle Plain area, Yukon Territory. Prepared by Geophoto Services Ltd. for undisclosed client. 50 pp. + Appendix and Maps. DIAND 705-3-2-8 (I & II). MAIN SUBJECT: 011 and Gas OTHER SUBJECTS: Bedrock Geology/Transportation OTHER MAP SHEETS: 1161 116J 1160 116P

23-0150 095C 6059 12402 PAN AMERICAN GAS CORPORATION 1967 The Pointed Mountain story. North 14(5):13-17. MAIN SUBJECT: Oil and Gas OTHER SUBJECTS: Nil OTHER MAP SHEETS: Nil 23-0151 1160 6748 13843 BULLOCK, D.B. 1958 Geological report on Permit 1382, Porcupine River area, Yukon Territory. Prepared by Bullock and Hughes Consulting Geologists for John C. Souris (Eagle Plateau Syndicate). DIAND 527-1-2-1. MAIN SUBJECT: Oil and Gas OTHER SUBJECTS: Meteorology/Bedrock Geology/ Quaternary Geoscience/Transporta tion OTHER MAP SHEETS: Nil 23-0152 1166 6615 13915 PELZER, E.E. 1960 The California Standard Company progress report on exploration of East Porcupine Block North Group (Group "A"). 2 pp. + Appendix (listed separately under R.A. Stuart, entry No.113). DIAND 45-1-2-12. MAIN SUBJECT: 0il and Gas OTHER SUBJECTS: Nil OTHER MAP SHEETS: 116J 23-0153 116F 6545 13930 PELZER, E.E. 1960 The California Standard Company progress report on exploration of West Procupine Block, North Group (Group "A"). 3 pp. + Appendix by R.A. Stuart (listed separately under entry No. 112). DIAND 45-1-2-17. MAIN SUBJECT: 011 and Gas OTHER SUBJECTS: Nil OTHER MAP SHEETS: 116G 23-0154 116G 6700 13800 PELZER, E.E. 1960 The California Standard Company progress report on exploration of East Porcupine Block, North Group (Group "A"). 2 pp. + Appendix (Report by R.A. Stuart listed separately under entry No. 111). DIAND 45-1-2-19. MAIN SUBJECT: 011 and Gas OTHER SUBJECTS: Nil OTHER MAP SHEETS: 116J 116K

23-0155 095C 6100 12200 PELZER, E.E. 1960 Summary of exploration, North Beaver River Block, South Group (Group B) covering territorial P.&N.G. Permits 2528 to 2537 inclusive and 2544. The California Standard Company. 3 pp. + Appendix (Report by H.R. Hovdebo listed separately under entry No. 119). DIAND 45-1-1-20. MAIN SUBJECT: Oil and Gas OTHER SUBJECTS: Nil OTHER MAP SHEETS: Nil 23-0156 095C 6030 12400 PELZER, E.E. 1960 Summary of exploration, South Beaver River Block, South Group (Group B) covering territorial P.&N.G. Permits 1458 to 1472 inclusive and 2723. 4 pp. + Appendix (Report by Hovdebo, H.R. listed separately under entry No. 118). DIAND 45-1-1-21. MAIN SUBJECT: 0il and Gas OTHER SUBJECTS: Nil OTHER MAP SHEETS: Nil 23-0157 116F 6545 13800 STUART, R.A. 1960 Final geological report to accompany application to surrender Permit No. 2825 - East Porcupine Block, Group A, Yukon, N.W.T. The California Standard Co.6 pp. + Map and Appendix to Pelzer, E.E., 1960. DIAND 45-1-2-22. MAIN SUBJECT: Oil and Gas OTHER SUBJECTS: Bedrock Geology OTHER MAP SHEETS: 116G 23-0158 116F 6545 13800 PELZER, E.E. 1960 Summary of exploration on East Porcupine Block, North Group (Group A) - covering Permits 1076 to 1084, 1339 to 1342 and 2825. The California Standard Co. 2 pp. + Appendix (Report by Stuart, R.A. listed separately under entry No. 157). DIAND 45-1-2-22. MAIN SUBJECT: 0il and Gas OTHER SUBJECTS: Nil OTHER MAP SHEETS: 116G

23-0159 095B 6100 12400 HOVDEBO, H.R. 1962 Geology of the Liard - South Nahanni area, Yukon -Northwest Territories. The California Standard Co. 16 pp. + Appendix and Regional Maps. DIAND 45-1-1-24. MAIN SUBJECT: Oil and Gas OTHER SUBJECT: Bedrock Geology OTHER MAP SHEETS: 095C 23-0160 116F 6615 13930 CHERNOFF, M.N. 1962 Results of geological investigations, Group 46, Permits 1574, 1576 (E12). Prepared for the Calffornia Standard Co. 14 pp. + Appendix and Map. DIAND 45-1-2-25. MAIN SUBJECT: 0il and Gas OTHER SUBJECTS: Bedrock Geology OTHER MAP SHEETS: 116G 116J 116K 23-0161 095C 6020 12430 BROWNLESS, E.A. 1963 Summary of exploration, South Beaver River Block, South Group (Group B) -- covering Territorial P.&N.G. permits 1468 to 1472 inclusive. The California Standard Company. 5 pp. + Appendix by L.G. Flower entitled "Beavercrow, Beaver River, Yukon" dated 1961. DIAND 45-1-1-27. MAIN SUBJECT: Oil and Gas OTHER SUBJECTS: Bedrock Geology OTHER MAP SHEETS: Nil 23-0162 117A 6820 13600 PICK, M.C. 1967 Exploratory progress report to accompany application to surrender territorial Permits No. 4337 to 4342 inclusive, White Mountains Block, Y.T. and N.W.T. Prepared for Chevron Standard Ltd. 7 pp. + Maps. DIAND 45-1-3-50. MAIN SUBJECT: Oil and Gas OTHER SUBJECTS: Bedrock Geology OTHER MAP SHEETS: Nil

23-0163 VOID

23-0164 1166 6630 13900 BULLOCK, D. BRUCE AND ASSOCIATES LTD. 1960 Seminole Anticline. Geological report prepared for Amerada Petroleum Corporation. 27 pp. + Appendix and Maps. DIAND 1-1-2-5. MAIN SUBJECT: Oil and Gas OTHER SUBJECTS: Bedrock Geology/Quaternary Geoscience OTHER MAP SHEETS: 116J 23-0165 106L 6801 13600 BULLOCK, D. BRUCE AND ASSOCIATES LTD. 1960 Mackenzie and Richardson Mountains. Geological report prepared for Amerada Petroleum Corporation. 42 pp. + Appendix. DIAND 1-1-6-10 and 1-2-6-11. MAIN SUBJECT: Oil and Gas OTHER SUBJECTS: Bedrock Geology OTHER MAP SHEETS: 116P 117A 23-0166 116I 6800 13600 BULLOCK, D. BRUCE AND ASSOCIATES LTD. 1960 Geological report, Bell River area, Yukon Territory. Prepared for Amerada Petroleum Company. 31 pp. + Appendix and Regional Maps. DIAND 1-1-2-9. MAIN SUBJECT: Oil and Gas OTHER SUBJECTS: Bedrock Geology OTHER MAP SHEETS: 116J 1160 116P 23-0167 106E 6535 13525 STUART, R.A. 1960 Hungry Lake Block. Geological Report on Permits 1087 and 2573. The California Standard Company. 3 pp. + Map. DIAND 45-1-6-10. MAIN SUBJECT: Oil and Gas OTHER SUBJECTS: Bedrock Geology

OTHER MAP SHEETS: 116H

23-0168 106E 13555 JONES, E.W. 1968 Hungry Lake NTS 106-E, 116-H; covering Permits 1085, 1086, 3061, 3062, 3683, 3684, 3685, 3686. Project 45-6-4-66-1. Final report on Gravity Survey conducted by Chevron Standard Ltd. 2 pp. + Maps. DIAND Library, Calgary. MAIN SUBJECT: Oil and Gas OTHER SUBJECTS: Nil OTHER MAP SHEETS: 116H 23-0169 095C 6002 12415 BURNS, J.D. Development of the Beaver River and Pointed Mountain 1969 Gas Fields. In the Developing North. Transactions of the Third Northern Resources Conference, held in Whitehorse, April 1969. 8 pp. MAIN SUBJECT: 0il and Gas OTHER SUBJECTS: Nil OTHER MAP SHEETS: Nil 23-0170 095C 6002 12415 BALL, N.L. (COMPILER) Oil and gas pools of western Canada, southern Saskatch-1970 ewan and southwestern Manitoba with Yukon Territories. Geological Survey of Canada, Map 1318A. MAIN SUBJECT: Oil and Gas OTHER SUBJECTS: Nil OTHER MAP SHEETS: Nil 23-0171 117A 6935 14012 CLODMAN, J. 1974 Real-time environmental prediction system. Interim report of Beaufort Sea Project Study El. Canada, Dept. of the Environment, Beaufort Sea Project, Victoria, B.C. MAIN SUBJECT: 0il and Gas OTHER SUBJECTS: Nil OTHER MAP SHEETS: 117C 23-0172 095C 6908 13844 PRICE, L.L. 1974 Lists of fossils, petrographic thin sections and analytical reports from wells drilled in northern Canada available for examination at the Institute of Sedimentary and Petroleum Geology, Geological Survey of Canada, Calgary. Geological Survey of Canada, Open File 231. MAIN SUBJECT: 0il and Gas OTHER SUBJECTS: Bedrock Geology OTHER MAP SHEETS: 117A 117D

```
23-0173 095C 6704 13836
RICE, M.J.
1972 Examination of fossils, petrographic thin sections
      and analytical reports from wells drilled in north-
      ern Canada. Geological Survey of Canada, Open File
      107. Geological Survey of Canada, Institute of Sedi-
     mentary and Petroleum Geology, Calgary, Alta.
     MAIN SUBJECT: 0il and Gas
     OTHER SUBJECTS: Bedrock Geology
     OTHER MAP SHEETS: 106L 116H 116I 116J 116N 1160
23-0174 116G 6800 13627
McCASLIN, J.C.
1964 Canada's Eagle Plain may have an oil and gas giant
      lurking. Oil and Gas Journal 64(23):167.
     MAIN SUBJECT: 011 and Gas
      OTHER SUBJECTS: Bedrock Geology
      OTHER MAP SHEETS: 116H 116I 116J 1160 116P
23-0175 1161 6608 13732
SIMPSON, R.A., et al.
1961 A survey of the petroleum industry in Canada in 1960.
     Canada, Dept. of Mines and Technical Surveys, Mineral
      Resources Division, Mineral Information Bulletin
     MR 52. 91 pp.
     MAIN SUBJECT: Oil and Gas
      OTHER SUBJECTS: Nil
     OTHER MAP SHEETS: Nil
23-0176 106E 6600 13400
OILWEEK
1968 Peel River anticline is target in Yukon test. Oilweek
      19(36):10, 12, 14.
     MAIN SUBJECT: 0il and Gas
     OTHER SUBJECTS: Bedrock Geology
     OTHER MAP SHEETS: Nil
23-0177 ALL 6940 14100
OILWEEK
1964 The North, last frontier for oil in North America.
      Oilweek 15(34):32-56.
     MAIN SUBJECT: 0il and Gas
     OTHER SUBJECTS: Nil
      OTHER MAP SHEETS: ALL
```

23-0178 116N 6800 13800 CANADA, DEPARTMENT OF INDIAN AFFAIRS AND NORTHERN DEVELOPMENT 1970 Background on 1) Mackenzie Valley pipeline research project; 2) Oil and gas exploration in the region of Old Crow; and, 3) IOE Atkinson H-25 Arctic oil discovery. Unpublished manuscript. Ottawa. MAIN SUBJECT: 011 and Gas OTHER SUBJECTS: Nil OTHER MAP SHEETS: 1160 23-0179 VOID 23-0180 1161 6620 13713 RICHARDSON, R.C. Chevron SOBC WM N. Parkin YT D-61. Well history re-1972 port. Chevron Standard Ltd. 21 pp. + Appendices and Logs. DIAND Microfiche. MAIN SUBJECT: 0il and Gas OTHER SUBJECT: Nil OTHER MAP SHEETS: Nil 23-0181 1161 6607 13731 ATKINSON, G.A. Well history report for Socony Mobil Western Minerals Chance YT G-8, Latitude 66⁰⁰⁷'18.1"N, Longitude 137⁰ 1965 30'50.8"W. Socony Mobil Oil of Canada Ltd. 64 pp. + Appendices and Logs. DIAND Microfiche. MAIN SUBJECT: 011 and Gas OTHER SUBJECTS: Nil OTHER MAP SHEETS: Nil 23-0182 1161 6609 13732 MEECH, M.W. 1968 Well history report for Canoe River Chance, YT J-19. Yukon. Canoe River Exploration Ltd. 45 pp. + Tables and Logs. DIAND Microfiche. MAIN SUBJECT: 011 and Gas OTHER SUBJECT: Nil OTHER MAP SHEETS: Nil 23-0183 1161 6608 13732 WESTERN MINERALS LTD. Report of suspension of Western Minerals Chance No. 1960 1. Western Minerals Ltd. 43 pp. + Tables and Logs. DIAND Microfiche. MAIN SUBJECT: 0il and Gas OTHER SUBJECT: Nil OTHER MAP SHEETS: Nil

23-0184 116I 6603 13651 ATKINSON, G.A. 1965 Well history report for Socony Mobil Western Minerals Birch YT B-34. Latitude 66°03' 3.14" N., Longitude 136°51' 17.51" W. Socony Mobil Oil of Canada Ltd. 31 pp. + Appendices and Logs. DIAND Microfiche. MAIN SUBJECT: 011 and Gas OTHER SUBJECTS: Nil OTHER MAP SHEETS: Nil 23-0185 116I 6634 13750 ATKINSON, G.A. 1965 Well history report for Socony Mobil Western Minerals Ellen YT C-24, Latitude 66033'8.87" N., Longitude 137⁵0'8.15" W. Socony Mobil Oil of Canada, Ltd. 30 pp. + Appendices and Logs. DIAND Microfiche. MAIN SUBJECT: 0il and Gas OTHER SUBJECTS: Nil OTHER MAP SHEETS: Nil 23-0186 1161 6658 13759 RICHARDSON, R.C. 1972 Chevron SOBC WM E. Pine Creek YT 0-78. Well history report. Chevron Standard Ltd. 17 pp. + Appendices and Logs. DIAND Microfiche. MAIN SUBJECT: 011 and Gas OTHER SUBJECTS: Nil OTHER MAP SHEETS: Nil 23-0187 116I 6625 13646 ATKINSON, G.A. 1965 Well history report for Socony Mobil Western Minerals South Tuttle YT N-5, Latitude 66°24'51.2" N., Longitude W. 136⁰46'22.7". Socony Mobil Oil of Canada, Ltd. 43 pp. + Appendices and Logs. DIAND Microfiche. MAIN SUBJECT: Oil and Gas OTHER SUBJECTS: Nil OTHER MAP SHEETS: Nil 23-0188 1161 6607 13718 MEECH, M.W. 1968 Well history report for Canoe River East Chance, YT C-18, Yukon. Canoe River Exploration Ltd. 34 pp. + Appendices and Logs. DIAND Microfiche. MAIN SUBJECT: 0il and Gas OTHER SUBJECTS: Nil OTHER MAP SHEETS: Nil

23-0189 116I 6603 13747 RICHARDSON, R.C. SOBC WM E. Porcupine YT I-13. Well history report. 1971 Chevron Standard Ltd. 44 pp. + Tables and Logs. DIAND Microfiche. MAIN SUBJECT: 0il and Gas OTHER SUBJECTS: Nil OTHER MAP SHEETS: Nil . 23-0190 1161 6607 13748 RICHARDSON, R.C. 1972 Chevron Standard SOBC WM E. Procupine YT F-18. Well history report. Chevron Standard Ltd. 37 pp. + Tables, Appendices and Logs. DIAND Microfiche. MAIN SUBJECT: 0il and Gas OTHER SUBJECTS: Nil OTHER MAP SHEETS: Nil 23-0191 1161 6642 13720 RICHARDSON, R.C. Well history report, SOBC WM Shaeffer Ck. YT 0-22. 1971 Chevron Standard Ltd. 40 pp. + Appendices and Logs. DIAND Microfiche. MAIN SUBJECT: 0il and Gas OTHER SUBJECTS: Nil OTHER MAP SHEETS: Nil 23-0192 1161 6606 13756 ROGERS, J.W. 1963 Socony Mobil Western Minerals E. Porcupine R. YT K-56. Well history report, Mobil Oil of Canada Ltd. 6 pp. + Appendices and Logs. DIAND Microfiche. MAIN SUBJECT: 0il and Gas OTHER SUBJECTS: Nil OTHER MAP SHEETS: Nil 23-0193 1161 6610 13726 ATKINSON, G.A. Well history report for Socony Mobil Western Minerals West Parkin YT D-51, Latitude 66 10'8.5" N, Longitude 1965 137⁰26'4.5" W. Socony Mobil Oil of Canada Ltd. 18 pp. + Appendices and Logs. DIAND Microfiche. MAIN SUBJECT: Oil and Gas OTHER SUBJECTS: Nii OTHER MAP SHEETS: Nil

23-0194 1161 6602 13656 RICHARDSON, R.C. Chevron SOBC WM Birch YT E-53. Well history report. 1972 Chevron Standard Ltd. 26 pp. Appendices and Logs. DIAND Microfiche. MAIN SUBJECT: Oil and Gas OTHER SUBJECTS: Nil OTHER MAP SHEETS: Nil **23-0195** 116I 6612 13722 RICHARDSON, R.C. Chevron SOBC WM W. Parkin YT C-33. Well history re-1972 port. Chevron Standard Ltd. 25 pp. + Appendices and Logs. DIAND Microfiche. MAIN SUBJECT: Oil and Gas OTHER SUBJECTS: Nil OTHER MAP SHEETS: Nil 23-0196 105A 6008 12829 HUSAIN, M. 1968 Well history report, Scurry NV East Watson Lake G-79. Scurry Rainbow Oil Ltd. 62 pp. + Logs. DIAND Microfiche. MAIN SUBJECT: 0il and Gas OTHER SUBJECTS: Nil OTHER MAP SHEETS: Nil 23-0197 106K 6649 13355 SKELLY OIL OF CANADA LTD. 1973 Skelly-Getty Mobil Arctic Red YT C-60. Well history report. Skelly Oil of Canada Ltd. 53 pp. + Appendices and Logs. DIAND Microfiche. MAIN SUBJECT: 0il and Gas OTHER SUBJECTS: Nil OTHER MAP SHEETS: Nil 23-0198 1160 6704 13836 ATKINSON, G.A. 1964 Well history report for Socony Mobil Western Mingrals Molar YT P-34, Latitude 67⁰03'59", Longitude 138⁰36'. Socony Mobil Oil of Canada Ltd. 37 pp. + Appendices and Logs. DIAND Microfiche. MAIN SUBJECT: 0il and Gas OTHER SUBJECTS: Nil OTHER MAP SHEETS: Nil

23-0199 106E 6557 13429 RHODES, H.S. Wellsite report of Toltec Peel River YT N-77 Unit N, Section 77, Grid 6600 13415, 134⁰29'12.00" W.L. 1970 65⁰29'39.00" N.L. Well history. DIAND Microfiche. MAIN SUBJECT: 0il and Gas OTHER SUBJECTS: Nil OTHER MAP SHEETS: Nil 23-0200 116P 6705 13715 RICHARDSON, R.C. Chevron Standard WM Whitefish YT I-05. Well history 1972 report. Chevron Standard Ltd. 21 pp. + Appendices and Logs. DIAND Microfiche. MAIN SUBJECT: 0il and Gas OTHER SUBJECTS: Nil OTHER MAP SHEETS: Nil 23-0201 116P 6720 13653 MATKALUK, P.P. Well history report on stratigraphic test hole, Amerada 1960 et al Crown "YT-A" No. 1, Yukon Territory. Amerada Petroleum Corporation. 38 pp. + Appendices and Logs DIAND Microfiche. MAIN SUBJECT: 0il and Gas OTHER SUBJECTS: Nil OTHER MAP SHEETS: Nil 23-0202 116P 6710 13727 RICHARDSON, R.C. Chevron Standard WM Whitefish YT J-70. Well history 1973 report. Chevron Standard Ltd. 24 pp. + Appendices and Logs. DIAND Microfiche. MAIN SUBJECT: 0il and Gas OTHER SUBJECTS: Nil OTHER MAP SHEETS: Nil 23-0203 116P 6717 13754 RICHARDSON, R.C. Chevron SOBC Gulf Ridge YT F-48. Well history report. 1973 Chevron Standard Ltd. 28 pp. + Appendices and Logs. DIAND Microfiche. MAIN SUBJECT: Oil and Gas OTHER SUBJECTS: Nil OTHER MAP SHEETS: Nil

23-0204 116H 6559 13711 ATKINSON, G.A. Well history report for Socony Mobil Western Minerals Blackie # 1 YT M-59. Latitude 65⁰58'54.92", Longitude 1964 137⁰11'10.87". Socony Mobil Oil of Canada. 40 pp. + Tables and Logs. DIAND Microfiche. MAIN SUBJECT: 0il and Gas OTHER SUBJECTS: Nil OTHER MAP SHEETS: Nil 23-0205 116H 6546 13715 RICHARDSON, R.C. Well history report, SOBC Blackstone YT D-77, Unit D, Section 77, Grid $65^{\circ}50'$, $137^{\circ}00'$. The California 1963 Standard Company. 6 pp. + Appendices and Logs. DIAND Microfiche. MAIN SUBJECT: 0il and Gas OTHER SUBJECTS: Nil OTHER MAP SHEETS: Nil 23-0206 116H 6552 13743 RICHARDSON, R.C. 1972 Well history report, Chevron Imp. S. Chance YT D-63. Chevron Standard Limited. 29 pp. + Appendices, Tables and Logs. DIAND Microfiche. MAIN SUBJECT: 0il and Gas OTHER SUBJECTS: Nil OTHER MAP SHEETS: Nil 23-0207 116J 6606 13820 ATKINSON, G.A. 1964 Well history report for Socony Mobil Western Minerals Whitestone YT N-26. Latitude 65'05'59"N; Longitude 138°20'W. Socony Mobil Oil of Canada Ltd. 41 pp. + Tables, Appendices and Logs. DIAND Microfiche. MAIN SUBJECT: 0il and Gas OTHER SUBJECTS: Nil OTHER MAP SHEETS: Nil 23-0208 116J 6611 13842 ATKINSON, G.A. 1965 Well history report for Socony Mobil Western Minerals North_Cath YT B-62; Latitude N 66°11'13.5", Longitude W 138[°]41'53". Socony Mobil Oil of Canada, Ltd. 36 pp. + Appendices and Logs. DIAND Microfiche. MAIN SUBJECT: 011 and Gas OTHER SUBJECTS: Nil OTHER MAP SHEETS: Nil

23-0209 116K 6620 14006 TIFFIN, H.B., K.N. SOBKOWICH Inexco Husky et al Porcupine YT G-31, Kandik Basin, 1972 Yukon Territory. Well history report. Inexco Oil Company Ltd. 24 pp. + Appendices and Logs. DIAND Microfiche. MAIN SUBJECT: 0il and Gas OTHER SUBJECTS: Nil OTHER MAP SHEETS: Nil 23-0210 116J 6649 13808 PEEL PLATEAU EXPLORATION LTD. 1958 History log - Eagle Plains No. 1. DIAND 38-1-2-5. MAIN SUBJECT: 011 and Gas OTHER SUBJECTS: Nil OTHER MAP SHEETS: Nil 23-0211 116J 6649 13808 BLOCK, J.P. 1957 Continuous velocity log - Eagle Plains No. 1. Prepared by Seismograph Service Corporation of Canada for Peel Plateau Exploration Company Ltd. DIAND 579-11-3-14. MAIN SUBJECT: Oil and Gas OTHER SUBJECTS: Nil OTHER MAP SHEETS: Nil 23-0212 116J 6633 13825 FAIRBURN, C.D., et al. Well history report for Western Minerals N. Hope YT 1970 N-53, Yukon. Western Minerals Ltd. 72 pp. + Appendices and Logs. DIAND Microfiche. MAIN SUBJECT: 0il and Gas OTHER SUBJECTS: Nil OTHER MAP SHEETS: Nil 23-0213 116F 6555 14026 TURNER, D.J. 1970 INC Husky Amoco Black-Fly YT M-55 Summary Report. Prepared by Inexco Oil Company. 26 pp. + Tables and Logs. DIAND Microfiche. MAIN SUBJECT: Oil and Gas OTHER SUBJECTS: Nil OTHER MAP SHEETS: Nil

23-0214 116F 6548 14018 WILLIAMS, H.H., K.N. SOBKOWICH Well history report, Inexco et al Mallard YT 0-18, 1972 Kandik Basin, Yukon Territory. Inexco Oil Company, Ltd. 70 pp. + Appendices and Logs. DIAND Microfiche. MAIN SUBJECT: Oil and Gas OTHER SUBJECTS: Nil OTHER MAP SHEETS: Nil 23-0215 116G 6558 13825 CLARK, D.R. 1973 Murphy Mesa BP S. Whitestone YT N-58; Unit N, Section 58, Grid 66-00-138-15, Lat. 65⁰57'50"N, Long. 138°25'30"W, Yukon Territory. Well history report. Murphy Oil Company. 11 pp. + Appendices and Logs. DIAND Microfiche. MAIN SUBJECT: Oil and Gas OTHER SUBJECTS: Nil OTHER MAP SHEETS: Nil 23-0216 117D 6908 13844 IMPERIAL OIL ENTERPRISES LTD. IOE Spring River YT N-58; 69°10', 138°30'. Well 1971 history report. Imperial Oil Enterprises Ltd. 16 pp. + Appendices and Logs. DIAND Microfiche. MAIN SUBJECT: 0il and Gas OTHER SUBJECTS: Nil OTHER MAP SHEETS: Nil 23-0217 117D 6920 13857 JOHNSTON, C.G., H.W. LEIPER 1973 Well history report, Pacific Imp. et al Roland Bay YT L-41. Pacific Petroleums Ltd. 45 pp. + Appendices and Logs. DIAND Microfiche. MAIN SUBJECT: Oil and Gas OTHER SUBJECTS: Nil OTHER MAP SHEETS: Nil 23-0218 117A 6846 13727 IMPERIAL OIL ENTERPRISES LTD. IOE Blow River YT E-47. 68°50', 137°15'. Well history 1970 report. Imperial Oil Enterprises Ltd. 11 pp. + Appendices and Logs. DIAND Microfiche. MAIN SUBJECT: Oil and Gas OTHER SUBJECTS: Nil OTHER MAP SHEETS: Nil

23-0219 106L 6611 13419 SHELL CANADA LTD. Shell Peel River YT I-21. Well history report. Shell 1966 Canada Ltd. 39 pp. + Appendices and Logs. DIAND Microfiche. MAIN SUBJECT: 0il and Gas OTHER SUBJECTS: Nil OTHER MAP SHEETS: Nil 23-0220 106L 6631 13446 SHELL CANADA LTD. Well history report on Shell Peel R.YT L-1. Shell 1966 Canada Ltd. 52 pp. + Appendices and Logs. DIAND Microfiche. MAIN SUBJECT: 0il and Gas OTHER SUBJECTS: Nil OTHER MAP SHEETS: Nil 23-0221 106L 6619 13401 SHELL CANADA LTD. Shell Peel R. YT K-9. Well history report. Shell 1967 Canada Ltd. 25 pp. + Jables and Logs MAIN SUBJECT: 0il and Gas OTHER SUBJECTS: Nil OTHER MAP SHEETS: Nil 23-0222 106L 6635 13446 SHELL CANADA LTD. 1967 Well history report on Shell Peel R. YT B-6. Shell Canada Ltd. 33 pp. + Appendices and Logs. DIAND Microfiche. MAIN SUBJECT: 0il and Gas OTHER SUBJECTS: Nil OTHER MAP SHEETS: Nil 23-0223 106L 6638 13440 SHELL CANADA LTD. 1967 Well history report, Shell Peel R. YT H-59. Shell Canada Ltd. 29 pp. + Appendices and Logs. DIAND Microfiche. MAIN SUBJECT: Oil and Gas OTHER SUBJECTS: Nil OTHER MAP SHEETS: Nil

23-0224 106L 6626 13414 SHELL CANADA LTD. Shell Peel River YT K-76. Well history report. 1965 Shell Canada Ltd. 31 pp. + Appendices and Logs. DIAND Microfiche. MAIN SUBJECT: 0il and Gas OTHER SUBJECTS: Nil OTHER MAP SHEETS: Nil 23-0225 106L 6656 13452 JOHNSTON, C.G., et al. Pacific et al Peel YT F-37. Well history report. 1972 Pacific Petroleums Ltd. 55 pp. + Appendices and Logs. DIAND Microfiche. MAIN SUBJECT: 0il and Gas OTHER SUBJECTS: Nil OTHER MAP SHEETS: Nil 23-0226 106L 6651 13414 IMPERIAL OIL ENTERPRISES LTD. 1967 IOE Satah River YT G-72. Well history report. Imperial Oil Enterprises Ltd. 50 pp. + Appendices and Logs. DIAND Microfiche. MAIN SUBJECT: 011 and Gas OTHER SUBJECTS: Nil OTHER MAP SHEETS: Nil 23-0227 106L 6649 13518 SHELL CANADA LTD. Well history report on Shell Peel R. YT L-19. Shell 1966 Canada Ltd. 55 pp. + Logs and Appendices. DIAND Microfiche. MAIN SUBJECT: Oil and Gas OTHER SUBJECTS: Nil OTHER MAP SHEETS: Nil 23-0228 106L 6635 13446 SHELL CANADA LTD. 1967 Shell Peel R. YT B-6A. Well history report. Shell Canada Ltd. 28 pp. + Appendices and Logs. DIAND Microfiche. MAIN SUBJECT: Oil and Gas OTHER SUBJECTS: Nil OTHER MAP SHEETS: Nil

23-0229 106L 6631 13404 SHELL CANADA LTD. 1965 Shell Peel R. YT J-21. Well history report. Shell Canada Ltd. 41 pp. + Appendices and Logs. DIAND Microfiche. MAIN SUBJECT: 0il and Gas OTHER SUBJECT: Nil OTHER MAP SHEETS: Nil 23-0230 106F 6555 13303 HALKOW, F.J. 1969 Report on McDormott GCO Northrup Taylor Lake Y.T. K-15 located at Latitude 65°54'39"N & Longitude 133° 03'00"W in the Yukon Territory. Well history report. 54 pp. + Tables and Logs. DIAND Microfiche. MAIN SUBJECT: 0il and Gas OTHER SUBJECTS: Nil OTHER MAP SHEETS: Nil 23-0231 095C 6010 12408 PAN AMERICAN PETROLEUM CORPORATION Pan Am - Home Signal - CSP A-1 Kotaneelee P-50, Unit P, Section 50, Grid $60^{\circ}10'N$, 124 $^{\circ}00'W$., Yukon Terri-1964 tories, well history report. Pan American Petroleum Corporation. 72 pp. + Appendices and Logs. DIAND Microfiche. MAIN SUBJECT: 0il and Gas OTHER SUBJECTS: Nil OTHER MAP SHEETS: Nil 23-0232 095C 6007 12404 CANADA SOUTHERN PETROLEUM LTD. Canada Southern et a] N. Beaver R. YT I-27; Unit I, 1964 Section 27, Grid 124⁰00'00" W., 60⁰10'00"N., Yukon Territory. Well history report. Canada Southern Petroleum Ltd. 61 pp. + Appendices and Logs. DIAND Microfiche. MAIN SUBJECT: 0il and Gas OTHER SUBJECTS: Nil OTHER MAP SHEETS: Nil 23-0233 095C 6000 12416 GREER, N., A.F. HOLAN Revised well history report, Pan Am Beaver YT G-01, Unit G, Section 1, Grid 60[°]10'N, 124[°]15'W., Yukon 1969 Territory. Amoco Canada Petroleum Company Ltd. 10 pp. + Appendices, Letters, Logs. DIAND Microfiche. MAIN SUBJECT: 011 and Gas OTHER SUBJECTS: Nil OTHER MAP SHEETS: Nil

23-0234 095C 6019 12426 LIESEMER, W.M., A.F. HOLAN Well history report, Pan Am Shell Merrill YT L-60 Unit L, Sect. 60, Grid 60[°]20'N, 124[°]15'W, Yukon 1969 Territories. Pan American Petroleum Corporation. 7 pp. + Appendices and Logs. DIAND Microfiche. MAIN SUBJECT: Oil and Gas OTHER SUBJECTS: Nil OTHER MAP SHEETS: Nil 23-0235 095C 6002 12501 RICHARDSON, R.C. SOBC Shell Beavercrow YT K-2, Unit K, Section 2, Grid $60^{\circ}10^{\circ}$, 125°00'. Well history report. The 1963 California Standard Company. 6 pp. + Appendices and Logs. DIAND Microfiche. MAIN SUBJECT: Oil and Gas OTHER SUBJECTS: Nil OTHER MAP SHEETS: Nil 23-0236 095C 6005 12518 BLUEMONT RESOURCES LTD. 1972 Well history report, Bluemont et al Beavercrow YT B-16. Bluemont Resources Ltd. Appendices and Charts (only). DIAND Microfiche. MAIN SUBJECT: Oil and Gas OTHER SUBJECTS: Nil OTHER MAP SHEETS: Nil 23-0237 095C 6005 12518 HOLMBERG, H.B. Well history report, Gulf et al West Beavercrow YT 0-15, 60°04'58.983" North Latitude, 125°17'43.959" 1970 West Longitude. Gulf Oil Canada Ltd. 7 pp. + Appendices and Logs. DIAND Microfiche. MAIN SUBJECT: 0il and Gas OTHER SUBJECTS: Nil OTHER MAP SHEETS: Nil 23-0238 106E 6600 13500 STELCK, C.R., et al. Final geological report on "The Upper Peel River area" 1944 Yukon Territory, (Canada). Canol Project, Imperial Oil Ltd. Assignment No. 23. Unpublished. MAIN SUBJECT: 011 and Gas OTHER SUBJECTS: Bedrock Geology/Quaternary Geoscience/ Transportation/Vegetation OTHER MAP SHEETS: 106K 106L 116H

23-0239 1161 6608 13732 MEECH, M.W. 1959 Exploratory deep test - Chance No. 1. Eagle Plains -Yukon Territory. Peel Plateau Exploration Ltd., Western Minerals Ltd. 7 pp. + Appendices. DIAND Microfiche. MAIN SUBJECT: 0il and Gas OTHER SUBJECTS: Nil OTHER MAP SHEETS: Nil 23-0240 105C 6316 13000 IMPERIAL OIL LTD. 1943 Canol Project: Summary of geological operations prepared for Brigadier General Warsham. Imperial 0il Ltd. MAIN SUBJECT: 0il and Gas OTHER SUBJECTS: Nil OTHER MAP SHEETS: 105D 105F 105J 105K 1050 23-0241 095C 6200 12600 BRADY, W.B. 1968 Middle Devonian outcrop study - Southern Yukon and Northwest Territories -- re-interpreted. 7 pp. + Maps. DIAND 688-1-1-1. MAIN SUBJECT: 0il and Gas OTHER SUBJECTS: Bedrock Geology OTHER MAP SHEETS: 095D 095E 23-0242 095B 6100 12200 BULLOCK, D. BRUCE & ASSOCIATES LTD. Middle Devonian outcrop study, Southern Yukon and 1961 N.W.T. 29 pp. + Appendices and Regional Porosity Maps. DIAND 352-1-1-13. MAIN SUBJECT: 011 and Gas OTHER SUBJECT: Bedrock Geology OTHER MAP SHEETS: 095C 23-0243 106E 6700 13200 CAMPBELL, D.L., J.C. SPROULE 1957 Preliminary geological reconnaissance report, Lower Mackenzie Plain area, N.W.T. Prepared by J.C. Sproule & Associates for Glacier Exploration Ltd. 31 pp. + Appendix and Maps. DIAND 530-1-6-1. MAIN SUBJECT: 0il and Gas OTHER SUBJECTS: Bedrock Geology/Quaternary Geoscience/Vegetation OTHER MAP SHEETS: 106F 106K 106L 116H 116I

23-0244 106E 6940 14100 CAMPBELL, W.G. The search for oil in the Yukon Territory. Canadian 1961 Geographical Journal 63(4):120-129. MAIN SUBJECT: 0il and Gas OTHER SUBJECTS: Hydrology/Bedrock Geology/ Quaternary Geoscience OTHER MAP SHEETS: 106F 106K 106L 116F 116G 116H 116I 116J 116K 116N 1160 116P 117A 117B 117C 117D 23-0245 ALL 6940 14100 CANADA, DEPARTMENT OF INDIAN AFFAIRS AND NORTHERN DEVELOPMENT Schedule of wells, 1920-1963, 1965, 1966, 1967, 1968, n.d. 1969, 1970. Schedules No. 1-10. Ottawa, Queen's Printer. MAIN SUBJECT: 0il and Gas OTHER SUBJECTS: Nil OTHER MAP SHEETS: ALL 23-0246 ALL 6940 14100 CANADA, DEPARTMENT OF INDIAN AFFAIRS AND NORTHERN DEVELOPMENT North of 60 - Schedule of wells (11th) 1921-1971. 1973 Northwest Territories and Yukon Territory. Oil and Gas Section, Oil and Mineral Division, Northern Economic Development Branch, Dept. of Indian Affairs and Northern Development, Pub. No. QS 1214-EE-A-1. MAIN SUBJECT: 0il and Gas OTHER SUBJECTS: Nil OTHER MAP SHEETS: ALL 23-0247 ALL 6940 14100 CANADA, DEPARTMENT OF INDIAN AFFAIRS AND NORTHERN DEVELOPMENT North of 60 - Schedule of wells (12th) 1970-1972 -1973 Northwest Territories and Yukon Territory. Oil and Gas Section, Oil and Mineral Division, Northern Economic Development Branch, Dept. of Indian Affiars and Northern Development, Publication No. QS 1509-000-EE-A1. MAIN SUBJECT: 011 and Gas OTHER SUBJECTS: Nil OTHER MAP SHEETS: ALL

23-0248 ALL 6940 14100

CANADA, DEPARTMENT OF INDIAN AFFAIRS AND NORTHERN DEVELOPMENT 1974 North of 60 - Schedule of wells (13th) - 1971-1973 -

Northwest Territories and Yukon Territory. Oil and Gas Section, Oil and Minerals Division, Northern Natural Resources and Environment Branch, Dept. of Indian Affairs and Northern Development, Publication No. QS 1509-00-EE-A2. MAIN SUBJECT: Oil and Gas OTHER SUBJECTS: Nil OTHER MAP SHEETS: ALL

23-0249 ALL 6940 14100

CANADA, DEPARTMENT OF INDIAN AFFAIRS AND NORTHERN DEVELOPMENT

1975 North of 60 - Schedule of wells (14th) 1972-1974 -Northwest Territories and Yukon Territory. Oil and Gas Section, Oil and Minerals Divison, Northern Natural Resources and Environment Branch, Dept. of Indian Affairs and Northern Development. Publication No. QS-8010-000-EE-A1. MAIN SUBJECT: Oil and Gas OTHER SUBJECTS: Nil OTHER SUBJECTS: Nil

OTHER MAP SHEETS: ALL

23-0250 106E 6940 14100

CANADA, NORTHERN ECONOMIC DEVELOPMENT BRANCH AND MPS ASSOCI-ATES LTD.

1973 Relevant aspects of pipeline construction and operation in the Territories and impact on local petroleum resources. Regional impact of a northern gas pipeline, Volumes 1 and 2. Prepared by Canada, Dept. of Indian Affairs and Northern Development, Northern Economic Development Branch and MPS Associates Ltd. Environmental-Social Committee, Northern Pipelines, Task Force on Northern Oil Development, Report No. 73-28 and 73-29, Ottawa. MAIN SUBJECT: Oil and Gas OTHER SUBJECTS; Transportation

OTHER MAP SHEETS: 106F 106K 106L 116I 116J 116K 116N 1160 116P 117A 117B 117C 117D

23-0251 106L 6700 13426

PENTLAND, A.G., A.R. ALLEN

1957 Geological report on Permit 1381, Peel Plateau area, N.W.T. Prepared by Pentland and Allen Petroleum Consultants Ltd. for John Graham. DIAND 550-1-2-1. MAIN SUBJECT: 0il and Gas OTHER SUBJECTS: Bedrock Geology OTHER MAP SHEETS: Nil 23-0252 095C 6825 14030 CANADA, NORTHERN NATURAL RESOURCES AND ENVIRONMENT BRANCH 1973 North of 60 - Oil and gas resources in the Yukon Territory. Dept. of Indian Affairs and Northern Development, Northern Natural Resources and Environment Branch, Ottawa. MAIN SUBJECT: 011 and Gas OTHER SUBJECTS: Nil OTHER MAP SHEETS: 106E 116F 116K 116N 1160 117A 117B 23-0253 106E 6940 14100 CANADA, NORTHERN ECONOMIC DEVELOPMENT BRANCH, AND MPS ASSOCI-ATES LTD. 1974 Analysis of overall Territorial impact of a through gas pipeline. In Regional impact of a northern gas pipeline, Vol. 7. Prepared by Dept. of Indian Affairs and Northern Development, Northern Economic Development Branch, and MPS Associates Ltd. Environmental-Social Committee, Northern Pipelines, Task Force on Northern Oil Development, Report No. 73-34, Ottawa. MAIN SUBJECT: Oil and Gas OTHER SUBJECTS: Nil OTHER MAP SHEETS: 106K 106L 116I 116J 116K 116N 1160 116P 117A 117B 117C 117D 23-0254 095C 6940 14100 CANADA, DEPARTMENT OF INDIAN AFFAIRS AND NORTHERN DEVELOPMENT 1975 North of 60 - Oil and gas statistical report No. 2: 1921-1972. Oil and Gas Land and Exploration Section, Oil and Minerals Division, Northern Natural Resources and Environment Branch, Dept. of Indian Affairs and Northern Development, Publication No. QS-8022-000-BB-Al. Edition 2. MAIN SUBJECT: 0il and Gas OTHER SUBJECTS: Nil OTHER MAP SHEETS: Nil 23-0255 ALL 6940 14100 CANADA, DEPARTMENT OF INDIAN AFFAIRS AND NORTHERN DEVELOPMENT 1975 North of 60 - Oil and gas activities, 1974. Oil and Gas Land and Exploration Section, Oil and Minerals Section, Northern Natural Resources and Environment Branch, Dept. of Indian Affairs and Northern Development, Publication No. QA-8041-000-EE-Al, Ottawa. 11th Edition. 81 pp. MAIN SUBJECT: 011 and Gas OTHER SUBJECTS: Nil OTHER MAP SHEETS: ALL

23-0256 ALL 6940 14100 CANADA, LAWS, REGULATIONS, ETC. 1961 Canada oil and gas land regulations, Yukon Territory and Northwest Territories. Statuatory Orders and Regulations 1961, No. 253. Minister of Northern Affairs and Natural Resources, Ottawa. 33 pp. Also published In Canada Gazette 95(12, Pt. 2), June 28, 1961. MAIN SUBJECT: 0il and Gas OTHER SUBJECTS: Nil OTHER MAP SHEETS: ALL 23-0257 106E 6940 14100 CANADA, MINISTER OF INDIAN AFFAIRS AND NORTHERN DEVELOPMENT; MINISTER OF ENERGY, MINES AND RESOURCES; MINISTER OF THE ENVIRONMENT 1972 Report on research under the Environmental-Social Program, Northern Pipelines. Environmental-Social Committee, Northern Pipelines, Task Force on Northern Oil Development, Report No. 72-1, Ottawa. MAIN SUBJECT: Oil and Gas OTHER SUBJECTS: Hydrology/Quaternary Geoscience/ Forestry/Fisheries Resources/ Ungulates/Furbearers and Large Carnivores OTHER MAP SHEETS: 106K 106L 116I 116J 116K 116N 1160 116P 117A 117B 117C 117D 23-0258 116J 6649 13808 CANADIAN STRATIGRAPHIC SERVICE LTD. Lithology log - Peel Plateau Eagle Plain #1, Log No. -1959 NWT - 7. Calgary, Alberta. MAIN SUBJECT: 0il and Gas OTHER SUBJECTS: Bedrock Geology OTHER MAP SHEETS: Nil 23-0259 116I 6608 13732 CANADIAN STRATIGRAPHIC SERVICE LTD. 1962 Lithology log - Western Minerals Chance #1, Log No. -NWT - 75. Calgary, Alberta. MAIN SUBJECT: Oil and Gas OTHER SUBJECTS: Bedrock Geology OTHER MAP SHEETS: Nil

23-0260 116P 6720 13653 CANADIAN STRATIGRAPHIC SERVICE LTD. Lithology log - Amerada et al Crown Bell River 1963 "YT-A" #1, Log No. - NWT - 84. Calgary, Alta. MAIN SUBJECT: 011 and Gas OTHER SUBJECTS: Bedrock Geology OTHER MAP SHEETS: Nil 23-0261 116H 6546 13715 CANADIAN STRATIGRAPHIC SERVICE LTD. Lithology log - SOBC Blackstone YT D-77. Log No. 1964 NWT - 91. Calgary, Alberta MAIN SUBJECT: 011 and Gas OTHER SUBJECTS: Bedrock Geology OTHER MAP SHEETS: Nil 23-0262 1161 6606 13756 CANADIAN STRATIGRAPHIC SERVICE LTD. 1966 Lithology log - Socony Mobil Western Minerals E. Porcupine R. YT K-56. Log No. NWT - 106. Calgary, Alta. MAIN SUBJECT: 0il and Gas OTHER SUBJECTS: Bedrock Geology OTHER MAP SHEETS: Nil 23-0263 116H 6559 13711 CANADIAN STRATIGRAPHIC SERVICE LTD. Lithology log - Socony Mobil Western Minerals Blackie, 1966 YT M-59. Log No. - NWT - 113. Calgary, Alberta MAIN SUBJECT: 0il and Gas OTHER SUBJECTS: Bedrock Geology OTHER MAP SHEETS: Nil 23-0264 116J 6606 13820 CANADIAN STRATIGRAPHIC SERVICE LTD. 1966 Lithology log - Socony Mobil Western Minerals Whitestone YT N-26. Log No. NWT - 117. Calgary, Alta. MAIN SUBJECT: 0il and Gas OTHER SUBJECTS: Bedrock Geology OTHER MAP SHEETS: 116K

23-0265 1160 6704 13836 CANADIAN STRATIGRAPHIC SERVICE LTD. Lithology log - Socony Mobil Western Minerals Molar YT P-34. Log. No. NWT - 118. Calgary, Alberta 1967 MAIN SUBJECT: 011 and Gas OTHER SUBJECT: Bedrock Geology OTHER MAP SHEETS: Nil 23-0266 1161 6607 13731 CANADIAN STRATIGRAPHIC SERVICE LTD. Lithology log - Socony Mobil Western Minerals Chance YT G-8. Log No. NWT - 125. Calgary, Alta. 1967 MAIN SUBJECT: 011 and Gas OTHER SUBJECTS: Bedrock Geology OTHER MAP SHEETS: Nil 23-0267 1161 6610 13726 CANADIAN STRATIGRAPHIC SERVICE LTD. 1968 Lithology log - Socony Mobil Western Minerals W. Parkin YT D-51. Log No. NWT - 127. Calgary, Alta. MAIN SUBJECT: 011 and Gas OTHER SUBJECTS: Bedrock Geology OTHER MAP SHEETS: Nil 23-0268 106L 6631 13405 CANADIAN STRATIGRAPHIC SERVICE LTD. 1967 Lithology log - Shell Peel R. YT. J-21. Log No. NWT - 128. Calgary, Alta. MAIN SUBJECT: 0il and Gas OTHER SUBJECTS: Bedrock Geolgoy OTHER MAP SHEETS: Nil 23-0269 1161 6633 13750 CANADIAN STRATIGRAPHIC SERVICE LTD. 1967 Lithology log - Socony Mobil Western Minerals Ellen YT C-24. Log. No. NWT - 129. Calgary, Alta. MAIN SUBJECT: 0il and Gas OTHER SUBJECTS: Bedrock Geology OTHER MAP SHEETS: Nil 23-0270 1161 6603 13651 CANADIAN STRATIGRAPHIC SERVICE LTD. Lithology log - Socony Mobil Western Mineral Birch 1968 YT B-34. Log No. NWT - 132. Calgary, Alta. MAIN SUBJECT: 0il and Gas OTHER SUBJECTS: Bedrock Geology OTHER MAP SHEETS: Nil

23-0271 106L 6631 13446 CANADIAN STRATIGRAPHIC SERVICE LTD. Lithology log - Shell Peel R. YT. L-1. Log No. 1968 NWT - 142. Calgary, Alta. MAIN SUBJECT: Oil and Gas OTHER SUBJECTS: Bedrock Geology OTHER MAP SHEETS: Nil 23-0272 106L 6611 13419 CANADIAN STRATIGRAPHIC SERVICE LTD. Lithology log - Shell Peel R. YT 1-21. Log No. 1968 NWT - 148. Calgary, Alta. MAIN SUBJECTS: Oil and Gas OTHER SUBJECTS: Bedrock Geology OTHER MAP SHEETS: Nil 23-0273 116J 6611 13842 CANADIAN STRATIGRAPHIC SERVICE LTD. 1968 Lithology log - Socony Mobil Western Minerals N. Catherine, YT B-62. Log No. NWT - 165. Calgary, Alta. MAIN SUBJECT: Oil and Gas OTHER SUBJECTS: Bedrock Geology OTHER MAP SHEETS: Nil 23-0274 1161 6625 13646 CANADIAN STRATIGRAPHIC SERVICE LTD. 1968 Lithology log - Socony Mobil Western Minerals S. Tuttle YT N-5. Log No. NWT - 166. Calgary, Alta. MAIN SUBJECT: Oil and Gas OTHER SUBJECTS: Bedrock Geology OTHER MAP SHEETS: Nil 23-0275 106L 6626 13414 CANADIAN STRATIGRAPHIC SERVICE LTD. Lithology log - Shell Peel R. YT K-76. Log No. 1969 NWT - 167. Calgary, Alta. MAIN SUBJECT: Oil and Gas OTHER SUBJECTS: Bedrock Geology OTHER MAP SHEETS: Nil 23-0276 106L 6649 13518 CANADIAN STRATIGRAPHIC SERVICE LTD. Lithology log - Shell Peel R. YT L-19. Log No. 1969 NWT - 168. Calgary, Alta. MAIN SUBJECT: 0il and Gas OTHER SUBJECTS: Bedrock Geology OTHER MAP SHEETS: Nil

23-0277 106L 6651 13414 CANADIAN STRATIGRAPHIC SERVICE LTD. Lithology log - IOE Satah River YT G-72. Log No. 1969 NWT - 193. Calgary, Alberta. MAIN SUBJECT: 0il and Gas OTHER SUBJECTS: Bedrock Geology OTHER MAP SHEETS: Nil 23-0278 106L 6638 13440 CANADIAN STRATIGRAPHIC SERVICE LTD. Lithology log - Shell Peel R. YT H-59. Log No. 1969 NWT - 207. Calgary Alta. MAIN SUBJECT: 011 and Gas OTHER SUBJECTS: Bedrock Geology OTHER MAP SHEETS: Nil 23-0279 106L 6635 13446 CANADIAN STRATIGRAPHIC SERVICE LTD. 1969 Lithology log - Shell Peel R. YT B-6A. Log No. NWT - 208. Calgary, Alta. MAIN SUBJECT: 0il and Gas OTHER SUBJECTS: Bedrock Geology OTHER MAP SHEETS: Nil 23-0280 106L 6619 13401 CANADIAN STRATIGHAPHIC SERVICE LTD. 1969 Lithology log - Shell Peel R. YT K-9. Log No. NWT - 209. Calgary, Alta. MAIN SUBJECT: Oil and Gas OTHER SUBJECTS: Bedrock Geology OTHER MAP SHEETS: Nil 23-0281 1161 6609 13732 CANADIAN STRATIGRAPHIC SERVICE LTD. Lithology log - Canoe River Chance YT J-19. Log No. 1970 NWT - 240. Calgary, Alta. MAIN SUBJECT: Oil and Gas OTHER SUBJECTS: Bedrock Geology OTHER MAP SHEETS: Nil 23-0282 1161 6607 13718 CANADIAN STRATIGRAPHIC SERVICE LTD. Lithology log - Canoe River East Chance YT C-18. Log No. NWT - 242. Calgary, Alta. 1970 MAIN SUBJECT: Oil and Gas OTHER SUBJECTS: Bedrock Geology OTHER MAP SHEETS: Nil

23-0283 106F 6555 13303 CANADIAN STRATIGRAPHIC SERVICE LTD. Lithology log - McDermott Taylor Lake YT K-15. Log 1971 No. NWT - 288. Calgary, Alta MAIN SUBJECT: Oil and Gas OTHER SUBJECTS: Bedrock Geology OTHER MAP SHEETS: Nil 23-0284 116F 6545 14026 CANADIAN STRATIGRAPHIC SERVICE LTD. 1972 Lithology log - INC Black-fly YT M-55. Log No. NWT - 340. Calgary, Alta. MAIN SUBJECT: 0il and Gas OTHER SUBJECTS: Bedrock Geology OTHER MAP SHEETS: Nil 23-0285 116J 6633 13825 CANADIAN STRATIGRAPHIC SERVICE LTD. 1973 Lithology log - Western Minerals N Hope YT N-53. Log No. NWT - 356. Calgary, Alta. MAIN SUBJECT: 0il and Gas OTHER SUBJECTS: Bedrock Geology OTHER MAP SHEETS: Nil 23-0286 117A 6846 13728 CANADIAN STRATIGRAPHIC SERVICE LTD. Lithology log - IOE Blow River YT E-47. Log No. 1973 NWT - 360. Calgary, Alta. MAIN SUBJECT: 011 and Gas OTHER SUBJECTS: Bedrock Geology OTHER MAP SHEETS: Nil 23-0287 1161 6642 13720 CANADIAN STRATIGRAPHIC SERVICE LTD. Lithology log - SOBC Shaeffer CK YT 0-22. Log No. 1974 NWT - 403 and 403 CS. Calgary, Alta. MAIN SUBJECT: 0il and Gas OTHER SUBJECTS: Bedrock Geology OTHER MAP SHEETS: Nil 23-0288 117D 6908 13844 CANADIAN STRATIGRAPHIC SERVICE LTD. Lithology log - IOE - Spring River YT N-58. Log No. NWT - 404. Calgary, Alta. 1974 MAIN SUBJECT: 011 and Gas OTHER SUBJECTS: Bedrock Geology - OTHER MAP SHEETS: Nil

23-0289 1161 6603 13747 CANADIAN STRATIGRAPHIC SERVICE LTD. Lithology log - SOBC East Porcupine YT I-13. Log No. NWT - 407. Calgary, Alta. MAIN SUBJECT: Oil and Gas 1974 OTHER SUBJECTS: Bedrock Geology OTHER MAP SHEETS: Nil 23-0290 1161 6612 13722 CANADIAN STRATIGRAPHIC SERVICE LTD. Lithology log - Chevron W. Parkin YT C-33. Log No. NWT - 422. Calgary, Alta. 1974 MAIN SUBJECT: 011 and Gas OTHER SUBJECTS: Bedrock Geology OTHER MAP SHEETS: Nil 23-0291 1161 6658 13759 CANADIAN STRATIGRAPHIC SERVICE LTD. 1974 Lithology log - Chevron E. Pine Creek YT 0-78. Log No. NWT - 427. Calgary, Alta. MAIN SUBJECT: Oil and Gas OTHER SUBJECTS: Bedrock Geology OTHER MAP SHEETS: Nil 23-0292 1161 6602 13656 CANADIAN STRATIGRAPHIC SERVICE LTD. Lithology log - Chevron Birch YT E-53. Log No. 1974 NWT - 436. Calgary, Alta. MAIN SUBJECT: 0il and Gas OTHER SUBJECTS: Bedrock Geology OTHER MAP SHEETS: Nil 23-0293 116H 6552 13743 CANADIAN STRATIGRAPHIC SERVICE LTD. 1974 Lithology log - Chevron S. Chance YT D-63. Log No. NWT - 440. Calgary, Alta. MAIN SUBJECT: Oil and Gas OTHER SUBJECTS: Bedrock Geology OTHER MAP SHEETS: Nil 23-0294 106K 6649 13355 CANADIAN STRATIGRAPHIC SERVICE LTD. Lithology log - Skelly Arctic Red YT C-60. Log No. NWT - 443. Calgary, Alta. 1974 MAIN SUBJECT: Oil and Gas OTHER SUBJECTS: Bedrock Geology OTHER MAP SHEETS: Nil

23-0295 106L 6656 13452 CANADIAN STRATIGRAPHIC SERVICE LTD. 1974 Lithology log - Pacific Peel YT F-37. Log No. NWT - 445 . Calgary, Alta. MAIN SUBJECT: 011 and Gas OTHER SUBJECTS: Bedrock Geology OTHER MAP SHEETS: Nil 23-0296 1161 6607 13748 CANADIAN STRATIGRAPHIC SERVICE LTD. 1975 Lithology log - Chevron E. Porcupine YT F-18. Log No. NWT - 449. Calgary, Alta. MAIN SUBJECT: Oil and Gas OTHER SUBJECTS: Bedrock Geology OTHER MAP SHEETS: Nil 23-0297 1161 6620 13713 CANADIAN STRATIGRAPHIC SERVICE LTD. 1975 Lithology log - Chevron N. Parkin YT D-61. Log No. NWT - 453 and 453 CS (Core Study). Calgary, Alta. MAIN SUBJECT: 0il and Gas OTHER SUBJECTS: Bedrock Geology OTHER MAP SHEETS: Nil 23-0298 116P 6705 13715 CANADIAN STRATIGRAPHIC SERVICE LTD. Lithology log - Chevron Whitefish YT I-05. Log No. 1975 NWT - 455. Calgary, Alta. MAIN SUBJECT: 0il and Gas OTHER SUBJECTS: Bedrock Geology OTHER MAP SHEETS: Nil 23-0299 116K 6620 14006 CANADIAN STRATIGRAPHIC SERVICE LTD. Lithology log - Inexco Porcupine YT G-31. Log No. 1975 NWT 456. Calgary, Alta. MAIN SUBJECT: Oil and Gas OTHER SUBJECTS: Bedrock Geology OTHER MAP SHEETS: Nil 23-0300 116F 6548 14018 CANADIAN STRATIGRAPHIC SERVICE LTD. 1975 Lithology log - Inexco Mallard YT 0-18. Log No. NWT - 464. Calgary, Alta. MAIN SUBJECT: Oil and Gas OTHER SUBJECTS: Bedrock Geology OTHER MAP SHEETS: Nil

23-0301 116G 6558 13825 CANADIAN STRATIGRAPHIC SERVICE LTD. 1975 Lithology log - Murphy South Whitestone YT N-58. Log No. NWT - 482. Calgary, Alta. MAIN SUBJECT: 0il and Gas OTHER SUBJECTS: Bedrock Geology OTHER MAP SHEETS: Nil 23-0302 106F 6541 13308 CANADIAN STRATIGRAPHIC SERVICE LTD. 1976 Lithology log - Amoco B-1 Cranswick YT A-42. Log No. NWT - 492. Calgary, Alta. MAIN SUBJECT: 011 and Gas OTHER SUBJECTS: Bedrock Geology OTHER MAP SHEETS: Nil 23-0303 116P 6717 13754 CANADIAN STRATIGRAPHIC SERVICE LTD. 1976 Lithology log - Chevron Ridge YT F-48. Log No. NWT - 493. Calgary, Alta. MAIN SUBJECT: 0il and Gas OTHER SUBJECTS: Bedrock Geology OTHER MAP SHEETS: Nil 23-0304 116P 6710 13727 CANADIAN STRATIGRAPHIC SERVICE LTD. 1976 Lithology log - Chevron Whitefish YT J-70. Log No. NWT - 497. Calgary, Alta. MAIN SUBJECT: 0il and Gas OTHER SUBJECTS: Bedrock Geology OTHER MAP SHEETS: Nil 23-0305 117D 6921 13857 CANADIAN STRATIGRAPHIC SERVICE LTD. 1976 Lithology log - Pacific Roland Bay YT L-41. Log No. D-NWT - 500. Calgary, Alta. MAIN SUBJECT: 0il and Gas OTHER SUBJECTS: Bedrock Geology OTHER MAP SHEETS: Nil 23-0306 095C 6200 12600 de WIT, R., et al. 1973 Tathlina area, southern District of Mackenzie. Pages 187-212 In McCrossan, R.G. (Ed.). The future petroleum provinces of Canada - their geology and potential. Canadian Society of Petroleum Geologists, Memoir No. 1. MAIN SUBJECT: 0il and Gas OTHER SUBJECTS: Bedrock Geology OTHER MAP SHEETS: 095D 095E

```
23-0307 106E 6700 13400
GEOPHOTO SERVICES LTD.
1962
       Summary memorandum report, photogrammetric structural
       evaluation, Eagle Plain area, Yukon Territory. Pre-
       pared for Shell Oil Company of Canada Ltd. 16 pp. +
       Regional, Structural Maps and Sections. DIAND 37-2-
       2-41.
       MAIN SUBJECT: 0il and Gas
       OTHER SUBJECTS: Bedrock Geology
       OTHER MAP SHEETS: 106L 116G 116H 116I 116J
23-0308
VOID
23-0309 ALL 6940 14100
HENDERSON, G.G.L.
1972
       Impact of oil and gas on the development of the Yukon.
       Prepared by Chevron Standard Oil Ltd., Calgary. Pages
       18-20 In Fourth Northern Resources Conference Proceed-
       ings, held in Whitehorse, Yukon, April 5,6,7, 1972.
       MAIN SUBJECT: 0il and Gas
       OTHER SUBJECTS: Nil
       OTHER MAP SHEETS: ALL
23-0310 1166 6540 13700
WALPER, J.L.
1960
       Progress report on the geological investigation of
       Placid Oil Company's Yukon Permit areas. Prepared
       by D. Bruce Bullock & Associates Ltd. for Placid
       Oil Company. 12 pp. DIAND 331-1-2-4.
       MAIN SUBJECT: 0il and Gas
       OTHER SUBJECTS: Bedrock Geology/Quaternary Geo-
                        science
       OTHER MAP SHEETS: 116H
23-0311 117A 6940 14100
KNIPPING, H.D.
1956
       Summary of geological reconnaissance, North Yukon
       and Lower Mackenzie River area. The British
       American Oil Company Ltd. 10 pp. + Map. DIAND
       2-1-3-9.
       MAIN SUBJECT: Oil and Gas
       OTHER SUBJECTS: Bedrock Geology
       OTHER MAP SHEETS: 117C 117D
```

23-0312 105C 6300 13600 KOCH, N.G. 1973 The central Cordilleran region. Pages 37-71 In McCrossan, R.G. (Ed.). The future petroleum provinces of Canada - their geology and potential. Canadian Society of Petroleum Geologists, Memoir No. 1. MAIN SUBJECT: Oil and Gas OTHER SUBJECTS: Bedrock Geology OTHER MAP SHEETS: 105D 105E 105F 105L 115H 115I 23-0313 106E 6830 13600 KUNST, H. 1973 Peel Plateau. Pages 245-274 In McCrossan, R.G. (Ed.). The future petroleum provinces of Canada - their geology and potential. Canadian Society of Petroleum Geologists, Memoir No. 1. MAIN SUBJECT: Oil and Gas OTHER SUBJECTS: Bedrock Geology/Quaternary Geoscience OTHER MAP SHEETS: 106F 106K 106L 116H 116I 116P 117A 23-0314 095C 6100 12400 LANDES, R.W. 1955 Progress report, 14th May, 1953 to 14th March, 1955, Yukon and Northwest Territories, Petroleum and Natural Gas Permits No. 750, 751, 752, 753, 754, 755, 756, 757. Imperial Oil Limited. 7 pp. + Appendices. DIAND Library, Calgary. MAIN SUBJECT: Oil and Gas OTHER SUBJECTS: Bedrock Geology OTHER MAP SHEETS: 095D 23-0315 095C 6100 12200 LAW, J. 1971 Regional Devonian geology and oil and gas possibilities, Upper Mackenzie River area. Bull. Can. Pet. Geol. 19(2):437-486. MAIN SUBJECT: Oil and Gas OTHER SUBJECTS: Bedrock Geology OTHER MAP SHEETS: 095D

23-0316 116N 6825 14030 LAWRENCE, J.R. Old Crow Basin. Pages 307-314 In McCrossan, R.G. 1974 The future petroleum provinces of Canada -(Ed.). their geology and potential. Canadian Society of Petroleum Geologists, Memoir No. 1. MAIN SUBJECT: 011 and Gas OTHER SUBJECTS: Bedrock Geology OTHER MAP SHEETS: 1160 117A 117B 23-0317 106B 7000 14100 LERAND, M.M. 1973 Geology and petroleum potential of the Beaufort Sea Petroleum province. Pages 315-386 In McCrossan, R.G. (Ed.). The future petroleum provinces of Canada their geology and potential. Canadian Society of Petroleum Geologists, Memoir No. 1. MAIN SUBJECT: 0il and Gas OTHER SUBJECTS: Bedrock Geology 106C 106D 106E 106F 106K 106L OTHER MAP SHEETS: 116A 116B 116C 116F 116G 116H 116I 116J 116K 116N 1160 116P 117A 117B 117C 117D 23-0318 0958 6100 12200 LICHTENBELT, J. Middle Devonian geology of the Southern Northwest 1967 Territories, Canada. Volumes I and II. Prepared for Teck Corporation Ltd., Midwest Oil Corp. and Supertest Investments and Petroleum Ltd. 128 pp. + Maps. MAIN SUBJECT: Oil and Gas OTHER SUBJECTS: Bedrock Geology OTHER MAP SHEETS: 095C 23-0319 1166 6800 13627 McCASLIN, J.C. 1972 New hopes on Canada's Eagle Plains. Oil and Gas Journal 70(13):171. MAIN SUBJECT: 0il and Gas OTHER SUBJECTS: Nil OTHER MAP SHEETS: 116H 116I 116J 1160 116P

23-0320 106E 6800 13600 MARTIN, H.L. 1973 Eagle Plain Basin. Pages 275-306 In McCrossan, R.G. (Ed.). The future petroleum provinces of Canada their geology and potential. Canadian Society of Petroleum Geologists, Memoir No. 1. MAIN SUBJECT: 0il and Gas OTHER SUBJECTS: Bedrock Geology OTHER MAP SHEETS: 106L 116G 116H 116I 116J 116K 1160 116P 23-0321 106E 6700 13400 MURRAY, J.W., H.H. TEITZ Geological reconnaissance, Peel Plateau - Porcupine Plain 1959 and adjacent areas, Northwest Territories and Yukon. Texaco Exploration Company. 86 pp. + Maps and Sections. DIAND 17-1-2-4. MAIN SUBJECT: 0il and Gas OTHER SUBJECTS: Bedrock Geology/Quaternary Geoscience OTHER MAP SHEETS: 106F 106K 106L 116F 116G 116H 116I 116J 116K 23-0322 1160 6926 13900 MURRAY, J.W., D.R. YONT 1960 Geological reconnaissance, Arctic mainland, Yukon and Northwest Territories. Texaco Exploration Company. 78 pp. + Regional Maps and Sections. DIAND 17-1-7-6. MAIN SUBJECT: 0il and Gas OTHER SUBJECTS: Bedrock Geology/Quaternary Geoscience OTHER MAP SHEETS: 116P 117A 117D 23-0323 ALL 6940 14100 CANADA, NORTHERN NATURAL RESOURCES AND ENVIRONMENT BRANCH 1974 North of 60 - 0il and gas technical reports, 1974. Oil and Minerals Division, Northern Natural Resources and Environment Branch, Canada Dept. of Indian Affairs and Northern Development. MAIN SUBJECT: 0il and Gas OTHER SUBJECTS: Nil OTHER MAP SHEETS: ALL 23-0324 106L 6940 14100 OILWEEK 1974 Northern mainland rich in potential for finding huge hydrocarbon reserves. 0ilweek 25(3):26. MAIN SUBJECT: Oil and Gas OTHER SUBJECTS: Nil OTHER MAP SHEETS: 116I 116J 116K 116N 1160 116P 117A 117B 117C 117D

23-0325 106L 6800 13600 PENNER, D.G. Report on northern Yukon and Northwest Territories 1968 Permits. Ranger Oil (Canada) Limited. 10 pp. + Regional Maps and Tables. DIAND 35-1-2-1. MAIN SUBJECT: 0il and Gas OTHER SUBJECTS: Bedrock Geology/Quaternary Geoscience OTHER MAP SHEETS: 1161 116J 116K 116N 1160 116P 23-0326 116J 6700 13800 PERRY, R.G. 1955 Preliminary report of geophysical work on Eagle Plains, 1955. Peel Plateau Exploration Ltd. 6 pp. DIAND 579-6-3-3. MAIN SUBJECT: 0il and Gas OTHER SUBJECTS: Transportation OTHER MAP SHEETS: 116K 23-0327 106E 6700 13200 RANIER, P.W. 1959 A geologist looks at one of Canada's promising Arctic oil and gas prospects. Oil and Gas Journal 57(34): 120-125. MAIN SUBJECT: 0il and Gas OTHER SUBJECTS: Meteorology/Bedrock Geology/Quaternary Geoscience/Transportation OTHER MAP SHEETS: 106F 106K 106L 23-0328 ALL 6940 14100 SPROULE, J.C. AND ASSOCIATES LTD. 1961 Regional geology and petroleum prospects: Lower Mackenzie Basin and Arctic coastal area, Northwest Territories. Pages 1139-1148 In Raasch, G.O. (Ed.). Geology of the Arctic, Volume II. Proc. 1st Internat. Symp. Arctic Geology, Alta. Soc. Pet. Geol., Univ. Toronto Press. MAIN SUBJECT: 0il and Gas OTHER SUBJECTS: Meteorology/Bedrock Geology/ Economic Minerals OTHER MAP SHEETS: ALL

23-0329 106L 6700 13400 STANSBERRY, G.F. 1959 Report on surface geology, Anderson River and Lower Carnwath River - during the period of July 15 to August 12, 1959. North Canadian District, Pan American Petroleum Corporation. 11 pp. + Maps and Appendix. DIAND 60-1-7-23. MAIN SUBJECT: 0il and Gas OTHER SUBJECTS: Bedrock Geology OTHER MAP SHEETS: Nil 23-0330 116N 6900 13627 STORY, R.F. 1959 Final report of exploration on Driftwood area, Yukon Permits Nos. 1256 to 1261 inclusive. Northern Exploration Division, Shell Oil Company of Canada Ltd. 4 pp. + Regional Map. DIAND 37-1-2-7. MAIN SUBJECT: 0il and Gas OTHER SUBJECTS: Bedrock Geology OTHER MAP SHEETS: 1160 116P 117A 117B 23-0331 ALL 6940 14100 DOUGLAS, R.J.W., et al. 1963 Geology and petroleum potentialities of northern Canada. Geological Survey of Canada, Paper 63-31. MAIN SUBJECT: 011 and Gas OTHER SUBJECTS: Bedrock Geology OTHER MAP SHEETS: ALL 23-0332 ALL 6940 14100 GRANT, G.D. The future of fossil fuels in Canada. Bull. Can. 1972 Pet. Geol. 21(3):403-417. MAIN SUBJECT: 011 and Gas OTHER SUBJECTS: Bedrock Geology OTHER MAP SHEETS: ALL 23-0333 ALL 6940 14100 McCROSSAN, R.G., J.W. PORTER 1973 Introduction to future petroleum provinces of Canada. Pages 1-6 In McCrossan, R.G. (Ed.). The future petroleum provinces of Canada - their geology and potential. Canadian Society of Petroleum Geologists, Memoir No. 1. MAIN SUBJECT: Oil and Gas OTHER SUBJECTS: Bedrock Geology OTHER MAP SHEETS: ALL

23-0334 095C 6050 12445 DORNIAN, N., K. MEEK Seismic evaluation of the La Biche River project. 1970 Prepared for Ponderay Exploration Co. Ltd. 4 pp. + Maps. DIAND 703-6-1-1. MAIN SUBJECT: Oil and Gas OTHER SUBJECTS: Bedrock Geology OTHER MAP SHEETS: Nil 23-0335 116H 6550 13700 BROWNLESS, E.A. 1964 Summary of exploration, Blackstone River Block, Group 46 -- covering Territorial P.&N.G. Permits Nos. 3085 and 3086. The California Standard Company. 4 pp. DIAND 45-1-2-31. MAIN SUBJECT: 0il and Gas OTHER SUBJECTS: Bedrock Geology/Quaternary Geoscience OTHER MAP SHEETS: Nil 23-0336 116H 6610 13600 WALPER, J.L. 1960 Progress report on the geological investigation of Yukon Territory - Permits 2903 and 2904. Prepared by D. Bruce Bullock Associates for Resource Territorial Mining and Development Associates Ltd. 9 pp. DIAND 591-1-2-2. MAIN SUBJECT: 0il and Gas OTHER SUBJECTS: Bedrock Geology/Quaternary Geoscience OTHER MAP SHEETS: 1161 23-0337 116H 6840 13630 BERG, C.A. Preliminary evaluation and recommendations regarding 1965 exploration, surface geology, photogeology, seismic programs and wildcat drilling. Prepared by Geotechnical Consultants Ltd. for Territorial Hydrocarbons Ltd. 6 pp. DIAND 610-16-6-3. MAIN SUBJECT: 011 and Gas OTHER SUBJECTS: Bedrock Geology OTHER MAP SHEETS: 116I 117A

23-0338 116D 6720 13600 BULLOCK, D.B. 1957 Preliminary geological report, Permits 1146, 1147 and 1148, Eagle Plains area, Yukon Territory. Prepared by Bullock, Hughes and Tillman Ltd. for Amerada Minerals Corp. of Canada Ltd. 28 pp. + Appendices and Maps. DIAND 1-1-2-1 (Microfiche). MAIN SUBJECT: Oil and Gas OTHER SUBJECTS: Meteorology/Bedrock Geology/ Quaternary Geoscience/Transportation/ Vegetation/Ungulates/Furbearers and Large Carnivores OTHER MAP SHEETS: Nil 23-0339 106F 6550 13330 BULLOCK, D.B. 1958 Preliminary geological report, Peel Plateau Group, Peel Plateau area, Northwest and Yukon Territories. Prepared by Bullock and Hughes Consultant Geologists for Canadian Husky Oil Ltd. and Canadian Superior Oil of California Ltd. 30 pp. + Appendices and Maps. DIAND 1-1-2-4 (Microfiche). MAIN SUBJECT: Oil and Gas OTHER SUBJECTS: Meteorology/Bedrock Geology/ Quaternary Geoscience/Transportation/ Vegetation/Ungulates/Furbearers and Large Carnivores OTHER MAP SHEETS: Nil

FISHERIES 35

YUKON LAND AND RESOURCE INVENTORY

BIBLIOGRAPHIC INDEX BOOK

SUBJECT CATEGORY 35 FISHERIES RESOURCES

GOVERNMENT OF THE YUKON TERRITORY

Canada Copyrights Reserved 1977

35-0001 117A 6855 13835 BAIN, L.H. 1974 Life histories and systematics of arctic char (Salvelinus alpinus, L.) in the Babbage River System, Yukon Territory. In Life histories of three species of fresh-water fishes in Beaufort Sea drainages, Yukon Territory. Canadian Arctic Gas Study Limited, Biological Report Series, Vol. 18, ch. 1, pp. 1-156. MAIN SUBJECT: Fisheries Resources OTHER SUBJECTS: Meteorology/Bedrock Geology/Quaternary Geoscience/Vegetation OTHER MAP SHEETS: Nil 35-0002 106K 6940 14100 BRUNSKILL, G.J., et al. 1973 Ecological studies of aquatic systems in the Mackenzie-Porcupine drainages in relation to proposed pipeline and highway developments. Vol. 1. Environment Canada, Fisheries Research Board, Freshwater Institute. Environmental-Social Committee, Northern Pipelines, Task Force on Northern Oil Development Report No. 73-40, Ottawa. MAIN SUBJECT: Fisheries Resources OTHER SUBJECTS: Hydrology/Oil and Gas OTHER MAP SHEETS: 106L 1160 116P 117A 117B 117C 117D

35-0003 106K 6940 14100 BRUNSKILL, G.J., et al.

1973 Ecological studies of aquatic systems in the Mackenzie-Porcupine drainages in relation to proposed pipeline and highway developments. Vol. 2 (Appendices to Vol. 1). Environment Canada, Fisheries Research Board, Freshwater Institute. Environmental-Social Committee, Northern Pipelines, Task Force on Northern Oil Development Report No. 73-41, Ottawa. MAIN SUBJECT: Fisheries Resources OTHER SUBJECTS: Hydrology/Oil and Gas OTHER MAP SHEETS: 106L 1160 116P 117A 117B 117C 117D

```
35-0004 106E 6940 14100
BRYAN, J.E., et al.
1972 The influence of pipeline development on freshwater
      aquatic ecology in northern Yukon Territory. Progress
      report on research conducted in 1971. Canada, Dept. of
      the Environment, Fisheries Service, Vancouver. 45 pp.
      MAIN SUBJECT: Fisheries Resources
      OTHER SUBJECTS: Nil
      OTHER MAP SHEETS: 106K 106L 116G 116H 116I 116J 1160
                         116P 117A 117B 117C 117D
35-0005 106K 6940 14100
BRYAN, J.E., et al.
1973 Freshwater aquatic ecology in Northern Yukon Territory,
      1971. Canada, Dept. of the Environment, Fisheries
      Service, Pacific Region, Northern Operations Branch.
      Environmental-Social Committee, Northern Pipelines,
      Task Force on Northern Oil Development Report No. 73-21,
      Ottawa.
     MAIN SUBJECT: Fisheries Resources
     OTHER SUBJECTS: 0il and Gas
     OTHER MAP SHEETS: 106L 1160 116P 117A 117B 117C 117D
35-0006 106K 6940 14100
BRYAN, J.E.
1973 The influence of pipeline development on freshwater
      fishery resources of Northern Yukon Territory. Aspects
      of research conducted in 1971 and 1972. Canada, Dept.
     of the Environment, Environmental-Social Committee,
      Northern Pipelines, Task Force on Northern Oil Develop-
     ment Report No. 73-6, Ottawa.
     MAIN SUBJECT: Fisheries Resources
      OTHER SUBJECTS: 0il and Gas
      OTHER MAP SHEETS: 106L 1160 116P 117A 117B 117C 117D
35-0007 115H 6125 13715
BRYAN, J.E., D.A. KATO
1975 Spawning of lake whitefish, Coregonus clupeaformis, and
      round whitefish, Prosopium cylindraceum, in Aishihik
     Lake and East Aishihik River, Yukon Territory. Journal
      of the Fisheries Research Board of Canada 32(2):283-288.
     MAIN SUBJECT: Fisheries Resources
      OTHER SUBJECTS: Nil
      OTHER MAP SHEETS: Nil
```

35-0008 115H 6125 13715

CANADA, FISHERIES AND MARINE SERVICE

1972 Brief presented to the Yukon Territorial Water Board Public hearing into the proposed Aishihik hydro-power development. Unpublished report. Canada, Dept. of the Environment, Fisheries and Marine Service, Vancouver. MAIN SUBJECT: Fisheries Resources OTHER SUBJECTS: Nil OTHER MAP SHEETS: Nil

35-0009 105B 6140 13245

CANADA, FISHERIES AND MARINE SERVICE

1973 Catalogue of fish and stream resources of the Teslin watershed. Canada, Dept. of the Environment, Northern British Columbia and Yukon Division, Northern Operations Branch, Pacific Region PAC/T-73-13. MAIN SUBJECT: Fisheries Resources OTHER SUBJECTS: Nil OTHER MAP SHEETS: 105C 105D 105E 105F 105G

35-0010 115H 6125 13715

CANADA, FISHERIES AND MARINE SERVICE

1975 Presentation to the Yukon Territorial Water Board inquiry into the Aishihik hydroelectric project. Canada, Dept. of the Environment, Fisheries and Marine Service, Northern Operations Branch. MAIN SUBJECT: Fisheries Resources OTHER SUBJECTS: Hydroelectric OTHER MAP SHEETS: Nil

35-0011 105C 6014 13255

CLEMENS, W.A., et al.

1945 A preliminary report on a fisheries survey of Teslin Lake, British Columbia. Report of the B.C. Fisheries Dept. for 1944, Victoria, pp. 70-75. MAIN SUBJECT: Fisheries Resources OTHER SUBJECTS: Nil OTHER MAP SHEETS: Nil

35-0012 105C 6027 13315 CLEMENS, W.A., et al. 1968 A limnological study of Teslin Lake, Canada. Canada, Dept. of the Environment, B.C. Fish and Wildlife Branch, Management Publication No. 12. 77 pp. MAIN SUBJECT: Fisheries Resources OTHER SUBJECTS: Hvdrology OTHER MAP SHEETS: Nil 35-0013 117A 6940 14100 CRAIG, P.C., P.J. McCART 1974 Fall spawning and overwintering areas of fish populations along routes of proposed pipeline between Prudhoe Bay and the Mackenzie Delta, 1972-1973. In Fisheries Research associated with proposed gas pipeline routes in Alaska, Yukon and Northwest Territories. Canadian Arctic Gas Study Limited, Biological Report Series, Vol. 15, ch. 3. MAIN SUBJECT: Fisheries Resources OTHER SUBJECTS: Nil OTHER MAP SHEETS: 117B 117C 117D 35-0014 117A 6932 13922 CRAIG, P.C., G.J. MANN 1974 Life history and distribution of the Arctic cisco (Coregonus autumnalis) along the Beaufort Sea coastline in Alaska and the Yukon Territory. In Life his-tories of anadromous and freshwater fish in the western Arctic. Canadian Arctic Gas Study Limited, Biological Report Series, Vol. 20, ch. 4, pp. 1-33. MAIN SUBJECT: Fisheries Resources OTHER SUBJECTS: Hydrology OTHER MAP SHEETS: 117C 117D 35-0015 117A 6926 13035 de BRUYN, M., P.J. McCART 1974 Life history of the grayling (Thymallus arcticus) in Beaufort Sea drainages in Yukon Territory. In Fisheries research associated with proposed gas pipeline routes in Alaska, Yukon and Northwest Territories. Canadian Arctic Gas Study Limited, Biological Report Series, Vol. 15, Ch. 2, pp. 1-39. MAIN SUBJECT: Fisheries Resources OTHER SUBJECTS: Nil OTHER MAP SHEETS: 117D

```
35-0016 117D 6918 13857
de GRAAF, D.
1974 The life history of the pond smelt (Hypomesus olidus)
      Pallas (Osmeridae) in small unmanned lake in the
      northern Yukon Territory. In Life histories of three
      species of freshwater fishes in Beaufort Sea drainages,
      Yukon Territory. Canadian Arctic Gas Study Limited,
      Biological Report Series, Vol. 18, ch. 2, pp. 1-89.
      MAIN SUBJECT: Fisheries Resources
      OTHER SUBJECTS: Meteorology/Hydrology/Vegetation
     OTHER MAP SHEETS: Nil
35-0017 106K 6940 14100
DORAN, L.D.
1974 Fishes and aquatic systems. In Environmental impact
      assessment of the portion of the Mackenzie gas pipe-
      line from Alaska to Alberta, Vol. IV, Research reports,
      ch. 8. Environment Protection Board, Winnipeq.
  L
      MAIN SUBJECT: Fisheries Resources
      OTHER SUBJECTS: Nil
      OTHER MAP SHEETS: 106L 116I 116J 1160 116P 117A 117B
                         117C 117D
35-0018 116J 6632 13918
ELSON, M.S.
1973 Enumeration of spawning chum salmon (Oncorhynchus keta)
      in the Fishing Branch River in 1971 and 1972. Canada,
      Dept. of the Environment, Fisheries and Marine Service,
      Fisheries Operation, Pacific Region Report No. 1973-5.
      MAIN SUBJECT: Fisheries Resources
      OTHER SUBJECTS: Nil
      OTHER MAP SHEETS: Nil
35-0019 105I 6600 13307
ELSON, M.S.
1974 Catalogue of fish and stream resources of East Central
      Yukon Territory. Canada, Dept. of the Environment,
      Fisheries and Marine Service, Northern Operations
      Branch, Pacific Region PAC/T-74-4. 54 pp.
      MAIN SUBJECT: Fisheries Resources
      OTHER SUBJECTS: Nil
     OTHER MAP SHEETS: 105J 105K 105N 1050 105P 106C 106D
                         106E 106F
```

35-0020 105D 6336 13554 ENERGY STUDY GROUP, ENVIRONMENTAL QUALITY UNIT 1972 Fish power studies, Northern B.C. and Yukon. Preliminary report. Canada, Dept. of the Environment. Fisheries and Marine Service, Northern Operations Branch, Vancouver. MAIN SUBJECT: Fisheries Resources OTHER SUBJECTS: Nil OTHER MAP SHEETS: 105M 115H 35-0021 117B 6932 13932 GLOVA, G., P.J. McCART 1974 Life history of Arctic char (Salvelinus alpinus) in the Firth River, Yukon Territory. In Life histories of anadromous and freshwater fish in the western Arctic. Canadian Arctic Gas Study Limited, Biological Report Series, Vol. 20, ch. 3, pp. 1-50. MAIN SUBJECT: Fisheries Resources OTHER SUBJECTS: Nil OTHER MAP SHEETS: 117C 117D 35-0022 105D 6042 13503 GORDON, R.N., et al. 1960 The fish facilities at the Whitehorse Rapids Power development, Yukon Territory. Canada Fish Culturist 27:1-14. MAIN SUBJECT: Fisheries Resources OTHER SUBJECTS: Nil OTHER MAP SHEETS: Nil 35-0023 105D 6441 14100 GRIFFITHS, W., et al. 1974 Distribution of fish species along alternative gas pipeline corridors in Alaska, the Yukon Territory and Northwest Territories. In Classification of streams in Beaufort Sea drainages and distribution of fish in Arctic and sub-arctic drainages. Canadian Arctic Gas Study Limited, Biological Report Series, Vol. 17, ch. 2, pp. 1-176. MAIN SUBJECT: Fisheries Resources OTHER SUBJECTS: Nil OTHER MAP SHEETS: 105E 105L 115A 115H 115I 115J 1150 116B

35-0024 105D 6010 13442 JORDAN, D.R. 1908 Grayling at Caribou Crossing, Yukon. Popular Science Monthly 72:23-27. MAIN SUBJECT: Fisheries Resources OTHER SUBJECTS: Bedrock Geology OTHER MAP SHEETS: Nil 35-0025 115H 6125 13715 KATO, D., et al. 1973 A report on Aishihik winter survey. Unpublished report. Canada, Dept. of the Environment, Fisheries and Marine Service, Whitehorse, Y.T. 25 pp. MAIN SUBJECT: Fisheries Resources OTHER SUBJECTS: Nil OTHER MAP SHEETS: Nil 35-0026 105C 6029 13318 KENDEL, R.E. 1973 Growth and survival of rainbow trout (Salmo gairdneri) and coho salmon (Oncorhynchus kisutch) in four pothole lakes of the Yukon Territory in 1972. Canada, Dept. of the Environment, Fisheries and Marine Service, Pacific Region, Technical Report No. PAC/T-73-7. 14 pp. MAIN SUBJECT: Fisheries Resources OTHER SUBJECTS: Nil OTHER MAP SHEETS: Nil 35-0027 117A 6940 14100 KENDEL, R.E., et al. 1974 Movements, distribution, population and food habits of fish in the western coastal Beaufort Sea. Interim report B1, Beaufort Sea Project Study, (Western). Canada Dept. of the Environment, Beaufort Sea Project, Victoria, B.C. MAIN SUBJECT: Fisheries Resources ٦ OTHER SUBJECTS: Nil OTHER MAP SHEETS: 117D 35-0028 115H 6138 13728 KUSSAT, R. 1973 Report on the 1972 Aishihik Lake, Yukon Territory, limnological survey. Canada, Dept. of the Environment, Fisheries and Marine Service, Pacific Region, Northern Operations Branch Manuscript Report 1973-1. 80 pp. MAIN SUBJECT: Fisheries Resources OTHER SUBJECT: Hydrology

١

35-0029 105C 6028 13315 LAWLER, G.H., et al. 1954 Notes on the geographical distribution and the hosts of the cestode genus Triaenophorus in North America. Journal of the Fisheries Research Board of Canada 11:884-893. MAIN SUBJECT: Fisheries Resources OTHER SUBJECTS: Nil OTHER MAP SHEETS: Nil 35-0030 105D 6441 14100 LEBIDA, R.K. 1972 Yukon Territory king salmon studies, 1971. Alaska, Dept. of Fish and Game, Division of Commercial Fisheries, A-Y-K Region, Fishery Bulletin No. 12, Anchorage, Alaska. MAIN SUBJECT: Fisheries Resources OTHER SUBJECTS: Nil OTHER MAP SHEETS: 105E 105L 1151 115J 1150 116B 35-0031 105A 6100 12800 LINDSEY, C.C. 1957 Possible effects of water diversions on fish distribution in British Columbia. Journal of the Fisheries Research Board of Canada 14(4):651-668. MAIN SUBJECT: Fisheries Resources OTHER SUBJECTS: Nil OTHER MAP SHEETS: 105B 105C 105D 115A 35-0032 105D 6125 13510 LINDSEY, C.C. 1964 Problems in zoogeography of the lake trout, Salvelinus namaycush. Journal of the Fisheries Research Board of Canada 21(5):977-993. MAIN SUBJECT: Fisheries Resources OTHER SUBJECTS: Nil OTHER MAP SHEETS: 105E 115B 115G 35-0033 1160 6940 14100 McCART, P.J., et al. 1974 Catalogue of lakes and streams in Canada along routes of the proposed Arctic gas pipeline from the Alaskan/ Canadian border to the 60th parallel. Canadian Arctic Gas Study Ltd., Biological Report Series, Vol. 16. 251 DD. MAIN SUBJECT: Fisheries Resources OTHER SUBJECTS: Hydrology OTHER MAP SHEETS: 116P 117A 117B 117C 117D

```
35-0034 1160 6940 14100
McCART, P.J., (EDITOR)
1974 Fisheries research associated with proposed gas pipe-
      line routes in Alaska, Yukon and Northwest Territories.
      Canadian Arctic Gas Study Limited, Biological Report
      Series, Vol. 15.
      MAIN SUBJECT: Fisheries Resources
      OTHER SUBJECTS: Nil
      OTHER MAP SHEETS: 116P 117A 117B 117C 117D
35-0035 1160 6940 14100
McCART, P.J.
1974 Late winter surveys of lakes and streams in Canada and
      Alaska along the gas pipeline routes under consideration
      by Canadian Arctic Gas Study Limited, 1972-1973. In
      Fisheries research associated with proposed gas pipeline
      routes in Alaska, Yukon and Northwest Territories.
      Canadian Arctic Gas Study Limited, Biological Report
      Series, Vol. 15, ch. 1, pp. 1-183.
      MAIN SUBJECT: Fisheries Resources
      OTHER SUBJECTS: Nil
      OTHER MAP SHEETS: 116P 117A 117C 117D
35-0036 117A 6932 13922
McCART, P.J. (EDITOR)
1974 Life histories of anadromous and freshwater fish in the
     western Arctic. Canadian Arctic Gas Study Limited,
     Biological Report Series, Vol. 20.
     MAIN SUBJECT: Fisheries Resources
      OTHER SUBJECTS: Hydrology
      OTHER MAP SHEETS: 117B 117C 117D
35-0037 117A 6937 13952
McCART, P.J. (EDITOR)
1974 Life histories of three species of freshwater fishes
      in Beaufort Sea drainages, Yukon Territory. Canadian
      Arctic Gas Study Limited, Biological Report Series,
      Vol. 18.
     MAIN SUBJECT: Fisheries Resources
     OTHER SUBJECTS: Meteorology/Hydrology/Bedrock Geology/
                       Quaternary Geoscience/Vegetation
     OTHER MAP SHEETS: 117C 117D
```

35-0038 117D 6922 13925 McCART, P.J., et al. 1974 Preliminary studies of primary productivity and other aspects of limnology of two lakes in the Beaufort Sea drainage, Yukon Territory. In Fisheries research associated with proposed gas pipeline routes in Alaska, Yukon and Northwest Territories. Canadian Arctic Gas Study Limited, Biological Report Series, Vol. 15, ch. 6, pp. 1-13. MAIN SUBJECT: Fisheries Resources OTHER SUBJECTS: Nil OTHER MAP SHEETS: Nil 35-0039 117D 6932 13922 McMAHON, B., G. McDONALD 1974 The effects of long-term hypoxia on the growth and development of the respiratory mechanism in larval arctic char (Salvelinus alpinus). In Fisheries research associated with proposed gas pipeline routes in Alaska, Yukon and Northwest Territories. Canadian Arctic Gas Study Limited, Biological Report Series, Vol. 15, ch. 10, pp. 1-49. MAIN SUBJECT: Fisheries Resources OTHER SUBJECTS: Nil OTHER MAP SHEETS: Nil 35-0040 117D 6932 13922 McMAHON, B., L. CARTIER 1974 Methanol toxicity in northern fishes - preliminary report. In Fisheries research associated with proposed gas pipeline routes in Alaska, Yukon, and Northwest Territories. Canadian Arctic Gas Study Limited, Biological Report Series, Vol. 15, ch. 5, pp. 1-36. MAIN SUBJECT: Fisheries Resources OTHER SUBJECTS: Nil OTHER MAP SHEETS: Nil 35-0041 117A 6937 13952 MANN, G.J. 1974 Life history types of the least cisco (Coregonus sardinella, Valenciennes) in the Yukon Territory, North Slope, and Eastern Mackenzie River delta drainages. In Life histories of three species of freshwater fishes in Beaufort Sea drainages, Yukon Territory. Canadian Arctic Gas Study Limited, Biological Report Series, Vol. 18, ch. 3, pp. 1-132. MAIN SUBJECT: Fisheries Resources OTHER SUBJECTS: Hydrology OTHER MAP SHEETS: 117B 117C 117D

35-0042 117A 6940 14100 REED, J.C., J.E. SATER (EDITORS) 1974 The coast and shelf of the Beaufort Sea. Proceedings of a symposium on Beaufort Sea Coast and shelf research. Arctic Institute of North America, Washington, D.C. MAIN SUBJECT: Fisheries Resources OTHER SUBJECTS: Nil OTHER MAP SHEETS: 117C 117D 35-0043 1166 6752 14100 ROSENBERG, D.M., N.B. SNOW 1975 Ecological studies of aquatic organisms in the Mackenzie and Porcupine River drainages in relation to sedimentation. Canada, Dept. of the Environment, Fisheries and Marine Service, Technical Report No. 547, Winnipeg. MAIN SUBJECT: Fisheries Resources OTHER SUBJECTS: Hydrology OTHER MAP SHEETS: 116H 116I 116J 1160 116P 117A 117B 35-0044 115H 6138 13728 SCHOUWENBURG, W.J. 1974 The Aishihik hydroelectric development, implications for fisheries resource maintenance. Canada, Dept. of the Environment, Fisheries and Marine Service, Northern Operations Branch, Northern B.C. and Yukon Divisions Report No. PAC/T-74-19, Vancouver. MAIN SUBJECT: Fisheries Resources OTHER SUBJECTS: Hydrology/Hydroelectric OTHER MAP SHEETS: Nil 35-0045 106K 6940 14100 STEIGENBERGER, L.W., et al. 1974 Northern Yukon freshwater fisheries studies 1973. Canada, Dept. of the Environment, Fisheries and Marine Service, Northern Operations Branch. Environmental-Social Committee, Northern Pipelines, Task Force on Northern Oil Development Report No. 74-20, Ottawa. MAIN SUBJECT: Fisheries Resources OTHER SUBJECTS: Nil OTHER MAP SHEETS: 106L 116G 116I 116J 1160 116P 117A 117B 117C 117D

35-0046 1160 6940 14100 STEIGENBERGER, L.W., et al. 1975 Biological/engineering evaluation of the proposed pipeline crossing sites in Northern Yukon Territory. Canada, Dept. of the Environment, Fisheries and Marine Service, Pacific Region, Report No. PAC/T-75-11. 455 pp. MAIN SUBJECT: Fisheries Resources OTHER SUBJECTS: Hydrology OTHER MAP SHEETS: 116P 117A 117C 117D 35-0047 106L 6940 14100 STEIGENBERGER, L.W., et al. 1975 Northern Yukon fisheries studies, 1971-1974. Vol. 1. Canada, Dept. of the Environment, Fisheries and Marine Service, Northern Operations Branch, Pacific Region, Report No. PAC/T-75-19. Environmental Social Program, Northern Pipelines, Task Force on Northern Oil Development, Ottawa. MAIN SUBJECT: Fisheries Resources OTHER SUBJECTS: Nil OTHER MAP SHEETS: 116G 116H 116I 116J 116O 116P 117A 117B 117C 117D 35-0048 105A 6107 13447 SWEITZER, O. 1971 Report on rainbow trout planting program, 1971. Unpublished report. Canada, Dept. of the Environment, Fisheries Service, Whitehorse. MAIN SUBJECT: Fisheries Resources OTHER SUBJECTS: Nil OTHER MAP SHEETS: 105D 105K 35-0049 105C 6441 14100 SWEITZER, O. 1973 Distribution and abundance of chinook (Oncorhynchus tshawytscha) and chum (Oncorhynchus keta) salmon in the upper Yukon River system in 1973 as determined by a tagging program. Canada, Dept. of the Environment, Fisheries and Marine Service, Northern Operations Branch, Pacific Region, Technical Report PAC/T-74-20. MAIN SUBJECT: Fisheries Resources OTHER SUBJECTS: Nil 105D 105E 105F 105K 105L 105M 115I OTHER MAP SHEETS: 115J 1150 115P 116B

35-0050 105D 6404 13925 WALKER, C.E., et al. 1973 Rainbow trout planting and lake survey program in Yukon Territory 1956-1971. Canada, Dept. of the Environment, Fisheries and Marine Service, Northern Operations Branch, Pacific Region, Technical Report PAC/T-73-12. MAIN SUBJECT: Fisheries Resources OTHER SUBJECTS: Nil OTHER MAP SHEETS: 105K 105M 106D 115A 116B 35-0051 105C 6245 13712 WALKER, C.E., et al. 1974 Catalogue of fish and streams resources of Carmacks area. Canada, Dept. of the Environment, Fisheries and Marine Service, Pacific Region, Northern Operations Branch. MAIN SUBJECT: Fisheries Resources OTHER SUBJECTS: Nil OTHER MAP SHEETS: 105E 105F 105K 105L 115A 115H 115I 115J 35-0052 115H 6135 13730 WALKER, C.E., R.F. BROWN Stream studies in the Aishihik system with reference 1974 to hydroelectric development. Canada, Dept. of the Environment, Fisheries and Marine Service, British Columbia and Yukon Division, Northern Operations Branch, Pacific Region, Technical Report PAC/T-74-9. MAIN SUBJECT: Fisheries Resources OTHER SUBJECTS: Hydrology OTHER MAP SHEETS: Nil

35-0053

VOID

35-0054 116G 6840 13955 WIENS, A.P., et al. 1975 Species list of aquatic plants and animals collected from the Mackenzie and Porcupine River watersheds from 1971-1973. Canada, Dept. of the Environment, Fisheries and Marine Service, Research and Development Directorate, Freshwater Institute, Technical Report No. 557, Winnipeg. MAIN SUBJECT: Fisheries Resources OTHER SUBJECTS: Nil OTHER MAP SHEETS: 116H 116I 116J 1160 116P 117A 117B 35-0055 105C 6015 13416 WITHLER, I.L. 1956 A limnological survey of Atlin and southern Tagish Lakes, with special reference to their proposed use as a hydroelectric storage reservoir. B.C. Game Commission Management Publication No. 5. MAIN SUBJECT: Fisheries Resources OTHER SUBJECTS: Meteorology/Hydrology/Bedrock Geology/ Quaternary Geoscience OTHER MAP SHEETS: 105D 35-0056

VOID

35-0057 115A 6940 14400 WYNNE-EDWARDS, V.C. 1947 The Yukon Territory. Pages 6-20 <u>In</u> Northwest Canadian Fisheries Surveys in 1944-45. Fisheries Research Board of Canada, Bulletin 72. MAIN SUBJECT: Fisheries Resources OTHER SUBJECTS: Nil OTHER MAP SHEETS: 115B

```
35-0058 105D 6043 13503
YUKON CONSERVATION SOCIETY
1975 Yukon Conservation Society Newsletter - Magazine -
      Spring, 1975. Whitehorse, Y.T.
MAIN SUBJECT: Fisheries Resources
      OTHER SUBJECTS: Ungulates/Furbearers and Large
                       Carnivores/Birds
      OTHER MAP SHEETS:
                         Nil
                                                     ١
35-0059 105C 6027 13315
FULLER, W.A.
1955 The inconnu (Stenodus leucichthys mackenziei) in
      Great Slave Lake and adjoining waters. Journal of
      the Fisheries Research Board of Canada 12(5):768-780.
      MAIN SUBJECT: Fisheries Resources
      OTHER SUBJECTS: Nil
      OTHER MAP SHEETS: Nil
35-0060 105C 6030 13342
LINDSEY, C.C.
1963
     Sympatic occurrence of two species of humpback white-
      fish in Squanga Lake, Y.T. Journal of the Fisheries
      Research Board of Canada 20(3):749-767.
      MAIN SUBJECT: Fisheries Resources
      OTHER SUBJECTS: Nil
      OTHER MAP SHEETS: Nil
35-0061 105D 6940 14100
McCART, P.J. (EDITOR)
1974 Classification of streams in Beaufort Sea drainages
      and distribution of fish in arctic and subarctic
      drainages. Canadian Arctic Gas Study Limited, Biologi-
      cal Report Series, Vol. 17. 176 pp.
      MAIN SUBJECT: Fisheries Resources
      OTHER SUBJECTS: Nil
      OTHER MAP SHEETS: 105E 105L 115A 115H 115I 115J 1150
                         116B 117A 117C 117D
35-0062 115A 6102 13823
WITTON, S.
1972 Fishing report on areas of the Kluane Park region.
      Appendix B. Kluane National Park - a scenic and
      wilderness resource study. Yukon Scenic and Wilderness
      Resource Study Group, Vancouver, B.C.
      MAIN SUBJECT: Fisheries Resources
      OTHER SUBJECTS: Nil
      OTHER MAP SHEETS: 115B 115G
```

35-0063 116J 6632 13918 ELSON, M.S. 1976 Enumeration of the 1975 chum salmon spawning population in the Fishing Branch River. Prepared for Canada, Dept. of the Environment, Fisheries and Marine Service, Northern Operations Branch, PAC/T-76-1, Winnipeg. 29 pp. MAIN SUBJECT: Fisheries Resources OTHER SUBJECTS: Nil OTHER MAP SHEETS: Nil 35-0064 117C 7000 13600 HAND, C., L.B. KAN 1961 The medusae of the Chukchi and Beaufort Seas of the Arctic Ocean including the description of a new species of Eucodonium (Hydrozoa: Anthomedusae). Arctic Institute of North America, Technical Paper No. 6, Washington, D.C. 23 pp. MAIN SUBJECT: Fisheries Resources OTHER SUBJECTS: Nil OTHER MAP SHEETS: 117D 35-0065 117C 7000 13600 JOHNSON, M.W. 1956 The plankton of the Beaufort and Chukchi Sea areas of the arctic and its relationship to hydrography. Arctic Institute of North America, Technical Paper No. 1. Washington, D.C. 32 pp. MAIN SUBJECT: Fisheries Resources OTHER SUBJECTS: Hydrology OTHER MAP SHEETS: 117D 35-0066 115A 6033 13721 NELSON, J.S. 1968 Variation in gillraker number in North America kokanee, Oncorhynchus nerka. Journal of the Fisheries Research Board of Canada 25(2):415-420. MAIN SUBJECT: Fisheries Resources OTHER SUBJECTS: Nil OTHER MAP SHEETS: Nil

35-0067 117A 7000 13600 SLANEY, F.F. AND COMPANY LIMITED 1974 White whale in the Herschel Island - Cape Dalhousie coastal region of the Beaufort Sea. Report prepared for Imperial Oil Limited, Calgary, Alberta. Vancouver, B.C. 29 pp. MAIN SUBJECT: Fisheries Resources OTHER SUBJECTS: Settlement Patterns OTHER MAP SHEETS: 117D 35-0068 095C 6940 14100 CANADA, FISHERIES AND MARINE SERVICE 1976 Yukon fisheries resources catalogue of lakes and streams. Internal file. Canada, Dept. of the Environment, Fisheries and Marine Service, Northern Operations Branch, Pacific Region. MAIN SUBJECT: Fisheries Resources OTHER SUBJECTS: Nil 105A 105B 105C 105D 105E 105F 105G OTHER MAP SHEETS: 105H 105J 105L 105M 106E 115A 115B 115G 115H 115I 115J 1150 115P 116A 116B 116G 116H 116I 116J 1160 116P 117A 117B 117C 117D

BIRDS 38

YUKON LAND AND RESOURCE INVENTORY

BIBLIOGRAPHIC INDEX BOOK

SUBJECT CATEGORY 38 BIRDS

GOVERNMENT OF THE YUKON TERRITORY

Canada Copyrights Reserved 1977

38-0001 115A 6102 13823 BANFIELD, A.W.F. Notes on the birds of Kluane Game Sanctuary, Yukon 1953 Territory. Canadian Field-Naturalist 67:177-179. MAIN SUBJECT: Birds OTHER SUBJECTS: Nil OTHER MAP SHEETS: 115B 115G 38-0002 117C 6935 14012 BARRY, T.W., E. KUYT 1974 Seabird populations in the coastal Beaufort Sea. 2 parts. Interim report of Beaufort Sea Project Study A3. Canada, Dept. of the Environment, Beaufort Sea Project, Victoria, B.C. MAIN SUBJECT: Birds OTHER SUBJECTS: Nil OTHER MAP SHEETS: 117D 38-0003 1156 6124 13910 BUSS, I.O. 1951 The upland plover in southwestern Yukon Territory. Arctic 4(3):204-213. MAIN SUBJECT: Birds OTHER SUBJECTS: Nil OTHER MAP SHEETS: Nil 38-0004 095D 6232 14100 CLARKE, C.H.D. 1943 Biological reconnaissance of the Alaska Military highway with particular reference to the Yukon Territory and the proposed national park therein. Canada, Lands, Parks, and Forests Branch Mimeo, Ottawa. MAIN SUBJECT: Birds OTHER SUBJECTS: Fisheries Resources/Ungulates/ Furbearers and Large Carnivores OTHER MAP SHEETS: 105A 105B 105C 105D 115A 115B 115G 115J 38-0005 115G 6102 13823 CROOK, C. 1967 Unpublished bird species list on file with the Arctic Institute of North America, Kluane Lake base camp, Yukon Territory. MAIN SUBJECT: Birds OTHER SUBJECTS: Nil OTHER MAP SHEETS: Nil

38-0006 105A 6007 12848 DeWOLFE, B.B., et al. 1973 The spring migration of Gambel's sparrows through southern Yukon Territory. Condor 75(1):43. MAIN SUBJECT: Birds OTHER SUBJECTS: Nil OTHER MAP SHEETS: Nil 38-0007 117C 6940 14100 DIXON, J.S. 1943 Birds observed between Point Barrow and Herschel Island on the Arctic Coast of Alaska. Condor 45:49-57. MAIN SUBJECT: Birds OTHER SUBJECTS: Nil OTHER MAP SHEETS: 117D 38-0008 115A 6200 13800 DRURY, W.H. 1953 Birds of the Saint Elias Quadrangle in the Southwestern Yukon Territory. Canadian Field-Naturalist 67:103-128. MAIN SUBJECT: Birds OTHER SUBJECTS: Nil OTHER MAP SHEETS: 115B 115G 38-0009 105D 6043 13503 EDWARDS, M.H., R.D. WEIR 1972 Lincoln's sparrow at Inuvik, N.W.T. and common starling at Whitehorse, Yukon. Canadian Field-Naturalist 86(1):85. MAIN SUBJECT: Birds OTHER SUBJECTS: Nil OTHER MAP SHEETS: Nil 38-0010 105D 6740 13818 ENDERSON, J.H. 1968 Nesting performance and pesticide residues in Alaskan and Yukon peregrines in 1967. Auk 85(4):683-684. MAIN SUBJECT: Birds OTHER SUBJECTS: Nil OTHER MAP SHEETS: 105E 105L 115I 115J 1150 116B 116I 116J 1160 116P

38-3

```
38-0011 116B 6500 13800
ENDERSON, J.H., et al.
1972 Time-lapse photographic records of nesting peregrine
      falcons. Living Bird 11:113-128.
      MAIN SUBJECT: Birds
      OTHER SUBJECTS: Nil
      OTHER MAP SHEETS: Nil
38-0012 115A 6055 13750
GODFREY, W.E.
1950 Description of a new northwestern Geothlypes. Canadian
      Field-Naturalist 64(3):104.
      MAIN SUBJECT: Birds
      OTHER SUBJECTS: Nil
      OTHER MAP SHEETS: Nil
38-0013 115A 6121 13900
GODFREY, W.E.
1951
      Notes on the birds of southern Yukon Territory.
      National Museum of Canada, Bulletin No. 123:88-115.
      MAIN SUBJECT: Birds
      OTHER SUBJECTS: Nil
      OTHER MAP SHEETS: 115B 115G
38-0014 117D 6935 13913
GOLLOP, M.A., et al.
1974 Aircraft disturbance to moulting sea ducks, Herschel
      Island, Yukon Territory, August 1972. In Disturbance
      to birds by gas compressor noise simulators, aircraft,
      and human activity in the Mackenzie Valley and the
      North Slope, 1972. Canadian Arctic Gas Study Limited,
      Biological Report Series, Vol. 14, ch. 5, pp. 202-231.
      MAIN SUBJECT: Birds
      OTHER SUBJECTS: Nil
      OTHER MAP SHEETS: Nil
38-0015 117D 6936 13948
GOLLOP, M.A., R.A. DAVIS
1974 Autumn bird migration along the Yukon Arctic coast,
      July, August, September 1972. In Bird migrations
      on the North Slope and in the Mackenzie Valley regions,
      1972. Canadian Arctic Gas Study Limited, Biological
      Report Series, Vol. 13, ch. 3, pp. 83-165.
      MAIN SUBJECT: Birds
      OTHER SUBJECTS: Nil
      OTHER MAP SHEETS: Nil
```

38-0016 117D 6935 13943 GOLLOP, M.S., et al. 1974 Disturbance studies of breeding black brant, common eiders, glaucous gulls and arctic terns at Nunaluk Spit and Philips Bay, Yukon Territory, July 1972. In Disturbance to birds by gas compressor noise, simulators, aircraft and human activity in the Mackenzie Valley and the North Slope, 1972. Canadian Arctic Gas Study Limited, Biological Report Series, Vol. 14, ch. 4, pp. 153-201. MAIN SUBJECT: Birds OTHER SUBJECTS: Nil OTHER MAP SHEETS: Nil 38-0017 117D 6922 13925 GOLLOP, M.A., et al. 1974 Disturbance studies of terrestrial breeding bird populations, Firth River, Yukon Territory, June 1972. In Disturbance to birds by gas compressor noise simulators, aircraft and human activity in the Mackenzie Valley and the North Slope, 1972. Canadian Arctic Gas Study Limited, Biological Report Series, Vol. 14, ch. 3, pp. 97-152. MAIN SUBJECT: Birds OTHER SUBJECTS: Nil OTHER MAP SHEETS: Nil 38-0018 117D 6904 13823 GOLLOP, M.A., et al. 1974 Effects of gas compressor noise simulator disturbance of terrestrial breeding birds, Babbage River, Yukon Territory, June 1972. In Disturbance to birds by gas compressor noise simulators, aircraft and human activity in the Mackenzie Valley and the North Slope, 1972. Canadian Arctic Gas Study Limited, Biological Report Series, Vol. 14, ch. 2, pp. 49-96. MAIN SUBJECT: Birds OTHER SUBJECTS: Nil OTHER MAP SHEETS: Nil

38-0019 117C 6934 14013

GOLLOP, M.A., R.A. DAVIS

1974 Gas compressor noise simulator disturbance to snow geese, Komakuk Beach, Yukon Territory, September 1972. <u>In</u> Disturbance to birds by gas compressor noise simulators, aircraft and human activity in the Mackenzie Valley and the North Slope, 1972. Canadian Arctic Gas Study Limited, Biological Report Series, Vol. 14, ch. 8, pp. 280-304. MAIN SUBJECT: Birds OTHER SUBJECTS: Nil OTHER MAP SHEETS: Nil

38-0020 117A 6940 14100

GOLLOP, M.A.

1974 Inventory and habitat evaluation of bird breeding and moulting areas along the Beaufort Sea coast from Prudhoe Bay, Alaska to Shingle Point, Yukon Territory, July 1973. <u>In</u> Ornithological studies conducted in the area of the proposed gas pipeline, 1973. Canadian Arctic Gas Study Limited, Biological Report Series, Vol. 26, ch. 1, pp. 1-61. MAIN SUBJECT: Birds OTHER SUBJECTS: Nil OTHER MAP SHEETS: 117C 117D

38-0021 117A 6925 13923

GOLLOP, M.A., R.A. DAVIS

1974 Studies of bird populations and productivity on lakes on the Yukon North Slope, July 1972. In Bird distribution and populations ascertained through ground survey techniques, 1972. Canadian Arctic Gas Study Limited, Biological Report Series, Vol. 12, ch. 1, pp. 1-35. MAIN SUBJECT: Birds OTHER SUBJECTS: Nil OTHER MAP SHEETS: 117D

38-0022 117A 6932 13922 GUNN, W.W.H., et al. 1974 Transect surveys of bird populations in control and disturbance plots at the Babbage and Firth Rivers, 1973. In Ornithological studies conducted in the area of the proposed gas pipeline, 1973. Canadian Arctic Gas Study Limited, Biological Report Series, Vol. 26, ch. 4, pp. 1-19. MAIN SUBJECT: Birds OTHER SUBJECTS: Nil OTHER MAP SHEETS: 117B 117C 117D 38-0023 1160 6935 13945 GUNN, W.W.H., J.A. LIVINGSTON (EDITORS) 1974 Bird distribution and populations ascertained through ground survey techniques, 1972. Canadian Arctic Gas Study Limited, Biological Report Series, Vol. 12. 384 pp. MAIN SUBJECT: Birds OTHER SUBJECTS: Nil OTHER MAP SHEETS: 116P 117A 117C 117D 38-0024 117A 6940 14100 GUNN, W.W.H., J.A. LIVINGSTON (EDITORS) 1974 Bird migrations on the North Slope and in the Mackenzie Valley regions, 1972. Canadian Arctic Gas Study Limited, Biological Report Series, Vol. 13. 162 pp. MAIN SUBJECT: Birds OTHER SUBJECTS: Nil OTHER MAP SHEETS: 117B 117C 117D 38-0025 117A 6940 14100 GUNN, W.W.H., J.A. LIVINGSTON (EDITORS) 1974 Disturbance to birds by gas compressor noise simulators, aircraft and human activity in the Mackenzie Valley and the North Slope, 1972. Canadian Arctic Gas Study Limited, Biological Report Series, Vol. 14. MAIN SUBJECT: Birds OTHER SUBJECTS: Nil OTHER MAP SHEETS: 117C 117D 38-0026 117A 6940 14100 GUNN, W.W.H., et al. (EDITORS) 1974 Ornithological studies conducted in the area of the proposed gas pipeline, 1973. Canadian Arctic Gas Study Limited, Biological Report Series, Vol. 26. MAIN SUBJECT: Birds OTHER SUBJECTS: Vegetation OTHER MAP SHEETS: 117B 117C 117D

38-0027 1160 6940 14100 GUNN, W.W.H., et al. (EDITORS) 1974 Studies on terrestrial bird populations, moulting sea ducks and bird productivity in the western Arctic, 1973. Canadian Arctic Gas Study Limited, Biological Report Series, Vol. 29. MAIN SUBJECT: Birds OTHER SUBJECTS: Nil OTHER MAP SHEETS: 116P 117A 117C 117D 38-0028 115A 6102 13823 HOEFS, M. 1973 Birds on the Kluane Game Sanctuary, Yukon Territory and adjacent areas. Canadian Field-Naturalist 87(4): 345-355. MAIN SUBJECT: Birds OTHER SUBJECTS: Nil OTHER MAP SHEETS: 115B 115G 38-0029 106K 6940 14100 JACOBSON, J.O. 1974 Potential impact of the Mackenzie gas pipeline on bird populations in the Yukon and Northwest Territories. In Environmental impact assessment of the portion of the Mackenzie gas pipeline from Alaska to Alberta, Vol. IV, Research Reports, ch. 6. Environment Protection Board, Winnipeg, Manitoba. MAIN SUBJECT: Birds OTHER SUBJECTS: Nil OTHER MAP SHEETS: 106L 116I 116J 1160 116P 117A 117B 117C 117D 38-0030 105A 6404 13925 JUDD, W.W. Birds observed in the Yukon Territory during the sum-1950 mer of 1949. Canadian-Field Naturalist 64:135-139. MAIN SUBJECT: Birds OTHER SUBJECTS: Ungulates/Furbearers and Large Carnivores OTHER MAP SHEETS: 105D 116B

38-0031 1160 6750 13958 MORLAN, R.E. 1972 Predation of a northern Yukon bank swallow colony. Canadian Field-Naturalist 86(4):376. MAIN SUBJECT: Birds OTHER SUBJECTS: Nil OTHER MAP SHEETS: Nil 38-0032 106K 6940 14100 POSTON, H.J., et al. 1973 Atlas of waterfowl habitat maps. Part of a wildlife habitat inventory of the Mackenzie Valley and the Northern Yukon. Canadian Wildlife Service, for the Environmental-Social Program, Northern Pipelines, Ottawa. MAIN SUBJECT: Birds OTHER SUBJECTS: Nil OTHER MAP SHEETS: 106L 1160 116P 117A 117B 117C 117D 38-0033 115G 6123 13803 PRICE, L.W. 1969 Nesting of the long tailed jaeger in southwest Yukon Territory: an extension of known breeding grounds. Canadian Field-Naturalist 83(2):138-141(1969). Also In Icefield Ranges Research Project, Scientific Results, Vol. 2. American Geographical Society, Arctic Institute of North America, pp. 117-119, 1970. MAIN SUBJECT: Birds OTHER SUBJECTS: Nil OTHER MAP SHEETS: Nil 38-0034 105C 6320 13110 RAND, A.L. 1946 List of Yukon birds and those of the Canol road. National Museum of Canada, Bulletin 105:1-76. MAIN SUBJECT: Birds OTHER SUBJECTS: Nil OTHER MAP SHEETS: 105F 105J 105K 1050 38-0035 105B 6118 13320 RAND, A.L. 1950 H.B. Conover's bird work in Yukon. Canadian Field-Naturalist 64:214-220. MAIN SUBJECT: Birds OTHER SUBJECTS: Nil OTHER MAP SHEETS: 105C 105F

٠

38-0036 105D 6043 13428 RENEWABLE RESOURCES CONSULTING SERVICES LTD. 1975 An environmental overview study of the proposed Marsh Lake dam. Prepared for Northern Canada Power Commission. MAIN SUBJECT: Birds OTHER SUBJECTS: Fisheries Resources/Ungulates/Furbearers and Large Carnivores OTHER MAP SHEETS: Nil 38-0037 117A 6855 13830 RICHARDSON, W.J., M.A. GOLLOP 1974 Populations of birds at Babbage River, Y.T. during the breeding season, 1973: a monitoring and methodological study. In Ornithological studies conducted in the area of the proposed gas pipeline, 1973. Canadian Arctic Gas Study Limited, Biological Report Series, Vol. 26, ch. 2, pp. 1-66. MAIN SUBJECT: Birds OTHER SUBJECTS: Vegetation OTHER MAP SHEETS: Nil 38-0038 1160 6734 13950 SALTER, R., R.A. DAVIS 1974 Surveys of terrestrial bird populations in Alaska, Yukon Territory, Northwest Territories and Northern Alberta, May, June, July, 1972. In Bird Distribution and populations ascertained through ground survey techniques, 1972. Canadian Arctic Gas Study Limited, Biological Report Series, Vol. 12, ch. 2, pp. 35-38. MAIN SUBJECT: Birds OTHER SUBJECTS: Nil OTHER MAP SHEETS: 116P 38-0039 117A 6927 13923 SCHWEINSBURG, R.E. 1974 Disturbance effects of aircraft to waterfowl on North Slope lakes, June 1972. In Disturbance to birds by gas compressor noise simulators, aircraft and human activity in the Mackenzie Valley and the North Slope, 1972. Canadian Arctic Gas Study Limited, Biological Report Series, Vol. 14, ch. 1, pp. 1-48. MAIN SUBJECT: Birds OTHER SUBJECTS: Nil OTHER MAP SHEETS: 117D

ı.

38-0040 106K 6940 14100 SCHWEINSBURG, R.E. 1974 An ornithological study of proposed gas pipeline routes in Alaska, Yukon Territory and the Northwest Territories, 1971. Canadian Arctic Gas Study Limited, Biological Report Series, Vol. 10. 215 pp. MAIN SUBJECT: Birds OTHER SUBJECTS: Ungulates/Furbearers and Large Carnivores OTHER MAP SHEETS: 106L 1160 116P 117A 117C 117D 38-0041 117C 6936 14033 SCHWEINSBURG, R.E. 1974 Snow geese disturbance by aircraft on the North Slope, September 1972. In Disturbance to birds by gas compressor noise simulators, aircraft and human activity in Canadian Arctic Gas Study Limited, Biological Report Series, Vol. 14, ch. 7, pp. 258-279. MAIN SUBJECT: Birds OTHER SUBJECTS: Nil OTHER MAP SHEETS: Nil 38-0042 117A 6934 13922 SHARP, P.L., et al. 1974 Continuing studies of bird populations and productivity on the lakes of the Yukon coastal plain, 1973. In Studies on terrestrial bird populations, moulting sea ducks and bird productivity in the western Arctic, 1973. Canadian Arctic Gas Study Limited, Biological Report Series, Vol. 29, ch. 1, pp. 1-51. MAIN SUBJECT: Birds OTHER SUBJECTS: Nil OTHER MAP SHEETS: 117D 38-0043 1160 6940 14100 SMITH, R.H., E.L. SUTTON 1954 Waterfowl breeding ground survey in Northern Alberta, the Northwest Territories and the Yukon, 1953. In Waterfowl populations and breeding conditions, summer 1953. U.S. Dept. of the Interior Fish and Wildlife Service, Special Scientific Report, Wildlife No. 25, pp. 7-15. MAIN SUBJECT: Birds OTHER SUBJECTS: Nil OTHER MAP SHEETS: 116P 117A 117B 117C 117D

```
38-0044 105C 6404 13925
SOPER, J.D.
1954 Waterfowl and other ornithological investigations in
     Yukon Territory, Canada, 1950. Wildlife Management
     Bulletin, Series 2, No. 7. Canada, Dept. of Northern
     Affairs and Natural Resources, Canadian Wildlife Ser-
     vice, Ottawa.
     MAIN SUBJECT: Birds
      OTHER SUBJECTS: Nil
      OTHER MAP SHEETS: 105D 105E 105F 105L 105M 115A 115G
                        115H 115I 115J 1150 116B
38-0045 115A 6200 13800
STELFOX, J.G.
1972 Annotated list of birds identified in the Yukon Ter-
      ritories 1950-1955, with special reference to the
      Alsek Valley and St. Elias Mountains. Canada, Dept.
      of the Environment, Canadian Wildlife Service,
      Edmonton.
      MAIN SUBJECT: Birds
      OTHER SUBJECTS: Nil
      OTHER MAP SHEETS: 115B 115G
38-0046 1166 6843 14000
STIRLING, I.
      Noteworthy birds from the Porcupine River drainage,
1967
      Yukon. Canadian Field-Naturalist 81(1):78.
      MAIN SUBJECT: Birds
      OTHER SUBJECTS: Nil
      OTHER MAP SHEETS: 116H 116I 116J 1160 116P 117A 117B
38-0047 115A 6102 13823
THEBERGE, J.B.
1974 Survey of breeding bird abundance, Kluane National
      Park. Faculty of Environmental Studies, University
      of Waterloo, Waterloo, Ontario (under Canadian Wild-
      life Service Contract No. WRO 73/74 102).
      MAIN SUBJECT: Birds
      OTHER SUBJECTS: Nil
      OTHER MAP SHEETS: 115B 115G
```

38-0048 1160 6940 14100 TULL, C.E. 1974 Continuing surveys of terrestrial bird populations in Northwest Territories, Yukon Territory, and Alaska: June and July, 1973. In Studies on terrestrial bird populations, moulting sea ducks and bird productivity in the western Arctic, 1973. Canadian Arctic Gas Study Limited, Biological Report Series, Vol. 29, ch. 3, pp. 1-217. MAIN SUBJECT: Birds OTHER SUBJECTS: Nil OTHER MAP SHEETS: 117A 117C 117D 38-0049 117D 6934 13915 WARD, J., P.L. SHARP 1974 Effects of aircraft disturbance on moulting sea ducks at Herschel Island, Yukon Territory, August 8, 1973. In Studies on terrestrial bird populations, moulting sea ducks and bird productivity in the western Arctic, 1973. Canadian Arctic Gas Study Limited, Biological Report Series, Vol. 29, ch. 2, pp. 1-54. MAIN SUBJEC: Birds OTHER SUBJECTS: Nil OTHER MAP SHEETS: Nil 38-0050 116B 6427 14033 WHITE, C.M., J.R. HOUGH 1969 Recent data on summer birds of the upper Yukon River, Alaska, and adjacent part of the Yukon Territory, Canada. Canadian Field-Naturalist 83(3):257-271. MAIN SUBJECT: Birds OTHER SUBJECTS: Nil OTHER MAP SHEETS: Nil 38-0051 1160 6800 14000 KING, J.G. 1974 Alaska-Yukon waterfowl breeding pair survey. Interim report. U.S. Fish and Wildlife Service, Juneau, Alaska. MAIN SUBJECT: Birds OTHER SUBJECTS: Nil OTHER MAP SHEETS: Nil

38-0052 105C 6404 13925 NEILY, W. 1974 Northwestern Canada Region. American Birds 28(4): 825-828. MAIN SUBJECT: Birds OTHER SUBJECTS: Nil OTHER MAP SHEETS: 105D 105E 115A 115H 115I 115J 1150 115P 116B 38-0053 1160 6828 13950 SMITH, R.H., et al. 1954 Waterfowl breeding ground survey in Northern Alberta, the Northwest Territories and the Yukon, 1954. In Waterfowl populations and breeding conditions, summer 1954. U.S. Dept. of the Interior, Fish and Wildlife Service, Special Scientific Report, Wildlife No. 27, pp. 11-20. MAIN SUBJECT: Birds OTHER SUBJECTS: Nil OTHER MAP SHEETS: 117A 117B 38-0054 1160 6828 13950 SMITH, R.H., et al. 1958 Waterfowl breeding ground survey of Northern Alberta, Northwest Territories and the Yukon, 1958. U.S. Dept. of the Interior, Fish and Wildlife Service, Pacific Waterfowl Flyway Report No. 39-40. MAIN SUBJECT: Birds OTHER SUBJECTS: Nil OTHER MAP SHEETS: 117A 117B 38-0055 117A 6940 14100 CAMPBELL, R.N. 1973 Abundance and species composition of birds in selected areas along the pipeline route, 1972. Prepared by Inter-disciplinary Systems Ltd., Winnipeg, for the Environment Protection Board, sponsored by Canadian Arctic Gas Study Limited. MAIN SUBJECT: Birds OTHER SUBJECTS: Nil OTHER MAP SHEETS: 117C 117D

```
38-0056 117A 6856 13633
CAMPBELL, R.N.
1973 Baseline study of selected nesting waterbirds on the
      northwestern Mackenzie Delta, N.W.T. & Y.T., 1972.
      Prepared by Inter-disciplinary Systems Ltd., Winnipeg,
      for the Environment Protection Board, sponsored by
      Canadian Arctic Gas Study Limited.
      MAIN SUBJECT: Birds
      OTHER SUBJECTS: Nil
      OTHER MAP SHEETS: Nil
38-0057 1160 6930 14100
FYFE, R.W., J.B. KEMPER
1975 Endangered raptor breeding territories near the pro-
     posed Mackenzie Valley gas pipeline route and recom-
     mendations for their protection. Unpublished type-
      script. Canadian Wildlife Service, Edmonton, pre-
      pared for the Environmental-Social Committee, Ottawa.
      MAIN SUBJECT: Birds
      OTHER SUBJECTS: Nil
      OTHER MAP SHEETS: 116P 117A 117C 117D
38-0058 106K 6940 14100
L.G.L. LIMITED
1971 An ornithological study of alternate gas pipeline
      routes in Alaska, Yukon, and Northwest Territories,
      Vol. I. Prepared for Williams Brothers Canada
      Ltd.
      MAIN SUBJECT: Birds
      OTHER SUBJECTS: Nil
      OTHER MAP SHEETS: 106L 1160 116P 117A 117B 117C 117D
38-0059 117A 6940 14100
MOSSOP, D.
1974 Bird notes from the arctic coastal area. Interim
      report. Yukon Territory, Dept. of Tourism, Conserva-
      tion, and Information Services, Game Branch, White-
      horse.
      MAIN SUBJECT: Birds
      OTHER SUBJECTS: Nil
      OTHER MAP SHEETS: 117C 117D
38-0060 1160 6829 13950
MOSSOP, D.
1974 Waterfowl counts - Old Crow Flats, 1974, Y.T. Interim
      report. Yukon Territory, Dept. of Tourism, Conserva-
      tion, and Information Services, Game Branch, White-
      horse.
     MAIN SUBJECT: Birds
      OTHER SUBJECTS: Nil
      OTHER MAP SHEETS: 117A 117B
```

```
38-0061 117A 6940 14100
MOSSOP, D.
1974 Waterfowl counts - Yukon coastline and coastal plains,
      August - September 1974. Interim report. Yukon
      Territory, Dept. of Tourism, Conservation and Informa-
      tion Services, Game Branch, Whitehorse.
      MAIN SUBJECT: Birds
      OTHER SUBJECTS: Nil
      OTHER MAP SHEETS: 117C 117D
38-0062 1160 6944 14100
MOSSOP, D.
1974 Whistling swan data from the arctic coastal area and
      the Old Crow Flats, July - September, 1974. Interim
      report. Yukon Territory, Dept. of Tourism, Conserva-
      tion, and Information Services, Game Branch, White-
      horse.
      MAIN SUBJECT: Birds
      OTHER SUBJECTS: Nil
      OTHER MAP SHEETS: 117A 117B 117C 117D
38-0063 1160 6940 14100
MOSSOP, D.
1975 Ornithological data from the northern Yukon, 1975,
      Old Crow Flats and the north coast. Interim report.
      Yukon Territory, Dept. of Tourism, Conservation, and
      Information Services, Game Branch, Whitehorse.
      MAIN SUBJECT: Birds
      OTHER SUBJECTS: Nil
      OTHER MAP SHEETS: 117A 117B 117C 117D
38-0064 116I 6815 14007
MOSSOP, D.
1975 Raptor productivity studies on the Porcupine and Old
      Crow Rivers, 1975. Yukon Territory, Dept. of Tourism,
      Conservation, and Information Services, Game Branch,
      Whitehorse.
      MAIN SUBJECT: Birds
      OTHER SUBJECTS: Nil
      OTHER MAP SHEETS: 1160 116P 117A 117B
38-0065 117A 6944 14100
MOSSOP, D.
1975 Waterfowl counts on the North Coastal Plains, Y.T.
      Interim report. Yukon Territory, Dept. of Tourism,
      Conservation, and Information Services, Game Branch,
      Whitehorse.
      MAIN SUBJECT: Birds
      OTHER SUBJECTS: Nil
      OTHER MAP SHEETS: 117C 117D
```

```
38-0066 1160 6829 13950
MOSSOP, D.
1975 Waterfowl research on the Old Crow Flats, 1975. Interim
report: Waterfowl status, breeding ecology and moult
concentration on the Old Crow Flats. Yukon Territory,
Dept. of Tourism, Conservation, and Information Services,
Game Branch, Whitehorse.
MAIN SUBJECT: Birds
OTHER SUBJECTS: Nil
OTHER MAP SHEETS: 117A 117B
```



YUKON LAND AND RESOURCE INVENTORY

BIBLIOGRAPHIC INDEX BOOK

SUBJECT CATEGORY 36 UNGULATES

GOVERNMENT OF THE YUKON TERRITORY

Canada Copyrights. Reserved 1977

36-0001 115A 6102 13823 BANFIELD, A.W.F. 1961 Notes on the mammals of the Kluane Game Sanctuary, Yukon Territory. Contributions to Zoology, 1959. National Museum of Canada, Bulletin No. 172, Biological Series No. 65. MAIN SUBJECT: Ungulates OTHER SUBJECTS: Furbearers and Large Carnivores OTHER MAP SHEETS: 115B 115G 36-0002 115B 6103 13831 BUNNEL, F.L. 1971 Spatial and population dynamics of Dall sheep (Ovis dalli dalli Nelson). Unpublished report for 1971, submitted to the Committee on Arctic and Alpine Research. MAIN SUBJECT: Ungulates OTHER SUBJECTS: Nil OTHER MAP SHEETS: 115G 36-0003 106E 6940 14100 CALEF, G.W. 1974 The predicted effect of the Canadian Arctic Gas pipeline project on the Porcupine caribou herd. In Environmental impact assessment of the portion of the Mackenzie gas pipeline from Alaska to Alberta, Vol. IV, Research Reports, ch. 5. Environment Protection Board, Winnipeg, Manitoba. MAIN SUBJECT: Ungulates OTHER SUBJECTS: 0il and Gas OTHER MAP SHEETS: 106F 106K 106L 116I 116J 1160 116P 117A 117B 117C 117D 36-0004 1160 6940 14100 CALEF, G.W. 1974 The urgent need for a Canadian Arctic wildlife range. Nature Canada 3(3):3-11. MAIN SUBJECT: Ungulates OTHER SUBJECTS: Furbearers and Large Carnivores/ Birds OTHER MAP SHEETS: 116P 117A 117B 117C 117D 36-0005 106E 6938 13935 CANADIAN ARCTIC GAS PIPELINE LIMITED 1974 Corridor - Wildlife map series, coastal route, no. 3 and 4. Interior route, no. 9 and 10. MAIN SUBJECT: Ungulates OTHER SUBJECTS: Furbearers and Large Carnivores/ Birds/Forestry OTHER MAP SHEETS: 106F 106K 106L 116I 116J 1160 116P 117A 117B 117C 117D

36-0006 1160 6940 14100 CANADIAN WILDLIFE SERVICE 1972 Arctic ecology map series: Herschel Island. Canada. Dept. of the Environment, Environmental Management Service, Canadian Wildlife Service, Ottawa. MAIN SUBJECT: Ungulates OTHER SUBJECTS: Furbearers and Large Carnivores/ Birds OTHER MAP SHEETS: 117A 117B 117C 117D 36-0007 106C 6700 13900 CANADIAN WILDLIFE SERVICE 1972 Arctic ecology map series: Peel River. Descriptive booklet. Canada, Dept. of the Environment, Environmental Management Service, Canadian Wildlife Service, Ottawa. MAIN SUBJECT: Ungulates OTHER SUBJECTS: Furbearers and Large Carnivores/ Birds OTHER MAP SHEETS: 106D 106E 106F 106K 106L 116A 116H 116I 36-0008 115A 6120 13936 CHRISTIANSEN, J.M. 1974 Winter game census. Canada, Dept. of Indian Affairs and Northern Development, Parks Canada, Winnipeg. MAIN SUBJECT: Ungulates OTHER SUBJECTS: Furbearers and Large Carnivores OTHER MAP SHEETS: 115B 115G 36-0009 106E 6940 14100 de BOCK, E.A. 1973 Atlas of Porcupine caribou herd movement maps. Part of a wildlife habitat inventory of the Mackenzie Valley and the Northern Yukon. Canadian Wildlife Service for Environmental-Social Program, Northern Pipelines, Ottawa. MAIN SUBJECT: Ungulates OTHER SUBJECTS: Nil OTHER MAP SHEETS: 106F 106K 106L 116I 116J 1160 116P 117A 117B 117C 117D 36-0010 106B 6940 14100 DOLL, D., et al. 1974 Distribution and movements of the Porcupine caribou herd in the Yukon, 1973. In Studies of large mammal populations in Northern Alaska, Yukon and Northwest Territories, 1973. Canadian Arctic Gas Study Limited, Biological Report Series, Vol. 22, ch. 1, pp. 1-55. MAIN SUBJECT: Ungulates OTHER SUBJECTS: Nil 106C 106D 106E 106F 106K 106L 116A OTHER MAP SHEETS: 116B 116G 116H 116I 116J 1160 116P 117A 117B 117C 117D

36-0011 106B 6940 14100 DOLL, D., et al. 1974 Observations of moose, wolf and grizzly bear in the northern Yukon Territory. In Studies of large mammal populations in northern Alaska, Yukon and Northwest Territories, 1973. Canadian Arctic Gas Study Limited, Biological Report Series, Vol. 22, ch. 3, pp. 1-48. MAIN SUBJECT: Ungulates OTHER SUBJECTS: Furbearers and Large Carnivores OTHER MAP SHEETS: 106C 106D 106E 106F 106K 106L 116A 116B 116G 116H 116I 116J 1160 116P 117A 117B 117C 117D 36-0012 105D 6124 13545 YUKON TERRITORY, GAME BRANCH 1975 Population census of Game Management Zone 5, 7, 8, 9, 1972-1975, for goat, sheep, caribou, moose, grizzly. Yukon Territory, Game Branch, Whitehorse. MAIN SUBJECT: Ungulates OTHER SUBJECTS: Furbearers and Large Carnivores OTHER MAP SHEETS: 105E 115A 115I 36-0013 105C 6315 13003 FULLER, W.A. 1957 Report on reconnaissance of the Canol Road and Mac-Millan Plateau, Yukon, 1957. Preliminary report. Canada, Dept. of the Environment, Canadian Wildlife Service, Ottawa. 12 pp. MAIN SUBJECT: Ungulates OTHER SUBJECTS: Furbearers and Large Carnivores/ Birds OTHER MAP SHEETS: 105F 105J 105K 1050 36-0014 115A 6102 13823 GEIST, V. 1971 Mountain sheep. A study in behavior and evolution. The University of Chicago Press, Chicago. 383 pp. MAIN SUBJECT: Ungulates OTHER SUBJECTS: Nil OTHER MAP SHEETS: 115B 115G 36-0015 105L 6317 13530 GEIST, V., R.T. OGILVIE 1972 Report on the McArthur Range, Yukon. Canadian Committee for the International Biological Program (C.C.I.B.P.), CT Site 20, Panel 10. 86 pp. MAIN SUBJECT: Ungulates OTHER SUBJECTS: Tourism and Recreation/Historic Resources/Vegetation OTHER MAP SHEETS: 105M 115P

36-0016 105B 6054 13143 GEIST, V., et al. 1974 Report on Wolf Lake. Canadian Committee for the International Biological Program (C.C.I.B.P.). CT Site 18, Panel 10. MAIN SUBJECT: Ungulates OTHER SUBJECTS: Fisheries Resources/Furbearers and Large Carnivores OTHER MAP SHEETS: 105C 36-0017 115B 6059 13830 GIBBS, H.C., W.A. FULLER 1959 Record of Wyominia tetoni Scott, 1941, from Dall sheep (Ovis dalli) in the Yukon Territory. Canadian Journal of Zoology 37:815. MAIN SUBJECT: Ungulates OTHER SUBJECTS: Nil OTHER MAP SHEETS: Nil 36-0018 115A 6102 13823 HALLORAN, D.W., A.M. PEARSON 1972 Pesticide residues in selected Yukon mammals. Icefield Ranges Research Project, Scientific Results, Vol. 3. American Geographical Society, Arctic Institute of North America, pp. 261. MAIN SUBJECT: Ungulates OTHER SUBJECTS: Furbearers and Large Carnivores OTHER MAP SHEETS: 115B 115G 36-0019 115A 6102 13823 HOEFS, M.F. 1973 Ecological investigation in Kluane National Park, Yukon Territory. Unpublished report. Canadian Wildlife Service, Contract WRO 72/73 No. 127. Yukon Game Branch, Whitehorse, Y.T. MAIN SUBJECT: Ungulates OTHER SUBJECTS: Fisheries Resources/Furbearers and Large Carnivores OTHER MAP SHEETS: 115B 115G 36-0020 115A 6020 13613 HOEFS, M.F. 1974 Abnormal dentition in Dall sheep (Ovis dalli dalli Nelson). Canadian Field-Naturalist 88:227-229. MAIN SUBJECT: Ungulates OTHER SUBJECTS: Nil OTHER MAP SHEETS: Nil

```
36-0021 105D 6052 13528
HOEFS, M.F.
1974 Game surveys in South-Central Yukon and an evaluation
      of the present degree of exploitation. Unpublished
      paper. Government of Yukon Territory, Dept. of
      Tourism, Conservation and Information Services,
      Game Branch, Whitehorse, Y.T.
      MAIN SUBJECT: Ungulates
      OTHER SUBJECTS: Nil
      OTHER MAP SHEETS: 115A
36-0022 105C 6057 13237
HOEFS, M.F., G. LORTIE
1974 Moose surveys, Little Atlin-Nisutlin Districts, 1974.
      Unpublished report. Government of Yukon Territory,
      Dept. of Tourism, Conservation and Information
      Services, Game Branch, Whitehorse.
      MAIN SUBJECT: Ungulates
      OTHER SUBJECTS: Nil
      OTHER MAP SHEETS: Nil
36-0023 1160 6940 14100
HOEFS, M.F.
1974 Report on Game Branch activities at the Yukon's
      North Coast during the summer, 1974. Unpublished
      report. Government of Yukon Territory, Dept. of
      Tourism, Conservation and Information Services,
      Game Branch, Whitehorse.
      MAIN SUBJECT: Ungulates
      OTHER SUBJECTS: Furbearers and Large Carnivores/
                      Birds
      OTHER MAP SHEETS: 116P 117A 117B 117C 117D
36-0024 105D 6414 14100
HOEFS, M.F.
1975 Sheep surveys and evaluation of present harvests in
      southwestern Yukon. Unpublished report. Government
      of Yukon Territory, Dept. of Tourism, Conservation
      and Information Services, Game Branch, Whitehorse.
      MAIN SUBJECT: Ungulates
      OTHER SUBJECTS: Nil
      OTHER MAP SHEETS: 105E 115A 115B 115G 115H 115I 115J
                        1150 115P 116B
36-0025 115A 6156 13800
HOEFS, M.F., G. LORTIE
1975 Winter inventory of important wildlife areas in the
      Ruby, Nesting and Dawson Ranges (Game Management Zone
      5). Government of the Yukon Territory, Dept. of
      Tourism, Conservation and Information Services,
      Game Branch, Whitehorse.
      MAIN SUBJECT: Ungulates
      OTHER SUBJECTS: Nil
      OTHER MAP SHEETS: -115B 115G 115H
```

36-0026 ALL 6940 14100 HOEFS, M.F., G. LORTIE 1974 An economic evaluation of the Yukon's wildlife resource. Unpublished report. Government of Yukon Territory, Dept. of Tourism, Conservation and Information Services, Game Branch, Whitehorse. MAIN SUBJECT: Ungulates OTHER SUBJECTS: Furbearers and Large Carnivores OTHER MAP SHEETS: ALL 36-0027 105M 6940 14100 JAKIMCHUK, R.D., et al. 1974 A study of the Porcupine caribou herd, 1971. In The Porcupine caribou herd - Canada. Canadian Arctic Gas Study Limited, Biological Report Series, Vol. 4, ch. 1, pp. 1-111. MAIN SUBJECT: Ungulates OTHER SUBJECTS: Nil OTHER MAP SHEETS: 106D 106E 106L 1150 115P 116A 116B 116G 116H 116I 116J 1160 116P 117A 117B 117C 117D 36-0028 105M 6940 14100 JAKIMCHUK, R.D. (EDITOR) 1974 The Porcupine caribou herd - Canada. Canadian Arctic Gas Study Limited, Biological Report Series, Vol. 4. MAIN SUBJECT: Ungulates OTHER SUBJECTS: Furbearers and Large Carnivores OTHER MAP SHEETS: 106B 106C 106D 106E 106F 106K 106L 1150 115P 116A 116B 116G 116H 116I 116J 1160 116P 117A 117B 117C 117D 36-0029 106K 6940 14100 JAKIMCHUK, R.D. (EDITOR) 1974 The reaction of some mammals to aircraft and compressor station noise disturbance. Canadian Arctic Gas Study Limited, Biological Report Series, Vol. 23. MAIN SUBJECT: Ungulates OTHER SUBJECTS: Nil 106L 116I 116J 1160 116P 117A 117B OTHER MAP SHEETS: 117C 117D 36-0030 ALL 6940 14100 LORTIE, G. 1974 Game harvest report and summary of questionnaire analysis. Unpublished report. Government of Yukon Territory, Dept. of Tourism, Conservation and Information Services, Game Branch, Whitehorse, ca.1974. MAIN SUBJECT: Ungulates OTHER SUBJECTS: Nil OTHER MAP SHEETS: ALL

```
36-0031 1068 6940 14100
McCOURT, K.H., et al.
1974 Distribution and movements of the Porcupine caribou
      herd in the Yukon, 1972. In The Porcupine caribou
      herd - Canada. Canadian Arctic Gas Study Limited,
      Biological Report Series, Vol. 4, ch. 2, pp. 1-89.
      MAIN SUBJECT: Ungulates
      OTHER SUBJECTS: Nil
      OTHER MAP SHEETS: 106C 106D 106E 106F 106K 106L 116A
                         116B 116G 116H 116I 116J 1160 116P
                         117A 117B 117C 117D
36-0032 1160 6808 13655
McCOURT, K.H., et al.
1974 Disturbance studies of caribou and other mammals in
      the Yukon and Alaska, 1972. Canadian Arctic Gas
      Study Limited, Biological Report Series, Volume 5.
      246 pp.
      MAIN SUBJECT: Ungulates
      OTHER SUBJECTS: Meteorology/Furbearers and Large
                       Carnivories
      OTHER MAP SHEETS: 116P 117A
36-0033 106K 6940 14100
McCOURT, K.H., L.P. HORSTMAN
     The reaction of barren-ground caribou to aircraft.
1974
      In The reaction of some mammals to aircraft and com-
      pressor station noise disturbance. Canadian Arctic
      Gas Study Limited, Biological Report Series, Vol. 23,
      ch. 1, pp. 1-36.
      MAIN SUBJECT: Ungulates
      OTHER SUBJECTS: Nil
      OTHER MAP SHEETS: 106L 116I 116J 1160 116P 117A 117B
                         117C 117D
36-0034 106B 6940 14100
McCOURT, K.H., L.P. HORSTMAN
1974 Studies of large mammal populations in northern Alaska,
      Yukon and Northwest Territories. Canadian Arctic
      Gas Study Limited, Biological Report Series, Vol. 22.
      MAIN SUBJECT: Ungulates
      OTHER SUBJECTS: Furbearers and Large Carnivores
      OTHER MAP SHEETS: 106C 106D 106E 106F 106K 106L 116A
                         116B 116G 116H 116I 116J 1160 116P
                         117A 117B 117C 117D
36-0035 1160 6940 14100
McCREA, D. (EDITOR)
1971 Proceedings of the Arctic International Wildlife
      Range Conference, Whitehorse, Oct. 1970. U.B.C.
      Law Review, Vol. 6, No. 1, Supp. 105 pp.
      MAIN SUBJECT: Ungulates
      OTHER SUBJECTS: Nil
      OTHER MAP SHEETS: 116P 117A 117B 117C 117D
```

36-0036 115B 6121 14012 MURRAY, B.M., D.F. MURRAY 1969 Notes on mammals in alpine areas of the northern St. Elias Mountains, Yukon Territory and Alaska. Canadian Field-Naturalist 83(4):331-338. MAIN SUBJECT: Ungulates OTHER SUBJECTS: Furbearers and Large Carnivores OTHER MAP SHEETS: 115G 36-0037 106E 6940 14100 NOLAN, J.W., et al. 1973 Atlas of dall sheep and grizzly bear habitat maps. Part of a wildlife inventory of the Mackenzie Valley and the Northern Yukon. Canadian Wildlife Service for Environmental-Social Program, Northern Pipelines, Ottawa. MAIN SUBJECT: Ungulates OTHER SUBJECTS: Furbearers and Large Carnivores OTHER MAP SHEETS: 106F 106K 106L 116I 116J 1160 116P 117A 117B 117C 117D 36-0038 115B 6103 13831 OLSEN, N.A. 1971 Spatial and population dynamics of Dall sheep (Ovis dalli dalli Nelson) on Sheep Mountain, Yukon Territory. Unpublished progress report. University of British Columbia, Faculty of Graduate Studies, Vancouver. 12 pp. MAIN SUBJECT: Ungulates OTHER SUBJECTS: Nil OTHER MAP SHEETS: 115G 36-0039 105J 6311 13120 OSGOOD, W.H. 1909 The Macmillan River, Yukon Territory. In North American Fauna No. 30, ch. 3. U.S. Bureau, Biological Survey, Washington, D.C. MAIN SUBJECT: Ungulates OTHER SUBJECTS: Furbearers and Large Carnivores/ Birds OTHER MAP SHEETS: 105K 105L 105M 105N 1050 36-0040 116A 6600 13600 OSGOOD, W.H. 1909 The Ogilvie Range, Yukon Territory. In North American Fauna No. 30, ch. 2. U.S. Bureau, Biological Survey, Washington, D.C. MAIN SUBJECT: Ungulates Furbearers and Large Carnivores/ OTHER SUBJECTS: Birds OTHER MAP SHEETS: 116B 116G 116H

36-0041 095D 6130 12715 PEARSON, A.M. 1969 Preliminary analysis of animal populations in Southeastern Yukon. Canadian Wildlife Service, Edmonton, Alberta. MAIN SUBJECT: Ungulates OTHER SUBJECTS: Furbearers and Large Carnivores/ Birds OTHER MAP SHEETS: 095E 105A 105B 105C 105F 105G 105H 36-0042 115A 6102 13823 PEARSON, A.M. 1971 Report on wildlife in the proposed Kluane National Park, Yukon Territory. Canadian Wildlife Service, Whitehorse. MAIN SUBJECT: Ungulates OTHER SUBJECTS: Furbearers and Large Carnivores OTHER MAP SHEETS: 115B 115G 36-0043 1160 6940 14100 PEARSON, A.M. 1971 Wildlife resource and its conservation in northern Yukon Territory. University of British Columbia, Law Review, Vol. 6, no. 1, Supplement. MAIN SUBJECT: Ungulates OTHER SUBJECTS: Furbearers and Large Carnivores/ Birds OTHER MAP SHEETS: 116P 117A 117B 117C 117D 36-0044 106E 6940 14100 PRESCOTT, W.H., et al. 1973 Atlas of caribou range maps. Part of a wildlife habitat inventory of the Mackenzie Valley and the Northern Yukon. Canadian Wildlife Service for the Environmental-Social Program, Northern Pipelines, Ottawa. MAIN SUBJECT: Ungulates OTHER SUBJECTS: 0il and Gas OTHER MAP SHEETS: 106F 106K 106L 116I 116J 1160 116P 117A 117B 117C 117D 36-0045 106E 6940 14100 PRESCOTT, W.H. 1973 Atlas of moose habitat maps. Part of a wildlife inventory of the Mackenzie Valley and the northern Yukon. Canadian Wildlife Service for Environmental-Social Program, Northern Pipelines, Ottawa. MAIN SUBJECT: Ungulates OTHER SUBJECTS: 0il and Gas OTHER MAP SHEETS: 106F 106K 106L 116I 116J 1160 116P 117A 117B 117C 117D

36-0046 105C 6315 13003 RAND, A.L. 1945 Mammal investigations on the Canol Road, Yukon and N.W.T. National Museum of Canada, Bulletin No. 99, Biological Series 28. 52 pp. MAIN SUBJECT: Ungulates OTHER SUBJECTS: Furbearers and Large Carnivores/ Birds OTHER MAP SHEETS: 105F 105J 105K 1050 36-0047 1160 6940 14100 ROSENEAU, D.G., P.M. STERN 1974 Distribution and movements of the Porcupine caribou herd in northeastern Alaska, 1972. Canadian Arctic Gas Study Limited, Biological Report Series, Vol. 7. 209 pp. MAIN SUBJECT: Ungulates OTHER SUBJECTS: Nil OTHER MAP SHEETS: 117A 117B 117C 117D 36-0048 106E 6940 14100 RUTTAN, R.A. 1974 Observations of moose in the northern Yukon Territory and Mackenzie River Valley. In Studies of furbearers associated with proposed pipeline routes in the Yukon and Northwest Territories. Canadian Arctic Gas Study Limited, Biological Report Series, Vol. 9, ch. 6, pp. 1-45. MAIN SUBJECT: Ungulates OTHER SUBJECTS: Nil OTHER MAP SHEETS: 106F 106K 106L 116G 116H 116I 116J 1160 116P 117A 117B 117C 117D 36-0049 1161 6704 13613 SCHULTZ INTERNATIONAL LIMITED 1975 Environmental impact assessment of the Dempster Highway. Schultz International Limited. MAIN SUBJECT: Ungulates OTHER SUBJECTS: Transportation/Furbearers and Large Carnivores/Birds OTHER MAP SHEETS: 116P 36-0050 1160 6940 14140 TEMPLETON ENGINEERING CO. LTD. 1974 Environmental impact assessment of the portion of the Mackenzie gas pipeline from Alaska to Alberta. Vol. 3, Environmental atlas. Prepared for the Environment Protection Board, Winnipeg, Man. MAIN SUBJECT: Ungulates OTHER SUBJECTS: Fisheries Resources/Furbearers and Large Carnivores/Birds OTHER MAP SHEETS: 116P 117A 117B 117C 117D

36-0051 106E 6940 14100 WATSON, G.H., et al. 1973 An inventory of wildlife habitat of the Mackenzie Valley and the northern Yukon. Environmental-Social Committee, Northern Pipelines, Task Force on Northern Oil Development, Report No. 73-27, Ottawa. 152 pp. MAIN SUBJECT: Ungulates OTHER SUBJECTS: Furbearers and Large Carnivores/ Birds/Oil and Gas OTHER MAP SHEETS: 106F 106K 106L 116I 116J 1160 116P 117A 117B 117C 117D 36-0052 ALL 6940 14100 BANFIELD, A.W.F. 1961 A review of the reindeer and caribou, genus Rangifer. National Museum of Canada, Bulletin No. 177, Biological Series No. 66. 137 pp. MAIN SUBJECT: Ungulates OTHER SUBJECTS: Nil OTHER MAP SHEETS: ALL 36-0053 095D 6200 12831 YOUNGMAN, P.M. 1968 Notes on mammals of southeastern Yukon Territory and adjacent Mackenzie District. Contributions to Zoology IV. National Museum of Canada, Bulletin No. 223, pp. 70-86. MAIN SUBJECT: Ungulates OTHER SUBJECTS: Furbearers and Large Carnivores OTHER MAP SHEETS: 105A 105H 36-0054 ALL 6940 14100 YOUNGMAN, P.M. 1975 Mammals of the Yukon Territory. National Museum of Natural Sciences, Publications in Zoology No. 10. National Museums of Canada, Ottawa. MAIN SUBJECT: Ungulates OTHER SUBJECTS: Furbearers and Large Carnivores OTHER MAP SHEETS: ALL 36-0055 ALL 6940 14100 YUKON TERRITORY, GAME BRANCH 1975 Yukon map of big game outfitters registered guiding areas. Yukon Territory, Dept. of Tourism, Conservation and Information Services, Game Branch, Whitehorse. MAIN SUBJECT: Ungulates OTHER SUBJECTS: Furbearers and Large Carnivores OTHER MAP SHEETS: ALL

36-0056 105A 6856 14100 ANDERSON, R.M. 1946 Catalogue of Canadian Recent mammals. National Museum of Canada, Bulletin no. 102. 238 pp. MAIN SUBJECT: Ungulates OTHER SUBJECTS: Nil OTHER MAP SHEETS: 105B 105C 105D 105E 105F 105G 105H 105J 105K 105N 1050 115A 115G 115J 116B 117B 36-0057 115A 6102 13823 CHRISTIANSEN, J.M. 1973 Survey of Kluane National Parks and Kluane Game Sanctuary to determine winter habitat of wild life. Unpublished memo from Park Warden to Area Manager. Kluane National Park, March 25, 1973. 5 pp. MAIN SUBJECT: Ungulates OTHER SUBJECTS: Furbearers and Large Carnivores OTHER MAP SHEETS: 115B 115G 36-0058 115A 6102 13823 CHRISTIANSEN, J.M. 1974 Game surveys, Kluane National Park, Y.T. Unpublished material. Kluane National Park, Yukon Territory. MAIN SUBJECT: Ungulates OTHER SUBJECTS: Furbearers and Large Carnivores OTHER MAP SHEETS: 115B 115G 36-0059 ALL 6940 14100 MURIE, O.J. 1935 Alaska - Yukon caribou. North American Fauna No. 54. U.S. Dept. of Agriculture, Bureau of Biological Survey, Washington, D.C. MAIN SUBJECT: Ungulates OTHER SUBJECTS: Nil OTHER MAP SHEETS: ALL 36-0060 105D 6052 13518 HOEFS, M.F. 1974 Food selection by Dall's sheep (<u>Ovis dalli dalli Nelson</u>). Pages 759-786 In The Behaviour of ungulates and its relation to management. Paper 43 of International Symposium held at the University of Calgary, Alberta, Canada, 2-5 November 1971. International Union for Conservation of Nature and Natural Resources, Morges, Switzerland. MAIN SUBJECT: Ungulates OTHER SUBJECTS: Nil OTHER MAP SHEETS: Nil

36-0061 105A 6127 13548 SOPER, J.D. 1950 Proposed introduction of American wapiti and plains bison to Yukon Territory, Canada. Canadian Wildlife Service, CWS-11-50, Edmonton, Alberta. MAIN SUBJECT: Ungulates OTHER SUBJECTS: Nil OTHER MAP SHEETS: 105B 105C 105D 105E 115A 115B 115G 115H 115J 36-0062 ALL 6940 14100 HOEFS, M.F. 1975 Ecological investigations of dall sheep (Ovis dalli <u>dalli Nelson</u>) and their habitat. B.C. Provincial Museum, Victoria, B.C. MAIN SUBJECT: Ungulates OTHER SUBJECTS: Vegetation OTHER MAP SHEETS: ALL 36-0063 ALL 6940 14100 HOEFS, M.F. 1975 Estimation of numbers and description of present distribution of wild sheep in the Yukon Territory. In Trefether, J.B. (Ed.). The wild sheep in Western North America. Boone and Crockett Club Publication, Carnegie Mellon University, Pittsburgh, Penn. MAIN SUBJECT: Ungulates OTHER SUBJECTS: Nil OTHER MAP SHEETS: ALL 36-0064 ALL 6940 14100 HOEFS, M.F. 1975 The Yukon wildlife resource. Pages 100-109 In Proceedings of the fifth Northern Resources Conference, Whitehorse, October 22, 23, 24, 1975. MAIN SUBJECT: Ungulates OTHER SUBJECTS: Furbearers and Large Carnivores OTHER MAP SHEETS: ALL 36-0065 095C 6314 13003 HOEFS, M., G. LORTIE 1976 Big game inventory, Game Management Area 11. Internal files. Yukon Territory, Dept. of Tourism, Conservation, and Information Services, Game Branch, Whitehorse. MAIN SUBJECT: Ungulates OTHER SUBJECTS: Nil OTHER MAP SHEETS: 095D 095E 105A 105F 105G 105H 105I 105J 1050 105P

36-0066 105C 6055 13257 HOEFS, M.F. 1976 Preliminary biological reconnaissance of the lower Nisutlin River. Internal file. Yukon Territory, Dept. of Tourism, Conservation, and Information Services, Game Branch, Whitehorse. MAIN SUBJECT: Ungulates OTHER SUBJECTS: Furbearers and Large Carnivores OTHER MAP SHEETS: Nil 36-0067 1160 6940 14100 MOSSOP, D. 1975 Big game observations and counts in the northern Yukon Territory: Observations of the movements and behavior of the a) porcupine caribou herd; Moose counts on the Old Crow Flats; b) Dall sheep counts in the British Mountains; c) d) Grizzly sightings in the Northern Yukon. Unpublished interim report. Yukon Territory, Dept. of Tourism, Conservation and Information Services, Game Branch, Whitehorse. MAIN SUBJECT: Ungulates OTHER SUBJECTS: Furbearers and Large Carnivores OTHER MAP SHEETS: 117A 117B 117C 117D 36-0068 ALL 6940 14100 RUTHERFORD, J.G.R. (CHAIRMAN) 1922 Report of the Royal Commission to investigate the possibilities of the reindeer and muskox industries in the arctic and sub-arctic regions of Canada. King's Printer, Ottawa.

MAIN SUBJECT: Ungulates

OTHER SUBJECTS: Nil

OTHER MAP SHEETS: ALL



YUKON LAND AND RESOURCE INVENTORY

BIBLIOGRAPHIC INDEX BOOK

•

SUBJECT CATEGORY 37 FURBEARERS AND LARGE CARNIVORES

GOVERNMENT OF THE YUKON TERRITORY

Canada Copyrights Reserved 1977

 37-0001 115A 6102 13823 BANFIELD, A.W.F. 1951 Investigation of wildlife conditions, Kluane Game Sanctuary, Y.T. Report on file. Canadian Wildlife Service, C.W.S. Report Library No. CWS 57. MAIN SUBJECT: Furbearers and Large Carnivores OTHER SUBJECTS: Fisheries Resources/Ungulates OTHER MAP SHEETS: 115B 115G
 37-0002 1160 6940 14100 BISSETT, D. 1974 Resource harvests - hunters-trappers in the Mackenzie Valley (economic and social significance). Canada, Dept. of Indian Affairs and Northern Development, Planning Branch, Northern Policy and Program. Environ- mental-Social Committee, Northern Pipelines, Task Force on Northern Oil Development, Report No. 74-42, Ottawa. MAIN SUBJECT: Furbearers and Large Carnivores OTHER SUBJECTS: Settlement Patterns/Tourism and Recreation Services/Archaeological Resources/Oil and Gas/Fisheries Re- sources/Historic Resources OTHER MAP SHEETS: 116P 117A 117B 117C 117D
37-0003 106E 6940 14100 DENNINGTON, M.C., et al. 1973 Atlas of beaver and muskrat habitat maps. Part of a wildlife habitat inventory of the Mackenzie Valley and the northern Yukon. Canadian Wildlife Service for the Environmental-Social Program, Northern Pipelines, Ottawa. MAIN SUBJECT: Furbearers and Large Carnivores OTHER SUBJECTS: 0il and Gas OTHER MAP SHEETS: 106F 106K 106L 116I 116J 1160 116P 117A 117B 117C 117D
 37-0004 1160 6745 14000 DENNINGTON, M., B. JOHNSON 1974 Studies of beaver habitat in the Mackenzie Valley and northern Yukon. Canada, Dept. of the Environment, Canadian Wildlife Service. Environmental-Social Com- mittee, Northern Pipelines, Task Force on Northern Oil Development, Report No. 74-39, Ottawa. MAIN SUBJECT: Furbearers and Large Carnivores OTHER SUBJECTS: Oil and Gas OTHER MAP SHEETS: 116P
 37-0005 105H 6114 12917 ELTON, C. 1935 Notes on mammals of the Upper Liard and Frances Rivers. Canadian Field-Naturalist 49:120-123. MAIN SUBJECT: Furbearers and Large Carnivores OTHER SUBJECTS: Nil OTHER MAP SHEETS: Nil

```
37-0006 115A 6102 13823
FULLER, W.A.
1957 Wolf control in Yukon Territory, 1955-57. Report on file. Canadian Wildlife Service, CWS Report Library, No. CWSC 291, Ottawa.
MAIN SUBJECT: Furbearers and Large Carnivores OTHER SUBJECTS: Nil OTHER MAP SHEETS: 115B 115G
37-0007 115A 6120 13952
KREBS, C.J., I. WINGATE
1974 Survey of small mammals, Kluane National Park.
```

University of British Columbia, Institute of Animal Resource Ecology, Vancouver. MAIN SUBJECT: Furbearers and Large Carnivores OTHER SUBJECTS: Nil OTHER MAP SHEETS: 115B 115G

37-0008 106E 6940 14100

KUCERA, E.

1974 Potential effects of the Canadian Arctic Gas pipeline project on the mammals of western arctic. In Environmental impact assessment of the portion of the Mackenzie gas pipeline from Alaska to Alberta, Vol. IV, ch. 4. Environment Protection Board, Winnipeg, Manitoba. MAIN SUBJECT: Furbearers and Large Carnivores OTHER SUBJECTS: Ungulates OTHER MAP SHEETS: 106F 106K 106L 116I 116J 116P 117A 117B 117C 117D

37-0009 1158 6034 14024

LAING, H.M., et al.

1929 Birds and mammals of the Mount Logan Expedition. National Museum of Canada, Bulletin No. 56:69-107. MAIN SUBJECT: Furbearers and Large Carnivores OTHER SUBJECTS: Nil OTHER MAP SHEETS: Nil

37-0010 115B 6103 13816

LINCOLN, B.J.

1972 Behavior study of the arctic ground squirrel <u>Citellus</u> <u>porryi plesius</u>. Icefield Ranges Research Project, Scientific Results, Vol. 3. American Geographical Society, Arctic Institute of North America, pp. 245-253. MAIN SUBJECT: Furbearers and Large Carnivores OTHER SUBJECTS: Nil OTHER MAP SHEETS: 115G

```
37-0011 115A 6037 13718
NEILY, W.P.
1973 The wolves of Kathleen Lakes, Kluane National Park.
      Unpublished report. Canada, Dept. of Indian Affairs
      and Northern Development, Parks Canada, Winnipeg.
      11 pp.
      MAIN SUBJECT: Furbearers and Large Carnivores
      OTHER SUBJECTS: Nil
      OTHER MAP SHEETS: Nil
37-0012 106E 6940 14100
NOLAN, J.W., et al.
1973 Atlas of arctic fox maps. Part of a wildlife habitat
      inventory of the Mackenzie Valley and the Northern
      Yukon. Canadian Wildlife Service for Environmental-
      Social Program, Ottawa.
      MAIN SUBJECT: Furbearers and Large Carnivores
      OTHER SUBJECTS: 0il and Gas
      OTHER MAP SHEETS: 106F 106K 106L 116I 116J 1160 116P
                         117A 117B 117C 117D
37-0013 115A 6048 13805
PEARSON, A.M.
1966 Progress report on 1966 study of the Grizzly Bear.
      Canadian Wildlife Service - 28-66. Canadian Wildlife
      Service, Project No. 95-5-5-122.
      MAIN SUBJECT: Furbearers and Large Carnivores
      OTHER SUBJECTS: Nil
      OTHER MAP SHEETS: 115B
37-0014 115A 6040 13749
PEARSON, A.M.
1967 A record of the intraspecific mortality in Ursus arctos.
      Canada, Dept. of the Environment, Canadian Wildlife
      Service, Preliminary Report CWS 5-56-67. 4 pp.
      MAIN SUBJECT: Furbearers and Large Carnivores
      OTHER SUBJECTS: Nil
      OTHER MAP SHEETS: Nil
37-0015 115A 6039 13749
PEARSON, A.M.
1969 Grizzly bears in the Yukon Territory. Canadian Wild-
      life Service, CWS-61-69. 11 pp. Also In Transactions
      of the 32nd Federal-Provincial Wildlife Conference,
      Whitehorse, July 1969, pp. 40-42.
      MAIN SUBJECT: Furbearers and Large Carnivores
      OTHER SUBJECTS: Nil
      OTHER MAP SHEETS: 115B 115G
```

<pre>37-0016 115A 6102 13823 PEARSON, A.M. 1972 The Grizzly bear. Canadian Geographical Journal 84(4):116-123. MAIN SUBJECT: Furbearers and Large Carnivores OTHER SUBJECTS: Nil OTHER MAP SHEETS: 115B 115G</pre>	
 37-0017 115A 6048 13805 PEARSON, A.M., D.W. HALLORAN 1972 Hematology of the brown bear (<u>Ursus arctos</u>) from south-western Yukon Territory, Canada. Canadian Journal of Zoology 50:279-286. Also <u>In</u> Icefield Ranges Research Project, Scientific Results, Vol. 4 American Geographical Society, Arctic Institute of North America, pp. 377-383, 1974. MAIN SUBJECT: Furbearers and Large Carnivores OTHER SUBJECTS: Nil OTHER MAP SHEETS: 115B 	\.
 37-0018 115A 6048 13805 PEARSON, A.M., H.E. HERRERO 1972 Population characteristics of the northern interior grizzly in the Yukon Territory, Canada. <u>In</u> S. Herrero (ed.). Papers and proceedings of the international conference on bear research and management, Calgary, Alberta, Nov. 6-9, 1970, pp. 32-35. International Union for the Conservation of Nature and Natural Resources, IUCN Publications New Series No. 23. MAIN SUBJECT: Furbearers and Large Carnivores OTHER SUBJECTS: Nil OTHER MAP SHEETS: 115B 	∣e-
 37-0019 117A 6900 13813 PEARSON, A.M., B.C. GOSKI 1974 Life history of the arctic mountain grizzly bear, Ursus arctos L. in northern Yukon Territory. Canad an Wildlife Service Preliminary Report CWS-77-74, Ottawa. MAIN SUBJECT: Furbearers and Large Carnivores OTHER SUBJECTS: Nil OTHER MAP SHEETS: Nil 	li-
 37-0020 117A 6900 13808 PEARSON, A.M. 1975 Northern pipeline development and its implications wildlife - Grizzly bears. Unpublished typescript. Preliminary report prepared by the Canadian Wildliff Service, Edmonton, for the Environmental-Social Program, Northern Pipelines, Ottawa. MAIN SUBJECT: Furbearers and Large Carnivores OTHER SUBJECTS: Nil OTHER MAP SHEETS: Nil 	

37-0021 095C 6500 13225 RAUSCH, R.A., A.M. PEARSON 1972 Notes on the wolverine in Alaska and the Yukon Territory. Journal of Wildlife Management 36(2): 249-268. MAIN SUBJECT: Furbearers and Large Carnivores OTHER SUBJECTS: Nil OTHER MAP SHEETS: 105A 105B 105C 105D 105H 106B 106C 106D 116A 116B 37-0022 117A 6938 14057 ROSENEAU, D.G., C. WARBELOW 1974 Distribution and numbers of muskoxen in northeastern Alaska and the northern Yukon, 1973. In Studies of large mammal populations in northern Alaska, Yukon and Northwest Territories, 1973. Canadian Arctic Gas Study Limited, Biological Report Series, Vol. 22, ch. 5, pp. 1-30. MAIN SUBJECT: Furbearers and Large Carnivores OTHER SUBJECTS: Nil OTHER MAP SHEETS: 117C 117D 37-0023 117A 6940 14100 RUTTAN, R.A. 1974 Arctic fox on north slope of the Yukon Territory, 1972. In Studies of furbearers associated with proposed pipeline routes in the Yukon and Northwest Territories. Canadian Arctic Gas Study Limited, Biological Report Series, Volume 9, ch. 1, pp. 1-52. MAIN SUBJECT: Furbearers and Large Carnivores OTHER SUBJECTS: 0il and Gas OTHER MAP SHEETS: 117C 117D 37-0024 1160 6802 14010 RUTTAN, R.A. 1974 Muskrat studies on Old Crow Flats, Yukon Territory. In Studies of furbearers associated with proposed pipeline routes in the Yukon and Northwest Territories. Canadian Arctic Gas Study Limited, Biological Report Series, Vol. 9, ch. 4, pp. 1-104. MAIN SUBJECT: Furbearers and Large Carnivores OTHER SUBJECTS: 0il and Gas OTHER MAP SHEETS: 117B 37-0025 106E 6940 14100 RUTTAN, R.A. 1974 Observations of grizzly bears in the Northern Yukon Territory and Mackenzie River Valley, 1972. In Studies of furbearers associated with proposed pipeline routes in the Yukon and Northwest Territories. Canadian Arctic Gas Study Limited, Biological Report Series, Vol. 9, ch. 7, pp. 1-31. MAIN SUBJECT: Furbearers and Large Carnivores OTHER SUBJECTS: 0il and Gas OTHER MAP SHEETS: 106F 106K 106L 116I 116J 1160 116P 117A 117B 117C 117D

```
37-0026 106 E 6940 14100
RUTTAN, R.A., D.R. WOOLEY (EDITORS)
1974 Studies of furbearers associated with proposed pipe-
      line routes in the Yukon and Northwest Territories.
      Canadian Arctic Gas Study Limited, Biological Report
      Series, Vol. 9.
      MAIN SUBJECT: Furbearers and Large Carnivores
      OTHER SUBJECTS: Ungulates
      OTHER MAP SHEETS: 106F 106K 106L 116I 116J 1160 116P
                         117A 117B 117C 117D
37-0027 1160 6940 14100
RUTTAN, R.A., D.R. WOOLEY
1974 A study of furbearers associated with proposed pipe-
      line routes in the Yukon Territory and Mackenzie
      River Valley, 1971. Canadian Arctic Gas Study
      Limited, Biological Report Series, Vol. 8. 118 pp.
      MAIN SUBJECT: Furbearers and Large Carnivores
      OTHER SUBJECTS: Nil
      OTHER MAP SHEETS: 116 P 117A 117C 117D
37-0028 117D 6949 13943
STIRLING, I., et al.
1974 Distribution and abundance of polar bears in the
      Beaufort Sea. Interim report, Beaufort Sea Project
      Study A2. Canada, Dept. of the Environment, Beaufort
      Sea Project, Victoria, B.C.
      MAIN SUBJECT: Furbearers and Large Carnivores
      OTHER SUBJECTS: Nil
      OTHER MAP SHEETS: Nil
37-0029 115G 6140 13845
TINKER, A.H.
1969 Final report of small mammals, Kluane Lake, Yukon
      Territory. Canadian Wildlife Service, Technical
      Report 6-69, Ottawa.
      MAIN SUBJECT: Furbearers and Large Carnivores
      OTHER SUBJECTS: Nil
      OTHER MAP SHEETS: Nil
37-0030 115A 6102 13823
COTTRELL, T.J.
1972 Canid predator - prey relationships in Kluane National
      Park, summer of 1972 field study. Unpublished material.
      Faculty of Environmental Studies, University of Water-
      loo, Waterloo, Ontario.
      MAIN SUBJECT: Furbearers and Large Carnivores
      OTHER SUBJECTS: Nil
      OTHER MAP SHEETS: 115B 115G
```

```
37-0031 115A 6048 13805
PEARSON, A.M.
1964 Grizzly bears in the Yukon Territory. Interim
      report. Canadian Wildlife Service, Edmonton, Alberta.
     MAIN SUBJECT: Furbearers and Large Carnivores
     OTHER SUBJECTS: Nil
      OTHER MAP SHEETS: 115B
37-0032 1160 6810 13940
BRYANT, J.H.
1957 Old Crow, Y.T. muskrat investigation March-April,
      1957. Unpublished report. Canadian Wildlife Service,
      Whitehorse.
      MAIN SUBJECT: Furbearers and Large Carnivores
      OTHER SUBJECTS: Nil
      OTHER MAP SHEETS: 117A 117B
37-0033 1160 6829 13950
SPELLER, W.
1973 Old Crow Flats, concerns and recommendations. Report
      prepared for the Chairman, Land Use Advisory Committee,
      Dept. of Indian Affairs and Northern Development,
      Whitehorse, June 1, 1973.
      MAIN SUBJECT: Furbearers and Large Carnivores
      OTHER SUBJECTS: Nil
      OTHER MAP SHEETS: 117A 117B
```